Appendix E: Project Area Photographs

- Appendix E.i. HHM Photos (2023)
- Appendix E.ii. HNTB Photos (2022)

Appendix E.i. HHM Photos (2023)

Deep Ellum Historic District, Main Street at Trunk Avenue, facing southeast.



Deep Ellum Historic District, Commerce Street at Henry Street, facing southwest.



Recommended Mt.
Auburn/Santa Fe
Historic District, Bank
Street at Santa Fe
Avenue, facing
northeast.



Recommended Mt. Auburn/Santa Fe Historic District, 600 block Parkview Avenue, facing northeast.



Southern edge of the Recommended Mt. Auburn/Santa Fe Historic District, Parry Avenue at S. St. Mary Avenue, facing southwest toward I-30.



Recommended Mt.
Auburn/Santa Fe
Historic District, E. Grand
Avenue at Samuell
Boulevard, facing
southwest toward I-30.



Recommended Claremont Historic District, Claremont Avenue at Millstone Drive, facing northeast.




Recommended Commerce/Exposition Historic District, 800 Block S. Commerce Street, facing northwest toward I-30.



Recommended Commerce/Exposition Historic District, 3800 block Parry Avenue, facing southwest.



3rd Avenue at Ash Street, facing northwest toward I-30.



View of the
Recommended Ford
Motor Co. Historic
District from the western
edge of the
Recommended
Owenwood Historic
District, Winslow Avenue
at S. Henderson Avenue,
facing southwest.



Samuell Boulevard at Grove Hill Road, facing northeast.



Appendix E.ii. HNTB Photos (2022)




Photo 1: I-30 eastbound between Peak Street and Carroll Avenue – Camera facing northeast



Photo 2: I-30 near exit 47 C - Camera facing southwest



Photo 3 – View of project area from Dawson Avenue – Camera facing northeast



Photo 4 – View of project area from 2nd Avenue – Camera facing southeast




Photo 5 – View of project area from intersection of Ash Lane and 1st Avenue – Camera facing west



Photo 6 – View of project area from Exposition Avenue – Camera facing west




Photo 7 – View of project area from Commerce Street – Camera facing southwest



Photo 8 – I-30 eastbound over Exposition Avenue – Camera facing northeast Source: Google Streetview



Photo 9 – View of project area from Lindsley Avenue – Camera facing southwest




Photo 10 – View of project area from Phillip Avenue – Camera facing northeast




Photo 11 – View of project area from East Grand Avenue – Camera facing southwest




Photo 12 – View of project area along E.R.L. Thornton – Camera facing west Source: Google Streetview



Photo 13 – View of project area along Merrifield Avenue – Camera facing west Source: Google Streetview



Photo 14 – View toward project area from Ferguson Road – Camera facing northeast Source: Google Streetview