

# Appendix F Comments Received



Proposed Intersection Improvement
State Highway (SH) 78 (Garland Road/East Grand Avenue) at Gaston Avenue
Dallas County, Texas
CSJ: 0009-02-067
November 13, 2018

Please Print	I urge you to select Option 2 AND proceed
	with construction for this much needed randway
	I usge you to select Option 2 AND proceed with construction for this much needed randway improvement.
	·
Per Tevas Tran	sportation Code, §201.811(a)(5)): check each of the following boxes that apply to you:
lam employe	
☐ I do business	
☐ I could benef	fit monetarily from the project or other item about which I am commenting
project are be	ntal review, consultation, and other actions required by applicable Federal environmental laws for this ing, or have been, carried-out by TxDOT pursuant to 23 U.S.C. 327 and a Memorandum of dated December 16, 2014, and executed by FHWA and TxDOT.
	NAME: KANDALL D. Reep
	Address:



Proposed intersection Improvement
State Highway (SH) 78 (Garland Road/East Grand Avenue) at Gaston Avenue
Dallas County, Texas CSJ: 0009-02-067 November 13, 2018

The Texas Department of Transportation is seeking your comments on the proposed project. All written comments are welcome. All written comments must be postmarked by November 28, 2018.

RETURN:

TXDOT DALLAS DISTRICT OFFICE

ATTN: LANI MARSHALL, P.E., CSJ 0009-02-067, SH 78

4777 E. U.S. HIGHWAY 80

MESQUITE, TEXAS 75150-6643

Please Print	MESQUITE, TEXAS 75150-6643
we	oppose option 2 for 36 Intersection:
0~	e believe it will negatively impact or residential area and bring
-fo	ore traffic and make it difficult  or us to get around. It would encourage  flic as you would have to turn left  continue to I-30 and downtown
.  I am employed by To  I do business with To	
project are being, or	iew, consultation, and other actions required by applicable Federal environmental laws for this have been, carried-out by TxDOT pursuant to 23 U.S.C. 327 and a Memorandum of December 16, 2014, and executed by FHWA and TxDOT.
	NAME: Robert Williams Address:



Proposed Intersection Improvement State Highway (SH) 78 (Garland Road/East Grand Avenue) at Gaston Avenue Dallas County, Texas CSJ: 0009-02-067 November 13, 2018

The Texas Department of Transportation is seeking your comments on the proposed project. All written comments are welcome. All written comments must be postmarked by November 28, 2018.

RETURN:

**TXDOT DALLAS DISTRICT OFFICE** 

ATTN: LANI MARSHALL, P.E., CSJ 0009-02-067, SH 78

4777 E. U.S. HIGHWAY 80

Please Print  MESQUITE, TEXAS 75150-6643		
We opposse option 2 for Garland, Grand, Gaston		
intersection as parents of 2 children		
who want safe ways to cross Gaston and		
Abrams in order to go to school, go for walks,		
play, etc. We believe option 2 will encourage		
more traffic in a residential area and will		
make it less safe for our children.		
(Per Texas Transportation Code, §201.811(a)(5)): check each of the following boxes that apply to you:		
<ul> <li>I do business with TxDOT</li> <li>I could benefit monetarily from the project or other item about which I am commenting</li> </ul>		
The environmental review, consultation, and other actions required by applicable Federal environmental laws for the project are being, or have been, carried-out by TxDOT pursuant to 23 U.S.C. 327 and a Memorandum Understanding dated December 16, 2014, and executed by FHWA and TxDOT.		
NAME: Daniel Glanville		
Address:		
City:		



Proposed Intersection Improvement
State Highway (SH) 78 (Garland Road/East Grand Avenue) at Gaston Avenue
Dallas County, Texas
CSJ: 0009-02-067
November 13, 2018

The Texas Department of Transportation is seeking your comments on the proposed project. All written comments are welcome. All written comments must be postmarked by November 28, 2018.

I oppose TxDOT's current Option 2 design because it disrupts the current balance of traffic between Gaston and Grand. Specifically, I am opposed to the current plan because:

- Option 2 re-aligns Garland Road directly onto Gaston Avenue, making Gaston the more accessible route and directing a larger proportion of traffic onto it.
- It removes the straight alignment of Garland/Grand and thereby impedes direct access to I-30, South Dallas and Downtown.
- It forces drivers who wish to remain on Grand and reach I-30 to take a left turn to do so.
- It ramoves a full lane of traffic from Garland to Grand through the intersection, thereby disproportionally burdening Gaston Avenue.
- It encourages commercial trucks wishing to reach I-30 and Downtown to leave SH78 a designated truck
   route and take Gaston Avenue, a smaller roadway that is NOT a truck route.

Option 2 was selected by 71 individuals who do not represent all of the affected stakeholders and neighborhoods. Option 2 is not a community preferred plan because TxDOT has NOT to considered the impact that this project will have on the surrounding community.

(Per Texas Transportation Code, §201.811(a)(5)); check each of the following boxes that apply to you:
☐ I am employed by TxDOT
☐ I do business with TxDDT
🗆 I could benefit monetarily from the project or other item about which I am commenting
The environmental review, consultation, and other actions required by applicable Federal environmental laws for this project are being, or have been, carried-out by TxDOT pursuant to 23 U.S.C. 327 and a Memorandum of Understanding dated December 16, 2014, and executed by FHWA and TxDOT.
NAME: NICK DIAZ
Address:



Proposed Intersection Improvement
State Highway (SH) 78 (Garland Road/East Grand Avenue) at Gaston Avenue
Dallas County, Texas
CSJ: 0009-02-067
November 13, 2018

The Texas Department of Transportation is seeking your comments on the proposed project. All written comments are welcome. All written comments must be postmarked by November 28, 2018.

I oppose TxDOT's current option 2 design because it diverts a greater amount of traffic towards Gaston, rather than keeping it on Garland/East Grand. I believe Option 2 is short-sighted; plans to redo I-30 are in the works and would be a faster option for commuters to get downtown. By removing a full lane of traffic from Garland to Grand and taking away the straight alignment of the HWY it funnels drivers onto Gaston, a residential street, rather than a HWY connecting to an interstate for faster access. I am also opposed to to option 2 because adding more cars/traffic on Gaston divides the Lakewood neighborhood. There is a lot of foot traffic crossing the street at West Shore/Gaston. It is already a dangerous intersection with no protected turn signals. Drivers often run the red light making it incredibly dangerous for the already backed up cross-traffic. As a resident of Lakewood Hills I choose to rejects option 2 in order to keep our neighborhood street, Gaston, and the pedestrians that walk/run/bike along it safe.

(Per Texas Transportation Code, §2	201.811(a)(5)): check e	ach of the following boxes that apply to you:
☐ I am employed by TxDOT		
☐ I do business with TxDOT		
<ul> <li>I could benefit monetarily from t</li> </ul>	he project or other item	about which I am commenting
	, carried-out by TxDO	required by applicable Federal environmental laws for this T pursuant to 23 U.S.C. 327 and a Memorandum of by FHWA and TxDOT.
	NAME:	Lindsey Diaz

ADDRESS:



Proposed Intersection Improvement
State Highway (SH) 78 (Garland Road/East Grand Avenue) at Gaston Avenue
Dallas County, Texas
CSJ: 0009-02-067
November 13, 2018

Please Print I oppose Option 2
- Option 2 funnels may traffic down baston.
- Option 2 removes the straight alignment of Garland / Gra
- All of the stakeholders were not involved in the process.
in the initial planning, there was no representation from
the neighborhoods that border Gaston. These are the
communities most affected by the funneting of more traffic
down Guston
- Option removes a full lane of traffic from Garland to
Grand, thereby disproportionally burdening goster Avenue.
(Per Texas Transportation Code, §201.811(a)(5)): check each of the following boxes that apply to you:
☐ I am employed by TxDOT ☐ I do business with TxDOT
☐ I could benefit monetarily from the project or other item about which I am commenting
The environmental review, consultation, and other actions required by applicable Federal environmental laws for this project are being, or have been, carried-out by TxDOT pursuant to 23 U.S.C. 327 and a Memorandum of Understanding dated December 16, 2014, and executed by FHWA and TxDOT.  NAME:    Name:
Address:
City:



Proposed Intersection Improvement
State Highway (SH) 78 (Garland Road/East Grand Avenue) at Gaston Avenue
Dallas County, Texas
CSJ: 0009-02-067
November 13, 2018

The Texas Department of Transportation is seeking your comments on the proposed project. All written comments are welcome. All written comments must be postmarked by November 28, 2018.

I oppose TxDot's current option 2. As a longtime resident of this area I have seen the imbalance of traffic growing on Gaston Avenue due. To development of more and larger residential buildings. Option 2 would only flurther disrupt the current traffic flow from Garland Rd to Gaston and Grand. It would make it more difficult to reach I-30 from Grand which currently is a straight shot. It encourages Commercial trucks off the designated truck route (SH78) to Gaston which is not a designated truck route but a road thru a residential area not designed for truck traffic in its size (lanes). This option 2 is not representative of the neighbors who live in the area of

(Per Texas Transportation Code, §201.811(a)(5)): check each of the following boxes that apply to you:

☐ I am employed by TxDOT

Please Print

- ☐ I do business with TxDOT
- I could benefit monetarily from the project or other item about which I am commenting

NAME:	Nancy	Sanford	
ADDRESS:		The state of the s	
CITY:			



Proposed Intersection Improvement
State Highway (SH) 78 (Garland Road/East Grand Avenue) at Gaston Avenue
Dallas County, Texas
CSJ: 0009-02-067
November 13, 2018

Please Print
Opten 2 re-aligns Garlant Read directly unte Gusten.  Toppose Optim 2
Per Texas Transportation Code, §201.811(a)(5)): check each of the following boxes that apply to you:
☐ I am employed by TxDOT ☐ I do business with TxDOT ☐ I could benefit monetarily from the project or other item about which I am commenting
The environmental review, consultation, and other actions required by applicable Federal environmental laws for this project are being, or have been, carried-out by TxDOT pursuant to 23 U.S.C. 327 and a Memorandum of Understanding dated December 16, 2014, and executed by FHWA and TxDOT.
NAME: Lee Lattimore
CITY:



Proposed Intersection Improvement
State Highway (SH) 78 (Garland Road/East Grand Avenue) at Gaston Avenue
Dallas County, Texas
CSJ: 0009-02-067
November 13, 2018

Please Print	IOPPOSE TX DOTS CURRENT & DESINGN BECAUSE IT
DISPUPTE T	HE CURRENT BALANCE OF TRASSIC BETWEEN GASTON AND
GRAND. IA	M SPECISICALLY OPPOSED TO CHERENT PLAN BECAUSE
Option Z R	F-ALIGNS GARLAND ROAD DIRECTLY ONTO GASTON KULYO
DOWERTIN	A LARBER PROPORTION 03 TRASIC UNTO GASTON
(Per Texas Transpor	ation Code, §201.811(a)(5)): check each of the following boxes that apply to you:
☐ I am employed by ☐ I do business with	
	netarily from the project or other item about which I am commenting
project are being,	eview, consultation, and other actions required by applicable Federal environmental laws for this or have been, carried-out by TxDDT pursuant to 23 U.S.C. 327 and a Memorandum of December 16, 2014, and executed by FHWA and TxDOT.
	NAME: NENA A SARAMPOTE
	Address:



Proposed intersection Improvement
State Highway (SH) 78 (Garland Road/East Grand Avenue) at Gaston Avenue
Dallas County, Texas CSJ: 0009-02-067 November 13, 2018

The Texas Department of Transportation is seeking your comments on the proposed project. All written comments are welcome. All written comments must be postmarked by November 28, 2018.

RETURN:

TXDOT DALLAS DISTRICT OFFICE
ATTN: LANI MARSHALL, P.E., CSJ 0009-02-067, SH 78
4777 E. U.S. HIGHWAY 80
MESQUITE, TEXAS 75150-6643

Please Print

Lsupport Option #1

I am a East Dallas Resident and I oppose Option #2 as the 3G intersection re-development plan. Option #2 will direct additional commuter traffic into our neighborhood, causing cut through traffic
on our streets and endangering the safety of our families.
Option #1 is the best choice for all of East Dallas because it maintains a straight alignment for Garland/Grand and better balances traffic volumes through the intersection.
Thank you,
(Per Texas Transportation Code, §201.811(a)(5)): check each of the following boxes that apply to you:
☐ I am employed by TxDOT ☐ I do business with TxDOT
☐ I could benefit monetarily from the project or other item about which I am commenting
The environmental review, consultation, and other actions required by applicable Federal environmental laws for this project are being, or have been, carried-out by TxDOT pursuant to 23 U.S.C. 327 and a Memorandum of Understanding dated December 16, 2014, and executed by FHWA and TxDOT.
NAME: James Sims
Address:



Proposed Intersection Improvement
State Highway (SH) 78 (Garland Road/East Grand Avenue) at Gaston Avenue
Dallas County, Texas
CSJ: 0009-02-067
November 13, 2018

the current balance of traffic between Garlen and Grand I aim specially opposed to the current plan because Option 2 realign Garland Rd directly onto Gaston Ave, directly a larger proportion of traffic unto Gaston  Per Texas Transportation Code, \$201.811(a)(5)): check each of the following boxes that apply to you: It am employed by TXDOT It do business with TXDOT It could benefit monetarily from the project or other item about which I am commenting the environmental review, consultation, and other actions required by applicable Federal environmental laws for this roject are being, or have been, carried-out by TXDOT pursuant to 23 U.S.C. 327 and a Memorandum of inderstanding dated December 18, 2014, and executed by FHWA and TXDOT.  NAME: Evangeline Austria	T Obbox	TXDOT'S current Option 2 dosign because it disrupts
2 realign Garland Rd directly onto Gaston Ave, directly a larger propertion of traffic unito Gaston  Per Texas Transportation Code, \$201.811(a)(5)): check each of the following boxes that apply to you:  It am employed by TxDOT  It do business with TxDOT  It could benefit monetarily from the project or other item about which I am commenting the environmental review, consultation, and other actions required by applicable Federal environmental laws for this project are being, or have been, carried-out by TxDOT pursuant to 23 U.S.C. 327 and a Memorandum of inderstanding dated December 16, 2014, and executed by FHWA and TxDOT.  Name: Evangeline Austria	the current	t balance of traffic between Garlen and Grand
Per Texas Transportation Code, \$201.811(a)(5)): check each of the following boxes that apply to you:  I am employed by TxDOT I do business with TxDOT I could benefit monetarily from the project or other item about which I am commenting the environmental review, consultation, and other actions required by applicable Federal environmental laws for this project are being, or have been, carried-out by TxDOT pursuant to 23 U.S.C. 327 and a Memorandum of inderstanding dated December 16, 2014, and executed by FHWA and TxDOT.  NAME: Evangeline Austria	I am spe	cially opposed to the current plan because Option
Per Texas Transportation Code, §201.811(a)(5)): check each of the following boxes that apply to you:  I am employed by TxDOT  I do business with TxDOT  I could benefit monetarily from the project or other item about which I am commenting the environmental review, consultation, and other actions required by applicable Federal environmental laws for this roject are being, or have been, carried-out by TxDOT pursuant to 23 U.S.C. 327 and a Memorandum of inderstanding dated December 16, 2014, and executed by FHWA and TxDOT.  NAME: Evangeline Austria	2 realio	in Garland Rd directly onto Garton Aue, directly
I I do business with TxDOT I toolld benefit monetarily from the project or other item about which I am commenting the environmental review, consultation, and other actions required by applicable Federal environmental laws for this roject are being, or have been, carried-out by TxDOT pursuant to 23 U.S.C. 327 and a Memorandum of inderstanding dated December 16, 2014, and executed by FHWA and TxDOT.  Name: Evangeine Austria	a larger	proportion of traffic unto Gaston
I am employed by TxDOT I do business with TxDOT I could benefit monetarily from the project or other item about which I am commenting the environmental review, consultation, and other actions required by applicable Federal environmental laws for this roject are being, or have been, carried-out by TxDOT pursuant to 23 U.S.C. 327 and a Memorandum of inderstanding dated December 16, 2014, and executed by FHWA and TxDOT.  NAME: Evangeine Austria		
I am employed by TxDOT I do business with TxDOT I could benefit monetarily from the project or other item about which I am commenting se environmental review, consultation, and other actions required by applicable Federal environmental laws for this oject are being, or have been, carried-out by TxDOT pursuant to 23 U.S.C. 327 and a Memorandum of inderstanding dated December 16, 2014, and executed by FHWA and TxDOT.  NAME: Evangeine Austria		
I am employed by TxDOT I do business with TxDOT I could benefit monetarily from the project or other item about which I am commenting se environmental review, consultation, and other actions required by applicable Federal environmental laws for this oject are being, or have been, carried-out by TxDOT pursuant to 23 U.S.C. 327 and a Memorandum of inderstanding dated December 16, 2014, and executed by FHWA and TxDOT.  NAME: Evangeine Austria		
I am employed by TxDOT I do business with TxDOT I could benefit monetarily from the project or other item about which I am commenting the environmental review, consultation, and other actions required by applicable Federal environmental laws for this roject are being, or have been, carried-out by TxDOT pursuant to 23 U.S.C. 327 and a Memorandum of inderstanding dated December 16, 2014, and executed by FHWA and TxDOT.  NAME: Evangeine Austria		
I am employed by TxDOT I do business with TxDOT I could benefit monetarily from the project or other item about which I am commenting the environmental review, consultation, and other actions required by applicable Federal environmental laws for this roject are being, or have been, carried-out by TxDOT pursuant to 23 U.S.C. 327 and a Memorandum of inderstanding dated December 16, 2014, and executed by FHWA and TxDOT.  NAME: Evangeline Austria		
I I am employed by TxDOT I I do business with TxDOT I could benefit monetarily from the project or other item about which I am commenting the environmental review, consultation, and other actions required by applicable Federal environmental laws for this roject are being, or have been, carried-out by TxDOT pursuant to 23 U.S.C. 327 and a Memorandum of inderstanding dated December 16, 2014, and executed by FHWA and TxDOT.  NAME: Evangeine Austria		
I I am employed by TxDOT I I do business with TxDOT I could benefit monetarily from the project or other item about which I am commenting the environmental review, consultation, and other actions required by applicable Federal environmental laws for this roject are being, or have been, carried-out by TxDOT pursuant to 23 U.S.C. 327 and a Memorandum of inderstanding dated December 16, 2014, and executed by FHWA and TxDOT.  NAME: Evangeine Austria		~
I I do business with TxDOT I could benefit monetarily from the project or other item about which I am commenting the environmental review, consultation, and other actions required by applicable Federal environmental laws for this roject are being, or have been, carried-out by TxDOT pursuant to 23 U.S.C. 327 and a Memorandum of inderstanding dated December 16, 2014, and executed by FHWA and TxDOT.  Name: Evangeine Austria	er Texas Transportatio	on Code, §201.811(a)(5)): check each of the following boxes that apply to you:
I could benefit monetarily from the project or other item about which I am commenting the environmental review, consultation, and other actions required by applicable Federal environmental laws for this roject are being, or have been, carried-out by TxDOT pursuant to 23 U.S.C. 327 and a Memorandum of inderstanding dated December 16, 2014, and executed by FHWA and TxDOT.  Name: Evangeine Austria		
ne environmental review, consultation, and other actions required by applicable Federal environmental laws for this roject are being, or have been, carried-out by TxDOT pursuant to 23 U.S.C. 327 and a Memorandum of inderstanding dated December 16, 2014, and executed by FHWA and TxDOT.  NAME: Evangeine Austria		7-7-1
roject are being, or have been, carried-out by TxDOT pursuant to 23 U.S.C. 327 and a Memorandum of nderstanding dated December 16, 2014, and executed by FHWA and TxDOT.  NAME: Evangeine Austria		
	roject are being, or l	have been, carried-out by TxDOT pursuant to 23 U.S.C. 327 and a Memorandum of
ADDRESS:		NAME: FINANCINA MINTI
		MAINE. TENGRAPORE PROSE



Proposed Intersection Improvement
State Highway (SH) 78 (Garland Road/East Grand Avenue) at Gaston Avenue
Dallas County, Texas
CSJ: 0009-02-067
November 13, 2018

Lus	apposed to option 2. It will increase
lag	fie to the point of testure on Gas ton,
W	of the
70	V SWI
(Per Texas Tr	ransportation Code, §201.811(a)(5)): check each of the following boxes that apply to you:
☐ I do busin	ess with TxDOT
☐ I could be	nefit monetarily from the project or other item about which I am commenting
project are	mental review, consultation, and other actions required by applicable Federal environmental laws for this being, or have been, carried-out by TxDOT pursuant to 23 U.S.C. 327 and a Memorandum of dated December 16, 2014, and executed by FHWA and TxDOT.
	NAME: Jacqueline Stuley
	Address:
	CITY:



Proposed Intersection Improvement
State Highway (SH) 78 (Garland Road/East Grand Avenue) at Gaston Avenue
Dallas County, Texas
CSJ: 0009-02-067
November 13, 2018

Please Print
I oppose tx Dot's current Option 2 design because it
disrupts the autent balance of traffic between Gareto
and Grand. I am specifically opposed to the current
plan because Option 2 removes the straight alignment
of Garland/Grand and thereby impedes directly access
to I-30, South Dallas, and Dauntown.
Per Texas Transportation Code, §201.811(a)(5)): check each of the following boxes that apply to you:
I am employed by TxDOT
☐ I do business with TxDOT
I could benefit monetarily from the project or other item about which I am commenting
The environmental review, consultation, and other actions required by applicable Federal environmental laws for the project are being, or have been, carried-out by TxDOT pursuant to 23 U.S.C. 327 and a Memorandum of Understanding dated December 16, 2014, and executed by FHWA and TxDOT.
NAME: Gaudelia Sales
Address:
CITY:



Proposed Intersection Improvement
State Highway (SH) 78 (Garland Road/East Grand Avenue) at Gaston Avenue
Dallas County, Texas
CSJ: 0009-02-067
November 13, 2018

The Texas Department of Transportation is seeking your comments on the proposed project. All written comments are welcome All written comments must be postmarked by November 28, 2018.

Loppose TxDOT's current Option 2 design because it disrupts the current balance of traffic between Gaston and Grand. Specifically, I am opposed to the current plan because:

an	d directing a larger proportion of traffic onto it.
· It r	emoves the straight alignment of Garland/Grand and thereby impedes direct access to I-30, South Dallas
and	d Downtown.
It fo	orces drivers who wish to remain on Grand and reach I-30 to take a left turn to do so.
re	emoves a full lane of traffic from Garland to Grand through the intersection, thereby disproportionally
bur	dening Gaston Avenue.
	ve SH78 – a designated truck
rou	te – and take Gaston Avenue, a smaller roadway that is NOT a truck route.
Optio	n 2 was selected by 71 individuals who do not represent all of the affected stakeholders and neighbor-
noods	s. Option 2 is not a community preferred plan because TxDOT has NOT to considered the impact that
his p	roject will have on the surrounding community.

(Per Texas Transportation Code, §201.811(a)(5)): check each of the following boxes that apply to you:

☐ I am employed by TxDOT

☐ I do business with TxDOT

☐ I could benefit monetarily from the project or other item about which I am commenting

NAME:	BenWright	Bu	
ADDRESS:			
City:			



Proposed Intersection Improvement
State Highway (SH) 78 (Garland Road/East Grand Avenue) at Gaston Avenue
Dallas County, Texas
CSJ: 0009-02-067
November 13, 2018

Please Print
1 100
7 011
Too much traffic will be
Funnella Mo Costolla
OVA (Designation)
(Per Texas Transportation Code, §201.811(a)(5)); check each of the following boxes that apply to you:
☐ I am employed by TxDOT
☐ I do business with TxDOT
I could benefit monetarily from the project or other item about which I am commenting
The environmental review, consultation, and other actions required by applicable Federal environmental laws for this project are being, or have been, carried-out by TxDOT pursuant to 23 U.S.C. 327 and a Memorandum of Understanding dated December 16, 2014, and executed by FHWA and TxDOT.  NAME: CLI (LOMA)
Address:
City:



Proposed Intersection Improvement
State Highway (SH) 78 (Garland Road/East Grand Avenue) at Gaston Avenue
Dallas County, Texas CSJ: 0009-02-067 November 13, 2018

The Texas Department of Transportation is seeking your comments on the proposed project. All written comments are welcome. All written comments must be postmarked by November 28, 2018.

RETURN:
TxDOT DALLAS DISTRICT OFFICE
ATTN: LANI MARSHALL, P.E., CSJ 0009-02-067, SH 78
4777 E. U.S. HIGHWAY 80
MESQUITE, TEXAS 75150-6643

Please Print

I oppose Option 2 because it negatively effects a VERY broad area. What began as a simple study to make an intersection safer has evolved in ways that change the flow of traffic in a way that has broad ramifications that have not been studied. TxDOT has not performed one of their Community Impact Analysis Studies. This means they have not assessed impact of local or suburban traffic beyond the intersection, nor have they considered broader environmental, or community impacts to residents, businesses, neighborhoods, historic districts, community facilities, schools, transit, drivers, pedestrians, cyclists, cultural or historical resources.

It is hard to imagine a worse outcome for the larger area. Historic resources all along Gaston are negatively impacted by added traffic. At the same time current and planned connections reached via Grand Avenue—to I-30, to Fair Park, to South Dallas, to Deep Ellum and to downtown—are made far more difficult to utilize.

(Per Texas Transportation Code, §201.811(a)(5)): check each of the following boxes that apply to you:

| I am employed by TxDOT | I do business with TxDOT | I do business with TxDOT | I could benefit monetarily from the project or other item about which I am commenting

The environmental review, consultation, and other actions required by applicable Federal environmental laws for this project are being, or have been, carried-out by TxDOT pursuant to 23 U.S.C. 327 and a Memorandum of Understanding dated December 16, 2014, and executed by FHWA and TxDOT.

NAME: Viving S. M. Alester

ADDRESS:

CITY:



Proposed Intersection Improvement
State Highway (SH) 78 (Garland Road/East Grand Avenue) at Gaston Avenue
Dallas County, Texas
CSJ: 0009-02-067
November 13, 2018

The Texas Department of Transportation is seeking your comments on the proposed project. All written comments are welcome. All written comments must be postmarked by November 28, 2018.


Please Print

I oppose TxDOTs current Option 2 design because it disrupts the current balance of traffic between Gaston and Grand. Specifically, I am opposed to the current plan because:

- Option 2 re-aligns Garland Road directly onto Gaston Avenue, making Gaston the more accessible route and directing a larger proportion of traffic onto it.
- It removes the straight alignment of Garland/Grand and thereby impedes direct access to I-30, South Dallas and Downtown.
- . It forces drivers who wish to remain on Grand and reach I-30 to take a left turn to do so.
- It removes a full lane of traffic from Garland to Grand through the intersection, thereby disproportionally burdening Gaston Avenue.
- It encourages commercial trucks wishing to reach I-30 and Downtown to leave SH78 a designated truck route – and take Gaston Avenue, a smaller roadway that is NOT a truck route.

Option 2 was selected by 71 individuals who do not represent all of the affected stakeholders and neighborhoods. Option 2 is not a community preferred plan because TxDOT has NOT to considered the impact that this project will have on the surrounding community.

(Per Texas Transportation Code, §201.811(a)(5)); check each of the following boxes that apply to you:
☐ I am employed by TxDOT
☐ I do business with TxDOT
I could benefit monetarily from the project or other item about which I am commenting
The anvironmental review consultation and other estimat required by applicable Federal environmental





Proposed Intersection Improvement State Highway (SH) 78 (Garland Road/East Grand Avenue) at Gaston Avenue Dallas County, Texas CSJ: 0009-02-067 November 13, 2018

The Texas Department of Transportation is seeking your comments on the proposed project. All written comments are welcome. All written comments must be postmarked by November 28, 2018.

Please Print

I oppose TxDOT's current Option 2 design because it disrupts the current balance of traffic between Gaston and Grand. Specifically, I am opposed to the current plan because:

- Option 2 re-aligns Garland Road directly onto Gaston Avenue, making Gaston the more accessible route and directing a larger proportion of traffic onto it.
- It removes the straight alignment of Garland/Grand and thereby impedes direct access to I-30, South Dallas and Downtown.
- It forces drivers who wish to remain on Grand and reach I-30 to take a left turn to do so.
- . It removes a full lane of traffic from Garland to Grand through the intersection, thereby disproportionally burdening Gaston Avenue.
- It encourages commercial trucks wishing to reach I-30 and Downtown to leave SH78 a designated truck route - and take Gaston Avenue, a smaller roadway that is NOT a truck route.

Option 2 was selected by 71 Individuals who do not represent all of the affected stakeholders and neighborhoods. Option 2 is not a community preferred plan because TxDOT has NOT to considered the impact that this project will have on the surrounding community.

(Per Texas Transportation Code, \$201.811(a)(5)); check each of the following haves that apply to your

the second secon
☐ i am employed by TxDOT
☐ I do business with TxDOT
☐ I could benefit monetarily from the project or other Item about which I am commenting
The environmental review, consultation, and other actions required by applicable Federal environmental laws for this project are being, or have been, carried-out by TxDOT pursuant to 23 U.S.C. 327 and a Memorandum of Understanding dated December 16, 2014, and executed by FHWA and TxDOT.

NAME: CAYK CANAN ADDRESS: CITY



Proposed Intersection Improvement
State Highway (SH) 78 (Garland Road/East Grand Avenue) at Gaston Avenue
Dallas County, Texas
CSJ: 0009-02-067
November 13, 2018

The Texas Department of Transportation is seeking your comments on the proposed project. All written comments are welcome. All written comments must be postmarked by November 28, 2018.

Please Print

I oppose TxDCT's current Option 2 design because it disrupts the current balance of traffic between Gaston and Grand. Specifically, I am opposed to the current plan because:

- Option 2 re-aligns Garland Road directly onto Gaston Avenue, making Gaston the more accessible route and directing a larger proportion of traffic onto it.
- It removes the straight alignment of Garland/Grand and thereby impedes direct access to I-30, South Dallas and Downtown.
- It forces drivers who wish to remain on Grand and reach I-30 to take a left turn to do so.
- It removes a full lane of traffic from Garland to Grand through the intersection, thereby disproportionally burdening Gaston Avenue.
- It encourages commercial trucks wishing to reach I-30 and Downtown to leave SH78 a designated truck
  route and take Gaston Avenue, a smaller roadway that is NOT a truck route.

Option 2 was selected by 71 individuals who do not represent all of the affected stakeholders and neighborhoods. Option 2 is not a community preferred plan because TxDOT has NOT to considered the impact that this project will have on the surrounding community.

( a resident and a second and a second	
☐ I am employed by TxDOT	
☐ I do business with TxDOT	
☐ I could benefit monetarily from the project or other item about which I am commenting	
The environmental review, consultation, and other actions required by applicable Federal environmental	

(Per Teves Transportation Code, 5201.811(a)(5)); thank each of the following horse that apply to your

NAME:	Suzanne	Cor hran	
ADDRESS:			
City:			



Proposed Intersection Improvement
State Highway (SH) 78 (Gariand Road/East Grand Avenue) at Gaston Avenue
Dallas County, Texas
CSJ: 0009-02-067
November 13, 2015

The Texas Department of Transportation is seeking your comments on the proposed project. All written comments are welcome. All written comments must be postmarked by November 28, 2018.

Please Print

l oppose TxDOT's current Option 2 design because it disrupts the current balance of traffic between Gaston and Grand. Specifically, I am opposed to the current plan because:

- Option 2 re-aligns Gariand Road directly onto Gaston Avenue, making Gaston the more accessible route and directing a larger proportion of traffic onto it.
- It removes the straight alignment of Garland/Grand and thereby impedes direct access to I-30, South Dallas and Downtown.
- It forces drivers who wish to remain on Grand and reach I-30 to take a left turn to do so.
- It removes a full lane of traffic from Garland to Grand through the intersection, thereby disproportionally burdening Gaston Avenue.
- It encourages commercial trucks wishing to reach I-30 and Downtown to leave SH78 a designated truck route – and take Gaston Avenue, a smaller roadway that is NOT a truck route.

Option 2 was selected by 71 individuals who do not represent all of the affected stakeholders and neighborhoods. Option 2 is not a community preferred plan because TxDOT has NOT to considered the impact that this project will have on the surrounding community.

(Per Texas Transportation Code, §201.811(a)(5)): check each of the following boxes that apply to you:
☐ I am employed by TxDOT
☐ I do business with TxDOT
☐ I could benefit monetarily from the project or other item about which I am commenting

NAME:	Nancy	Rodriguez	
ADDRESS:			
CITY:			



Proposed Intersection Improvement
State Highway (SH) 78 (Garland Road/East Grand Avenue) at Gaston Avenue
Dallas County, Texas
CSJ: 0009-02-067
November 13, 2018

The Texas Department of Transportation is seeking your comments on the proposed project. All written comments are welcome. All written comments must be postmerked by November 28, 2018.

Please Print

I oppose TxDOTs current Option 2 design because it disrupts the current balance of traffic between Gaston and Grand. Specifically, I am opposed to the current plan because:

- Option 2 re-aligns Garland Road directly onto Gaston Avenue, making Gaston the more accessible route and directing a larger proportion of traffic onto it.
- It removes the straight alignment of Garland/Grand and thereby impedes direct access to I-30, South Dallas and Downtown.
- It forces drivers who wish to remain on Grand and reach I-30 to take a left turn to do so.
- It removes a full lane of traffic from Garland to Grand through the intersection, thereby disproportionally burdening Gaston Avenue.
- It encourages commercial trucks wishing to reach I-30 and Downtown to leave SH78 -- a designated truck route -- and take Gaston Avenue, a smaller roadway that is NOT a truck route.

Option 2 was selected by 71 individuals who do not represent all of the affected stakeholders and neighborhoods. Option 2 is not a community preferred plan because TxDOT has NOT to considered the impact that this project will have on the surrounding community.

(Per texas transportation Code, 9.201.811(a)(5)): check each of the following boxes that apply to you:
□ I am employed by TxDOT
☐ I do business with TxDOT
☐ I could benefit monetarily from the project or other Item about which I am commenting
The environmental review, consultation, and other actions required by applicable Federal environmental laws for the project are being, or have been, carried-out by TxDOT pursuant to 23 U.S.C. 327 and a Memorandum of Understanding dated December 16, 2014, and executed by FHWA and TxDOT.
NAME 15 12 12 14 17 12 15

NAME: 13 H VRY JACOSS

ADDRESS:

CITY:



Proposed Intersection Improvement
State Highway (SH) 78 (Garland Road/East Grand Avenue) at Gaston Avenue
Dallas County, Texas
CSJ: 0009-02-067
November 13, 2018

The Texas Department of Transportation is seeking your comments on the proposed project. All written comments are welcome. All written comments must be postmarked by November 28, 2018.

Please Print

I OPPOSE TX DOTS CURPENT OPTION 2 OF SIGN BECAUSE IT OSPUPTS THE

CURPENT BALANCE OF TRAFFIC BETWEEN GASTON & GARLAND.

I SPECIFICALLY OPPOSE THE OPTION & PLAN RECAUSE:

"It removes the straight alignment of garland/grand (a highway &

OSIGNATED TRUCK ROUTE) ONTO A OVER BURDENED RESIDENTIAL STREET.

"FORCING DRIVERS TO TAKE ALEFT TURN TO STAY ON THE HIGHWAY IS A

PUDICULOUS IDEA. THE ALIGNMENT MUST RETYPIN INTACT, BECAUSE MORE

VEHICLES & TRUCKS WITH BE FORCED ONTO OUR RESIDENTIAL STREET.

"GASTON AVENUE IS NOT A TRUCK POUTE. SPEED IS ALREADY NOT

FONFORCED AND IT IS VERY DANGEPOUS. I'VE PERSONALLY ALMOST BEEN

HIT IN A REPOSTRIAN WALKWAY WITHE RIGH-OF-WAY TWICE!! ALMOST

KILLED FOR CROSSING THE STREET. A HIGHWAY MUST NOT BE REPIRECTED

ONTO OUR OVER BURDENED, NEIGHBORHOOD AVENUE. TRAFFIC MUST

(Per Texas Transportation Code, §201.811(a)(5)): check each of the following boxes that apply to you: STRY ON TH

I I am employed by TXDOT

I do business with TXDOT

I do business with TXDOT

II do business with TXDOT

II could benefit monetarily from the project or other item about which I am commenting

	executed by FH		o.o. ozr ana	a michiorandum o	
NAME:	Pepin Ro	sethal	(ROBIN	ROSENTHAL	)
ADDRESS:					
CITY:					



Proposed Intersection Improvement
State Highway (SH) 78 (Garland Road/East Grand Avenue) at Gaston Avenue
Dallas County, Texas
CSJ: 0009-02-067
November 13, 2018

The Texas Department of Transportation is seeking your comments on the proposed project. All written comments are welcome. All written comments must be postmarked by November 28, 2018.

Please Print
1 OPPOSE OPTION Z.
KEEP THE STRAIGHT
GARVAND - E.GRAND
TO KEEP CHEPENT AND
BALANCED. USE EAST GRAN
G LANES MORE EFFECTIVELY
THE SAME NUMBER OF LANGS FROM
(Per Texas Transportation Code, §201.811(a)(5)): check each of the following boxes that apply to you:
☐ I am employed by TxDOT ☐ I do business with TxDOT ☐ I could benefit monetarily from the project or other item about which I am commenting
The environmental review, consultation, and other actions required by applicable Federal environmental laws for this project are being, or have been, carried-out by TxDOT pursuant to 23 U.S.C. 327 and a Memorandum of Understanding dated December 16, 2014, and executed by FHWA and TxDOT.  NAME: Vandanding Consultation, and other actions required by applicable Federal environmental laws for this project are being, or have been, carried-out by TxDOT pursuant to 23 U.S.C. 327 and a Memorandum of Understanding dated December 16, 2014, and executed by FHWA and TxDOT.
Address:

CITY:



Proposed Intersection Improvement
State Highway (SH) 78 (Garland Road/East Grand Avenue) at Gaston Avenue
Dallas County, Texas
CSJ: 0009-02-067
November 13, 2018

The Texas Department of Transportation is seeking your comments on the proposed project. All written comments are welcome. All written comments must be postmarked by November 28, 2018.

Please Print

I oppose TxDOT's current Option 2 design because it disrupts the current balance of traffic between Gaston and Grand. Specifically, I am opposed to the current plan because:

- Option 2 re-aligns Garland Road directly onto Gaston Avenue, making Gaston the more accessible route and directing a larger proportion of traffic onto it.
- It removes the straight alignment of Garland/Grand and thereby impedes direct access to I-30, South Dallas and Downtown.
- . It forces drivers who wish to remain on Grand and reach I-30 to take a left turn to do so.
- It removes a full lane of traffic from Garland to Grand through the intersection, thereby disproportionally burdening Gaston Avenue.
- It encourages commercial trucks wishing to reach I-30 and Downtown to leave SH78 a designated truck route – and take Gaston Avenue, a smaller roadway that is NOT a truck route.

Option 2 was selected by 71 individuals who do not represent all of the affected stakeholders and neighborhoods. Option 2 is not a community preferred plan because TxDOT has NOT to considered the impact that this project will have on the surrounding community.

(Per Texas Transportation Code, §201.811(a)(5)); check each of the following boxes that apply to you:

ADDRESS:

U I am employed by TxDOT				
☐ I do business with TxDOT				
I could benefit monetarily from	the project or other	item about which I	am commenting	
The environmental review, consu project are being, or have bee Understanding dated December :	en, carried-out by	TxDOT pursuant to	23 U.S.C. 327	
	NAME:	3e_	(RY	AN BANDY)



**Proposed Intersection Improvement** State Highway (SH) 78 (Garland Road/East Grand Avenue) at Gaston Avenue **Dallas County, Texas** CSJ: 0009-02-067 November 13, 2018

The Texas Department of Transportation is seeking your comments on the proposed project. All written comments are welcome. All written comments must be postmarked by November 28, 2018.

Please Print
1 oppose option 2 -
(Per Texas Transportation Code, §201.811(a)(5)): check each of the following boxes that apply to you:
☐ I am employed by TxDOT
<ul> <li>□ I do business with TxDOT</li> <li>□ I could benefit monetarily from the project or other item about which I am commenting</li> </ul>
The environmental review, consultation, and other actions required by applicable Federal environmental laws for the project are being, or have been, carried-out by TxDOT pursuant to 23 U.S.C. 327 and a Memorandum of

Understanding dated December

r 16, 2014, a	and executed by FHWA and TxDOT.
NAME:	wade Henderson
ADDRESS:	
Сіту:	



Proposed Intersection Improvement State Highway (SH) 78 (Garland Road/East Grand Avenue) at Gaston Avenue **Dallas County, Texas** CSJ: 0009-02-067 November 13, 2018

The Texas Department of Transportation is seeking your comments on the proposed project. All written comments are welcome. All written comments must be postmarked by November 28, 2018.

Please Print
I OPPOSE OPTION 2
,
(Per Texas Transportation Code, §201.811(a)(5)): check each of the following boxes that apply to you:
□ I am employed by TxDOT
☐ I do business with TxDOT
☐ I could benefit monetarily from the project or other item about which I am commenting
The environmental review, consultation, and other actions required by applicable Federal environmental laws for this

project are being, or have been, carried-out by TxDOT pursuant to 23 U.S.C. 327 and a Memorandum of Understanding dated December 16, 2014, and executed by FHWA and TxDOT.

ADDRESS

CITY



Proposed Intersection Improvement
State Highway (SH) 78 (Garland Road/East Grand Avenue) at Gaston Avenue
Dallas County, Texas
CSJ: 0009-02-067
November 13, 2018

The Texas Department of Transportation is seeking your comments on the proposed project. All written comments are welcome. All written comments must be postmarked by November 28, 2018.

Please Print

I oppose TxDOT's current Option 2 design because it disrupts the current balance of traffic between Gaston and Grand. Specifically, I am opposed to the current plan because:

- Option 2 re-aligns Garland Road directly onto Gaston Avenue, making Gaston the more accessible route and directing a larger proportion of traffic onto it.
- It removes the straight alignment of Garland/Grand and thereby impedes direct access to I-30, South Dallas and Downtown.
- It forces drivers who wish to remain on Grand and reach I-30 to take a left turn to do so.
- It removes a full lane of traffic from Garland to Grand through the intersection, thereby disproportionally burdening Gaston Avenue.
- It encourages commercial trucks wishing to reach I-30 and Downtown to leave SH78 a designated truck route – and take Gaston Avenue, a smaller roadway that is NOT a truck route.

Option 2 was selected by 71 individuals who do not represent all of the affected stakeholders and neighborhoods. Option 2 is not a community preferred plan because TxDOT has NOT to considered the impact that this project will have on the surrounding community.

(Per Texas Transportation Code, §201.811(a)(5)): check each of the following boxes that apply to you:	
☐ I am employed by TxDOT	
☐ I do business with TxDOT	
☐ I could benefit monetarily from the project or other item about which I am commenting	

NAME: CO	ine Dehchanoisheh	
ADDRESS:		
CITY		



Proposed Intersection Improvement
State Highway (SH) 78 (Garland Road/East Grand Avenue) at Gaston Avenue
Dallas County, Texas
CSJ: 0009-02-067
November 13, 2018

The Texas Department of Transportation is seeking your comments on the proposed project. All written comments are welcome. All written comments must be postmarked by Nevember 28, 2018.

Please Print

I oppose TxDOT's current Option 2 design because it disrupts the current balance of traffic between Gaston and Grand. Specifically, I am opposed to the current plan because:

- Option 2 re-aligns Garland Road directly onto Gaston Avenue, making Gaston the more accessible route and directing a larger proportion of traffic onto it.
- It removes the straight alignment of Garland/Grand and thereby impedes direct access to I-30, South Dallas and Downtown.
- It forces drivers who wish to remain on Grand and reach I-30 to take a left turn to do so.
- It removes a full lane of traffic from Garland to Grand through the intersection, thereby disproportionally burdening Gaston Avenue.
- It encourages commercial trucks wishing to reach I-30 and Downtown to leave SH78 a designated truck route – and take Gaston Avenue, a smaller roadway that is NOT a truck route.

Option 2 was selected by 71 individuals who do not represent all of the affected stakeholders and neighborhoods. Option 2 is not a community preferred plan because TxDOT has NOT to considered the impact that this project will have on the surrounding community.

(Per Texas Transportation Code, §201.811(a)(5)): check each of the following boxes that apply to you:
☐ I am employed by TxDOT
☐ I do business with TxDOT
☐ I could benefit monetarity from the project or other item about which I am commenting
The environmental review, consultation, and other actions required by applicable Federal environmental laws for

The environmental review, consultation, and other actions required by applicable Federal environmental laws for this project are being, or have been, carried-out by TxDOT pursuant to 23 U.S.C. 327 and a Memorandum of Understanding dated December 16, 2014, and executed by FHWA and TxDOT.

NAME: DAVILLA Delachannisheb
Address:
City:



Proposed Intersection Improvement
State Highway (SH) 78 (Garland Road/East Grand Avenue) at Gaston Avenue
Dallas County, Texas
CSJ: 0009-02-067
November 13, 2018

The Texas Department of Transportation is seeking your comments on the proposed project. All written comments are welcome. All written comments must be postmarked by November 28, 2018.

Please Print

I oppose TxDOT's current Option 2 design because it disrupts the current balance of traffic between Gaston and Grand. Specifically, I am opposed to the current plan because:

- Option 2 re-aligns Garland Road directly onto Gaston Avenue, making Gaston the more accessible route and directing a larger proportion of traffic onto it.
- It removes the straight alignment of Garland/Grand and thereby impedes direct access to I-30, South Dallas and Downtown.
- It forces drivers who wish to remain on Grand and reach I-30 to take a left turn to do so.
- It removes a full lane of traffic from Garland to Grand through the intersection, thereby disproportionally burdening Gaston Avenue.
- It encourages commercial trucks wishing to reach i-30 and Downtown to leave SH78 a designated truck route – and take Gaston Avenue, a smaller roadway that is NOT a truck route.

Option 2 was selected by 71 individuals who do not represent all of the affected stakeholders and neighbor-hoods. Option 2 is not a community preferred plan because TxDOT has NOT to considered the impact that this project will have on the surrounding community.

(Per Texas Transportation Code, §201.811(a)(5)): check each of the following boxes that apply to you:
☐ I am employed by TxDOT
☐ I do business with TxDOT
1 could benefit monetarity from the project or other Item about which I am commenting

NAME	William	7.	Beelin	
ADDRESS:				
City:				



Proposed Intersection Improvement
State Highway (SH) 78 (Garland Road/East Grand Avenue) at Gaston Avenue
Delles County, Texas
CSJ: 0009-02-067
November 13, 2018

The Texas Department of Transportation is seeking your comments on the proposed project. All written comments are welcome. All written comments must be postmerked by November 28, 2018.

Please Print

I oppose TxDOTs current Option 2 design because it disrupts the current balance of traffic between Gaston and Grand. Specifically, I am opposed to the current plan because:

- Option 2 re-aligns Garland Road directly onto Gaston Avenue, making Gaston the more accessible route and directing a larger proportion of traffic onto it.
- It removes the straight alignment of Garland/Grand and thereby impedes direct access to I-30, South Dallas and Downtown.
- It forces drivers who wish to remain on Grand and reach I-30 to take a left turn to do so.
- It removes a full lane of traffic from Garland to Grand through the intersection, thereby disproportionally burdening Gaston Avenue.
- It encourages commercial trucks wishing to reach I-30 and Downtown to leave SH78 a designated truck route – and take Gaston Avenue, a smaller roadway that is NOT a truck route.

Option 2 was selected by 71 individuals who do not represent all of the affected stakeholders and neighborhoods. Option 2 is not a community preferred plan because TxDOT has NOT to considered the impact that this project will have on the surrounding community.

(Per Texas Transportation Code, §201.811(a)(5)); check each of the following boxes that apply to you:	
☐ I am employed by TxDOT	
☐ I do business with TxDOT	
☐ I could benefit monetarily from the project or other item about which I am commenting	
The second state of the second state and attended to the second by second state of the second	

The environmental review, consultation, and other actions required by applicable Federal environmental laws for this project are being, or have been, carried-out by TxDOT pursuant to 23 U.S.C. 327 and a Memorandum of Understanding dated December 16, 2014, and executed by FHWA and TxDOT.

ADDRESS:



Proposed Intersection Improvement
State Highway (SH) 78 (Garland Road/East Grand Avenue) at Gaston Avenue
Dallas County, Texas
CSJ: 0009-02-067
November 13, 2018

The Texas Department of Transportation is seeking your comments on the proposed project. All written comments are welcome. All written comments must be postmarked by November 28, 2018.

Please Print

I oppose TxDOT's current Option 2 design because it disrupts the current balance of traffic between Gaston and Grand. Specifically, I am opposed to the current plan because:

- Option 2 re-aligns Garland Road directly onto Gaston Avenue, making Gaston the more accessible route and directing a larger proportion of traffic onto it.
- It removes the straight alignment of Garland/Grand and thereby impedes direct access to I-30, South Dallas and Downtown.
- . It forces drivers who wish to remain on Grand and reach I-30 to take a left turn to do so.
- It removes a full lane of traffic from Garland to Grand through the intersection, thereby disproportionally burdening Gaston Avenue.
- It encourages commercial trucks wishing to reach I-30 and Downtown to leave SH78 a designated truck route – and take Gaston Avenue, a smaller roadway that is NOT a truck route.

Option 2 was selected by 71 individuals who do not represent all of the affected stakeholders and neighborhoods. Option 2 is not a community preferred plan because TxDOT has NOT to considered the impact that this project will have on the surrounding community.

(Per Texas Transportation Code, §201.811(a)(5)): check each of the following boxes that apply to you:	
☐ I am employed by TxDOT	
☐ I do business with TxDOT	
<ul> <li>! could benefit monetarily from the project or other item about which I am commenting</li> </ul>	
The environmental review, consultation, and other actions required by applicable Federal environmental laws for	r thi
project are being, or have been, carried-out by TxDOT pursuant to 23 U.S.C. 327 and a Memorandu	m o
Understanding dated December 16, 2014, and executed by FHWA and TyDOT.	

NAME:	Sioux	Honniz		
ADDRESS:				
CITY				



Proposed Intersection Improvement
State Highway (SH) 78 (Garland Road/East Grand Avenue) at Gaston Avenue
Dallas County, Texas
CSJ: 0009-02-067
November 13, 2018

The Texas Department of Transportation is seeking your comments on the proposed project. All written comments are welcome. All written comments must be postmarked by November 28, 2018.

Please Print

I oppose TxDOT's current Option 2 design because it disrupts the current balance of traffic between Gaston and Grand. Specifically, I am opposed to the current plan because:

- Option 2 re-aligns Garland Road directly onto Gaston Avenue, making Gaston the more accessible route and directing a larger proportion of traffic onto it.
- It removes the straight alignment of Garland/Grand and thereby impedes direct access to I-30, South Dallas and Downtown.
- It forces drivers who wish to remain on Grand and reach I-30 to take a left turn to do so.
- It removes a full lane of traffic from Garland to Grand through the intersection, thereby disproportionally burdening Gaston Avenue.
- It encourages commercial trucks wishing to reach I-30 and Downtown to leave SH78 a designated truck
   route and take Gaston Avenue, a smaller roadway that is NOT a truck route.

Option 2 was selected by 71 individuals who do not represent all of the affected stakeholders and neighborhoods. Option 2 is not a community preferred plan because TxDOT has NOT to considered the impact that this project will have on the surrounding community.

Per Texas Transportation Code, §201.811(a	)(5)): check e	ach of the following be	exes that apply to yo	ou:
I am employed by TxDOT				
I do business with TxDOT				
I could benefit monetarily from the project	or other item	about which I am con	nmenting	
The environmental review, consultation, and project are being, or have been, carried- Understanding dated December 16, 2014, a	out by TxDC	T pursuant to 23 U	.S.C. 327 and a	
NAME:	John	Isaacson	Joh o	
ADDRESS:				



Proposed Intersection Improvement
State Highway (SH) 78 (Garland Road/East Grand Avenue) at Gaston Avenue
Dallas County, Taxas
CSJ: 0009-02-067
November 13, 2018

The Texas Department of Transportation is seeking your comments on the proposed project. All written comments are welcome. All written comments must be postmerked by November 28, 2018.

Please Print

I oppose TxDOTs current Option 2 design because it disrupts the current belance of traffic between Gaston and Grand. Specifically, I am opposed to the current plan because:

- Option 2 re-aligns Garland Road directly onto Gaston Avenue, making Gaston the more accessible route and directing a larger proportion of traffic onto it.
- It removes the straight alignment of Garland/Grand and thereby impedes direct access to I-30, South Dallas and Downtown.
- It forces drivers who wish to remain on Grand and reach I-30 to take a left turn to do so.
- It removes a full lane of traffic from Garland to Grand through the intersection, thereby disproportionally burdening Gaston Avenue.
- It encourages commercial trucks wishing to reach I-30 and Downtown to leave SH78 a designated truck
   route and take Gaston Avenue, a smaller roadway that is NOT a truck route.

Option 2 was selected by 71 individuals who do not represent all of the affected stakeholders and neighborhoods. Option 2 is not a community preferred plan because TxDOT has NOT to considered the impact that this project will have on the surrounding community.

(Per Texas Transportation Code	r. §201.811(a)(5)); check each of the following	g boxes that apply to you:
☐ I am employed by TxDOT		
☐ I do business with TxDOT		
<ul> <li>I could benefit monetarily fro</li> </ul>	m the project or other item about which I am	commenting
project are being, or have b	sultation, and other actions required by application, carried out by TxDOT pursuant to 23 or 16, 2014, and executed by FHWA and TxDO	T. ANITA LINNEY- SAACSON
	ADDRESS:	
	200	



Proposed Intersection Improvement
State Highway (SH) 78 (Garland Road/East Grand Avenue) at Gaston Avenue
Dallas County, Texas
CSJ: 0009-02-067
November 13, 2018

The Texas Department of Transportation is seeking your comments on the proposed project. All written comments are welcome. All written comments must be postmarked by November 28, 2018.

Please Print

I oppose TxDOT's current Option 2 design because it disrupts the current balance of traffic between Gaston and Grand. Specifically, I am opposed to the current plan because:

- Option 2 re-aligns Gariand Road directly onto Gaston Avenue, making Gaston the more accessible route and directing a larger proportion of traffic onto it.
- It removes the straight alignment of Garland/Grand and thereby impedes direct access to I-30, South Dallas and Downtown.
- It forces drivers who wish to remain on Grand and reach I-30 to take a left turn to do so.
- It removes a full lane of traffic from Garland to Grand through the intersection, thereby disproportionally burdening Gaston Avenue.
- It encourages commercial trucks wishing to reach I-30 and Downtown to leave SH78 a designated truck route – and take Gaston Avenue, a smaller roadway that is NOT a truck route.

Option 2 was selected by 71 individuals who do not represent all of the affected stakeholders and neighborhoods. Option 2 is not a community preferred plan because TxDOT has NOT to considered the impact that this project will have on the surrounding community.

(Per Texas Transportation Code, §201.811(a)(5)): check each of the following boxes that apply to you:
☐ I am employed by TxDOT
☐ I do business with TxDOT
I could benefit monetarily from the project or other item about which I am commenting

The environmental review, consultation, and other actions required by applicable Federal environmental laws for this project are being, or have been, carried-out by TxDOT pursuant to 23 U.S.C. 327 and a Memorandum of Understanding dated December 16, 2014, and executed by FHWA and TxDOT.

NAME: JEFF BAYON

CITY: 1



Proposed Intersection Improvement
State Highway (SH) 78 (Garland Road/East Grand Avenue) at Gaston Avenue
Dallas County, Texas
CSJ: 0009-02-067
November 13, 2018

The Texas Department of Transportation is seeking your comments on the proposed project. All written comments are welcome. All written comments must be postmerked by November 28, 2018.

Please Print

i oppose TxDOTs current Option 2 design because it disrupts the current balance of traffic between Gaston and Grand. Specifically, I am opposed to the current plan because:

- Option 2 re-aligns Garland Road directly onto Gaston Avenue, making Gaston the more accessible route and directing a larger proportion of traffic onto it.
- It removes the straight elignment of Garland/Grand and thereby impedes direct access to I-30, South Dallas and Downtown.
- . It forces drivers who wish to remain on Grand and reach I-30 to take a left turn to do so.
- It removes a full lane of traffic from Garland to Grand through the intersection, thereby disproportionally burdening Gaston Avenue.
- It encourages commercial trucks wishing to reach I-30 and Downtown to leave SH78 a designated truck route – and take Gaston Avenue, a smaller roadway that is NOT a truck route.

Option 2 was selected by 71 individuals who do not represent all of the affected stakeholders and neighborhoods. Option 2 is not a community preferred plan because TxDOT has NOT to considered the impact that this project will have on the surrounding community.

(Fer Texas Transportation Code, 9201.6.	LI(a)(3)). Check esch of the following boxes that apply to you.
☐ I am employed by TxDOT	
☐ I do business with TxDOT	
I could benefit monetarily from the pro	ject or other item about which I am commenting
project are being, or have been, carr Understanding dated December 16, 201	and other actions required by applicable Federal environmental laws for this fied-out by TxDOT pursuant to 23 U.S.C. 327 and a Memorandum of 4, and executed by FHWA and TxDOT.

device Code \$204 944(nVSW shock such of the following haven that pools to see

ADDRESS:

CITY



Proposed Intersection Improvement
State Highway (SH) 78 (Garland Road/East Grand Avenue) at Gaston Avenue
Dallas County, Texas
CSJ: 0009-02-067
November 13, 2018

The Texas Department of Transportation is seeking your comments on the proposed project. All written comments are welcome. All written comments must be postmarked by November 28, 2018.

Please Print

I oppose TxDOTs current Option 2 design because it disrupts the current belance of traffic between Gaston and Grand. Specifically, I am opposed to the current plan because:

- Option 2 re-aligns Garland Road directly onto Gaston Avenue, making Gaston the more accessible route and directing a larger proportion of traffic onto it.
- It removes the straight alignment of Garland/Grand and thereby impedes direct access to I-30, South Dallas and Downtown.
- It forces drivers who wish to remain on Grand and reach I-30 to take a left turn to do so.
- It removes a full lane of traffic from Garland to Grand through the intersection, thereby disproportionally burdening Gaston Avenue.
- It encourages commercial trucks wishing to reach I-30 and Downtown to leave SH78 a designated truck route – and take Gaston Avenue, a smaller roadway that is NOT a truck route.

Option 2 was selected by 71 individuals who do not represent all of the affected stakeholders and neighborhoods. Option 2 is not a community preferred plan because TxDOT has NOT to considered the impact that this project will have on the surrounding community.

(Per Texas Transportation Code, §201.811(a)(5)): check each of the following boxes that apply to you:
☐ I am employed by TxDOT
☐ I do business with TxDOT
☐ I could benefit monetarily from the project or other Item about which I am commenting
The environmental review, consultation, and other actions required by applicable Federal environmental laws for t

The environmental review, consultation, and other actions required by applicable Federal environmental laws for this project are being, or have been, carried-out by TxDOT pursuant to 23 U.S.C. 327 and a Memorandum of Understanding dated December 16, 2014, and executed by FHWA and TxDOT.

NAME	Donna Gualardo	
ADDRESS:		
CITY:		



Proposed Intersection Improvement
State Highway (SH) 78 (Gariand Road/East Grand Avenue) at Gaston Avenue
Dallas County, Texas
CSJ: 0009-02-067
November 13, 2018

The Texas Department of Transportation is seeking your comments on the proposed project. All written comments are welcome. All written comments must be postmarked by November 28, 2018.

Please Print

I oppose TxDQT's current Option 2 design because it disrupts the current balance of traffic between Gaston and Grand. Specifically, I am opposed to the current plan because:

- Option 2 re-aligns Gariand Road directly onto Gaston Avenue, making Gaston the more accessible route and directing a larger proportion of traffic onto it.
- It removes the straight alignment of Garland/Grand and thereby impedes direct access to I-30, South Dallas and Downtown.
- It forces drivers who wish to remain on Grand and reach I-30 to take a left turn to do so.
- It removes a full lane of traffic from Garland to Grand through the intersection, thereby disproportionally burdening Gaston Avenue.
- It encourages commercial trucks wishing to reach I-30 and Downtown to leave SH78 a designated truck route — and take Gaston Avenue, a smaller roadway that is NOT a truck route.

Option 2 was selected by 71 Individuals who do not represent all of the affected stakeholders and neighborhoods. Option 2 is not a community preferred plan because TxDOT has NOT to considered the impact that this project will have on the surrounding community.

(Per Texas Transportation Code, §201.811(a)(5)): check each of the following boxes that apply to you:	
☐ I am employed by TxDQT	
☐ I do business with TxDOT	
I could benefit monetarily from the project or other item about which I am commenting	

The environmental review, consultation, and other actions required by applicable Federal environmental laws for this project are being, or have been, carried-out by TxDOT pursuant to 23 U.S.C. 327 and a Memorandum of Understanding dated December 16, 2014, and executed by FHWA and TxDOT.

NAME:	Jesse	Barrer	a	
ADDRESS:				
City:				



Proposed Intersection Improvement
State Highway (SH) 78 (Garland Road/East Grand Avenue) at Gaston Avenue
Dallas County, Texas
CSJ: 0009-02-067
November 13, 2018

The Texas Department of Transportation is seeking your comments on the proposed project. All written comments are welcome. All written comments must be postmarked by November 28, 2018.

Please Print

I oppose TxDOT's current Option 2 design because it disrupts the current balance of traffic between Gaston and Grand. Specifically, I am opposed to the current plan because:

- Option 2 re-aligns Gariand Road directly onto Gaston Avenue, making Gaston the more accessible route and directing a larger proportion of traffic onto it.
- It removes the straight alignment of Garland/Grand and thereby impedes direct access to I-30, South Dallas and Downtown.
- It forces drivers who wish to remain on Grand and reach I-30 to take a left turn to do so.
- It removes a full lane of traffic from Garland to Grand through the Intersection, thereby disproportionally burdening Gaston Avenue.
- It encourages commercial trucks wishing to reach I-30 and Downtown to leave SH78 a designated truck route – and take Gaston Avenue, a smaller roadway that is NOT a truck route.

Option 2 was selected by 71 individuals who do not represent all of the affected stakeholders and neighborhoods. Option 2 is not a community preferred plan because TxDOT has NOT to considered the impact that this project will have on the surrounding community.

re reads transportation code, 3201.011(a)(3), create about the following boxes that apply to you.
☐ I am employed by TxDOT
I do business with TxDOT
I could benefit monetarily from the project or other item about which I am commenting
The environmental review, consultation, and other actions required by applicable Federal environmental laws for this project are being, or have been, carried-out by TxDOT pursuant to 23 U.S.C. 327 and a Memorandum of
Inderstanding dated December 16, 2014, and executed by FHWA and TxDOT.

and \$201 \$15(aVEV); check each of the following haves that each to usual

NAME: Aaron Guglardo
ADDRESS:
CITY:



Proposed Intersection Improvement
State Highway (SH) 78 (Garland Road/East Grand Avenue) at Gaston Avenue
Dallas County, Texas
CSJ: 0009-02-067
November 13, 2018

The Texas Department of Transportation is seeking your comments on the proposed project. All written comments are welcome. All written comments must be postmarked by November 28, 2018.

Please Print

I oppose TxDOT's current Option 2 design because it disrupts the current belance of traffic between Gaston and Grand. Specifically, I am opposed to the current plan because:

- Option 2 re-aligns Garland Road directly onto Gaston Avenue, making Gaston the more accessible route and directing a larger proportion of traffic onto it.
- It removes the straight alignment of Garland/Grand and thereby impedes direct access to I-30, South Dallas and Downtown.
- . It forces drivers who wish to remain on Grand and reach I-30 to take a left turn to do so.
- It removes a full lane of traffic from Garland to Grand through the intersection, thereby disproportionally burdening Gaston Avenue.
- It encourages commercial trucks wishing to reach I-30 and Downtown to leave SH78 a designated truck route – and take Gaston Avenue, a smaller roadway that is NOT a truck route.

Option 2 was selected by 71 individuals who do not represent all of the affected stakeholders and neighborhoods. Option 2 is not a community preferred plan because TxDOT has NOT to considered the impact that this project will have on the surrounding community.

(Per Texas Transportation Code, §201.811(a)(5)): check each of the following boxes that apply to you:
☐ I am employed by TxDOT
☐ I do business with TxDOT
☐ I could benefit monetarily from the project or other item about which I am commenting
The environmental review, consultation, and other actions required by applicable Federal environmental laws to

The environmental review, consultation, and other actions required by applicable Federal environmental laws for this project are being, or have been, carried-out by TxDOT pursuant to 23 U.S.C. 327 and a Memorandum of Understanding dated December 16, 2014, and executed by FHWA and TxDOT.

NAME	Claire	Kkin	
ADDRESS:			
City:			



Proposed Intersection Improvement
State Highway (SH) 78 (Garland Road/East Grand Avenue) at Gaston Avenue
Dellas County, Texas
CSJ: 0009-02-067
November 13, 2018

The Texas Department of Transportation is seeking your comments on the proposed project. All written comments are welcome. All written comments must be postmerked by November 28, 2018.

Please Print

I oppose TxDOT's current Option 2 design because it disrupts the current balance of traffic between Gaston and Grand. Specifically, I am opposed to the current plan because:

- Option 2 re-aligns Gariand Road directly onto Gaston Avenue, making Gaston the more accessible route and directing a larger proportion of traffic onto it.
- It removes the straight alignment of Garland/Grand and thereby impedes direct access to I-30, South Dallas and Downtown.
- It forces drivers who wish to remain on Grand and reach I-30 to take a left turn to do so.
- It removes a full lane of traffic from Garland to Grand through the intersection, thereby disproportionally burdening Gaston Avenue.
- It encourages commercial trucks wishing to reach I-30 and Downtown to leave SH78 a designated truck route – and take Gaston Avenue, a smaller roadway that is NOT a truck route.

Option 2 was selected by 71 individuals who do not represent all of the affected stakeholders and neighborhoods. Option 2 is not a community preferred plan because TxDOT has NOT to considered the impact that this project will have on the surrounding community.

(Per Texas Transportation Code, §201.811(a)(5)): check each of the following boxes that apply to you:	
☐ I am employed by TxDOT	
☐ I do business with TxDOT	
☐ I could benefit monetarily from the project or other item about which I am commenting	

The environmental review, consultation, and other actions required by applicable Federal environmental laws for this project are being, or have been, carried-out by TxDOT pursuant to 23 U.S.C. 327 and a Memorandum of Understanding dated December 16, 2014, and executed by FHWA and TxDOT.

NAME:	SONJA	STARON	
ADDRESS:			
City:			



Proposed Intersection Improvement
State Highway (SH) 78 (Garland Road/East Grand Avenue) at Gaston Avenue
Dallas County, Texas
CSJ: 0009-02-067
November 13, 2018

The Texas Department of Transportation is seeking your comments on the proposed project. All written comments are welcome. All written comments must be postmarked by November 28, 2018.

Please Print

I oppose TxDOT's current Option 2 design because it disrupts the current balance of traffic between Gaston and Grand. Specifically, I am opposed to the current plan because:

- Option 2 re-aligns Garland Road directly onto Gaston Avenue, making Gaston the more accessible route and directing a larger proportion of traffic onto it.
- It removes the straight alignment of Garland/Grand and thereby impedes direct access to I-30, South Dallas and Downtown.
- . It forces drivers who wish to remain on Grand and reach I-30 to take a left turn to do so.
- It removes a full lane of traffic from Garland to Grand through the intersection, thereby disproportionally burdening Gaston Avenue.
- It encourages commercial trucks wishing to reach 1-30 and Downtown to leave SH76 a designated truck route – and take Gaston Avenue, a smaller roadway that is NOT a truck route.

Option 2 was selected by 71 individuals who do not represent all of the affected stakeholders and neighborhoods. Option 2 is not a community preferred plan because TxDOT has NOT to considered the impact that this project will have on the surrounding community.

(Per Texas Transportation Code, §201.811(a)(5)): check each of the following boxes that apply to you:
□ I am employed by TxDOT
☐ I do business with TxDOT
☐ I could benefit monetarily from the project or other item about which I am commenting
The environmental review, consultation, and other actions required by applicable Federal environmental laws for this project are being, or have been, carried-out by TxDOT pursuant to 23 U.S.C. 327 and a Memorandum of
Understanding dated December 16, 2014, and executed by FHWA and TxDOT.
0 1

ADDRESS:



Proposed Intersection Improvement
State Highway (SH) 78 (Garland Road/East Grand Avenue) at Gaston Avenue
Dailas County, Texas
CSJ: 0009-02-067
November 13, 2018

The Texas Department of Transportation is seeking your comments on the proposed project. All written comments are welcome. All written comments must be postmarked by November 28, 2018.

Please Print

I oppose TxDOT's current Option 2 design because it disrupts the current balance of traffic between Gaston and Grand. Specifically, I am opposed to the current plan because:

- Option 2 re-aligns Garland Road directly onto Gaston Avenue, making Gaston the more accessible route and directing a larger proportion of traffic onto it.
- It removes the straight alignment of Garland/Grand and thereby impedes direct access to I-30, South Dallas and Downtown.
- . It forces drivers who wish to remain on Grand and reach I-30 to take a left turn to do so.
- It removes a full lane of traffic from Garland to Grand through the intersection, thereby disproportionally burdening Gaston Avenue.
- It encourages commercial trucks wishing to reach I-30 and Downtown to leave SH78 a designated truck route – and take Gaston Avenue, a smaller roadway that is NOT a truck route.

Option 2 was selected by 71 individuals who do not represent all of the affected stakeholders and neighborhoods. Option 2 is not a community preferred plan because TxDOT has NOT to considered the impact that this project will have on the surrounding community.

(Per Texas Transporta	tion Code, §201.811(a)(5)): check each of the following boxes that apply to you:
☐ I am employed by 7	COOT
☐ I do business with	XDOT
☐ I could benefit mor	etarily from the project or other item about which I am commenting
The environmental re	iew, consultation, and other actions required by applicable Federal environmental laws for this
project are being, o	have been, carried-out by TxDOT pursuant to 23 U.S.C. 327 and a Memorandum of
Understanding dated	December 16, 2014, and executed by FHWA and TxDOT.

ADDRESS:



Proposed Intersection Improvement
State Highway (SH) 78 (Garland Road/East Grand Avenue) at Gaston Avenue
Dallas County, Texas
CSJ: 0009-02-067
November 13, 2018

The Texas Department of Transportation is seeking your comments on the proposed project. All written comments are welcome. All written comments must be postmarked by November 28, 2018.

Please Print

I oppose TxDOTs current Option 2 design because it disrupts the current balance of traffic between Gaston and Grand. Specifically, I am opposed to the current plan because:

- Option 2 re-aligns Garland Road directly onto Gaston Avenue, making Gaston the more accessible route and directing a larger proportion of traffic onto it.
- It removes the straight alignment of Garland/Grand and thereby impedes direct access to I-30, South Dallas and Downtown.
- . It forces drivers who wish to remain on Grand and reach I-30 to take a left turn to do so.
- It removes a full lane of traffic from Garland to Grand through the intersection, thereby disproportionally burdening Gaston Avenue.
- It encourages commercial trucks wishing to reach I-30 and Downtown to leave SH78 a designated truck route – and take Gaston Avenue, a smaller roadway that is NOT a truck route.

Option 2 was selected by 71 individuals who do not represent all of the affected stakeholders and neighbor-hoods. Option 2 is not a community preferred plan because TxDOT has NOT to considered the impact that this project will have on the surrounding community.

(Per Texas Transportation Code, §201.B11(a)(5)); check each of the following boxes that apply to you:
☐ I am employed by TxDOT
O I do business with TxDOT
I could benefit monetarily from the project or other item about which I am commenting
The environmental review, consultation, and other actions required by applicable Federal environmental laws for the project are being, or have been, carried-out by TxDOT pursuant to 23 U.S.C. 327 and a Memorandum of Understanding dated December 16, 2014, and executed by FHWA and TxDOT.

NAME: Malloy Lewy
Address:



Proposed Intersection Improvement
State Highway (SH) 78 (Garland Road/East Grand Avenue) at Gaston Avenue
Dallas County, Texas
CSJ: 0009-02-067
November 13, 2018

The Texas Department of Transportation is seeking your comments on the proposed project. All written comments are welcome. All written comments must be postmarked by November 28, 2018.

Please Print

I oppose TxDOT's current Option 2 design because it disrupts the current balance of traffic between Gaston and Grand. Specifically, I am opposed to the current plan because:

- Option 2 re-aligns Garland Road directly onto Gaston Avenue, making Gaston the more accessible route and directing a larger proportion of traffic onto it.
- It removes the straight alignment of Garland/Grand and thereby impedes direct access to I-30, South Dallas and Downtown.
- It forces drivers who wish to remain on Grand and reach I-30 to take a left turn to do so.
- It removes a full lane of traffic from Garland to Grand through the intersection, thereby disproportionally burdening Gaston Avenue.
- It encourages commercial trucks wishing to reach I-30 and Downtown to leave SH78 a designated truck route – and take Gaston Avenue, a smaller roadway that is NOT a truck route.

Option 2 was selected by 71 individuals who do not represent all of the affected stakeholders and neighborhoods. Option 2 is not a community preferred plan because TxDOT has NOT to considered the impact that this project will have on the surrounding community.

Per Texas Transport	ation Code, §201.811(8	)(5)): check ea	ich of the following t	oxes that apply to yo	ou:
I am employed by	TXDOT				
l do business with					
🗆 I could benefit mo	netarity from the project	or other item	about which I am co	mmenting	
project are being,	wiew, consultation, and or have been, carried- December 16, 2014, a	out by TXDOT	pursuant to 23	U.S.C. 327 and a f	
	Name:	Lainen	Munay	r	
	ADDRESS:				



Proposed Intersection Improvement
State Highway (SH) 78 (Garland Road/East Grand Avenue) at Gaston Avenue
Dallas County, Texas
CSJ: 0009-02-067
November 13, 2018

The Texas Department of Transportation is seeking your comments on the proposed project. All written comments are welcome.

All written comments must be postmarked by November 28, 2018.

I do not support Option 2. Tx DOT's own reports suggest that it would create more traffic on Gaston Ave. Gaston Ave is a residental street lined with not only single family. Momes, but hundreds of quartments. Those apartments are full of children and most of them cross Gaston on fout each day to and from school. A residental street is not a viable substitute for a high now, especially when there is already a perfectly good and already underused one, SH 78.

□ I am employed by TxDOT
 □ I do business with TxDOT
 □ I could benefit monetarily from the project or other item about which I am commenting

(Per Texas Transportation Code, §201.811(a)(5)); check each of the following boxes that apply to you:

The environmental review, consultation, and other actions required by applicable Federal environmental laws for this project are being, or have been, carried-out by TxDOT pursuant to 23 U.S.C. 327 and a Memorandum of Understanding dated December 16, 2014, and executed by FHWA and TxDOT.

NAME:	Juanita Alvarado	
ADDRESS:		
0.00		
CITY:		



Proposed Intersection Improvement
State Highway (SH) 78 (Garland Road/East Grand Avenue) at Gaston Avenue
Dallas County, Texas
CSJ: 0009-02-067
November 13, 2018

Please Print	
I papose Optron 2. I have obildren that	
cross Gaston to get to school Gaston is	
already an extremely busy street. Forcing	
more traffic through the unich tockend an	1
la i storet til t i an i al dier e ense	
down a street that many children cross	_
to get to school would be creating a danger	ous
Time bomb.	
(Day Tayon Transportation Code, \$201.011/aVEV), about each of the fallowing haven that push to your	
(Per Texas Transportation Code, §201.811(a)(5)): check each of the following boxes that apply to you: ☐ I am employed by TxDOT	
☐ I do business with TxDOT	
☐ I could benefit monetarily from the project or other item about which I am commenting	
The environmental review, consultation, and other actions required by applicable Federal environmental laws to project are being, or have been, carried-out by TxDOT pursuant to 23 U.S.C. 327 and a Memorand Understanding dated December 16, 2014, and executed by FHWA and TxDOT.	
NAME: Dalia Rivera	
Address:	



Proposed Intersection Improvement
State Highway (SH) 78 (Garland Road/East Grand Avenue) at Gaston Avenue
Dallas County, Texas
CSJ: 0009-02-067
November 13, 2018

The Texas Department of Transportation is seeking your comments on the proposed project. All written comments are welcome. All written comments must be postmarked by November 28, 2018.

Please Print

Formula Defina 2. It changes traffice flow in a way that has a negative effect on a broad area. Ix Dot has not performed a Community Impact Analysis Study. This means they have not assessed the impact of local or suburban traffic beyond the intersection nor have they considered troader environmental, or community impacts to residents businesses, neighborhoods, community facilities, slhods, pedestrian or cyclists.

(Per Texas Transportation Code, §201.811(a)(5)): check each of the following boxes that apply to you:

| I am employed by TxDOT | I do business with TxDOT |
| I could benefit monetarily from the project or other item about which I am commenting

The environmental review, consultation, and other actions required by applicable Federal environmental laws for this project are being, or have been, carried-out by TxDOT pursuant to 23 U.S.C. 327 and a Memorandum of Understanding dated December 16, 2014, and executed by FHWA and TxDOT.

NAME: Exic Alvardo

ADDRESS:

CITY:



Proposed Intersection Improvement
State Highway (SH) 78 (Garland Road/East Grand Avenue) at Gaston Avenue
Dallas County, Texas
CSJ: 0009-02-067
November 13, 2018

Please Print
I oppose Option 2 because it will encourage
more traffic onto Gaston that is already
over used instead of encouraging more traffic
to whilezed SH 78 that is currently under used
notion 2 will increase the already exsisting
Jangers to pedestrians, cyclists and home
Owners.
Per Texas Transportation Code, §201.811(a)(5)); check each of the following boxes that apply to you:
☐ I am employed by TxDOT
☐ I do business with TxDOT
☐ I could benefit monetarily from the project or other item about which I am commenting
The environmental review, consultation, and other actions required by applicable Federal environmental laws for the project are being, or have been, carried-out by TxDOT pursuant to 23 U.S.C. 327 and a Memorandum of Understanding dated December 16, 2014, and executed by FHWA and TxDDT.
NAME: Alexis Bocaneara
Address:



Proposed Intersection Improvement
State Highway (SH) 78 (Garland Road/East Grand Avenue) at Gaston Avenue
Dallas County, Texas
CSJ: 0009-02-067
November 13, 2018

The Texas Department of Transportation is seeking your comments on the proposed project. All written comments are welcome. All written comments must be postmarked by November 28, 2018.

Please Print (Per Texas Transportation Code, §201.811(a)(5)); check each of the following boxes that apply to you: ☐ I am employed by TxDOT ☐ I do business with TxDOT I could benefit monetarily from the project or other item about which I am commenting The environmental review, consultation, and other actions required by applicable Federal environmental laws for this project are being, or have been, carried-out by TxDOT pursuant to 23 U.S.C. 327 and a Memorandum of Understanding dated December 16, 2014, and executed by FHWA and TxDOT. NAME: ADDRESS:

CITY:



Proposed Intersection Improvement
State Highway (SH) 78 (Garland Road/East Grand Avenue) at Gaston Avenue
Dallas County, Texas
CSJ: 0009-02-067
November 13, 2018

The Texas Department of Transportation is seeking your comments on the proposed project. All written comments are welcome. All written comments must be postmarked by November 28, 2018.

Please Print (Per Texas Transportation Code, §201.811(a)(5)); check each of the following boxes that apply to you: ☐ I am employed by TxOOT ☐ I do business with TxDOT ☐ I could benefit monetarily from the project or other item about which I am commenting The environmental review, consultation, and other actions required by applicable Federal environmental laws for this project are being, or have been, carried-out by TxDOT pursuant to 23 U.S.C. 327 and a Memorandum of Understanding dated December 16, 2014, and executed by FHWA and TxDOT. ADDRESS: CITY:



Proposed Intersection Improvement
State Highway (SH) 78 (Garland Road/East Grand Avenue) at Gaston Avenue
Dallas County, Texas
CSJ: 0009-02-067
November 13, 2018

Please Print
I oppose Option 2. It takes the traffic from a 6 lane divided State Highway and funnels to 4 lane residental street.
(Per Texas Transportation Code, §201.811(a)(5)): check each of the following boxes that apply to you:
☐ I am employed by TxDOT ☐ I do business with TxDOT
☐ I could benefit monetarily from the project or other item about which I am commenting
The environmental review, consultation, and other actions required by applicable Federal environmental laws for this project are being, or have been, carried-out by TxDDT pursuant to 23 U.S.C. 327 and a Memorandum of Understanding dated December 16, 2014, and executed by FHWA and TxDOT.
NAME: Sue Reyes
Address:



Proposed Intersection Improvement
State Highway (SH) 78 (Garland Road/East Grand Avenue) at Gaston Avenue
Dallas County, Texas
CSJ: 0009-02-067
November 13, 2018

Blanco Brist
Please Print
I am opposed to Option 2 because it will create
more traffic in the residental and school zone
That muchildren regulary use.
The property of the state of th
(Per Texas Transportation Code, §2D1.811(a)(5)): check each of the following boxes that apply to you:
□ I am employed by TxDOT □ I do business with TxDOT
☐ I could benefit monetarily from the project or other item about which I am commenting
The environmental review, consultation, and other actions required by applicable Federal environmental laws for this project are being, or have been, carried-out by TxDDT pursuant to 23 U.S.C. 327 and a Memorandum of Understanding dated December 16, 2014, and executed by FHWA and TxDOT.
1 1
NAME: Rebeda Kangel
ADDRESS: _



Proposed Intersection Improvement
State Highway (SH) 78 (Garland Road/East Grand Avenue) at Gaston Avenue
Dallas County, Texas
CSJ: 0009-02-067
November 13, 2018

Please Print
I am opposed to Option 2. I will create more traffic on to Gaston and ultimatles through residental neighborhoods and streets used by children to wak to and from 4 schools in the area
Per Texas Transportation Code, §201.811(a)(5)): check each of the following boxes that apply to you:
☐ I do business with TxDOT
☐ I could benefit monetarily from the project or other item about which I am commenting
The environmental review, consultation, and other actions required by applicable Federal environmental laws for this project are being, or have been, carried-out by TxDOT pursuant to 23 U.S.C. 327 and a Memorandum of Understanding dated December 16, 2014, and executed by FHWA and TxDDT.
NAME: Nelida Ortez
Address:



Proposed Intersection Improvement
State Highway (SH) 78 (Garland Road/East Grand Avenue) at Gaston Avenue
Dallas County, Texas
CSJ: 0009-02-067
November 13, 2018

Please Print
I oppose Option 2 because it takes the traff:
4- Igne residental street.
(Per Texas Transportation Code, §201.811(a)(5)): check each of the following boxes that apply to you:
☐ I am employed by TxDOT
☐ I do business with TxDOT ☐ I could benefit monetarily from the project or other item about which I am commenting
The environmental review, consultation, and other actions required by applicable Federal environmental laws for this project are being, or have been, carried-out by TxDDT pursuant to 23 U.S.C. 327 and a Memorandum of Understanding dated December 16, 2014, and executed by FHWA and TxDDT.
NAME: Katherine Offitt
ADDRESS:



Proposed Intersection Improvement
State Highway (SH) 78 (Garland Road/East Grand Avenue) at Gaston Avenue
Dallas County, Texas
CSJ: 0009-02-067
November 13, 2018

The Texas Department of Transportation is seeking your comments on the proposed project. All written comments are welcome. All written comments must be postmarked by November 28, 2018.

Please Print (Per Texas Transportation Code, §201.811(a)(5)): check each of the following boxes that apply to you: ☐ I am employed by TxDOT ☐ I do business with TxDOT ☐ I could benefit monetarily from the project or other item about which I am commenting The environmental review, consultation, and other actions required by applicable Federal environmental laws for this project are being, or have been, carried-out by TxDOT pursuant to 23 U.S.C. 327 and a Memorandum of Understanding dated December 16, 2014, and executed by FHWA and TxDOT. NAME: ADDRESS: CITY:



Proposed Intersection Improvement
State Highway (SH) 78 (Garland Road/East Grand Avenue) at Gaston Avenue
Dallas County, Texas
CSJ: 0009-02-067
November 13, 2018

Please Print	
I oppose Option 2 because it ignores traffic	
projections that TXDOT themselves determines	1.
TX DOT's own calculations show that traffi	C
volumes on East Grand will equal and exceed the	2
demand on Gaston - yet Tx DOT's Option 2	
inappropriates places the focus of traffic	
diversion onto Gastan's narrow undivided 4 lanes	
rather that East Grand's wide divided 6 lane	25.
(Per Texas Transportation Code, §201.811(a)(5)): check each of the following boxes that apply to you:	
☐ I am employed by TxDOT	
☐ I do business with TxDOT	
☐ I could benefit monetarily from the project or other item about which I am commenting	
The environmental review, consultation, and other actions required by applicable Federal environmental laws project are being, or have been, carried-out by TxDOT pursuant to 23 U.S.C. 327 and a Memorand Understanding dated December 16, 2014, and executed by FHWA and TxDOT.	
NAME: Arturo Offutt Garza	
Address:	
CITY	



Proposed Intersection Improvement
State Highway (SH) 78 (Gariand Road/East Grand Avenue) at Gaston Avenue
Dallas County, Texas CSJ: 0009-02-067 November 13, 2018

The Texas Department of Transportation is seeking your comments on the proposed project. All written comments are welcome. All written comments must be postmarked by November 28, 2018.

I oppose Option 2 in its current form. It has a dual negative effect. It funnels

RETURN:

TXDOT DALLAS DISTRICT OFFICE
ATTN: LANI MARSHALL, P.E., CSJ 0009-02-067, SH 78
4777 E. U.S. HIGHWAY 80
MESQUITE, TEXAS 75150-6643

Please Print

additional traffic through many historic residentail neighborshoods. And at
the same time it makes it harder to reach the many alternate routes, both
current and planned, along Grand to access I-30, Fair Park, Deep Ellum and
downtown Dallas.
(Per Texas Transportation Code, §201.811(a)(5)): check each of the following boxes that apply to you:
l am employed by TxDOT
□ I do business with TxDOT
<ul> <li>I could benefit monetarily from the project or other item about which I am commenting</li> </ul>
The environmental review, consultation, and other actions required by applicable Federal environmental laws for this project are being, or have been, carried-out by TxDOT pursuant to 23 U.S.C. 327 and a Memorandum of Understanding dated December 16, 2014, and executed by FHWA and TxDOT.
NAME: Glenn Offutt
ADDRESS:



Proposed Intersection Improvement
State Highway (SH) 78 (Garland Road/East Grand Avenue) at Gaston Avenue
Dallas County, Texas CSJ: 0009-02-067 November 13, 2018

The Texas Department of Transportation is seeking your comments on the proposed project. All written comments are welcome. All written comments must be postmarked by November 28, 2018.

RETURN:

TxDOT DALLAS DISTRICT OFFICE
ATTN: LANI MARSHALL, P.E., CSJ 0009-02-067, SH 78
4777 E. U.S. HIGHWAY 80
MESQUITE, TEXAS 75150-6643

Please Print

I oppose Option 2 in its current form. It has a dual negative effect. It funnels			
additional traffic through many historic residentail neighborshoods. And at			
the same time it makes it harder to reach the many alternate routes, both			
current and planned, along Grand to access I-30, Fair Park, Deep Ellum and			
downtown Dallas.			
downtown Danas.			
(Per Texas Transportation Code, §201.811(a)(5)): check each of the following boxes that apply to you:			
☐ I am employed by TxDOT			
☐ I do business with TxDOT			
☐ I could benefit monetarily from the project or other item about which I am commenting			
The environmental review, consultation, and other actions required by applicable Federal environmental laws for this project are being, or have been, carried-out by TxDOT pursuant to 23 U.S.C. 327 and a Memorandum of Understanding dated December 16, 2014, and executed by FHWA and TxDOT.			
NAME: Jenny Miller			
ADDRESS:			



Proposed Intersection Improvement State Highway (SH) 78 (Garland Road/East Grand Avenue) at Gaston Avenue Dallas County, Texas CSJ: 0009-02-067 November 13, 2018

The Texas Department of Transportation is seeking your comments on the proposed project. All written comments are welcome. All written comments must be postmarked by November 28, 2018.

RETURN:

**TXDOT DALLAS DISTRICT OFFICE** ATTN: LANI MARSHALL, P.E., CSJ 0009-02-067, SH 78 4777 E. U.S. HIGHWAY 80 MESQUITE, TEXAS 75150-6643

Please Print	
I do NOT SUPPONT	OPTION & IN ITS CUMBUT FAM
AS IT FUNNELS TOO	MUCH TRAFICOW TO GASTON
AVENUE AS WELL A	AS PIVENTING COMMENCIAC
The second secon	LEET THAT IS NOT A TRUCK ROUTE
THIS PLAN ALSO FONCES	TRAFFIC WANTING TO REACH IT-30
TXOOT MUST CONSIDE	ER THE IMPACT THE PROJECT
HAS ON OUR NEIGH	BON HOD DS
(Per Texas Transportation Code, §201.811(a))  I am employed by TxDOT  I do business with TxDOT  I could benefit monetarily from the project of	(5)): check each of the following boxes that apply to you:
	other actions required by applicable Federal environmental laws for this out by TxDOT pursuant to 23 U.S.C. 327 and a Memorandum of and executed by FHWA and TxDOT.
Name:	AMES COURT
Address:	
Citta	Jame Subet



Proposed Intersection Improvement State Highway (SH) 78 (Garland Road/East Grand Avenue) at Gaston Avenue Dallas County, Texas CSJ: 0009-02-067 November 13, 2018

The Texas Department of Transportation is seeking your comments on the proposed project. All written comments are welcome. All written comments must be postmarked by November 28, 2018.

RETURN:

**TXDOT DALLAS DISTRICT OFFICE** ATTN: LANI MARSHALL, P.E., CSJ 0009-02-067, SH 78 4777 E. U.S. HIGHWAY 80

MESQUITE, TEXAS 75150-6643 Please Print I oppose Option 2 because it changes traffic flow in a way that has a negative effect on a VERY broad area. Please maintain a straight alignment between Garland Road and East Grand. (Per Texas Transportation Code, §201.811(a)(5)): check each of the following boxes that apply to you: ☐ I am employed by TxDOT ☐ I do business with TxDOT ☐ I could benefit monetarity from the project or other item about which I am commenting The environmental review, consultation, and other actions required by applicable Federal environmental laws for this project are being, or have been, carried-out by TxDDT pursuant to 23 U.S.C. 327 and a Memorandum of Understanding dated December 16, 2014, and executed by FHWA and TxDOT. M'Alester P.O.A. NAME: Dorothy Savage ADDRESS:



Proposed Intersection Improvement
State Highway (SH) 78 (Garland Road/East Grand Avenue) at Gaston Avenue
Dallas County, Texas
CSJ: 0009-02-067
November 13, 2018

Please Print
TH forces drivers who wish to
remain on Grand to 30 to
have to turn lett Mistean of
aging straight as the do, no
Bresenting another back up
10 + 10 C(1)
119)11.
(Per Texas Transportation Code, §201.811(a)(5)): check each of the following boxes that apply to you:
☐ I am employed by TxDDT
☐ I do business with TxDOT
☐ I could benefit monetarily from the project or other item about which I am commenting
The environmental review, consultation, and other actions required by applicable Federal environmental laws for this
project are being, or have been, carried-out by TxDOT pursuant to 23 U.S.C. 327 and a Memorandum of Understanding dated December 16, 2014, and executed by FHWA and TxDQT.
Shua Adamame: Jahuux I duus
ADDRESS:
CITY:



Proposed Intersection Improvement
State Highway (SH) 78 (Garland Road/East Grand Avenue) at Gaston Avenue
Dallas County, Texas
CSJ: 0009-02-067
November 13, 2018

Please Print		
THE MAIN	DRIECTION TO OFTION 2	HPPEAMS TO BE THIM IT
WILL FUNDER TRA	FIC THROUGH THE SURROUN	DING RESIDENIM NECH BOOK
PLEASE EDIUSIDER A	DUITISUM MERSULES TO M	1814 ALE THY, SULL MS
	Y STORS & STEED BUMPS IN	
· · · · · ·		
Per Texas Transportation Code, §	201.811(a)(5)): check each of the following	ing boxes that apply to you:
I am employed by TxDOT		
I do business with TxDOT	he project or other item about which I an	n commanting
project are being, or have bee		icable Federal environmental laws for this 23 U.S.C. 327 and a Memorandum of 30T.
	NAME: MICHAR STAN FO	19
1.0	DDRESS:	
	10.7	



Proposed Intersection Improvement
State Highway (SH) 78 (Garland Road/East Grand Avenue) at Gaston Avenue
Dallas County, Texas
CSJ: 0009-02-067
November 13, 2018

The Texas Department of Transportation is seeking your comments on the proposed project. All written comments are welcome. All written comments must be postmarked by November 28, 2018.

Please Print

between Gaston and Grand. Specifically, I am opposed to the current plan because:

- Option 2 re-aligns Garland Road directly onto Gaston Avenue, making Gaston the more accessible route and directing a larger proportion of traffic onto it.
- It removes the straight alignment of Garland/Grand and thereby impedes direct access to I-30, South Dallas and Downtown.
- . It forces drivers who wish to remain on Grand and reach I-30 to take a left turn to do so.
- It removes a full lane of traffic from Garland to Grand through the intersection, thereby disproportionally burdening Gaston Avenue.
- It encourages commercial trucks wishing to reach I-30 and Downtown to leave SH78 a designated truck route – and take Gaston Avenue, a smaller roadway that is NOT a truck route.

Option 2 was selected by 71 Individuals who do not represent all of the affected stakeholders and neighborhoods. Option 2 is not a community preferred plan because TxDOT has NOT to considered the impact that this project will have on the surrounding community.

(Per Texas Transportation Code, §201.811(a)(5)): check each of the following boxes that apply to you:
☐ I am employed by TxDOT
☐ I do business with TxDOT
1 could benefit monetarily from the project or other item about which I am commenting
The environmental review, consultation, and other actions required by applicable Federal environmental laws for this project are being, or have been, carried-out by TxDOT pursuant to 23 U.S.C. 327 and a Memorandum of Understanding dated December 16, 2014, and executed by FHWA and TxDOT.  NAME: ELLENE IV OAIN
Address:
City:



Proposed Intersection Improvement
State Highway (SH) 78 (Garland Road/East Grand Avenue) at Gaston Avenue
Dallas County, Texas
CSJ: 0009-02-067
November 13, 2018

The Texas Department of Transportation is seeking your comments on the proposed project. All written comments are welcome. All written comments must be postmarked by November 28, 2016.

Please Print

I am employed by TxDOT

l oppose TxDQT's current Option 2 design because it disrupts the current balance of traffic between Gaston and Grand. Specifically, I am opposed to the current plan because:

- Option 2 re-aligns Gariand Road directly onto Gaston Avenue, making Gaston the more accessible route and directing a larger proportion of traffic onto it.
- It removes the straight alignment of Garland/Grand and thereby impedes direct access to I-30, South Dallas and Downtown.
- . It forces drivers who wish to remain on Grand and reach I-30 to take a left turn to do so.
- It removes a full lane of traffic from Garland to Grand through the intersection, thereby disproportionally burdening Gaston Avenue.
- It encourages commercial trucks wishing to reach I-30 and Downtown to leave SH78 a designated truck route – and take Gaston Avenue, a smaller roadway that is NOT a truck route.

Option 2 was selected by 71 Individuals who do not represent all of the affected stakeholders and neighborhoods. Option 2 is not a community preferred plan because TxDOT has NOT to considered the impact that this project will have on the surrounding community.

(Per Texas Transportation Code, §201.811(a)(5)); check each of the following boxes that apply to you:



Proposed Intersection Improvement
State Highway (SH) 78 (Garland Road/East Grand Avenue) at Gaston Avenue
Dallas County, Texas
CSJ: 0009-02-067
November 13, 2018

The Texas Department of Transportation is seeking your comments on the proposed project. All written comments are welcome. All written comments must be postmarked by November 28, 2018.

Please Print

I oppose TxDQT's current Option 2 design because it disrupts the current balance of traffic between Gaston and Grand. Specifically, I am opposed to the current plan because:

- Option 2 re-aligns Garland Road directly onto Gaston Avenue, making Gaston the more accessible route and directing a larger proportion of traffic onto it.
- It removes the straight alignment of Garland/Grand and thereby impedes direct access to I-30, South Dallas
  and Downtown.
- . It forces drivers who wish to remain on Grand and reach i-30 to take a left turn to do so.
- It removes a full lane of traffic from Garland to Grand through the intersection, thereby disproportionally burdening Gaston Avenue.
- It encourages commercial trucks wishing to reach I-30 and Downtown to leave SH78 a designated truck route — and take Gaston Avenue, a smaller roadway that is NOT a truck route.

Option 2 was selected by 71 Individuals who do not represent all of the affected stakeholders and neighbor-hoods. Option 2 is not a community preferred plan because TxDOT has NOT to considered the impact that this project will have on the surrounding community.

and profess that leave on the state of the
(Per Texas Transportation Code, §201.811(a)(5)); check each of the following boxes that apply to you:
☐ I am employed by TxDOT
☐ I do business with TxDOT
☐ I could benefit monetarily from the project or other item about which I am commenting
The environmental review, consultation, and other actions required by applicable Federal environmental laws for this project are being, or have been, carried-out by TxDOT pursuant to 23 U.S.C. 327 and a Memorandum of Understanding dated December 16, 2014, and executed by FHWA and TxDOT.  NAME: TVALY BOLE:   Laux Data   Laux Address:
City:



Proposed Intersection Improvement

State Highway (SH) 78 (Garland Road/East Grand Avenue) at Gaston Avenue

Dallas County, Texas CSJ: 0009-02-067 November 13, 2018

The Texas Department of Transportation is seeking your comments on the proposed project. All written comments are welcome. All written comments must be postmarked by November 28, 2018.

RETURN:

TXDOT DALLAS DISTRICT OFFICE
ATTN: LANI MARSHALL, P.E., CSJ 0009-02-067, SH 78
4777 E. U.S. HIGHWAY 80
MESQUITE, TEXAS 75150-6643

Please Print

I oppose Option 2 in its current form. It has a dual negative effect. It funnels
additional traffic through many historic residentail neighborshoods. And at
the same time it makes it harder to reach the many alternate routes, both
current and planned, along Grand to access I-30, Fair Park, Deep Ellum and
downtown Dallas.
(Per Texas Transportation Code, §201.811(a)(5)); check each of the following boxes that apply to you:
☐ I am employed by TxDOT
☐ I do business with TxDOT
☐ I could benefit monetarily from the project or other item about which I am commenting
The environmental review, consultation, and other actions required by applicable Federal environmental laws for this project are being, or have been, carried-out by TxDOT pursuant to 23 U.S.C. 327 and a Memorandum of Understanding dated December 16, 2014, and executed by FHWA and TxDOT.
NAME: JANOS GANCES
ADDRESS:
CITY:



Proposed Intersection Improvement
State Highway (SH) 78 (Garland Road/East Grand Avenue) at Gaston Avenue
Dallas County, Texas
CSJ: 0009-02-067
November 13, 2018

The Texas Department of Transportation is seeking your comments on the proposed project. All written comments are welcome. All written comments must be postmarked by November 28, 2018.

Please Print

Loppose TxDQT's current Option 2 design because it disrupts the current belance of traffic between Gaston and Grand. Specifically, I am opposed to the current plan because:

- Option 2 re-aligns Gariand Road directly onto Gaston Avenue, making Gaston the more accessible route and directing a larger proportion of traffic onto it.
- It removes the straight alignment of Garland/Grand and thereby impedes direct access to I-30, South Datles
  and Downtown.
- . It forces drivers who wish to remain on Grand and reach I-30 to take a left turn to do so.
- It removes a full lane of traffic from Garland to Grand through the intersection, thereby disproportionally burdening Gaston Avenue.
- It encourages commercial trucks wishing to reach I-30 and Downtown to leave SH78 a designated truck route – and take Gaston Avenue, a smaller roadway that is NOT a truck route.

Option 2 was selected by 71 individuals who do not represent all of the affected stakeholders and neighborhoods. Option 2 is not a community preferred plan because TxDOT has NOT to considered the impact that this project will have on the surrounding community.

(Per Texas Transportation Code, §201.811(a)(5)); check each of the following boxes that apply to you:

☐ I am employed by TxDOT	
I do business with TxDOT	
<ul> <li>I could benefit monetarily from</li> </ul>	the project or other item about which I am commenting
project are being, or have been	ation, and other actions required by applicable Federal environmental laws for this n, carried-out by TxDOT pursuant to 23 U.S.C. 327 and a Memorandum of 6, 2014, and executed by FHWA and TxDOT.
	NAME EVIC ROBERTS



Proposed Intersection Improvement
State Highway (SH) 78 (Garland Road/East Grand Avenue) at Gaston Avenue
Dallas County, Taxas
CSJ: 0009-02-087
November 13, 2018

The Texas Department of Transportation is seeking your comments on the proposed project. All written comments are welcome. All written comments must be postmarked by November 28, 2018.

Please Print

I oppose TxDQT's current Option 2 design because it disrupts the current balance of traffic between Gaston and Grand. Specifically, I am opposed to the current plan because:

- Option 2 re-aligns Garland Road directly onto Gaston Avenue, making Gaston the more accessible route and directing a larger proportion of traffic onto it.
- It removes the straight alignment of Garland/Grand and thereby impedes direct access to I-30, South Datles
  and Downtown.
- . It forces drivers who wish to remain on Grand and reach I-30 to take a left turn to do so.
- It removes a full lane of traffic from Garland to Grand through the intersection, thereby disproportionally burdening Gaston Avenue.
- It encourages commercial trucks wishing to reach I-30 and Downtown to leave SH78 a designated truck route — and take Gaston Avenue, a smaller roadway that is NOT a truck route.

Option 2 was selected by 71 individuals who do not represent all of the affected stakeholders and neighborhoods. Option 2 is not a community preferred plan because TxDOT has NOT to considered the impact that this project will have on the surrounding community.

(Per Texas Transportation Code, §201.811(a)(5)): check each of the following boxes that apply to you:
☐ 1 am employed by TxDOT
☐ I do business with TxDOT
I could benefit monetarily from the project or other item about which I am commenting
The environmental review, consultation, and other actions required by applicable Federal environmental taws for this project are being, or have been, carried-out by TxDOT pursuant to 23 U.S.C. 321 and a Memorragium of Understanding dated December 16, 2014, and executed by FHWA and TxDOT.  NAME: ) out to Boxes   Lawy -
ADDRESS:
CITY:



Proposed Intersection Improvement
State Highway (SH) 78 (Garland Road/East Grand Avenue) at Gaston Avenue
Dallas County, Texas
CSJ: 0009-02-067
November 13, 2018

I GARGE IXEARS BOTTON #3 FOR THE FORMANY:
O MOET TEATHER THEETED ON TO A RESIDENTIAL STREET FROM A STATE HIGHORY
B) MOSE TRATIC ON A RESIDENTIAL STREET HIST TRAVELS. THEOLOGY & SCHOOL ZONES, A HOSPITAL 2 PORT & EVENTUALLY A TWO LAWE (1 THAN WAY)
TO SEFUE COMMUTERS AS A SHIFT OUT TO
NO SPHOW # 3
(Per Texas Transportation Code, §201.811(a)(5)): check each of the following boxes that apply to you:  ☐ I am employed by TxDOT  ☐ I do business with TxDOT
□ I could benefit monetarily from the project or other item about which I am commenting  The environmental review, consultation, and other actions required by applicable Federal environmental laws for the project are being, or have been, carried-out by TxDOT pursuant to 23 U.S.C. 327 and a Memorandum Understanding dated December 16, 2014, and executed by FHWA and TxDOT.
NAME: Fill Milliams Address:



Proposed Intersection Improvement
State Highway (SH) 78 (Garland Road/East Grand Avenue) at Gaston Avenue
Dallas County, Texas CSJ: 0009-02-067 November 13, 2018

The Texas Department of Transportation is seeking your comments on the proposed project. All written comments are welcome. All written comments must be postmarked by November 28, 2018.

RETURN:

ADDRESS:

TXDOT DALLAS DISTRICT OFFICE
ATTN: LANI MARSHALL, P.E., CSJ 0009-02-067, SH 78
4777 E. U.S. HIGHWAY 80
MESQUITE, TEXAS 75150-6643

Please Print

I oppose Option 2 in its current form. It has a dual negative effect. It funnels
additional traffic through many historic residentail neighborshoods. And at
the same time it makes it harder to reach the many alternate routes, both
current and planned, along Grand to access I-30, Fair Park, Deep Ellum and
downtown Dallas.
(Per Texas Transportation Code, §201.811(a)(5)): check each of the following boxes that apply to you:
☐ I am employed by TxDDT
☐ I do business with TxDOT
☐ I could benefit monetarily from the project or other item about which I am commenting
The environmental review, consultation, and other actions required by applicable Federal environmental laws for this project are being, or have been, carried-out by TxDOT pursuant to 23 U.S.C. 327 and a Memorandum of Understanding dated December 16, 2014, and executed by FHWA and TxDOT.
NAME: Brittam Grines



Proposed Intersection Improvement

State Highway (SH) 78 (Garland Road/East Grand Avenue) at Gaston Avenue

Dallas County, Texas CSJ: 0009-02-067 November 13, 2018

The Texas Department of Transportation is seeking your comments on the proposed project. All written comments are welcome.

All written comments must be postmarked by November 28, 2018.

RETURN:

TXDOT DALLAS DISTRICT OFFICE ATTN: LANI MARSHALL, P.E., CSJ 0009-02-067, SH 78 4777 E. U.S. HIGHWAY 80

MESQUITE, TEXAS 75150-6643

Please Print	
I oppose Opti	on 2 as it is currently drawn. Give us a compromise plan that
appropriately	calms speeds through our neighborhoods, shopping districts,
and communi	ity facilities. Focus on SAFETY for everyone -NOT SPEED for a
few.	
(Per Texas Transportation	n Code, §201.811(a)(5)): check each of the following boxes that apply to you:
☐ I am employed by TxD	ОТ
☐ I do business with TxD	
☐ I could benefit moneta	arily from the project or other item about which I am commenting
project are being, or h	N, consultation, and other actions required by applicable Federal environmental laws for this have been, carried-out by TxDOT pursuant to 23 U.S.C. 327 and a Memorandum of cember 16, 2014, and executed by FHWA and TxDOT.  NAME:
	Address:
	Cirry:



Proposed Intersection Improvement
State Highway (SH) 78 (Garland Road/East Grand Avenue) at Gaston Avenue
Dallas County, Texas
CSJ: 0009-02-067
November 13, 2018

The Texas Department of Transportation is seeling your comments on the proposed project. All written comments are welcome. All written comments must be postmarked by November 28, 2018.

Please Print

I oppose TxDQT's current Option 2 design because it disrupts the current balance of traffic between Gaston and Grand. Specifically, I am opposed to the current plan because:

- Option 2 re-aligns Garland Road directly onto Gaston Avenue, making Gaston the more accessible route and directing a larger proportion of traffic onto it.
- It removes the streight alignment of Garland/Grand and theraby impedes direct access to I-30, South Dattes and Downtown.
- . It forces drivers who wish to remain on Grand and reach I-30 to take a left turn to do so.
- It removes a full lane of traffic from Garland to Grand through the intersection, thereby disproportionally burdening Gaston Avenue.
- It encourages commercial trucks wishing to reach i-30 and Downtown to leave SH78 a designated truck
   route and take Gaston Avenue, a smaller roadway that is NOT a truck route.

Option 2 was selected by 71 Individuals who do not represent all of the affected stakeholders and neighborhoods. Option 2 is not a community preferred plan because TxDOT has NOT to considered the impact that this project will have on the surrounding community.

(Per Texas Transportation Code, §201.811(a)(5)); check each of the following boxes that apply to you:

U lam	emp	loyec c	y IXU	O.													
Ildo	busin	1835 Wi	th TxC	TOC													
O I cou	id be	nefit n	nonet	arily fo	om the	e project or	othe	er item a	bout which	hla	m cc	mmen	ting				
The en	vironi	mental	revie	w, 001	suitat	ion, and oth	ner a	ctions re	equired by	app	lical	de Fed	ierai e	nviro	nm	ental laws for	this
project	ere	being.	or !	have	been.	carried-out	by	TXDOT	pursuant	10	23	U.S.C.	327	and	8	Memorandum	of
· ladam	tandi	ng date	ed De	cemb	Pr 16	2014 and	PYP	cuted by	FHWA AN	d Ty	DOT						

NAME Quentin Hartley
ADDRESS:



Proposed Intersection Improvement
State Highway (SH) 78 (Garland Road/East Grand Avenue) at Gaston Avenue
Dallas County, Texas
CSJ: 0009-02-067
November 13, 2018

The Texas Department of Transportation is seeking your comments on the proposed project. All written comments are welcome. All written comments must be postmarked by November 28, 2018.

oppose TxDOT's current Option 2 design because it disrupts the current balance of traffic between Gaston and Grand. Specifically, I am opposed to the current plan because:

- Option 2 re-aligns Garland Road directly onto Gaston Avenue, making Gaston the more accessible route and directing a larger proportion of traffic onto it.
- It removes the straight alignment of Garland/Grand and thereby impedes direct access to I-30, South Dallas
  and Downtown.
- It forces drivers who wish to remain on Grand and reach I-30 to take a left turn to do so.
- It removes a full lane of traffic from Garland to Grand through the intersection, thereby disproportionally burdening Gaston Avenue.
- It encourages commercial trucks wishing to reach I-30 and Downtown to leave SH78 a designated truck
   route and take Gaston Avenue, a smaller roadway that is NOT a truck route.

Option 2 was selected by 71 individuals who do not represent all of the affected stakeholders and neighbor-hoods. Option 2 is not a community preferred plan because TxDOT has NOT to considered the impact that this project will have on the surrounding community.

(Per Texas Transportation Code, \$201.811(a)(5)); check each of the following hoves that apply to your

(1 of Texas Transportation Gode, 3201.011(6)(0)), Greak Cauli of the Tonowing Goxes that apply to 300.
☐ I am employed by TxDOT
☐ I do business with TxDOT
☐ I could benefit monetarily from the project or other item about which I am commenting
The environmental review, consultation, and other actions required by applicable Federal environmental laws for this project are being, or have been, carried-out by TxDOT pursuant to 23 U.S.C. 327 and a Memorandum of Understanding dated December 16, 2014, and executed by FHWA and TxDOT.  NAME:  ADDRESS:
CITY: 10



Proposed Intersection Improvement
State Highway (SH) 78 (Garland Road/East Grand Avenue) at Gaston Avenue
Dailas County, Texas CSJ: 0009-02-067 November 13, 2018

The Texas Department of Transportation is seeking your comments on the proposed project. All written comments are welcome. All written comments must be postmarked by November 28, 2018.

RETURN:

TXDOT DALLAS DISTRICT OFFICE
ATTN: LANI MARSHALL, P.E., CSJ 0009-02-067, SH 78
4777 E. U.S. HIGHWAY 80
MESQUITE, TEXAS 75150-6643

I oppose Option 2 in its current form. It has a dual negative effect. It funnels
additional traffic through many historic residentail neighborshoods. And at
the same time it makes it harder to reach the many alternate routes, both
current and planned, along Grand to access I-30, Fair Park, Deep Ellum and
downtown Dallas.
(Per Texas Transportation Code, §201.811(a)(5)): check each of the following boxes that apply to you:
☐ I am employed by TxDOT
☐ I do business with TxDOT
<ul> <li>I could benefit monetarily from the project or other item about which I am commenting</li> </ul>
The environmental review, consultation, and other actions required by applicable Federal environmental laws for this project are being, or have been, carried-out by TxDDT pursuant to 23 U.S.C. 327 and a Memorandum of Understanding dated December 16, 2014, and executed by FHWA and TxDOT.
NAME: OUL
Address:



Proposed Intersection Improvement State Highway (SH) 78 (Garland Road/East Grand Avenue) at Gaston Avenue **Dallas County, Texas** CSJ: 0009-02-067 November 13, 2018

The Texas Department of Transportation is seeking your comments on the proposed project. All written comments are welcome. All written comments must be postmarked by November 28, 2018.

riease rimt
I OPPOSE OPTION 2. I have lived on
Gaston Avenue in the same house for 30 years
and have seen the steady increase in traffic on
my street. I refer to it as "Gaston Highway" because
MANY times I cannot get out of my driveway.
If this option is approved, it will deliberately
redirect and increase traffic from a six lane direct
path to I 30 to a residential, 4 lane street. We
have elementary - high school age children who walk
to and from school on this mostly RESIDENTIAL
Street. DO NOT PUT THEIR LIVES IN FURTHER
DANGER. Drivers treat this street as a highway and drive
WAY too fast. PLEASE DO THE RIGHT THING!!!  (Per Texas Transportation Code, §201.811(a)(5)): check each of the following boxes that apply to you:
☐ I am employed by TxDOT
☐ I do business with TxDOT ☐ I could benefit monetarily from the project or other item about which I am commenting
The environmental review consultation, and other actions required by applicable Federal environmental laws for this

NAME:	Cinda	Bailey		
ADDRESS:				
CITY				



Proposed Intersection Improvement
State Highway (SH) 78 (Garland Road/East Grand Avenue) at Gaston Avenue
Dallas County, Texas
CSJ: 0009-02-067
November 13, 2018

The Texas Department of Transportation is seeking your comments on the proposed project. All written comments are welcome. All written comments must be postmarked by November 28, 2018.

I oppose TxDOT's current Option 2 design because it disrupts the current balance of traffic between Gaston and Grand. Specifically, I am opposed to the current plan because:

- Option 2 re-aligns Garland Road directly onto Gaston Avenue, making Gaston the more accessible route and directing a larger proportion of traffic onto it.
- It removes the straight alignment of Garland/Grand and thereby impedes direct access to I-30, South Dallas and Downtown.
- · It forces drivers who wish to remain on Grand and reach I-30 to take a left turn to do so.
- It removes a full lane of traffic from Garland to Grand through the intersection, thereby disproportionally burdening Gaston Avenue.
- It encourages commercial trucks wishing to reach I-30 and Downtown to leave SH78 a designated truck
   route and take Gaston Avenue, a smaller roadway that is NOT a truck route.

Option 2 was selected by 71 individuals who do not represent all of the affected stakeholders and neighbor-hoods. Option 2 is not a community preferred plan because TxDOT has NOT to considered the impact that this project will have on the surrounding community.

(Per Texas Transportation Code, §2D1.811(a)(5)): check each of the following boxes that apply to you:

☐ I am employed by TxDOT

☐ I do business with TxDOT
☐ I could benefit monetarily from the project or other item about which I am commenting
The environmental review, consultation, and other actions required by applicable Federal environmental laws for this project are being, or have been, carried-out by TxDOT pursuant to 23 U.S.C. 327 and a Memorandum of Understanding dated December 16, 2014, and executed by FHWA and TxDOT.  NAME:  ADDRESS:



Proposed Intersection Improvement

State Highway (SH) 78 (Garland Road/East Grand Avenue) at Gaston Avenue

Dallas County, Texas CSJ: 0009-02-067 November 13, 2018

The Texas Department of Transportation is seeking your comments on the proposed project. All written comments are welcome. All written comments must be postmarked by November 28, 2018.

Language Ontion 2 in its current form. It has a dual negative effect. It funnals

RETURN:

**TXDOT DALLAS DISTRICT OFFICE** 

ATTN: LANI MARSHALL, P.E., CSJ 0009-02-087, SH 78

4777 E. U.S. HIGHWAY 80

MESQUITE, TEXAS 75150-6643

Please Print

Toppose Option 2 in its current form. It has a dual negative effect, it furnies
additional traffic through many historic residentail neighborshoods. And at
the same time it makes it harder to reach the many alternate routes, both
current and planned, along Grand to access 1-30, Fair Park, Deep Ellum and
downtown Dallas.
(Per Texas Transportation Code, §201.811(a)(5)): check each of the following boxes that apply to you:
☐ I am employed by TxDOT
☐ I do business with TxDOT
☐ I could benefit monetarily from the project or other item about which I am commenting
The environmental review, consultation, and other actions required by applicable Federal environmental laws for the project are being, or have been, carried-out by TxDOT pursuant to 23 U.S.C. 327 and a Memorandum of Understanding dated December 16, 2014, and executed by FHWA and TxDOT.

NAME: STEPHANIE STANLEY

ADDRESS:



Proposed Intersection Improvement
State Highway (SH) 78 (Garland Road/East Grand Avenue) at Gaston Avenue
Dallas County, Texas
CSJ: 0009-02-067
November 13, 2018

The Texas Department of Transportation is seeking your comments on the proposed project. All written comments are welcome. All written comments must be postmarked by November 28, 2018.

Please Print It SEEMS TO ME THAT THE PROPOSED "OPTION 2" PLAN
TO ADDRESS TRAFFIC & SAFETY ISSUES AT THE HIGHWAY 18/GAST
INTERSECTION WOULD INCREASE TRAFFIC ON GASTON AVENUE.
THESE CHANGES WOULD ONLY TRANSFER THESE ISSUES INTO A
PRIMARILY RESIDENTIAL & HISTORIC NEIGHBORHOOD
PLEASE DON'T OVERLOAD GASTON AVENUE WITH THIS
TRAFFIC. KEEP THIS TRAFFIC, HIGHWAY to INTERSTATE,
4
in the chart of th
(Per Texas Transportation Code, §201.811(a)(5)): check each of the following boxes that apply to you:
☐ I am employed by TxDOT
☐ I do business with TxDOT
☐ I could benefit monetarily from the project or other item about which I am commenting
The environmental review, consultation, and other actions required by applicable Federal environmental laws for this project are being, or have been, carried-out by TxDOT pursuant to 23 U.S.C. 327 and a Memorandum of Understanding dated December 16, 2014, and executed by FHWA and TxDOT.
NAME: MABLE STANLEY
Address:



Proposed Intersection Improvement
State Highway (SH) 78 (Garland Road/East Grand Avenue) at Gaston Avenue
Dallas County, Texas
CSJ: 0009-02-067
November 13, 2018

The Texas Department of Transportation is seeking your comments on the proposed project. All written comments are welcome. All written comments must be postmarked by November 28, 2018.

AN UNEVEN distribution of traffic on to faston Pel
which is already congreted with traffic long term. This would increase the difficulty to getting in and out of pusinesses and traveler safety.
(Per Texas Transportation Code, §201.811(a)(5)): check each of the following boxes that apply to you:  ☐ I am employed by TxDOT ☐ I do business with TxDOT ☐ I could benefit monetarily from the project or other item about which I am commenting
The environmental review, consultation, and other actions required by applicable Federal environmental laws for this project are being, or have been, carried-out by TxDOT pursuant to 23 U.S.C. 327 and a Memorandum of Understanding dated December 16, 2014, and executed by FHWA and TxOOT.
NAME: AShley Jones Address:



Proposed Intersection Improvement
State Highway (SH) 78 (Garland Road/East Grand Avenue) at Gaston Avenue
Dallas County, Texas CSJ: 0009-02-067 November 13, 2018

The Texas Department of Transportation is seeking your comments on the proposed project. All written comments are welcome. All written comments must be postmarked by November 28, 2018.

RETURN:

CITY:

TXDOT DALLAS DISTRICT OFFICE
ATTN: LANI MARSHALL, P.E., CSJ 0009-02-067, SH 78
4777 E. U.S. HIGHWAY 80
MESQUITE, TEXAS 75150-6843

I oppose Option 2 in its current form. It has a dual negative effect. It funnels
additional traffic through many historic residentail neighborshoods. And at
the same time it makes it harder to reach the many alternate routes, both
current and planned, along Grand to access 1-30, Fair Park, Deep Ellum and
downtown Dallas.
(Per Texas Transportation Code, §201.811(a)(5)); check each of the following boxes that apply to you:
☐ I am employed by TxDOT
☐ I do business with TxDOT
<ul> <li>I could benefit monetarily from the project or other item about which I am commenting</li> </ul>
The environmental review, consultation, and other actions required by applicable Federal environmental laws for this project are being, or have been, carried-out by TxDOT pursuant to 23 U.S.C. 327 and a Memorandum of Understanding dated December 16, 2014, and executed by FHWA and TxDOT.
NAME: martin Berhman
Address:



Proposed Intersection Improvement
State Highway (SH) 78 (Garland Road/East Grand Avenue) at Gaston Avenue
Dallas County, Texas CSJ: 0009-02-067 November 13, 2018

The Texas Department of Transportation is seeking your comments on the proposed project. All written comments are welcome. All written comments must be postmarked by November 28, 2018.

RETURN:
TxDOT DALLAS DISTRICT OFFICE
ATTN: LANI MARSHALL, P.E., CSJ 0009-02-067, SH 78
4777 E. U.S. HIGHWAY 80
MESQUITE, TEXAS 75150-6643

I oppose Option 2 in its current form. It has a dual negative effect. It funnels
additional traffic through many historic residentail neighborshoods. And at
the same time it makes it harder to reach the many alternate routes, both
current and planned, along Grand to access I-30, Fair Park, Deep Ellum and
downtown Dallas.
(Per Texas Transportation Code, §201.811(a)(5)): check each of the following boxes that apply to you:
I am employed by TxDOT
☐ I do business with TxDOT
□ I could benefit monetarily from the project or other item about which I am commenting
The environmental review, consultation, and other actions required by applicable Federal environmental laws for this project are being, or have been, carried-out by TxDOT pursuant to 23 U.S.C. 327 and a Memorandum of Understanding dated December 16, 2014, and executed by FHWA and TxDOT.
NAME: CARRY OFFERT CONTO
Address:



Proposed Intersection Improvement
State Highway (SH) 78 (Garland Road/East Grand Avenue) at Gaston Avenue
Dallas County, Texas CSJ: 0009-02-067 November 13, 2018

The Texas Department of Transportation is seeking your comments on the proposed project. All written comments are welcome. All written comments must be postmarked by November 28, 2018.

RETURN:

TXDOT DALLAS DISTRICT OFFICE
ATTN: LANI MARSHALL, P.E., CSJ 0009-02-067, SH 78
4777 E. U.S. HIGHWAY 80
MESQUITE, TEXAS 75150-6643

I oppose Option 2 in its current form. It has a dual negative effect. It funnel	
additional traffic through many historic residentail neighborshoods. And a	-
the same time it makes it harder to reach the many alternate routes, both	
current and planned, along Grand to access I-30, Fair Park, Deep Ellum an	d
downtown Dallas.	-
	_
	_
(Per Texas Transportation Code, §201.811(a)(5)); check each of the following boxes that apply to you:	
☐ I am employed by TxDOT	
☐ I do business with TxDOT	
I could benefit monetarily from the project or other item about which I am commenting	
The environmental review, consultation, and other actions required by applicable Federal environmental laws for project are being, or have been, carried-out by TxDDT pursuant to 23 U.S.C. 327 and a Memorandum Understanding dated December 16, 2014, and executed by FHWA and TxDOT.  NAME:	
MAINE.	
Address:	
0	



Proposed Intersection Improvement
State Highway (SH) 78 (Garland Road/East Grand Avenue) at Gaston Avenue
Dallas County, Texas CSJ: 0009-02-067 November 13, 2018

The Texas Department of Transportation is seeking your comments on the proposed project. All written comments are welcome. All written comments must be postmarked by November 28, 2018.

RETURN:
TxDOT DALLAS DISTRICT OFFICE
ATTN: LANI MARSHALL, P.E., CSJ 0009-02-067, SH 78
4777 E. U.S. HIGHWAY 80
MESQUITE, TEXAS 75150-6643

I oppose Option 2 in its current form. It has a dual negative effect. It funne	els
additional traffic through many historic residentail neighborshoods. And	
the same time it makes it harder to reach the many alternate routes, both	
current and planned, along Grand to access 1-30, Fair Park, Deep Ellum a	ind
downtown Dallas.	
	_
	_
	_
(Per Texas Transportation Code, §201.811(a)(5)): check each of the following boxes that apply to you:	
☐ I am employed by TxDDT ☐ I do business with TxDOT	
☐ I could benefit monetarily from the project or other item about which I am commenting	
The environmental review, consultation, and other actions required by applicable Federal environmental laws for project are being, or have been, carried-out by TxDOT pursuant to 23 U.S.C. 327 and a Memorandu Understanding dated December 16, 2014, and executed by FHWA and TxDOT.	
NAME: M / QXh (le 1) 1 Qe y Solce X l.	
Address:	



Proposed Intersection Improvement
State Highway (SH) 78 (Garland Road/East Grand Avenue) at Gaston Avenue
Dallas County, Texas
CSJ: 0009-02-067
November 13, 2018

The Texas Department of Transportation is seeking your comments on the proposed project. All written comments are welcome. All written comments must be postmarked by November 28, 2018.

Please Print	
20 ppuse agra 3	_
V	_
	_
(Per Texas Transportation Code, §201.811(a)(5)): check each of the following boxes that apply to you:	
☐ I am employed by TxDOT ☐ I do business with TxDOT	
☐ I could benefit monetarily from the project or other item about which I am commenting	
The environmental review, consultation, and other actions required by applicable Federal environmental laws for project are being, or have been, carried-out by TxDOT pursuant to 23 U.S.C. 327 and a Memorandur Understanding dated December 16, 2014, and executed by FHWA and TxDOT.  NAME:	
Address:	
CITY:	



Proposed Intersection Improvement
State Highway (SH) 78 (Garland Road/East Grand Avenue) at Gaston Avenue
Dallas County, Texas
CSJ: 0009-02-067
November 13, 2018

The Texas Department of Transportation is seeking your comments on the proposed project. All written comments are welcome.

All written comments must be postmarked by November 28, 2018.

Please Print	I .	ppose	oprior	2		
		,				
-						
	-					
					1 1111	
		*	-			
-	_					
	-					
(Per Texas Tran	sportation C	ode. §201.811	L(a)(5)); check ea	ach of the following t	ooxes that apply to	vou:
☐ I am employ		3-1	-(-/(-///			,
☐ I do busines						
☐ I could bene	fit monetarily	from the proje	ect or other item	about which I am co	mmenting	
project are be	eing, or hav	e been, carrie	ed-out by TxDO	required by applicat T pursuant to 23 by FHWA and TxDOT.	U.S.C. 327 and a	
		NAME	SERVIT	HAR GIAG	٤	
IN	7	Address				

CITY:



Proposed Intersection Improvement
State Highway (SH) 78 (Garland Road/East Grand Avenue) at Gaston Avenue
Dallas County, Texas
CSJ: 0009-02-067
November 13, 2018

The Texas Department of Transportation is seeking your comments on the proposed project. All written comments are welcome. All written comments must be postmarked by November 28, 2018.

Please Print
Foppose optim #2
(Per Texas Transportation Code, §201.811(a)(5)): check each of the following boxes that apply to you:
☐ I am employed by TxDOT
☐ I do business with TxDOT
☐ I could benefit monetarily from the project or other item about which I am commenting
The environmental review, consultation, and other actions required by applicable Federal environmental laws for the project are being, or have been, carried-out by TxDOT pursuant to 23 U.S.C. 327 and a Memorandum Understanding dated December 16, 2014, and executed by FHWA and TxDOT.
NAME: KELLY TOMOUN.
ADDRESS:

CITY:



Proposed Intersection Improvement
State Highway (SH) 78 (Garland Road/East Grand Avenue) at Gaston Avenue
Dallas County, Texas
CSJ: 0009-02-067
November 13, 2018

The Texas Department of Transportation is seeking your comments on the proposed project. All written comments are welcome. All written comments must be postmarked by November 28, 2018.

Please Print
10000000000000000000000000000000000000
I propse potion #2.
- COPTON TO THE TOTAL THE TOTAL TO THE TOTAL THE TOTAL TO THE TOTAL TH
(Per Texas Transportation Code, §201.811(a)(5)): check each of the following boxes that apply to you:
☐ I am employed by TxDOT
☐ I do business with TxDOT ☐ I could benefit monetarily from the project or other item about which I am commenting
T could benefit monetarily from the project of other item about which I am commenting
The environmental review, consultation, and other actions required by applicable Federal environmental laws for this project are being, or have been, carried-out by TxDOT pursuant to 23 U.S.C. 327 and a Memorandum of Understanding dated December 16, 2014, and executed by FHWA and TxDOT.
NAME: Ca Jonathan Toman
Address:
City:



**Proposed Intersection Improvement** State Highway (SH) 78 (Garland Road/East Grand Avenue) at Gaston Avenue **Dallas County, Texas** CSJ: 0009-02-067 November 13, 2018

The Texas Department of Transportation is seeking your comments on the proposed project. All written comments are welcome. All written comments must be postmarked by November 28, 2018.

Please Print
100000 0pho12
(Per Texas Transportation Code, §201.811(a)(5)): check each of the following boxes that apply to you:
☐ I am employed by TxDOT
☐ I do business with TxDOT
☐ I could benefit monetarily from the project or other item about which I am commenting
The environmental review, consultation, and other actions required by applicable Federal environmental laws for this project are being, or have been, carried-out by TxDOT pursuant to 23 U.S.C. 327 and a Memorandum of

Understanding dated December 16, 2014, and executed by FHWA and TxDOT.

ADDRESS: CITY:



Proposed Intersection Improvement
State Highway (SH) 78 (Garland Road/East Grand Avenue) at Gaston Avenue
Dallas County, Texas
CSJ: 0009-02-067
November 13, 2018

The Texas Department of Transportation is seeking your comments on the proposed project. All written comments are welcome.

All written comments must be postmarked by November 28, 2018.

Please Print I oppose of	7
11 / /, ,	
<u>.                                    </u>	
(Per Texas Transportation Code, §201.811(a)(5)):	check each of the following boxes that apply to you:
☐ I am employed by TxDOT	
☐ I do business with TxDOT	
☐ I could benefit monetarily from the project or of	ther item about which I am commenting
	er actions required by applicable Federal environmental laws for this by TxDOT pursuant to 23 U.S.C. 327 and a Memorandum of executed by FHWA and TxDOT.
NAME: E/	IL HARBIANE ,
Address:	
Constitution .	



Proposed Intersection improvement
State Highway (SH) 78 (Garland Road/East Grand Avenue) at Gaston Avenue
Dallas County, Texas
CSJ: 0009-02-067
November 13, 2018

The Texas Department of Transportation is seeking your comments on the proposed project. All written comments are welcome. All written comments must be postmarked by November 28, 2018.

Please Print
1 oppose option 2
• • • • • • • • • • • • • • • • • • • •
(Per Texas Transportation Code, §201.811(a)(5)): check each of the following boxes that apply to you:
☐ I am employed by TxDOT
<ul> <li>□ I do business with TxDOT</li> <li>□ I could benefit monetarily from the project or other item about which I am commenting</li> </ul>
The environmental review, consultation, and other actions required by applicable Federal environmental laws for the project are being, or have been, carried-out by TxDOT pursuant to 23 U.S.C. 327 and a Memorandum of Understanding dated December 16, 2014, and executed by FHWA and TxDOT.
NAME: Melissa Vule
Address:



**Proposed Intersection Improvement** State Highway (SH) 78 (Garland Road/East Grand Avenue) at Gaston Avenue **Dallas County, Texas** CSJ: 0009-02-067 November 13, 2018

The Texas Department of Transportation is seeking your comments on the proposed project. All written comments are welcome. All written comments must be postmarked by November 28, 2018.

Please Print
1 oppose apport
(Per Texas Transportation Code, §201.811(a)(5)): check each of the following boxes that apply to you:
☐ I am employed by TxDOT
☐ I do business with TxDOT
☐ I could benefit monetarily from the project or other item about which I am commenting
The environmental review, consultation, and other actions required by applicable Federal environmental laws for this project are being, or have been, carried-out by TxDOT pursuant to 23 U.S.C. 327 and a Memorandum of

Understanding dated December 16, 2014, and executed by FHWA and TxDOT.

NAME:	san Illa		
Address:			
CITY:		- 30	



Proposed Intersection Improvement
State Highway (SH) 78 (Garland Road/East Grand Avenue) at Gaston Avenue
Dallas County, Texas
CSJ: 0009-02-067
November 13, 2018

The Texas Department of Transportation is seeking your comments on the proposed project. All written comments are welcome.

All written comments must be postmarked by November 28, 2018.

Please Print	I oppose Oppose 2
100	
N. S	
	ration Code, §201.811(a)(5)): check each of the following boxes that apply to you:
<ul><li>□ I am employed by</li><li>□ I do business with</li></ul>	
☐ I could benefit mo	onetarily from the project or other item about which I am commenting
project are being,	eview, consultation, and other actions required by applicable Federal environmental laws for this or have been, carried-out by TxDOT pursuant to 23 U.S.C. 327 and a Memorandum of d December 16, 2014, and executed by FHWA and TxDOT.
	NAME: DIVON SCHULTZ
	Address:

CITY:



Proposed Intersection Improvement
State Highway (SH) 78 (Garland Road/East Grand Avenue) at Gaston Avenue
Dallas County, Texas
CSJ: 0009-02-067
November 13, 2018

The Texas Department of Transportation is seeking your comments on the proposed project. All written comments are welcome.

All written comments must be postmarked by November 28, 2018.

Please Print I oppose Option2	_
	_
	_
	_
-	
	_
(Per Texas Transportation Code, §201.811(a)(5)): check each of the following boxes that apply to you:	
☐ I am employed by TxDOT	
<ul> <li>I do business with TxDOT</li> <li>I could benefit monetarily from the project or other item about which I am commenting</li> </ul>	
The environmental review, consultation, and other actions required by applicable Federal environmental laws for a project are being, or have been, carried-out by TxDOT pursuant to 23 U.S.C. 327 and a Memorandum Understanding dated December 16, 2014, and executed by FHWA and TxDOT.	
NAME: 14/14 (7,12502)	
Address:	



Proposed Intersection Improvement
State Highway (SH) 78 (Garland Road/East Grand Avenue) at Gaston Avenue
Dallas County, Texas
CSJ: 0009-02-067
November 13, 2018

The Texas Department of Transportation is seeking your comments on the proposed project. All written comments are welcome. All written comments must be postmarked by November 28, 2018.

Please Print Is prove Option 2.
······································
(Per Texas Transportation Code, §201.811(a)(5)): check each of the following boxes that apply to you:
☐ I am employed by TxOOT
<ul> <li>I do business with TxDOT</li> <li>I could benefit monetarily from the project or other item about which I am commenting</li> </ul>
The environmental review, consultation, and other actions required by applicable Federal environmental laws for th project are being, or have been, carried-out by TxDOT pursuant to 23 U.S.C. 327 and a Memorandum Understanding dated December 16, 2014, and executed by FHWA and TxDOT.
NAME: ELIZABETH SHINN
Address:
City:



Proposed Intersection Improvement
State Highway (SH) 78 (Garland Road/East Grand Avenue) at Gaston Avenue
Dallas County, Texas
CSJ: 0009-02-067
November 13, 2018

The Texas Department of Transportation is seeking your comments on the proposed project. All written comments are welcome. All written comments must be postmarked by November 28, 2018.

Please Print Tomos Se of 1120 2
- Toppe so office to
(Per Texas Transportation Code, §201.811(a)(5)): check each of the following boxes that apply to you:
☐ I am employed by TxDOT ☐ I do business with TxDOT
☐ I could benefit monetarily from the project or other item about which I am commenting
The environmental review, consultation, and other actions required by applicable Federal environmental laws for this project are being, or have been, carried-out by TxDOT pursuant to 23 U.S.C. 327 and a Memorandum of Understanding dated December 16, 2014, and executed by FHWA and TxDOT.
NAME: Lovi Braunstein
Address:
CITY



Proposed Intersection Improvement
State Highway (SH) 78 (Garland Road/East Grand Avenue) at Gaston Avenue
Dallas County, Texas
CSJ: 0009-02-067
November 13, 2018

The Texas Department of Transportation is seeking your comments on the proposed project. All written comments are welcome.

All written comments must be postmarked by November 28, 2018.

Please Print				
Contrel	Psilarum Steaf	t I oppos.	· Option 2	
			·	
-				
(Per Texas Tra	ansportation Code, §20	01.811(a)(5)): check eac	h of the following boxes	that apply to you:
	oyed by TxDOT ess with TxDOT			
		e project or other item al	oout which I am commer	nting
project are	being, or have been,		pursuant to 23 U.S.C.	deral environmental laws for this 327 and a Memorandum of
		NAME: Julie ?	warnstein	
	AD	DRESS:		
		CITY:		2.1



Proposed Intersection Improvement
State Highway (SH) 78 (Garland Road/East Grand Avenue) et Gaston Avenue
Dallas County, Texas
CSJ: 0009-02-067
November 13, 2018

The Texas Department of Transportation is seeking your comments on the proposed project. All written comments are welcome. All written comments must be postmarked by November 28, 2018.

Please Print

I oppose TxDOT's current Option 2 design because it disrupts the current balance of traffic between Gaston and Grand. Specifically, I am opposed to the current plan because:

- Option 2 re-aligns Gariand Road directly onto Gaston Avenue, making Gaston the more accessible route and directing a larger proportion of traffic onto it.
- It removes the straight alignment of Garland/Grand and thereby impedes direct access to I-30, South Dallas and Downtown.
- . It forces drivers who wish to remain on Grand and reach I-30 to take a left turn to do so.
- It removes a full lane of traffic from Garland to Grand through the intersection, thereby disproportionally burdening Gaston Avenue.
- It encourages commercial trucks wishing to reach I-30 and Downtown to leave SH78 a designated truck route – and take Gaston Avenue, a smaller roadway that is NOT a truck route.

Option 2 was selected by 71 individuals who do not represent all of the affected stakeholders and neighborhoods. Option 2 is not a community preferred plan because TxDOT has NOT to considered the impact that this project will have on the surrounding community.

(Per Texas Transportation Code, §201.811(a)(5)): check each of the following boxes that apply to you:	
O I am employed by TxDOT	
O I do business with TxDOT	
I could benefit monetarily from the project or other Item about which I am commenting	
The environmental review, consultation, and other actions required by applicable Federal environmental laws	c 1

The environmental review, consultation, and other actions required by applicable Federal environmental laws for this project are being, or have been, carried-out by TxDOT pursuant to 23 U.S.C. 327 and a Memorandum of Understanding dated December 16, 2014, and executed by FHWA and TxDOT.

NAME: Helen Reeves
ADDRESS:
CITY:



Proposed Intersection Improvement
State Highway (SH) 78 (Garland Road/East Grand Avenue) at Gaston Avenue
Dallas County, Texas
CSJ: 0009-02-067
November 13, 2015

The Texas Department of Transportation is seeking your comments on the proposed project. All written comments are welcome. All written comments must be postmarked by November 28, 2018.

Please Print

I oppose TxDOT's current Option 2 design because it disrupts the current balance of traffic between Gaston and Grand. Specifically, I am opposed to the current plan because:

- Option 2 re-aligns Gariand Road directly onto Gaston Avenue, making Gaston the more accessible route and directing a larger proportion of traffic onto it.
- It removes the straight alignment of Garland/Grand and thereby impedes direct access to I-30, South Dallas and Downtown.
- . It forces drivers who wish to remain on Grand and reach I-30 to take a left turn to do so.
- It removes a full lane of traffic from Garland to Grand through the intersection, thereby disproportionally burdening Gaston Avenue.
- It encourages commercial trucks wishing to reach I-30 and Downtown to leave SH78 a designated truck route – and take Gaston Avenue, a smaller roadway that is NOT a truck route.

Option 2 was selected by 71 individuals who do not represent all of the affected stakeholders and neighborhoods. Option 2 is not a community preferred plan because TxDOT has NOT to considered the impact that this project will have on the surrounding community.

(Per Texas Transportation Code, §201.811(a)(5)); check each of the following boxes that apply to you:	
☐ I am employed by TxDOT	
☐ I do business with TxDOT	
I could benefit monetarity from the project or other item about which I am commenting	
Accordance to the control of the con	

NAME:	Bill Keeves	
ADDRESS:		
City		



Proposed Intersection Improvement
State Highway (SH) 78 (Garland Road/East Grand Avenue) at Gaston Avenue
Dallas County, Texas
CSJ: 0009-02-067
November 13, 2018

The Texas Department of Transportation is seeking your comments on the proposed project. All written comments are welcome. All written comments must be postmerked by November 28, 2018.

Please Print

I oppose TxDOT's current Option 2 design because it disrupts the current balance of traffic between Gaston and Grand. Specifically, I am opposed to the current plan because:

- Option 2 re-aligns Garland Road directly onto Gaston Avenue, making Gaston the more accessible route and directing a larger proportion of traffic onto it.
- It removes the straight alignment of Garland/Grand and thereby impedes direct access to I-30, South Dallas and Downtown.
- . It forces drivers who wish to remain on Grand and reach I-30 to take a left turn to do so.
- It removes a full lane of traffic from Garland to Grand through the intersection, thereby disproportionally burdening Gaston Avenue.
- It encourages commercial trucks wishing to reach I-30 and Downtown to leave SH78 a designated truck route – and take Gaston Avenue, a smaller roadway that is NOT a truck route.

Option 2 was selected by 71 individuals who do not represent all of the affected stakeholders and neighborhoods. Option 2 is not a community preferred plan because TxDOT has NOT to considered the impact that this project will have on the surrounding community.

(Per Texas Transportation Code, §201.811(a)(5)): check each of the following boxes that apply to you:
☐ I am employed by TxDOT
☐ I do business with TxDOT
□ I could benefit monetarily from the project or other item about which I am commenting

The environmental review, consultation, and other actions required by applicable Federal environmental laws for this project are being, or have been, carried-out by TxDOT pursuant to 23 U.S.C. 327 and a Memorandum of Understanding dated December 16, 2014, and executed by FHWA and TxDOT.

NAME: ALISON TERLOCIU
ADDRESS:



Proposed Intersection Improvement

State Highway (SH) 78 (Garland Road/East Grand Avenue) at Gaston Avenue

Dallas County, Texas

CSJ: 0009-02-067

November 13, 2018

The Texas Department of Transportation is seeking your comments on the proposed project. All written comments are welcome. All written comments must be postmarked by November 28, 2018.

Please Print

Loppose TxDOT's current Option 2 design because it disrupts the current balance of traffic between Gaston and Grand. Specifically, I am opposed to the current plan because:

- Option 2 re-aligns Garland Road directly onto Gaston Avenue, making Gaston the more accessible route and directing a larger proportion of traffic onto it.
- It removes the straight alignment of Garland/Grand and thereby impedes direct access to I-30, South Dallas and Downtown.
- . It forces drivers who wish to remain on Grand and reach I-30 to take a left turn to do so.
- It removes a full lane of traffic from Garland to Grand through the intersection, thereby disproportionally burdening Gaston Avenue.
- It encourages commercial trucks wishing to reach I-30 and Downtown to leave SH78 a designated truck route – and take Gaston Avenue, a smaller roadway that is NOT a truck route.

Option 2 was selected by 71 Individuals who do not represent all of the affected stakeholders and neighborhoods. Option 2 is not a community preferred plan because TxDOT has NOT to considered the impact that this project will have on the surrounding community.

(Per Texas Transportation Code, §201.811(a)(5)); check each of the following boxes that apply to you:	
☐ I am employed by TxDOT	
☐ I do business with TxDOT	
☐ I could benefit monetarity from the project or other Item about which I am commenting	

NAME	Fanjer Teelock	
ADDRESS:		
City:		



Proposed Intersection Improvement
State Highway (SH) 78 (Garland Road/East Grand Avenue) at Gaston Avenue
Dallas County, Texas
CSJ: 0009-02-067
November 13, 2016

The Texas Department of Transportation is seeking your comments on the proposed project. All written comments are welcome. All written comments must be postmarked by November 28, 2018.

Please Print

I oppose TxDOT's current Option 2 design because it disrupts the current balance of traffic between Gaston and Grand. Specifically, I am opposed to the current plan because:

- Option 2 re-aligns Garland Road directly onto Gaston Avenue, making Gaston the more accessible route and directing a larger proportion of traffic onto it.
- It removes the straight alignment of Garland/Grand and thereby impedes direct access to I-30, South Dallas and Downtown.
- It forces drivers who wish to remain on Grand and reach I-30 to take a left turn to do so.
- It removes a full lane of traffic from Garland to Grand through the intersection, thereby disproportionally burdening Gaston Avenue.
- It encourages commercial trucks wishing to reach I-30 and Downtown to leave SH78 a designated truck route – and take Gaston Avenue, a smaller roadway that is NOT a truck route.

Option 2 was selected by 71 individuals who do not represent all of the affected stakeholders and neighborhoods. Option 2 is not a community preferred plan because TxDOT has NOT to considered the Impact that this project will have on the surrounding community.

D Lam employed by TxDOT	(Per Texas Transportation Code, §201.811(a)(5)): check each of the following boxes that apply to you:	
- rain ciripiotos of most	☐ I am employed by TxDOT	
☐ I do business with TxDOT	☐ I do business with TxDOT	
I could benefit monetarily from the project or other item about which I am commenting	☐ I could benefit monetarity from the project or other item about which I am commenting	

NAME:	IPah	Menny		
ADDRESS:				
City:			100	



Proposed Intersection Improvement
State Highway (SH) 78 (Garland Road/East Grand Avenue) at Gaston Avenue
Dallas County, Texas
CSJ: 0009-02-067
November 13, 2018

The Texas Department of Transportation is seeking your comments on the proposed project. All written comments are welcome. All written comments must be postmerked by November 28, 2018.

Please Print

I oppose TxDQT's current Option 2 design because it disrupts the current balance of traffic between Gaston and Grand. Specifically, I am opposed to the current plan because:

- Option 2 re-aligns Garland Road directly onto Gaston Avenue, making Gaston the more accessible route and directing a larger proportion of traffic onto it.
- It removes the straight alignment of Garland/Grand and thereby impedes direct access to I-30, South Dallas and Downtown.
- It forces drivers who wish to remain on Grand and reach I-30 to take a left turn to do so.
- It removes a full lane of traffic from Garland to Grand through the intersection, thereby disproportionally burdening Gaston Avenue.
- It encourages commercial trucks wishing to reach I-30 and Downtown to leave SH78 a designated truck route – and take Gaston Avenue, a smaller roadway that is NOT a truck route.

Option 2 was selected by 71 Individuals who do not represent all of the affected stakeholders and neighborhoods. Option 2 is not a community preferred plan because TxDOT has NOT to considered the impact that this project will have on the surrounding community.

(Per Texas Transportation Code, §201.811(a)(5)): check each of the following boxes that apply to you:	
☐ I am employed by TxDOT	
☐ I do business with TxDOT	
☐ I could benefit monetarily from the project or other item about which I am commenting	

NAME:	Marit	Dance		
ADDRESS				
City				



Proposed Intersection Improvement
State Highway (SH) 78 (Garland Road/East Grand Avenue) at Gaston Avenue
Dallas County, Texas
CSJ: 0009-02-067
November 13, 2018

The Texas Department of Transportation is seeking your comments on the proposed project. All written comments are welcome. All written comments must be postmerked by November 28, 2018.

Please Print

I oppose TxDOT's current Option 2 design because it disrupts the current belance of traffic between Gaston and Grand. Specifically, I am opposed to the current plan because:

- Option 2 re-aligns Gariand Road directly onto Gaston Avenue, making Gaston the more accessible route and directing a larger proportion of traffic onto it.
- It removes the straight alignment of Garland/Grand and thereby impedes direct access to I-30, South Dallas and Downtown.
- . It forces drivers who wish to remain on Grand and reach I-30 to take a left turn to do so.
- It removes a full lane of traffic from Garland to Grand through the intersection, thereby disproportionally burdening Gaston Avenue.
- It encourages commercial trucks wishing to reach I-30 and Downtown to leave SH78 a designated truck route – and take Gaston Avenue, a smaller roadway that is NOT a truck route.

Option 2 was selected by 71 individuals who do not represent all of the affected stakeholders and neighborhoods. Option 2 is not a community preferred plan because TxDOT has NOT to considered the impact that this project will have on the surrounding community.

(Per Texas Transportation Code, §201.811(a)(5)): check each of the following boxes that apply to you:	
☐ I am employed by TxDOT	
☐ I do business with TxDOT	
☐ I could benefit monetarily from the project or other item about which I am commenting	





Proposed Intersection Improvement
State Highway (SH) 78 (Garland Road/East Grand Avenue) at Gaston Avenue
Dallas County, Texas
CSJ: 9009-02-067
November 13, 2015

The Texas Department of Transportation is seeking your comments on the proposed project. All written comments are welcome. All written comments must be postmerked by November 28, 2018.

Please Print

I oppose TxDOT's current Option 2 design because it disrupts the current balance of traffic between Gaston and Grand. Specifically, I am opposed to the current plan because:

- Option 2 re-aligns Garland Road directly onto Gaston Avenue, making Gaston the more accessible route and directing a larger proportion of traffic onto it.
- It removes the straight alignment of Garland/Grand and thereby impedes direct access to I-30, South Datlas and Downtown.
- · It forces drivers who wish to remain on Grand and reach I-30 to take a left turn to do so.
- It removes a full lane of traffic from Gariand to Grand through the intersection, thereby disproportionally burdening Gaston Avenue.
- It encourages commercial trucks wishing to reach I-30 and Downtown to leave SH78 a designated truck route – and take Gaston Avenue, a smaller roadway that is NOT a truck route.

Option 2 was selected by 71 individuals who do not represent all of the affected stakeholders and neighborhoods. Option 2 is not a community preferred plan because TxDOT has NOT to considered the impact that this project will have on the surrounding community.

(Per Texas Transportation Code, §201.811(a)(5)): check each of the following boxes that apply to you:
☐ I am employed by TxDOT
☐ I do business with TxDOT
☐ I could benefit monetarily from the project or other hem about which I am commenting

NAME	Aaron	Riaby	
ADDRESS:			
City:			



Proposed Intersection Improvement
State Highway (SH) 78 (Garland Road/East Grand Avenue) at Gaston Avenue
Dallas County, Texas
CSJ: 0009-02-067
November 13, 2019

The Texas Department of Transportation is seeking your comments on the proposed project. All written comments are welcome. All written comments must be postmerked by Nevember 28, 2018.

Please Print

I oppose TxDOT's current Option 2 design because it disrupts the current balance of traffic between Gaston and Grand. Specifically, I am opposed to the current plan because:

- Option 2 re-aligns Garland Road directly onto Gaston Avenue, making Gaston the more accessible route and directing a larger proportion of traffic onto it.
- It removes the straight alignment of Garland/Grand and thereby impedes direct access to I-30, South Dallas and Downtown.
- . It forces drivers who wish to remain on Grand and reach I-30 to take a left turn to do so.
- It removes a full lane of traffic from Garland to Grand through the intersection, thereby disproportionally burdening Gaston Avenue.
- It encourages commercial trucks wishing to reach I-30 and Downtown to leave SH78 a designated truck
   route and take Gaston Avenue, a smaller roadway that is NOT a truck route.

Option 2 was selected by 71 individuals who do not represent all of the affected stakeholders and neighborhoods. Option 2 is not a community preferred plan because TxDOT has NOT to considered the impact that this project will have on the surrounding community.

(Per Texas Transportation Code, §201.811(a)(5)); check each of the following boxes that apply to you:
☐ I am employed by TxDOT
☐ I do business with TxDOT
I could benefit monetarily from the project or other item about which I am commenting

NAME:	Amy Right	
ADDRESS:		
City		



Proposed Intersection Improvement
State Highway (SH) 78 (Garland Road/East Grand Avenue) at Gaston Avenue
Dallas County, Texas
CSJ: 0009-02-067
November 13, 2018

The Texas Department of Transportation is seeking your comments on the proposed project. All written comments are welcome. All written comments must be postmarked by November 28, 2018.

Please Print

I oppose TxDOT's current Option 2 design because it disrupts the current balance of traffic between Gaston and Grand. Specifically, I am opposed to the current plan because:

- Option 2 re-aligns Gariand Road directly onto Gaston Avenue, making Gaston the more accessible route and directing a larger proportion of traffic onto it.
- It removes the straight alignment of Garland/Grand and thereby impedes direct access to I-30, South Dallas and Downtown.
- . It forces drivers who wish to remain on Grand and reach I-30 to take a left turn to do so.
- It removes a full lane of traffic from Garland to Grand through the intersection, thereby disproportionally burdening Gaston Avenue.
- It encourages commercial trucks wishing to reach I-30 and Downtown to leave SH78 a designated truck route – and take Gaston Avenue, a smaller roadway that is NOT a truck route.

Option 2 was selected by 71 individuals who do not represent all of the affected stakeholders and neighborhoods. Option 2 is not a community preferred plan because TxDOT has NOT to considered the impact that this project will have on the surrounding community.

(Per Texas Transportation Code, §201.811(a)(5)): check each of the following boxes that apply to you:	
☐ I am employed by TxDOT	
☐ I do business with TxDOT	
I could benefit monetarity from the project or other item about which I am commenting	
The povimenmental review consultation, and other actions required by applicable Federal environmental laure	

NAME:	FYIKA	Bright		
ADDRESS:				
City:				



Proposed Intersection Improvement
State Highway (SH) 78 (Garland Road/East Grand Avenue) at Gaston Avenue
Dallas County, Taxas
CSJ: 0009-02-067
November 13, 2018

The Texas Department of Transportation is seeking your comments on the proposed project. All written comments are welcome. All written comments must be postmarked by November 28, 2018.

Please Print

i oppose TxDOT's current Option 2 design because it disrupts the current balance of traffic between Gaston and Grand. Specifically, I am opposed to the current plan because:

- Option 2 re-aligns Gariand Road directly onto Gaston Avenue, making Gaston the more accessible route and directing a larger proportion of traffic onto it.
- It removes the straight alignment of Garland/Grand and thereby impedes direct access to I-30, South Dallas and Downtown.
- . It forces drivers who wish to remain on Grand and reach I-30 to take a left turn to do so.
- It removes a full lane of traffic from Garland to Grand through the intersection, thereby disproportionally burdening Gaston Avenue.
- It encourages commercial trucks wishing to reach I-30 and Downtown to leave SH78 a designated truck route – and take Gaston Avenue, a smaller roadway that is NOT a truck route.

Option 2 was selected by 71 individuals who do not represent all of the affected stakeholders and neighborhoods. Option 2 is not a community preferred plan because TxDOT has NOT to considered the impact that this project will have on the surrounding community.

(Per Texas Transportation Code, §201.811(a)(5)); check each of the following boxes that apply to you:
☐ I am employed by TxDOT
☐ I do business with TxDOT
☐ I could benefit monetarily from the project or other item about which I am commenting
The same state of the same state and other stiges sincled by another black and any another same state.

NAME:	Michael Fakey (FAHEY)	
ADDRESS:		7
-	-	-
CITY		\ \ \ \ \ \ \ \ \ \ \ \ \ \ \ \ \ \ \



Proposed Intersection Improvement
State Highway (SH) 78 (Garland Road/East Grand Avenue) at Gaston Avenue
Dallas County, Texas
CSJ: 0009-02-067
November 13, 2018

The Texas Department of Transportation is seeking your comments on the proposed project. All written comments are welcome. All written comments must be postmarked by November 28, 2018.

Please Print

between Gaston and Grand. Specifically, I am opposed to the current plan because:

- Option 2 re-aligns Garland Road directly onto Gaston Avenue, making Gaston the more accessible route and directing a larger proportion of traffic onto it.
- It removes the straight alignment of Garland/Grand and thereby impedes direct access to I-30, South Dallas and Downtown.
- It forces drivers who wish to remain on Grand and reach I-30 to take a left turn to do so.
- It removes a full lane of traffic from Garland to Grand through the intersection, thereby disproportionally burdening Gaston Avenue.
- It encourages commercial trucks wishing to reach I-30 and Downtown to leave SH78 a designated truck route – and take Gaston Avenue, a smaller roadway that is NOT a truck route.

Option 2 was selected by 71 individuals who do not represent all of the affected stakeholders and neighborhoods. Option 2 is not a community preferred plan because TxDOT has NOT to considered the impact that this project will have on the surrounding community.

(Per Texas Transportation Code, §201.811(a)(5)): check each of the following boxes that apply to you:
☐ I am employed by TxDOT
☐ I do business with TxDOT
☐ I could benefit monetarily from the project or other Item about which I am commenting

NAME:	Bylownie & Burton	
ADDRESS:		
200		
Cin:		



Proposed Intersection Improvement
State Highway (5H) 78 (Garland Road/East Grand Avenue) at Gaston Avenue
Dallas County, Texas
CSJ: 0009-02-067
November 13, 2018

The Texas Department of Transportation is seeking your comments on the proposed project. All written comments are welcome. All written comments must be postmerked by November 28, 2018.

Please Print

I oppose TxDOT's current Option 2 design because it disrupts the current balance of traffic between Gaston and Grand. Specifically, I am opposed to the current plan because:

- Option 2 re-aligns Gariand Road directly onto Gaston Avenue, making Gaston the more accessible route and directing a larger proportion of traffic onto it.
- It removes the straight alignment of Garland/Grand and thereby impedes direct access to I-30, South Dallas and Downtown.
- . It forces drivers who wish to remain on Grand and reach I-30 to take a left turn to do so.
- It removes a full lane of traffic from Garland to Grand through the intersection, thereby disproportionally burdening Gaston Avenue.
- It encourages commercial trucks wishing to reach I-30 and Downtown to leave SH78 a designated truck routs – and take Gaston Avenue, a smaller roadway that is NOT a truck routs.

Option 2 was selected by 71 individuals who do not represent all of the affected stakeholders and neighborhoods. Option 2 is not a community preferred plan because TxDOT has NOT to considered the impact that this project will have on the surrounding community.

(Per Texas Transportation Code, §201.811(a)(5)): check each of the following boxes that apply to you:	
☐ I am employed by TxDOT	
□ I do business with TxDOT	
1 could benefit monetarily from the project or other item about which I am commenting	

NAME: A wrig M Burton	
ADDRESS:	
City:	
-	



Proposed Intersection Improvement
State Highway (SH) 78 (Garland Road/East Grand Avenue) at Gaston Avenue
Dallas County, Texas
CSJ: 0009-02-067
November 13, 2018

The Texas Department of Transportation is seeking your comments on the proposed project. All written comments are welcome. All written comments must be postmarked by November 28, 2018.

Please Print

I oppose TxDOTs current Option 2 design because it disrupts the current balance of traffic between Gaston and Grand. Specifically, I am opposed to the current plan because:

- Option 2 re-aligns Garland Road directly onto Gaston Avenue, making Gaston the more accessible route and directing a larger proportion of traffic onto it.
- It removes the straight alignment of Garland/Grand and thereby impedes direct access to I-30, South Dallas and Downtown.
- It forces drivers who wish to remain on Grand and reach I-30 to take a left turn to do so.
- It removes a full lane of traffic from Garland to Grand through the intersection, thereby disproportionally burdening Gaston Avenue.
- It encourages commercial trucks wishing to reach I-30 and Downtown to leave SH78 a designated truck route – and take Gaston Avenue, a smaller roadway that is NOT a truck route.

Option 2 was selected by 71 Individuals who do not represent all of the affected stakeholders and neighborhoods. Option 2 is not a community preferred plan because TxDOT has NOT to considered the impact that this project will have on the surrounding community.

(Per Texas Transportation Code, §201.811(a)(5)): check each of the following boxes that apply to you:	
☐ I am employed by TxDOT	
☐ I do business with TxDOT	
☐ I could benefit monetarily from the project or other item about which I am commenting	

The environmental review, consultation, and other actions required by applicable Federal environmental laws for this project are being, or have been, carried-out by TxDOT pursuant to 23 U.S.C. 327 and a Memorandum of Understanding dated December 16, 2014, and executed by FHWA and TxDOT.

NAME: MARY PURDOM.

ADDRESS:

CITY:



Proposed Intersection Improvement
State Highway (SH) 78 (Garland Road/East Grand Avenue) at Gaston Avenue
Dailas County, Texas
CSJ: 0009-02-067
November 13, 2018

The Texas Department of Transportation is seeking your comments on the proposed project. All written comments are welcome. All written comments must be postmarked by November 28, 2018.

Please Print

I oppose TxDOT's current Option 2 design because it disrupts the current balance of traffic between Gaston and Grand. Specifically, I am opposed to the current plan because:

- Option 2 re-aligns Garland Road directly onto Gaston Avenue, making Gaston the more accessible route and directing a larger proportion of traffic onto it.
- It removes the straight alignment of Garland/Grand and thereby impedes direct access to I-30, South Dallas and Downtown.
- . It forces drivers who wish to remain on Grand and reach I-30 to take a left turn to do so.
- It removes a full lane of traffic from Garland to Grand through the intersection, thereby disproportionally burdening Gaston Avenue.
- it encourages commercial trucks wishing to reach t-30 and Downtown to leave SH78 a designated truck route – and take Gaston Avenue, a smaller roadway that is NOT a truck route.

Option 2 was selected by 71 individuals who do not represent all of the affected stakeholders and neighborhoods. Option 2 is not a community preferred plan because TxDOT has NOT to considered the impact that this project will have on the surrounding community.

(Per Texas Transportation Code, §201.811(a)(5)): check each of the following boxes that apply to you:
☐ I am employed by TxDOT
☐ I do business with TxDOT
I could benefit monetarily from the project or other item about which I am commenting
a range sample literiaming in any time brailers a same result as a same result and same results in a s

NAME: STG	VE GILL	
ADDRESS:		
City:		



Proposed Intersection Improvement
State Highway (SH) 78 (Garland Road/East Grand Avenue) at Gaston Avenue
Dallas County, Texas
CSJ: 0009-02-067
November 13, 2018

The Texas Department of Transportation is seeking your comments on the proposed project. All written comments are welcome. All written comments must be postmarked by November 28, 2018.

Please Print

I oppose TxDQT's current Option 2 design because it disrupts the current balance of traffic between Gaston and Grand. Specifically, I am opposed to the current plan because:

- Option 2 re-aligns Gariand Road directly onto Gaston Avenue, making Gaston the more accessible route and directing a larger proportion of traffic onto it.
- It removes the straight alignment of Garland/Grand and thereby impedes direct access to I-30, South Dallas and Downtown.
- . It forces drivers who wish to remain on Grand and reach I-30 to take a left turn to do so.
- It removes a full tane of traffic from Garland to Grand through the intersection, thereby disproportionally burdening Gaston Avenue.
- It encourages commercial trucks wishing to reach I-30 and Downtown to leave SH78 a designated truck route – and take Gaston Avenue, a smaller roadway that is NOT a truck route.

Option 2 was selected by 71 individuals who do not represent all of the affected stakeholders and neighborhoods. Option 2 is not a community preferred plan because TxDOT has NOT to considered the impact that this project will have on the surrounding community.

(Per Texas Transportation Code, §201.811(a)(5)); check each of the following boxes that apply to you:
☐ I am employed by TxDOT
☐ I do business with TxDOT
☐ I could benefit monetarity from the project or other Item about which I am commenting
The environmental various sensultation and other extent was sized by applicable Endowl any incomental to

The environmental review, consultation, and other actions required by applicable Federal environmental laws for this project are being, or have been, carried-out by TxDOT pursuant to 23 U.S.C. 327 and a Memorandum of Understanding dated December 16, 2014, and executed by FHWA and TxDOT.

NAME: DIC CONTROL CONT



Proposed Intersection Improvement
State Highway (SH) 78 (Garland Road/East Grand Avenue) at Gaston Avenue
Dallas County, Texas
CSJ: 0009-02-067
November 13, 2018

The Texas Department of Transportation is seeking your comments on the proposed project. All written comments are welcome. All written comments must be postmarked by November 28, 2018.

Please Print

I oppose TxDOTs current Option 2 design because it disrupts the current balance of traffic between Gaston and Grand. Specifically, I am opposed to the current plan because:

- Option 2 re-aligns Gariand Road directly onto Gaston Avenue, making Gaston the more accessible route and directing a larger proportion of traffic onto it.
- It removes the straight alignment of Garland/Grand and thereby impedes direct access to I-30, South Dallas and Downtown.
- . It forces drivers who wish to remain on Grand and reach I-30 to take a left turn to do so.
- It removes a full lane of traffic from Garland to Grand through the Intersection, thereby disproportionally burdening Gaston Avenue.
- It encourages commercial trucks wishing to reach I-30 and Downtown to leave SH78 a designated truck route – and take Gaston Avenue, a smaller roadway that is NOT a truck route.

Option 2 was selected by 71 individuals who do not represent all of the affected stakeholders and neighborhoods. Option 2 is not a community preferred plan because TxDOT has NOT to considered the impact that this project will have on the surrounding community.

(Per Texas Transportation Code, §201.811(a)(5)): check each of the following boxes that apply to you:
☐ I am employed by TxDOT
☐ I do business with TxDOT
☐ I could benefit monetarily from the project or other item about which I am commenting

NAME	LORALBE	LEWIS	
ADDRESS			
City			- 2
OILL			



Proposed Intersection Improvement
State Highway (SH) 78 (Garland Road/East Grand Avenue) at Gaston Avenue
Dallas County, Texas
CSJ: 0009-02-067
November 13, 2015

The Texas Department of Transportation is seeking your comments on the proposed project. All written comments are welcome. All written comments must be postmarked by November 28, 2018.

Please Print

I oppose TxDOT's current Option 2 design because it disrupts the current balance of traffic between Gaston and Grand. Specifically, I am opposed to the current plan because:

- Option 2 re-aligns Garland Road directly onto Gaston Avenue, making Gaston the more accessible route and directing a larger proportion of traffic onto it.
- It removes the straight alignment of Garland/Grand and thereby impedes direct access to I-30, South Dallas and Downtown.
- It forces drivers who wish to remain on Grand and reach I-30 to take a left turn to do so.
- It removes a full lane of traffic from Garland to Grand through the intersection, thereby disproportionally burdening Gaston Avenue.
- It encourages commercial trucks wishing to reach I-30 and Downtown to leave SH78 a designated truck
   route and take Gaston Avenue, a smaller roadway that is NOT a truck route.

Option 2 was selected by 71 individuals who do not represent all of the affected stakeholders and neighborhoods. Option 2 is not a community preferred plan because TxDOT has NOT to considered the impact that this project will have on the surrounding community.

(Per Texas Transportation Code, §201.811(a)(5)): check each of the following boxes that apply to you:
☐ I am employed by TxDOT
☐ I do business with TxDOT
☐ I could benefit monetarily from the project or other item about which I am commenting
En la Companya de la Calenda de C

NAME:	Ban	Boyer	
ADDRESS:			
2.7			
CITY:			



Proposed Intersection Improvement
State Highway (SH) 78 (Garland Road/East Grand Avenue) at Gaston Avenue
Dallas County, Texas
CSJ: 0009-02-067
November 13, 2018

The Texas Department of Transportation is seeking your comments on the proposed project. All written comments are welcome. All written comments must be postmarked by November 28, 2018.

Please Print

between Gaston and Grand. Specifically, I am opposed to the current plan because:

- Option 2 re-aligns Gariand Road directly onto Gaston Avenue, making Gaston the more accessible route and directing a larger proportion of traffic onto it.
- It removes the straight alignment of Garland/Grand and thereby impedes direct access to I-30, South Dallas and Downtown.
- · It forces drivers who wish to remain on Grand and reach I-30 to take a left turn to do so.
- It removes a full lane of traffic from Garland to Grand through the intersection, thereby disproportionally burdening Gaston Avenue.
- It encourages commercial trucks wishing to reach I-30 and Downtown to leave SH78 a designated truck
   route and take Gaston Avenue, a smaller roadway that is NOT a truck route.

Option 2 was selected by 71 individuals who do not represent all of the affected stakeholders and neighbor-hoods. Option 2 is not a community preferred plan because TxDOT has NOT to considered the impact that this project will have on the surrounding community.

☐ I do business with TxDOT	(Per Texas Transportation Code, §201.811(a)(5)); check each of the following boxes that apply to you:	
☐ I do business with TxDOT		
	☐ I could benefit monetarily from the project or other item about which I am commenting	

NAME:	Caci	Boyer	
ADDRESS:	-		
City:			



Proposed Intersection Improvement
State Highway (SH) 78 (Garland Road/East Grand Avenue) at Gaston Avenue
Dallas County, Texas
CSJ: 0009-02-067
November 13, 2018

The Texas Department of Transportation is seeking your comments on the proposed project. All written comments are welcome. All written comments must be postmerked by November 28, 2018.

Please Print

I oppose TxDOT's current Option 2 design because it disrupts the current balance of traffic between Gaston and Grand. Specifically, I am opposed to the current plan because:

- Option 2 re-aligns Garland Road directly onto Gaston Avenue, making Gaston the more accessible route and directing a larger proportion of traffic onto it.
- It removes the straight alignment of Garland/Grand and thereby impedes direct access to I-30, South Dallas and Downtown.
- . It forces drivers who wish to remain on Grand and reach I-30 to take a left turn to do so.
- It removes a full lane of traffic from Garland to Grand through the intersection, thereby disproportionally burdening Gaston Avenue.
- It encourages commercial trucks wishing to reach I-30 and Downtown to leave SH78 a designated truck route – and take Gaston Avenue, a smaller roadway that is NOT a truck route.

Option 2 was selected by 71 individuals who do not represent all of the affected stakeholders and neighborhoods. Option 2 is not a community preferred plan because TxDOT has NOT to considered the impact that this project will have on the surrounding community.

(Per Texas Transportation Code, §201.811(a)(5)); check each of the following boxes that apply to you:
☐ I am employed by TxDOT
☐ I do business with TxDOT
I could benefit monetarily from the project or other item about which I am commenting

NAME:	Lauren	Miller	
ADDRESS:	-		
			-
City:			



Proposed Intersection Improvement
State Highway (SH) 78 (Garland Road/East Grand Avenue) at Gaston Avenue
Dallas County, Texas
CSJ: 0009-02-067
November 13, 2018

The Texas Department of Transportation is seeking your comments on the proposed project. All written comments are welcome. All written comments must be postmarked by November 28, 2018.

Please Print

I oppose TxDOT's current Option 2 design because it disrupts the current balance of traffic between Gaston and Grand. Specifically, I am opposed to the current plan because:

- Option 2 re-aligns Gariand Road directly onto Gaston Avenue, making Gaston the more accessible route and directing a larger proportion of traffic onto it.
- It removes the straight alignment of Garland/Grand and thereby impedes direct access to I-30, South Datlas and Downtown.
- It forces drivers who wish to remain on Grand and reach I-30 to take a left turn to do so.
- It removes a full lane of traffic from Garland to Grand through the intersection, thereby disproportionally burdening Gaston Avenue.
- It encourages commercial trucks wishing to reach I-30 and Downtown to leave SH78 a designated truck route — and take Gaston Avenue, a smaller roadway that is NOT a truck route.

Option 2 was selected by 71 individuals who do not represent all of the affected stakeholders and neighborhoods. Option 2 is not a community preferred plan because TxDOT has NOT to considered the impact that this project will have on the surrounding community.

(Per Texas Transportation Code. §201.811(a)(5)): check each of the following boxes that apply to you:
□ I am employed by TxDOT
☐ I do business with TxDOT
☐ I could benefit monetarily from the project or other item about which I am commenting

The environmental review, consultation, and other actions required by applicable Federal environmental laws for this project are being, or have been, carried-out by TxDOT pursuant to 23 U.S.C. 327 and a Memorandum of Understanding dated December 16, 2014, and executed by FHWA and TxDOT.

NAME: James Miller
ADDRESS:



Proposed Intersection Improvement
State Highway (SH) 78 (Garland Road/East Grand Avenue) at Gaston Avenue
Dallas County, Texas
CSJ: 0009-02-067
November 13, 2018

The Texas Department of Transportation is seeking your comments on the proposed project. All written comments are welcome. All written comments must be postmarked by November 28, 2018.

Please Print

Loppose TxDOT's current Option 2 design because it disrupts the current balance of traffic between Gaston and Grand. Specifically, I am opposed to the current plan because:

- Option 2 re-aligns Garland Road directly onto Gaston Avenue, making Gaston the more accessible route and directing a larger proportion of traffic onto it.
- It removes the straight alignment of Garland/Grand and thereby impedes direct access to I-30, South Datles and Downtown.
- . It forces drivers who wish to remain on Grand and reach I-30 to take a left turn to do so.
- It removes a full lane of traffic from Garland to Grand through the intersection, thereby disproportionally burdening Gaston Avenue.
- It encourages commercial trucks wishing to reach I-30 and Downtown to leave SH78 a designated truck route – and take Gaston Avenue, a smaller roadway that is NOT a truck route.

Option 2 was selected by 71 individuals who do not represent all of the affected stakeholders and neighborhoods. Option 2 is not a community preferred plan because TxDOT has NOT to considered the impact that this project will have on the surrounding community.

(Per Texas Transportation Code, §201.811(a)(5)): check each of the following boxes that apply to you:
☐ I am employed by TxDOT
☐ I do business with TxDOT
I could benefit monetarily from the project or other item about which I am commenting





Proposed Intersection Improvement
State Highway (SH) 78 (Garland Road/East Grand Avenue) at Gaston Avenue
Dallas County, Texas
CSJ: 0009-02-067
November 13, 2018

Please Print I oppose Tx Dot's current Option 2 design because it disre
the current balance of traffic between Boston and Brand. Specifically, I
am apposed to the current plan because:
· Option 2 re-digns borland Roll directly anto Gaston the making baston the more
accessible route and directing a larger proportion of traffic anto it.
. It removes the straight altigoment of borbard/broad and thereby impades deviced acce
to I-30, South Dallos and Dountour.
*It forces drivers who wish to remain on Board and early T-30 to take a left turn to do
"It removes a full lane of traffic from Barband to Grand through the intersection, thereby
disproportionally burdening Boston Ave
· It incovages dominercial trucks uising to reach I-30 and Downtown to leave SH78.
a designated track noute-and take Gaston the a smaller rocodinary that is NOT attack of
option 2 was selected by 71 Individuals who do not represent all of the affected states holders + neighbor hoods
then 2 15 not a community preferred plan because Two has NOT to considered the important this pages will have an (Per Texas Transportation Code, §201.811(a)(5)): check each of the following boxes that apply to you: Surrounding
a I am employed by TxDOT * NOT MENTIONED IS: BUT Street
□ I do business with TxDOT AVENVE HAS TO DEAL WITH THE DART BUS STOPS+ □ I could benefit monetarily from the project or other item about which I am commenting BREAKS DAILY!
The environmental review, consultation, and other actions required by applicable Federal environmental laws for this project are being, or have been, carried-out by TxDOT pursuant to 23 U.S.C. 327 and a Memorandum of Understanding dated December 16, 2014, and executed by FHWA and TxDOT.
NAME: Thom Henner
Address:



Proposed Intersection Improvement
State Highway (SH) 78 (Garland Road/East Grand Avenue) at Gaston Avenue
Dallas County, Texas
CSJ: 0009-02-067
November 13, 2018

Please Print I oppose Tx Dot's current Option 2 design because it disrupt
the excient bollance of traffic between Baston and Brand. Specifically, I
am apposed to the current plan because:
- Option 2 re-aligns Barland Roll directly onto Gaston Ave, making Gaston the more
accessible note and directing a larger proportion of traffic anto it.
. It removes the straight altigoment of borbard/Grand and thereby impedes direct acres
to I-30, South Dallos and Downtown.
· It forces drivers who wish to remain on Grand and reach T-30 to take a left turn to do s
"It removes a full lone of traffic from Barband to Grand through the intersection, thereby
disproportionally burdening Boston the
· It incovages commercial trucks wishing to reach I-30 and Dountourn to leave SH78-
a designated track noute - and take Gaston flue, a smaller rocadulary that is NOT attack a
phon 2 was selected by 71 individuals who do not represent all of the affected state holders + neighbor books.
han 2 (5 not a community preferred plan because Txost has NOT-to considered the impost-that this pagest with home and (Per Texas Transportation Code, §201.811(a)(5)): check each of the following boxes that apply to you: Surrounding
all am employed by TxDOT * NOT MENTONED IS: BUT Street
I do business with TXDOT AVENUE HAS TO DEAL WITH THE DACT BUS STORS +  I could benefit monetarily from the project or other item about which I am commenting BREAKS DAILY
The environmental review, consultation, and other actions required by applicable Federal environmental laws for this project are being, or have been, carried-out by TxDOT pursuant to 23 U.S.C. 327 and a Memorandum of Understanding dated December 16, 2014, and executed by FHWA and TxDOT.
NAME: Mandy Hennen
Address:
City:



Proposed Intersection Improvement
State Highway (SH) 78 (Garland Road/East Grand Avenue) at Gaston Avenue
Dallas County, Texas
CSJ: 0009-02-067
November 13, 2018

Please Print I oppose Tx Dot's current Option 2 design because it disrip
the current balance of traffic between Baston and Brand. Specifically, I
am apposed to the current plan because:
· Option 2 re-aligns Barband Roll directly anto Baston Ave, making Baston the more
accessible route and directing a larger proportion of traffic anto it.
· It removes the straight alterment of barbard/frond and thereby impedes direct acres
to I-30, South Dallos and Dauntoun.
· It forces drivers who wish to remain on Grand and reach I-30 to take a left turn to do s
It removes a full lane of traffic from Barbard to Grand through the intersection, thereby
disproportionally burdening Boston Ave
· It incoveres commercial trucks wishing to reach I-30 and Dountour to leave SH78-
a designated track noute - and take Gaston Ave, a smaller recodurary that is NOT atrack of
option 2 was selected by 71 individuals who do not represent all of the affected states holders + neighbor boods
In 2 15 not a community preferred plan because that has NOT to considered the impact that this paged will have and (Per Texas Transportation Code, §201.811(a)(5)): check each of the following boxes that apply to you: Sumurding
i am employed by TxDOT * NOT MENTONED IS: BUT Street Community.
□ I do business with TXDOT AVENUE HAS TO DEAL WITH THE DART BUS STOPS+ □ I could benefit monetarily from the project or other item about which I am commenting BREAKS DAILY!
The environmental review, consultation, and other actions required by applicable Federal environmental laws for this project are being, or have been, carried-out by TxDOT pursuant to 23 U.S.C. 327 and a Memorandum of Understanding dated December 16, 2014, and executed by FHWA and TxDOT.

NAME: Flizabeth Hennen	_
Address:	
Cmr:	



Proposed intersection Improvement
State Highway (SH) 78 (Garland Road/East Grand Avenue) at Gaston Avenue
Dallas County, Texas
CSJ: 0009-02-067
November 13, 2018

The Texas Department of Transportation is seeking your comments on the proposed project. All written comments are welcome. All written comments must be postmarked by November 28, 2018.

Please Print I oppose Tx Dot's current Option 2 design because it disript
the current balance of traffic between Baston and Brand. Specifically, I
am apposed to the current plan because:
· Option 2 re-aligns Barband Rd directly anto Baston Ave, making Baston-the more
accessible route and directing a larger proportion of traffic anto it.
· It removes the straight altigoment of barbard/frond and thereby impodes direct access
to I-30, South Dallos and Downtown.
· It forces drivers who wish to remain on front and reach I-30 to take a left turn to do s
It removes a full lane of traffic from Barbard to Grand through the intersection, thereby
disproportionally burdening Goston the
· It encourages dammercial trucks wishing to reach I-30 and Dountour to leave SH78-
a designated track noute - and take Gaston flue, a smaller according that is NOT attack a
other 2 was selected by 71 sadividuals who do not represent all of the affected state holders + neighbor boods
than 2 (5 not a community preferred plan because Troot has NOT to considered the Unpoot that this paged will have and (Per Texas Transportation Code, §201.811(a)(5)); check each of the following boxes that apply to you: Surrounding
DI am employed by TXDOT * NOT MENTIONED IS: BUT Street
☐ I do business with TxDOT AVENUE HAS TO DEAL WITH THE DART BUS STOPS + ☐ I could benefit monetarily from the project or other item about which I am commenting BEEAKS DAILY!
The environmental review, consultation, and other actions required by applicable Federal environmental laws for this project are being, or have been, carried-out by TxDOT pursuant to 23 U.S.C. 327 and a Memorandum of Understanding dated December 16, 2014, and executed by FHWA and TxDOT.

NAME: Thomas Hennen Jr

ADDRESS:

CITY:



Proposed Intersection Improvement
State Highway (SH) 78 (Gerland Road/East Grand Avenue) at Gaston Avenue
Dallas County, Texas
CSJ: 0009-02-067
November 13, 2018

The Texas Department of Transportation is seeking your comments on the proposed project. All written comments are welcome. All written comments must be postmarked by November 28, 2018.

Please Print

I oppose TxDQTs current Option 2 design because it disrupts the current balance of traffic between Gaston and Grand. Specifically, I am opposed to the current plan because:

- Option 2 re-aligns Garland Road directly onto Gaston Avenue, making Gaston the more accessible route and directing a larger proportion of treffic onto it.
- it removes the straight alignment of Garland/Grand and thereby impedes direct access to I-30, South Datles
  and Downtown.
- . It forces drivers who wish to remain on Grand and reach I-30 to take a left turn to do so.
- It removes a full tane of traffic from Garland to Grand through the intersection, thereby disproportionally burdening Gaston Avenue.
- It encourages commercial trucks wishing to reach I-30 and Downtown to leave SH78 a designated truck route — and take Gaston Avenue, a smaller roadway that is NOT a truck route.

Option 2 was selected by 71 Individuals who do not represent all of the affected stakeholders and neighborhoods. Option 2 is not a community preferred plan because TxDOT has NOT to considered the impact that this project with have on the surrounding community.

(Per Texas Transportation Code, §201.811(a)(5)): check each of the following boxes that apply to you:
☐ I am employed by TxDOT
☐ I do business with TxDOT
☐ I could benefit monetarily from the project or other item about which I am commenting
The environmental review, consultation, and other actions required by applicable Federal environmental laws for this project are being, or have been, carried-out by TxDOT pursuant to 23 U.S.C. 327 and a Memorandum of Understanding dated December 16, 2014, and executed by FHWA and TxDOT.
NAME TOURIER ann Duyer our our
ADDRESS:
·
City:



Proposed Intersection Improvement
State Highway (SH) 78 (Garland Road/East Grand Avenue) at Gaston Avenue
Dallas County, Texas CSJ: 0009-02-067 November 13, 2018

The Texas Department of Transportation is seeking your comments on the proposed project. All written comments are welcome. All written comments must be postmarked by November 28, 2018.

RETURN: TXDOT DALLAS DISTRICT OFFICE ATTN: LANI MARSHALL, P.E., CSJ 0009-02-087, SH 78 4777 E. U.S. HIGHWAY 80 MESQUITE, TEXAS 75150-6643

I oppose Option 2 in its current form. It has a dual negative effect. It funnels
additional traffic through many historic residentail neighborshoods. And at
the same time it makes it harder to reach the many alternate routes, both
current and planned, along Grand to access 1-30, Fair Park, Deep Ellum and
downtown Dallas.
(Per Texas Transportation Code, §201.811(a)(5)): check each of the following boxes that apply to you:
☐ I am employed by TxDOT ☐ I do business with TxDOT
I could benefit monetarily from the project or other item about which I am commenting
The environmental review, consultation, and other actions required by applicable Federal environmental laws for this project are being, or have been, carried-out by TxDOT pursuant to 23 U.S.C. 327 and a Memorandum of Understanding dated December 16, 2014, and executed by FHWA and TxDOT.
NAME: KODERT & DELINAMENTAL
Address:
City:



Proposed Intersection Improvement
State Highway (SH) 78 (Garland Road/East Grand Avenue) at Gaston Avenue
Dallas County, Texas
CSJ: 0009-02-067
November 13, 2018

The Texas Department of Transportation is sealing your comments on the proposed project. All written comments are welcome. All written comments must be postmarked by November 28, 2018.

Please Print

i oppose TxDQT's current Option 2 design because it disrupts the current balance of traffic between Gaston and Grand. Specifically, I am opposed to the current plan because:

- Option 2 re-aligns Garland Road directly onto Gaston Avenue, making Gaston the more accessible route and directing a larger proportion of traffic onto it.
- It removes the streight alignment of Garland/Grand and thereby impedes direct access to I-30, South Dalles and Downtown.
- . It forces drivers who wish to remain on Grand and reach I-30 to take a left turn to do so.
- It removes a full lane of traffic from Garland to Grand through the intersection, thereby disproportionally burdening Gaston Avenue.
- It encourages commercial trucks wishing to reach I-30 and Downtown to leave SH78 a designated truck route – and take Gaston Avenue, a smaller roadway that is NOT a truck route.

Option 2 was selected by 71 Individuals who do not represent all of the affected stakeholders and neighborhoods. Option 2 is not a community preferred plan because TxDOT has NOT to considered the impact that this project will have on the surrounding community.

(Per Texas Transportation Code, §201.811(a)(5)): check each of the following boxes that apply to you:
☐ I am employed by TxDOT
☐ I do business with TxDOT
☐ I could benefit monetarily from the project or other item about which I am commenting
The environmental review, consultation, and other actions required by applicable Federal environmental laws for this project are being, or have been, carried-out by TxDOT pursuant to 23 U.S.C. 327 and a Memorandum of Understanding dated December 16, 2014, and executed by FHWA and TxDOT.  NAME: Robert T. D. Lucia C. Lucia V.
ADDRESS:
City:



Proposed Intersection Improvement
State Highway (SH) 78 (Garland Road/East Grand Avenue) at Gaston Avenue
Dallas County, Texas CSJ: 0009-02-067 November 13, 2018

The Texas Department of Transportation is seeking your comments on the proposed project. All written comments are welcome. All written comments must be postmarked by November 28, 2018.

RETURN: TxDOT DALLAS DISTRICT OFFICE ATTN: LANI MARSHALL, P.E., CSJ 0009-02-067, SH 78 4777 E. U.S. HIGHWAY 80 MESQUITE, TEXAS 75150-8643

I oppose Option 2 in its current form. It has a dual negative effect. It funnels
additional traffic through many historic residentail neighborshoods. And at
the same time it makes it harder to reach the many alternate routes, both
current and planned, along Grand to access 1-30, Fair Park, Deep Ellum and
downtown Dallas.
downtown bunds.
(Per Texas Transportation Code, §201.811(a)(5)): check each of the following boxes that apply to you:
☐ I am employed by TxDOT
☐ I do business with TxDOT
<ul> <li>I could benefit monetarily from the project or other item about which I am commenting</li> </ul>
The environmental review, consultation, and other actions required by applicable Federal environmental laws for the project are being, or have been, carried-out by TxDOT pursuant to 23 U.S.C. 327 and a Memorandum of Understanding dated December 16, 2014, and executed by FHWA and TxDOT.
NAME Marsue Willeans
Address:



Proposed Intersection Improvement
State Highway (SH) 78 (Garland Road/East Grand Avenue) at Gaston Avenue
Dallas County, Texas CSJ: 0009-02-067 November 13, 2018

The Texas Department of Transportation is seeking your comments on the proposed project. All written comments are welcome. All written comments must be postmarked by November 28, 2018.

RETURN:

CITY:

TXDOT DALLAS DISTRICT OFFICE
ATTN: LANI MARSHALL, P.E., CSJ 0009-02-087, SH 78
4777 E. U.S. HIGHWAY 80
MESQUITE, TEXAS 75150-6643

I oppose Option 2 in its current form. It has a dual negative effect. It funnels
additional traffic through many historic residentail neighborshoods. And at
the same time it makes it harder to reach the many alternate routes, both
current and planned, along Grand to access 1-30, Fair Park, Deep Ellum and
downtown Dallas.
(Per Texas Transportation Code, §201.811(a)(5)); check each of the following boxes that apply to you:
☐ i am employed by TxDOT
☐ 1 do business with TxDOT
☐ I could benefit monetarily from the project or other item about which I am commenting
The environmental review, consultation, and other actions required by applicable Federal environmental laws for this project are being, or have been, carried-out by TxDDT pursuant to 23 U.S.C. 327 and a Memorandum of Understanding dated December 16, 2014, and executed by FHWA and TxDDT.
NAME Stere Prise
ADDRESS: 6



Proposed Intersection Improvement
State Highway (SH) 78 (Garland Road/East Grand Avenue) at Gaston Avenue
Dallas County, Texas CSJ: 0009-02-067 November 13, 2018

The Texas Department of Transportation is seeking your comments on the proposed project. All written comments are welcome. All written comments must be postmarked by November 28, 2018.

RETURN:

TXDOT DALLAS DISTRICT OFFICE
ATTN: LANI MARSHALL, P.E., CSJ 0009-02-067, SH 78
4777 E. U.S. HIGHWAY 80
MESQUITE, TEXAS 75150-6643

the same time it makes it harder to reach the many alternate routes, both current and planned, along Grand to access I-30, Fair Park, Deep Ellum and downtown Dallas.  Per Texas Transportation Code, §201.811(a)(5)): check each of the following boxes that apply to you:  I am employed by TxDOT  I do business with TxDOT  I could benefit monetarily from the project or other item about which I am commenting  The environmental review, consultation, and other actions required by applicable Federal environmental laws for this project are being, or have been, carried-out by TxDOT pursuant to 23 U.S.C. 327 and a Memorandum of	I oppose Option 2 in its current form. It has a dual negative effect. It funnels additional traffic through many historic residentail neighborshoods. And at
Current and planned, along Grand to access I-30, Fair Park, Deep Ellum and downtown Dallas.  Per Texas Transportation Code, §201.811(a)(5)): check each of the following boxes that apply to you:  O I am employed by TxDOT  O I do business with TxDOT  O I could benefit monetarily from the project or other item about which I am commenting  The environmental review, consultation, and other actions required by applicable Federal environmental laws for this project are being, or have been, carried-out by TxDOT pursuant to 23 U.S.C. 327 and a Memorandum of Inderstanding dated December 16, 2014, and executed by FHWA and TxDOT.  NAME: Wear Brown	
Per Texas Transportation Code, §201.811(a)(5)): check each of the following boxes that apply to you:  I I am employed by TxDOT  I do business with TxDOT  I could benefit monetarily from the project or other item about which I am commenting  The environmental review, consultation, and other actions required by applicable Federal environmental laws for this project are being, or have been, carried-out by TxDOT pursuant to 23 U.S.C. 327 and a Memorandum of Inderstanding dated December 16, 2014, and executed by FHWA and TxDOT.  NAME: Were Brown	
Per Texas Transportation Code, §201.811(a)(5)): check each of the following boxes that apply to you:  I am employed by TxDOT  I do business with TxDOT  I could benefit monetarily from the project or other item about which I am commenting  The environmental review, consultation, and other actions required by applicable Federal environmental laws for this project are being, or have been, carried-out by TxDOT pursuant to 23 U.S.C. 327 and a Memorandum of Inderstanding dated December 16, 2014, and executed by FHWA and TxDOT.  NAME: LOCAL BLOWN  NAME: LOCAL BLOWN	
I am employed by TxDOT I do business with TxDOT I could benefit monetarily from the project or other item about which I am commenting The environmental review, consultation, and other actions required by applicable Federal environmental laws for this project are being, or have been, carried-out by TxDOT pursuant to 23 U.S.C. 327 and a Memorandum of Understanding dated December 16, 2014, and executed by FHWA and TxDOT.  NAME: Web Brown	downtown Dallas.
I am employed by TxDOT I do business with TxDOT I could benefit monetarily from the project or other item about which I am commenting The environmental review, consultation, and other actions required by applicable Federal environmental laws for this project are being, or have been, carried-out by TxDOT pursuant to 23 U.S.C. 327 and a Memorandum of Understanding dated December 16, 2014, and executed by FHWA and TxDOT.  NAME: Web Brown	
I am employed by TxDOT I do business with TxDOT I could benefit monetarily from the project or other item about which I am commenting The environmental review, consultation, and other actions required by applicable Federal environmental laws for this project are being, or have been, carried-out by TxDOT pursuant to 23 U.S.C. 327 and a Memorandum of Understanding dated December 16, 2014, and executed by FHWA and TxDOT.  NAME: Web Brown	
I am employed by TxDOT I do business with TxDOT I could benefit monetarily from the project or other item about which I am commenting The environmental review, consultation, and other actions required by applicable Federal environmental laws for this project are being, or have been, carried-out by TxDOT pursuant to 23 U.S.C. 327 and a Memorandum of Understanding dated December 16, 2014, and executed by FHWA and TxDOT.  NAME: Web Brown	
I am employed by TxDOT I do business with TxDOT I could benefit monetarily from the project or other item about which I am commenting The environmental review, consultation, and other actions required by applicable Federal environmental laws for this project are being, or have been, carried-out by TxDOT pursuant to 23 U.S.C. 327 and a Memorandum of Inderstanding dated December 16, 2014, and executed by FHWA and TxDOT.  NAME: Web Brown	
I am employed by TxDOT I do business with TxDOT I could benefit monetarily from the project or other item about which I am commenting The environmental review, consultation, and other actions required by applicable Federal environmental laws for this project are being, or have been, carried-out by TxDOT pursuant to 23 U.S.C. 327 and a Memorandum of Inderstanding dated December 16, 2014, and executed by FHWA and TxDOT.  NAME: Web Brown	
I am employed by TxDOT I do business with TxDOT I could benefit monetarily from the project or other item about which I am commenting The environmental review, consultation, and other actions required by applicable Federal environmental laws for this project are being, or have been, carried-out by TxDOT pursuant to 23 U.S.C. 327 and a Memorandum of Inderstanding dated December 16, 2014, and executed by FHWA and TxDOT.  NAME: Web Brown	
I am employed by TxDOT I do business with TxDOT I could benefit monetarily from the project or other item about which I am commenting The environmental review, consultation, and other actions required by applicable Federal environmental laws for this project are being, or have been, carried-out by TxDOT pursuant to 23 U.S.C. 327 and a Memorandum of Inderstanding dated December 16, 2014, and executed by FHWA and TxDOT.  NAME: Dea Brown	
I do business with TxDOT I could benefit monetarily from the project or other item about which I am commenting The environmental review, consultation, and other actions required by applicable Federal environmental laws for this project are being, or have been, carried-out by TxDOT pursuant to 23 U.S.C. 327 and a Memorandum of Inderstanding dated December 16, 2014, and executed by FHWA and TxDOT.  NAME: Web Brown	(Per Texas Transportation Code, §201.811(a)(5)): check each of the following boxes that apply to you:
The environmental review, consultation, and other actions required by applicable Federal environmental laws for this project are being, or have been, carried-out by TxDOT pursuant to 23 U.S.C. 327 and a Memorandum of Inderstanding dated December 16, 2014, and executed by FHWA and TxDOT.  NAME: Dea Brown	☐ I am employed by TxDOT
The environmental review, consultation, and other actions required by applicable Federal environmental laws for this project are being, or have been, carried-out by TxDOT pursuant to 23 U.S.C. 327 and a Memorandum of Inderstanding dated December 16, 2014, and executed by FHWA and TxDOT.  NAME: Dea Brown	☐ I do business with TxDOT
Project are being, or have been, carried-out by TxDOT pursuant to 23 U.S.C. 327 and a Memorandum of Understanding dated December 16, 2014, and executed by FHWA and TxDOT.  NAME: Dea Brown	i could benefit monetarily from the project or other item about which I am commenting
ADDRESS:	NAME: LORA BROWN
	Address:



Proposed Intersection Improvement
State Highway (SH) 78 (Garland Road/East Grand Avenue) at Gaston Avenue
Dallas County, Texas
CSJ: 0009-02-067
November 13, 2018

The Texas Department of Transportation is seeking your comments on the proposed project. All written comments are welcome. All written comments must be postmarked by November 28, 2018.

Please Print

l oppose TxDOT's current Option 2 design because it disrupts the current balance of traffic between Gaston and Grand. Specifically, I am opposed to the current plan because:

Deposit & Torangina Ge	arland Road directly onto Gaston Avenue, making Gaston the more accessible route
and directing a larger	r proportion of traffic onto it.
· )t removes the straigh	ht alignment of Garland/Grand and thereby impedes direct access to I-30, South Dallas
and Downtown.	
· It forces drivers who	wish to remain on Grand and reach I-30 to take a left turn to do so.
• It removes a full tane	of traffic from Garland to Grand through the intersection, thereby disproportionally
burdening Gaston Av	renue.
· It encourages comme	ercial trucks wishing to reach I-30 and Downtown to leave SH78 - a designated truck
route - and take Gas	ston Avenue, a smaller roadway that is NOT a truck route.
	a community preferred plan because TxDOT has NOT to considered the impact that
	n the surrounding community.
(Per Texas Transportation	on Code. §201.811(a)(5)); check each of the following boxes that apply to you:
(Per Texas Transportation	
☐ I am employed by Txl	DOT DOT
☐ I am employed by Txl	оот

NAME Clay Coleman

ADDRESS:

CITY



Proposed Intersection Improvement
State Highway (SH) 78 (Garland Road/East Grand Avenue) at Gaston Avenue
Dallas County, Texas
CSJ: 0009-02-067
November 13, 2018

The Yexas Department of Transportation is seeking your comments on the proposed project. All written comments are welcome. All written comments must be postmarked by November 28, 2018.

Please Print

l oppose TXDOT's current Option 2 design because it disrupts the current balance of traffic between Gaston and Grand. Specifically, I am opposed to the current plan because:

Option 2 re-aligns	Garland Road directly onto Gaston Avenue, making Gaston the more accessible route
and directing a lar	ger proportion of traffic onto it.
nemoves the stra	sight alignment of Garland/Grand and thereby impedes direct access to I-30, South Dallas
and Downtown.	
t forces drivers w	no wish to remain on Grand and reach I-30 to take a left turn to do so.
removes a full la	ne of traffic from Garland to Grand through the intersection, thereby disproportionally
burdening Gaston	Avenue.
It encourages com	mercial trucks wishing to reach I-30 and Downtown to leave SH78 - a designated truck
route - and take C	Saston Avenue, a smaller roadway that is NOT a truck routs.
Option 2 was select	ed by 71 individuals who do not represent all of the affected stakeholders and neighbor-
	not a community preferred plan because TxDOT has NOT to considered the impact that
this project will have	on the surrounding community.
(Per Texas Transport	ation Code. §201.B11(a)(5)): check each of the following boxes that apply to you:
☐ I am employed by	TXDOT
I do business with	
I could benefit mo	netarily from the project or other item about which I am commenting
project are being.	eview, consultation, and other actions required by applicable Federal environmental laws for this or have been, carried-out by TxDOT pursuant to 23 U.S.C. 327 and a Memorandum of December 16, 2014, and executed by FHWA and TxDOT.  NAME OSHEU COLUMN
	ADDRESS:



Proposed Intersection Improvement
State Highway (SH) 78 (Garland Road/ East Grand Avenue) at Gaston Avenue
Dallas County, Taxas
CSJ: 0009-02-067
November 13, 2018

The Texas Department of Transportation is seeking your comments on the proposed project. All written comments are welcome. All written comments must be postmarked by November 28, 2018.

Please Print

l oppose TxDOT's current Option 2 design because it disrupts the current balance of traffic between Gaston and Grand. Specifically, I am opposed to the current plan because:



· Option 2 re-aligns Garland Road directly onto Gaston Avenue, making Gaston the more accessible route

and directing a larger proportion of traffic onto it.

- It removes the straight alignment of Garland/Grand and thereby impedes direct access to I-30, South Dallas and Downtown.
- . It forces drivers who wish to remain on Grand and reach I-30 to take a left turn to do so.
- It removes a full lane of traffic from Garland to Grand through the intersection, thereby disproportionally burdening Gaston Avenue.
- It encourages commercial trucks wishing to reach I-30 and Downtown to leave SH78 a designated truck route – and take Gaston Avenue, a smaller roadway that is NOT a truck route.

Option 2 was selected by 71 individuals who do not represent all of the affected stakeholders and neighborhoods. Option 2 is not a community preferred plan because TxDOT has NOT to considered the impact that this project will have on the surrounding community.

(Per Texas Transportation Code, §201.811(a)(5)); check each of the following boxes that apply to you:
☐ I am employed by TxDOT
☐ I do business with TxDOT
I could benefit monetarily from the project or other item about which I am commenting

The environmental review, consultation, and other actions required by applicable Federal environmental laws for this project are being, or have been, carried-out by TxDOT pursuant to 23 U.S.C. 327 and a Memorandum of Understanding dated December 16, 2014, and executed by FHWA and TxDOT.

NAME: LOCA OWERS LOCAL
ADDRESS:



Proposed Intersection Improvement
State Highway (SH) 78 (Garland Road/East Grand Avenue) at Gaston Avenue
Dallas County, Texas
CSJ: 0009-02-067
November 13, 2018

The Texas Department of Transportation is seeking your comments on the proposed project. All written comments are welcome. All written comments must be postmarked by November 28, 2018.

Please Print

I oppose TxDQT's current Option 2 design because it disrupts the current balance of traffic between Gaston and Grand. Specifically, I am opposed to the current plan because:

Option 2 re-aligns Garland Road directly onto Gaston Avenue, making Gaston the more accessible route and directing a larger proportion of traffic onto it.

- It removes the straight alignment of Garland/Grand and thereby impedes direct access to 1-30, South Dallas and Downtown.
- . It forces drivers who wish to remain on Grand and reach I-30 to take a left turn to do so.
- it removes a full lane of traffic from Garland to Grand through the intersection, thereby disproportionally burdening Gaston Avenue.
- It encourages commercial trucks wishing to reach I-30 and Downtown to leave SH78 a designated truck route – and take Gaston Avenue, a smaller roadway that is NOT a truck route.

Option 2 was selected by 71 Individuals who do not represent all of the affected stakeholders and neighbor-hoods. Option 2 is not a community preferred plan because TxDOT has NOT to considered the impact that this project will have on the surrounding community.

(Per Texas Transportation Code, §201.811(a)(5)); check each of the following boxes that apply to you:
☐ I am employed by TxDOT
☐ I do business with TxDOT
☐ I could benefit monetarily from the project or other item about which I am commenting
The advisor mental review consultation and other actions required by applicable Federal environment

The environmental review, consultation, and other actions required by applicable Federal environmental laws for this project are being, or have been, carried-out by TxDOT pursuant to 23 U.S.C. 327 and a Memorandum of Understanding dated December 16, 2014, and executed by FHWA and TxDOT.

NAME JILL POILLDS

ADDRESS:

CITY:



Proposed Intersection Improvement
State Highway (SH) 78 (Garland Road/East Grand Avenue) at Gaston Avenue
Dallas County, Texas
CSJ: 0009-02-067
November 13, 2018

The Texas Department of Transportation is seeking your comments on the proposed project. All written comments are welcome. All written comments must be postmarked by November 28, 2018.

Please Print

I oppose TxDQT's current Option 2 design because it disrupts the current balance of traffic between Gaston and Grand. Specifically, I am opposed to the current plan because:

- Option 2 re-aligns Garland Road directly onto Gaston Avenue, making Gaston the more accessible route and directing a larger proportion of traffic onto it.
- It removes the straight alignment of Garland/Grand and thereby impedes direct access to I-30, South Dallas and Downtown.
- . It forces drivers who wish to remain on Grand and reach I-30 to take a left turn to do so.
- It removes a full lane of traffic from Garland to Grand through the intersection, thereby disproportionally burdening Gaston Avenue.
- It encourages commercial trucks wishing to reach I-30 and Downtown to leave SH78 a designated truck route – and take Gaston Avenue, a smaller roadway that is NOT a truck route.

Option 2 was selected by 71 Individuals who do not represent all of the affected stakeholders and neighborhoods. Option 2 is not a community preferred plan because TxDOT has NOT to considered the impact that this project will have on the surrounding community.

(Per Texas Transportation Code. 5	201.B11(a)(5)): check each of the following boxes that apply to you:
☐ I am employed by TxDOT	
I do business with TxDOT	
<ul> <li>I could benefit monetarily from</li> </ul>	the project or other item about which I am commenting
orolect are being, or have been	tation, and other actions required by applicable Federal environmental laws for this n. carried-out by TxDOT pursuant to 23 U.S.C. 327 and a Memorandum of 6, 2014, and executed by FHWA and TxDOT.
	NAME Mischell 11tter
	Address:
	CITY:

also baston is a neighborhood street and it does int need any additional.



Proposed Intersection Improvement
State Highway (SH) 78 (Garland Road/East Grand Avenue) at Gaston Avenue
Dallas County, Taxas
CSJ: 0009-02-067
November 13, 2018

The Texas Department of Transportation is seeking your comments on the proposed project. All written comments are welcome. All written comments must be postmarked by November 28, 2018.

Please Print

I oppose TxDQT's current Option 2 design because it disrupts the current balance of traffic between Gaston and Grand. Specifically, I am opposed to the current plan because:

- Option 2 re-aligns Garland Road directly onto Gaston Avenue, making Gaston the more accessible route and directing a larger proportion of traffic onto it.
- It removes the straight alignment of Garland/Grand and theraby impedes direct access to I-30, South Dallas
  and Downtown.
- . It forces drivers who wish to remain on Grand and reach 1-30 to take a left turn to do so.
- It removes a full lane of traffic from Garland to Grand through the intersection, thereby disproportionally burdening Gaston Avenue.
- It encourages commercial trucks wishing to reach I-30 and Downtown to leave SH78 a designated truck route – and take Gaston Avenue, a smaller roadway that is NOT a truck route.

Option 2 was selected by 71 individuals who do not represent all of the affected stakeholders and neighborhoods. Option 2 is not a community preferred plan because TxDOT has NOT to considered the impact that this project will have on the surrounding community.

(Per Texas Transportation Code, §201.811(a)(5)); check each of the following boxes that apply to you:

I am employed by Ta	XDOT				
☐ I do business with T					
<ul> <li>I could benefit mone</li> </ul>	etarity from the project	or other hem at	oout which I am o	commenting	
The environmental rev	iew, consultation, and	other actions re	quired by applica	ble Federal envir	conmental laws for this
project are being, or Understanding dated t	have been, carried	out by TxDOT	pursuant to 23	U.S.C. 327 ent	d a Memorandum of

NAME AND Brown

ADDRESS:

CITY:



Proposed Intersection Improvement

State Highway (SH) 78 (Garland Road/East Grand Avenue) at Gaston Avenue

Dallas County, Texas

CSJ: 0009-02-067

November 13, 2018

The Texas Department of Transportation is seeking your comments on the proposed project. All written comments are welcome. All written comments must be postmarked by November 28, 2018.

Please Pnnt

Loppose TxDQT's current Option 2 design because it disrupts the current balance of traffic between Gaston and Grand. Specifically, I am opposed to the current plan because:

and directing a larger propo	ortion of traffic onto it.
· It removes the straight align	ment of Garland/Grand and thereby impedes direct access to 1-30, South Dallas
and Downtown.	It bus m
. It forces drivers who wish to	o remain on Grand and reach 1-30 to take a left turn to do so. to do that!
<ul> <li>It removes a full lane of traff</li> </ul>	fic from Garland to Grand through the intersection, thereby disproportionally
burdening Gaston Avenue.  It encourages commercial to	It's already buttened enough! It drive it a lot rucks wishing to reach 1:30 and Downtown to leave SH78 - a designated truck
	renue, a smaller roadway that is NOT a truck route.
Option 2 was selected by 71	individuals who do not represent all of the affected stakeholders and neighbor-
boods Option 2 is not a com	amunity preferred plan because TxDOT has NOT to considered the impact that
HOOGS. OPSON E TO HOTE SON	inunity preferred plan because 12001 has 1401 to considered the impact that
this project will have on the s	
this project will have on the s	urrounding community.
this project will have on the s	
this project will have on the set  (Per Texas Transportation Code  1 am employed by TxDOT	urrounding community.
this project will have on the set  (Per Texas Transportation Code  1 am employed by TxDOT  1 do business with TxDOT	e. §201.811(a)(5)): check each of the following boxes that apply to you:
this project will have on the set  (Per Texas Transportation Code  1 am employed by TxDOT  1 do business with TxDOT	urrounding community.
this project will have on the set  (Per Texas Transportation Code  1 am employed by TxDOT  1 do business with TxDOT  1 could benefit monetarily from the environmental review, controlled, are being, or have it	e. §201.811(a)(5)): check each of the following boxes that apply to you:  om the project or other item about which I am commenting  isultation, and other actions required by applicable Federal environmental laws for this been, carried-out by TxDOT pursuant to 23 U.S.C. 327 and a Memorandum of er 16, 2014, and executed by FHWA and TxDOT.
this project will have on the set  (Per Texas Transportation Code  1 am employed by TxDOT  1 do business with TxDOT  1 could benefit monetarily from the environmental review, controlled, are being, or have it	e. §201.811(a)(5)): check each of the following boxes that apply to you:  om the project or other item about which I am commenting  isultation, and other actions required by applicable Federal environmental laws for this been, carried-out by TxDOT pursuant to 23 U.S.C. 327 and a Memorandum of
this project will have on the set  (Per Texas Transportation Code  1 am employed by TxDOT  1 do business with TxDOT  1 could benefit monetarily from the environmental review, controlled, are being, or have it	e. §201.811(a)(5)): check each of the following boxes that apply to you:  om the project or other item about which I am commenting  isultation, and other actions required by applicable Federal environmental laws for this been, carried-out by TxDOT pursuant to 23 U.S.C. 327 and a Memorandum of er 16, 2014, and executed by FHWA and TxDOT.

seno



Proposed Intersection Improvement
State Highway (SH) 78 (Garland Road/East Grand Avenue) at Gaston Avenue
Dallas County, Texas
CSJ: 0009-02-067
November 13, 2018

The Texas Department of Transportation is seeking your comments on the proposed project. All written comments are welcome. All written comments must be postmarked by November 28, 2018.

Please Print

oppose TxDOTs current Option 2 design because it disrupts the current balance of traffic between Gaston and Grand. Specifically, I am opposed to the current plan because:

- Option 2 re-aligns Garland Road directly onto Gaston Avenue, making Gaston the more accessible route and directing a larger proportion of traffic onto it.
- It removes the straight alignment of Garland/Grand and theraby impedes direct access to I-30, South Dallas
  and Downtown.
- . It forces drivers who wish to remain on Grand and reach I-30 to take a left turn to do so.
- It removes a full lane of traffic from Garland to Grand through the intersection, thereby disproportionally burdening Gaston Avenue.
- It encourages commercial trucks wishing to reach I-30 and Downtown to leave SH78 a designated truck route – and take Gaston Avenue, a smaller roadway that is NOT a truck route.

Option 2 was selected by 71 individuals who do not represent all of the affected stakeholders and neighborhoods. Option 2 is not a community preferred plan because TxDOT has NOT to considered the impact that this project will have on the surrounding community.

(Per Texas Transportation Code, §201.811(a)(5)); check each of the following boxes that apply to you:	
☐ I am employed by TxDOT	
☐ I do business with TxDOT	
☐ I could benefit monetarily from the project or other item about which I am commenting	
The environmental review, consultation, and other actions required by applicable Federal environmental laws for the project are being, or have been, carried-out by TxDOT pursuant to 23 U.S.C. 327 and a Memorandum of Understanding dated December 16, 2014, and executed by FHWA and TxDOT.	is

NAME: DAMA DAMESS: CITY:



Proposed Intersection Improvement
State Highway (SH) 78 (Garland Road/East Grand Avenue) at Gaston Avenue
Dallas County, Texas
CSJ: 0009-02-067
November 13, 2018

The Texas Department of Transportation is seeking your comments on the proposed project. All written comments are welcome. All written comments must be postmarked by November 28, 2018.

Please Pnnt

I oppose TxDQT's current Option 2 design because it disrupts the current balance of traffic between Gaston and Grand. Specifically, I am opposed to the current plan because:

- Option 2 re-aligns Garland Road directly onto Gaston Avenue, making Gaston the more accessible route and directing a larger proportion of traffic onto it.
- It removes the straight alignment of Garland/Grand and thereby impedes direct access to I-30, South Dallas
  and Downtown.
- . It forces drivers who wish to remain on Grand and reach I-30 to take a left turn to do so.
- It removes a full lane of traffic from Garland to Grand through the intersection, thereby disproportionally burdening Gaston Avenue. Will wood & MOVE TOO MUUM
- It encourages commercial trucks wishing to reach I-30 and Downtown to leave SH78 a designated truck route – and take Gaston Avenue, a smaller roadway that is NOT a truck route.

Option 2 was selected by 71 individuals who do not represent all of the affected stakeholders and neighbor-hoods. Option 2 is not a community preferred plan because TxDOT has NOT to considered the impact that this project will have on the surrounding community.

(Per Texas Transportation Code, §201.811(a)(5)); check each of the following boxes that apply to you:	
☐ I am employed by TxDOT	
☐ I do business with TxDOT	
☐ I could benefit monetarity from the project or other item about which I am commenting	
The environmental review, consultation, and other actions required by applicable Federal environmental laws for project are being, or have been, carried-out by TxDOT pursuant to 23 U.S.C. 327 and a Memorandum Understanding dated December 16, 2014, and executed by FHWA and TxDOT.	thi

NAME: WISW (VIVIVE)
ADDRESS: \_\_\_\_\_\_



Proposed Intersection Improvement
State Highway (SH) 78 (Garland Road/East Grand Avenue) at Gaston Avenue
Dallas County, Texas
CSJ: 0009-02-067
November 13, 2018

Please Print C
1 1/2 Na 1/2 How All
I Wanted allene the
The state of the s
melling held a me
arosetum on "113/18
However when I askued (a)
inder the sale of
6.45 LA THE I'M MELLING
The same of a state of
11/25 mot allama to enter to munich
topa sed V
(Per Texas Transportation Code, §201.811(a)(5)): check each of the following boxes that apply to your application to the following boxes that apply to your applications are applied by Transportation.
☐ I am employed by TxDOT ☐ I do business with TxDOT
☐ I could benefit monetarily from the project or other item about which I am commenting
The environmental review, consultation, and other actions required by applicable Federal environmental laws for this project are being, or have been, carried-out by TxDOT pursuant to 23 U.S.C. 327 and a Memorandum of Understanding dated December 16, 2014, and executed by FHWA and TxBOT.  NAME:  NAME:
ADDRESS:
City:



Proposed Intersection Improvement
State Highway (SH) 78 (Gariand Road/East Grand Avenue) at Gaston Avenue
Dallas County, Texas
CSJ: 0009-02-067
November 13, 2018

Please Print
Straighten the intersection.
Do not inchease Cartor truffic/Reg
Muto 70 7 80
er Texas Transportation Code, §201.811(a)(5)): check each of the following boxes that apply to you:
I am employed by TxDOT
I do business with TxDOT I could benefit monetarily from the project or other item about which I am commenting
ne environmental review, consultation, and other actions required by applicable Federal environmental laws for this roject are being, or have been, carried-out by TxDOT pursuant to 23 U.S.C. 327 and a Memorandum of inderstanding dated December 16, 2014, and executed by FHWA and TxDOT.  NAME: Will Kan, Jec.
ADDRESS:
Ciry:



Proposed Intersection Improvement
State Highway (SH) 78 (Garland Road/East Grand Avenue) at Gaston Avenue
Dallas County, Texas
CSJ: 0009-02-067
November 13, 2018

Please Print
Gaston & my mugation has street
Carrott My May May to the
Reep tookhie on Gardad - East Gard
Per Texas Transportation Code, §201.811(a)(5)): check each of the following boxes that apply to you:
I am employed by TxDOT I do business with TxDOT
I could benefit monetarily from the project or other item about which I am commenting
The environmental review, consultation, and other actions required by applicable Federal environmental laws for this project are being, or have been, carried-out by TxDOT pursuant to 23 U.S.C. 327 and a Memorandum of Inderstanding dated Decamber 16, 2014, and executed by FHWA and TxDOT.
NAME: SERGIO PAREDES
ADDRESS:
Ciry:



Proposed Intersection Improvement
State Highway (SH) 78 (Garland Road/East Grand Avenue) at Gaston Avenue
Dallas County, Texas
CSJ: 0009-02-067
November 13, 2018

Please Print	
Gastonism	us neighbothord Street
Lanhard	by leave my have in Jakevood he caus
of the traffe	U. U.
12 11 12	1
Keep through	traffic on Garlad JEast Green
0	
	<u> </u>
er Texas Transportation Code, §20	01.811(a)(5)): check each of the following boxes that apply to you:
I am employed by TxDOT I do business with TxDOT	
	e project or other item about which I am commenting
roject are being, or have been,	tion, and other actions required by applicable Federal environmental laws for this carried-out by TxDOT pursuant to 23 U.S.C. 327 and a Memorandum of 2014, and executed by FHWA and TxDOT.
	NAME: John R. Myers Myers
AD	DRESS:
	CITY:



Proposed Intersection Improvement
State Highway (SH) 78 (Garland Road/East Grand Avenue) at Gaston Avenue
Dallas County, Texas
CSJ: 0009-02-067
November 13, 2018

Please Print				)	
- Gaston	avenue	- ls a neig	gliothore	Street:	_ _ _ ,
- Traffic	, to 150	can go do	we Garle	col East	Mand
					_
					_
					_
(Per Texas Transportation Co ☐ I am employed by TxDOT ☐ I do business with TxDOT ☐ I could benefit monetarily				ply to you:	
The environmental review, co project are being, or have Understanding dated Decem	been, carried-out aber 16, 2014, and e	by TxDOT pursuant	to 23 U.S.C. 327 a	and a Memorandum	of
	ADDRESS:				



Proposed Intersection Improvement
State Highway (SH) 78 (Garland Road/East Grand Avenue) at Gaston Avenue
Dallas County, Texas
CSJ: 0009-02-067
November 13, 2018

Please Print
- Save Gaston Lot michforthood Hoffic Keep through trypic on Garlind/East Grand
(Per Texas Transportation Code, §201.811(a)(5)): check each of the following boxes that apply to you:
☐ I am employed by TxDOT  ☐ I do business with TxDOT
☐ I could benefit monetarily from the project or other item about which I am commenting
The environmental review, consultation, and other actions required by applicable Federal environmental laws for this project are being, or have been, carried-out by TxDOT pursuant to 23 U.S.C. 327 and a Memorandum of Understanding dated December 16, 2014, and executed by FHWA and TxDOT.  NAME:  ADDRESS:



Proposed Intersection Improvement
State Highway (SH) 78 (Garland Road/East Grand Avenue) at Gaston Avenue
Dallas County, Texas
CSJ: 0009-02-067
November 13, 2018

The Texas Department of Transportation is seeking your comments on the proposed project. All written comments are welcome. All written comments must be postmarked by November 28, 2018.

Please Print

	A -1	• >	. / 1	1-0
> 5+8%	D deth	De my	ntality	hotel
- 1	11-	1/1/1/1	21/0	7 7 3
In t	the MM	estrica	The	4
-	h 1		1. 1.	1
Mair	the HOR	Buch 7	playe	(nem)
, /).	1) 11 101	111 -1	- 600	42/
balle	W Ma/ M	nelitelle	on till	MITIM
1 lots	ne relas	we in	that ax	110
7	11/1	1 4	1 1 1	1.1
( )Ou	el colous t	to chap	fre Ok	to law
	=/)	01	1	
	ation code, §201.811(a)(5)): cf	heck each of the following	ig boxes that apply to yo	ou:
☐ I am employed by ☐ I do business with				
	netarily from the project or othe	er item about which I am	commenting	
The environmental re	eview, consultation, and other a	actions required by applic	cable Federal environm	ental laws for this
project are being, o	or have been, carried-out by d December 16, 2014, and exec	TxDOT pursuant to 2	3 U.S.C. 327 and a	
ondoronong doctor		CO IN		00-110 11000
	NAME:	0/2/01	J 660	RgeNe HARRI
	ADDRESS			



Proposed Intersection Improvement
State Highway (SH) 78 (Garland Road/East Grand Avenue) at Gaston Avenue
Dallas County, Texas
CSJ: 0009-02-067
November 13, 2018

Please Print
I am opposed to the Dot Plan to
mereade rapie en gastonale.
Why destroy neighborhoods?
<del></del>
Per Texas Transportation Code, §201.811(a)(5)); check each of the following boxes that apply to you:
I I am employed by TxDOT I do business with TxDOT
I could benefit monetarily from the project or other item about which I am commenting
a readile deficite monocastly from the project of other ferm about which i aim cosmittations
he environmental review, consultation, and other actions required by applicable Federal environmental laws for this
project are being, or have been, carried-out by TxDOT pursuant to 23 U.S.C. 327 and a Memorandum of Inderstanding dated December 16, 2014, and executed by FHWA and TxDOT.
C1/12 2 + 1
NAME: SUSAN MURIARA
ADDRESS:



Proposed Intersection Improvement
State Highway (SH) 78 (Garland Road/East Grand Avenue) at Gaston Avenue
Dallas County, Texas
CSJ: 0009-02-067
November 13, 2018

Please Print
I druie this inversection often.
Stis dangerous, exmeds to be a
Gastin needs to be deemphacied
Per Texas Transportation Code, §201.811(a)(5)): check each of the following boxes that apply to you:
☐ I am employed by TxDOT ☐ I do business with TxDOT
I could benefit monetarily from the project or other item about which I am commenting
The environmental review, consultation, and other actions required by applicable Federal environmental laws for this project are being, or have been, carried-out by TxDOT pursuant to 23 U.S.C. 327 and a Memorandum of Understanding dated December 16, 2014, and executed by FHWA and TxDOT.  NAME: July B Hawi Serry B. HAR 1815
ADDRESS: SERRYD, 14AR1813
City:



Proposed intersection Improvement
State Highway (SH) 78 (Gariand Road/East Grand Avenue) at Gaston Avenue
Dallas County, Texas
CSJ: 0009-02-067
November 13, 2018

Please Print	
Traffic news po Garland & East 61	Etax 12 and to 150
There are 2 horton	iedistricts that
(Per Texas Transportation Code, §201.811(a)(5)): check each of t  ☐ I am employed by TxDOT  ☐ I do business with TxDOT  ☐ I could benefit monetarily from the project or other item about	
The environmental review, consultation, and other actions require project are being, or have been, carried-out by TxDOT pursuant Understanding dated December 16, 2014, and executed by FHW.  NAME: ADDRESS:  CITY:	pant to 23 U.S.C. 327 and a Memorandum of A and TxDOT.



Proposed Intersection Improvement
State Highway (SH) 78 (Garland Road/East Grand Avenue) at Gaston Avenue
Dallas County, Texas
CSJ: 0009-02-067
November 13, 2018

Please Print	
Ju N	une traffie onto Gaston
Ton	mich alreade
I am employed by TxDOT I do business with TxDOT	ode, §201.811(a)(5)): check each of the following boxes that apply to you: from the project or other item about which I am commenting
oject are being, or have	onsultation, and other actions required by applicable Federal environmental laws for this been, carried-out by TxDOT pursuant to 23 U.S.C. 327 and a Memorandum of other 16, 2014, and executed by FHWA and TxDOT.  NAME: Name:
	ADDRESS:



Proposed Intersection Improvement
State Highway (SH) 78 (Garland Road/East Grand Avenue) at Gaston Avenue
Dallas County, Texas
CSJ: 0009-02-067
November 13, 2018

Please Print
More & regice on Gaston despreys neightrahood
Deep toaffied on Garland/East Crand
(Per Texas Transportation Code, §201.811(a)(5)): check each of the following boxes that apply to you:
☐ I am employed by TxDOT
I do business with TxDOT
I could benefit monetarily from the project or other item about which I am commenting
The environmental review, consultation, and other actions required by applicable Federal environmental laws for this project are being, or have been, carried-out by TxDOT pursuant to 23 U.S.C. 327 and a Memorandum of Understanding dated December 16, 2014, and executed by FHWA and TxDOT.  NAME: HEN GRUMP
Address:
City:



Proposed Intersection Improvement
State Highway (SH) 78 (Garland Road/East Grand Avenue) at Gaston Avenue
Dallas County, Texas
CSJ: 0009-02-067
November 13, 2018

Please Print	
Do not werease the traffic on Baston. Gastonic a retidental Street. Take the traffic to Onterstate 30 Via Stafe Highny	
Per Texas Transportation Code, §201.811(a)(5)): check each of the following boxes that apply to you:  I am employed by TxDOT  I do business with TxDOT  I could benefit monetarily from the project or other item about which I am commenting	
The environmental review, consultation, and other actions required by applicable Federal environmental laws for this project are being, or have been, carried-out by TxDOT pursuant to 23 U.S.C. 327 and a Memorandum of Understanding dated December 16, 2014, and executed by FHWA and TxDOT.  NAME:  ADDRESS:	
CITY	



Proposed Intersection Improvement
State Highway (SH) 78 (Garland Road/East Grand Avenue) at Gaston Avenue
Dallas County, Texas
CSJ: 0009-02-067
November 13, 2018

Please Print
Fix the interaction to lessen trafficon Gaston NOT misselve is
Per Texas Transportation Code, §201.811(a)(5)); check each of the following boxes that apply to you:  I I am employed by TxDOT
I do business with TxDOT
I could benefit monetarily from the project or other item about which I am commenting
the environmental review, consultation, and other actions required by applicable Federal environmental laws for this project are being, or have been, carried-out by TxDOT pursuant to 23 U.S.C. 327 and a Memorandum of Inderstanding dated December 16, 2014, and executed by FHWA and TxDOT.
NAME: Nash Hylme
Address:
City



Proposed Intersection Improvement
State Highway (SH) 78 (Garland Road/East Grand Avenue) at Gaston Avenue
Dallas County, Texas
CSJ: 0009-02-067
November 13, 2018

Please Print	
$\Delta$	
11	same to VI.
1/00	11100 Chance
70	N - 1/9
101	25(10h // //
	3 1 1
<del> </del>	
Per Texas Transport	ation Code, §201.811(a)(5)): check each of the following boxes that apply to you:
I am employed by	
I do business with	TXDOT netarily from the project or other item about which I am commenting
project are being,	eview, consultation, and other actions required by applicable Federal environmental laws for this or have been, carried-out by TxDOT pursuant to 28 U.S.C. 327 and a Memorandum of
Inderstanding dated	December 16, 2014, and executed by FHWA and TXDOT
	NAME: DIS
	ADDRESS:
	CITY:



Proposed Intersection Improvement
State Highway (SH) 78 (Garland Road/East Grand Avenue) at Gaston Avenue
Dallas County, Texas
CSJ: 0009-02-067
November 13, 2018

Please Print	
Consia	tedation To For
( see he	we manage to pit,
other.	Those against each
CARL 1	ned Stme Crewseling
	s, §201.811(a)(5)): check each of the following boxes that apply to you:
☐ I am employed by TxDOT ☐ I do business with TxDOT	
	m the project or other item about which I am commenting
The environmental review, cons project are being, or have b	sultation, and other actions required by applicable Federal environmental laws for this een, carried-out by TxDOT pursuant to 28 U.S.C. 327 and a Memorandum of r 16, 2014, and executed by FHWA and TxDOT.
	ADDRESS:



Proposed Intersection Improvement
State Highway (SH) 78 (Garland Road/East Grand Avenue) at Gaston Avenue
Dallas County, Texas
CSJ: 0009-02-067
November 13, 2018

The Texas Department of Transportation is seeking your comments on the proposed project. All written comments are welcome. All written comments must be postmarked by November 28, 2018.

Please Print

LOPINSE Option 2 Decuise Will alsyupt the
flowled the neighborhood and Gaston Avenue
by transering the present easily accessible
+10W of traffic to 1, 30 onto a more
complicated mean by making traffic to
manuever throug neighbor hoods that are
not design for the traffic +1800
Hiso Dresent probems to tamily with Children
having to deal with the business of such a small
road
(Per Texas Transportation Code, §201.811(a)(5)); check each of the following boxes that apply to you:
☐ I am employed by TxDOT
☐ I do business with TxDOT ☐ I could benefit monetarily from the project or other item about which I am commenting
The environmental review, consultation, and other actions required by applicable Federal environmental laws for this project are being, or have been, carried-out by TxDOT pursuant to 23 U.S.C. 327 and a Memorandum of
Understanding dated December 16, 2014, and executed by FHWA and TxDOT.
$C_1$ $A_1$ $A_2$ $A_3$ $A_4$
NAME: CIOVIA HORMS-IICCIAM SIQUELLAND
ADDRESS:
CITY:



Proposed Intersection Improvement
State Highway (SH) 78 (Garland Road/East Grand Avenue) at Gaston Avenue
Dallas County, Texas
CSJ: 0009-02-067
November 13, 2018

Please Print I am against this because they are
trying to sogregate the Latin community
Colonial Col
(EAST GRAND) from the predominately white
Community (LITTLE FOREST ITILLS).
(Per Texas Transportation Code, §201.811(a)(5)): check each of the following boxes that apply to you:
☐ I am employed by TxDOT
<ul> <li>I do business with TxDOT</li> <li>I could benefit monetarily from the project or other item about which I am commenting</li> </ul>
The environmental review, consultation, and other actions required by applicable Federal environmental laws for this project are being, or have been, carried-out by TxDOT pursuant to 23 U.S.C. 327 and a Memorandum of Understanding dated December 16, 2014, and executed by FHWA and TxDOT.
× - A
NAME: Jam G - RAMIAN ACKERMAN
Address:
CITY:



Proposed Intersection Improvement
State Highway (SH) 78 (Garland Road/East Grand Avenue) at Gaston Avenue
Dallas County, Texas
CSJ: 0009-02-067
November 13, 2018

Please Print I appose option#2. because it
Further aggravate as already turdessome
traffic problem in LAKELDAD/TUNIUS
Heights beigh bor bood, disturb the
quality of MFe and the value of my
property.
TX'dot need to do Far more extensive
research or communities impacted (if
In Fact they've done any at all ) and
do a great deal more longterm and
multiphase planning before they spend
A Tintersection w/a 3 way synchronized traff
(Per Texas Transportation Code, §201.811(a)(5)): check each of the following boxes that apply to you:
☐ i am employed by TxDOT
☐ I do business with TxDOT ☐ I could benefit monetarily from the project or other item about which I am commenting
The environmental review, consultation, and other actions required by applicable Federal environmental laws for this project are being, or have been, carried-out by TxDOT pursuant to 23 U.S.C. 327 and a Memorandum of Understanding dated December 16, 2014, and executed by FHWA and TxDOT.
NAME: BOBERT ACKERMAN, Bold Chi
Address:
CITY: _



Proposed Intersection Improvement
State Highway (SH) 78 (Garland Road/East Grand Avenue) at Gaston Avenue
Dallas County, Texas
CSJ: 0009-02-067
November 13, 2018

The Texas Department of Transportation is seeking your comments on the proposed project. All written comments are welcome. All written comments must be postmarked by November 28, 2018.

Please Print aus MANY MOVE YEASOLS ! (Per Texas Transportation Code, §201.811(a)(5)): check each of the following boxes that apply to you: ☐ I am employed by TxDOT ☐ I do business with TxDOT □ I could benefit monetarily from the project or other item about which I am commenting The environmental review, consultation, and other actions required by applicable Federal environmental laws for this project are being, or have been, carried-out by TxDOT pursuant to 23 U.S.C. 327 and a Memorandum of Understanding dated December 16, 2014, and executed by FHWA and TxDOT. Kerman NAME: ADDRESS: CITY:



Proposed Intersection Improvement State Highway (SH) 78 (Garland Road/East Grand Avenue) at Gaston Avenue Dallas County, Texas CSJ: 0009-02-067 November 13, 2018

The Texas Department of Transportation is seeking your comments on the proposed project. All written comments are welcome. All written comments must be postmarked by November 28, 2018.

Please Print This change would put an
Ummesserons burden on agston Rd
aiready dangerous and surrounding
Distopic neighborhoods and
Lakewood Center.
Garland runs straight into
gast Grand which a read u has
Three lanes and goes straight
40 30.
This would lead to more construc-
tion in the fature.
What's the legie of this trian
from people outside of melanhorhood?
THE PROPERTY OF THE PROPERTY O
(Per Texas Transportation Code, §201.811(a)(5)): check each of the following boxes that apply to you:
☐ I am employed by TxDOT
☐ I do business with TxDOT
☐ I could benefit monetarily from the project or other item about which I am commenting
The environmental review, consultation, and other actions required by applicable Federal environmental laws for this project are being, or have been, carried-out by TxDOT pursuant to 23 U.S.C. 327 and a Memorandum of

Understanding dated December 16, 2014, and executed by FHWA and TxDOT.

NAME:	Anna S	martinez	
ADDRESS:			
CITY:			



Proposed intersection improvement

State Highway (SH) 78 (Gariand Road/East Grand Avenue) at Gaston Avenue

Dallas County, Texas CSJ: 0009-02-067 November 13, 2018

The Texas Department of Transportation is seeking your comments on the proposed project. All written comments are welcome. All written comments must be postmarked by November 28, 2018.

RETURN:

TXDOT DALLAS DISTRICT OFFICE
ATTN: LANI MARSHALL, P.E., CSJ 0009-02-067, SH 78
4777 E. U.S. HIGHWAY 80
MESQUITE, TEXAS 75150-6643

Please Print

I oppose Option 2 in its current form. It has a dual negative effect. It funnels			
additional traffic through many historic residentail neighborshoods. And at			
the same time it makes it harder to reach the many alternate routes, both			
current and planned, along Grand to access I-30, Fair Park, Deep Ellum and			
downtown Dalias.			
(Per Texas Transportation Code, §201.811(a)(5)): check each of the following boxes that apply to you:			
☐ I am employed by TxDOT			
☐ I do business with TxDOT			
☐ I could benefit monetarily from the project or other item about which I am commenting			
The environmental review, consultation, and other actions required by applicable Federal environmental laws for this project are being, or have been, carried-out by TxDOT pursuant to 23 U.S.C. 327 and a Memorandum of Understanding dated December 16, 2014, and executed by FHWA and TxDOT.			
NAME: Valerie Laiser			
Address:			



Proposed Intersection Improvement
State Highway (SH) 78 (Garland Road/East Grand Avenue) at Gaston Avenue
Dallas County, Texas
CSJ: 0009-02-067
November 13, 2018

Flease Print I oppose Option Zin its current form. It has a dual negative effect. It tunnels additional traffic through many historic residential negative and at the same time it makes it harder to reach the many alternate routes, both current and planned along Grand to access I-30, Fair Parly, Deep & Illum and down Dallas
(Per Texas Transportation Code, §201.811(a)(5)): check each of the following boxes that apply to you:
☐ I am employed by TxDOT
☐ i do business with TxDOT
☐ I could benefit monetarily from the project or other item about which I am commenting
The environmental review, consultation, and other actions required by applicable Federal environmental laws for this project are being, or have been, carried-out by TxDOT pursuant to 23 U.S.C. 327 and a Memorandum of Understanding dated December 16, 2014, and executed by FHWA and TxDOT.  NAME: OCAM KAISER
Address:
CITY



Proposed Intersection Improvement

State Highway (SH) 78 (Garland Road/East Grand Avenue) at Gaston Avenue

Dallas County, Texas CSJ: 0009-02-067 November 13, 2018

The Texas Department of Transportation is seeking your comments on the proposed project. All written comments are welcome. All written comments must be postmarked by November 28, 2018.

RETURN:

**TXDDT DALLAS DISTRICT OFFICE** 

ATTN: LANI MARSHALL, P.E., CSJ 0009-02-067, SH 78

4777 E. U.S. HIGHWAY 80

ne
h
_
on.
this of



Proposed Intersection Improvement
State Highway (SH) 78 (Garland Road/East Grand Avenue) at Gaston Avenue
Dallas County, Texas
CSJ: 0009-02-067
November 13, 2018

The Texas Department of Transportation is seeking your comments on the proposed project. All written comments are welcome. All written comments must be postmarked by November 28, 2018.

Please Print

I oppose TxDOT's current Option 2 design because it disrupts the current balance of traffic between Gaston and Grand. Specifically, I am opposed to the current plan because:

- Option 2 re-aligns Garland Road directly onto Gaston Avenue, making Gaston the more accessible route and directing a larger proportion of traffic onto it.
- It removes the straight alignment of Garland/Grand and thereby impedes direct access to I-30, South Dallas and Downtown.
- It forces drivers who wish to remain on Grand and reach I-30 to take a left turn to do so.
- It removes a full lane of traffic from Garland to Grand through the intersection, thereby disproportionally burdening Gaston Avenue.
- It encourages commercial trucks wishing to reach I-30 and Downtown to leave SH78 a designated truck route – and take Gaston Avenue, a smaller roadway that is NOT a truck route.

Option 2 was selected by 71 Individuals who do not represent all of the affected stakeholders and neighborhoods. Option 2 is not a community preferred plan because TxDOT has NOT to considered the impact that this project will have on the surrounding community.

(Per Texas Transportation Code, §201.811(a)(5)): check each of the following boxes that apply to you:
☐ I am employed by TxDOT
☐ I do business with TxDOT
I could benefit monetarily from the project or other item about which I am commenting
The analysis are the state of t

The environmental review, consultation, and other actions required by applicable Federal environmental laws for this project are being, or have been, carried-out by TxDOT pursuant to 23 U.S.C. 327 and a Memorandum of Understanding dated December 16, 2014, and executed by FHWA and TxDOT.

NAME: Brendan Demuty

ADDRESS:

CITY:



Proposed Intersection Improvement
State Highway (SH) 78 (Garland Road/East Grand Avenue) at Gaston Avenue
Dallas County, Texas
CSJ: 0009-02-067
November 13, 2018

The Texas Department of Transportation is seeking your comments on the proposed project. All written comments are welcome. All written comments must be postmarked by November 28, 2018.

Please Print

I oppose TxDQT's current Option 2 design because it disrupts the current balance of traffic between Gaston and Grand. Specifically, I am opposed to the current plan because:

- Option 2 re-aligns Garland Road directly onto Gaston Avenue, making Gaston the more accessible route and directing a larger proportion of traffic onto it.
- It removes the straight alignment of Garland/Grand and thereby impedes direct access to I-30, South Daties and Downtown.
- It forces drivers who wish to remain on Grand and reach i-30 to take a left turn to do so.
- It removes a full lane of traffic from Garland to Grand through the intersection, thereby disproportionally burdening Gaston Avenue.
- It encourages commercial trucks wishing to reach I-30 and Downtown to leave SH78 a designated truck route – and take Gaston Avenue, a smaller roadway that is NOT a truck route.

Option 2 was selected by 71 Individuals who do not represent all of the affected stakeholders and neighborhoods. Option 2 is not a community preferred plan because TxDOT has NOT to considered the Impact that this project will have on the surrounding community.

(Fer reads transportation code, 3201011(a)(5)), Chack each of the following toxes that apply to you.	
☐ I am employed by TxDOT	
☐ I do business with TxDOT	
☐ I could benefit monetarily from the project or other item about which I am commenting	
The environmental review, consultation, and other actions required by applicable Federal environmental laws	s I

NAME	Susanne Mayor
ADDRESS:	
CITY	



Proposed Intersection Improvement
State Highway (SH) 78 (Garland Road/East Grand Avenue) at Gaston Avenue
Dallas County, Texas
CSJ: 0009-02-067
November 13, 2018

The Texas Department of Transportation is seeking your comments on the proposed project. All written comments are welcome. All written comments must be postmarked by November 28, 2018.

Please Print

I oppose TxDOTs current Option 2 design because it disrupts the current balance of traffic between Gaston and Grand. Specifically, I am opposed to the current plan because:

- Option 2 re-aligns Gariand Road directly onto Gaston Avenue, making Gaston the more accessible route and directing a larger proportion of traffic onto it.
- It removes the straight alignment of Garland/Grand and theraby impedes direct access to I-30, South Datles and Downtown.
- . It forces drivers who wish to remain on Grand and reach I-30 to take a left turn to do so.
- It removes a full lane of traffic from Garland to Grand through the intersection, thereby disproportionally burdening Gaston Avenue.
- It encourages commercial trucks wishing to reach 1-30 and Downtown to leave SH78 a designated truck route and take Gaston Avenue, a smaller roadway that is NOT a truck route.

Option 2 was selected by 71 Individuals who do not represent all of the affected stakeholders and neighborhoods. Option 2 is not a community preferred plan because TxDOT has NOT to considered the impact that this project will have on the surrounding community.

(Per Texas Transportation Code, §201.811(a)(5)); check each of the following boxes that apply to you:
O I am employed by TxDOT
☐ I do business with TxDOT
I could benefit monetarily from the project or other item about which I am commenting

NAME:	Mike	Mayor		
ADDRESS:				
CITY:				
-				



Proposed Intersection Improvement
State Highway (SH) 78 (Garland Road/East Grand Avenue) at Gaston Avenue
Dallas County, Texas
CSJ: 0009-02-067
November 13, 2018

The Texas Department of Transportation is seeking your comments on the proposed project. All written comments are welcome. All written comments must be postmarked by November 28, 2019.


Please Print

I oppose TxDOT's current Option 2 design because it disrupts the current belance of traffic between Gaston and Grand. Specifically, I am opposed to the current plan because:

- Option 2 re-aligns Gariand Road directly onto Gaston Avenue, making Gaston the more accessible route and directing a larger proportion of traffic onto it.
- It removes the straight alignment of Garland/Grand and thereby impedes direct access to I-30, South Datles
  and Downtown.
- . It forces drivers who wish to remain on Grand and reach I-30 to take a left turn to do so.
- It removes a full lane of traffic from Garland to Grand through the intersection, thereby disproportionally burdening Gaston Avenue.
- It encourages commercial trucks wishing to reach I-30 and Downtown to leave SH78 a designated truck route – and take Gaston Avenue, a smaller roadway that is NOT a truck route.

Option 2 was selected by 71 individuals who do not represent all of the affected stakeholders and neighborhoods. Option 2 is not a community preferred plan because TxDOT has NOT to considered the impact that this project will have on the surrounding community.

(Per Texas Transportation Code, §201.811(a)(5)): check each of the following boxes that apply to you:	
☐ I am employed by TxDOT	
☐ I do business with TxDOT	
☐ I could benefit monetarily from the project or other Item about which I am commenting	





Proposed Intersection Improvement
State Highway (SH) 78 (Garland Road/East Grand Avenue) at Gaston Avenue
Dallas County, Texas
CSJ: 0009-02-067
November 13, 2018

The Texas Department of Transportation is seeking your comments on the proposed project. All written comments are welcome. All written comments must be postmarked by November 28, 2018.

Please Print

I oppose TxDOT's current Option 2 design because it disrupts the current balance of traffic between Gaston and Grand. Specifically, I am opposed to the current plan because:

- Option 2 re-aligns Gariand Road directly onto Gaston Avenue, making Gaston the more accessible route and directing a larger proportion of traffic onto it.
- It removes the straight alignment of Garland/Grand and thereby impedes direct access to I-30, South Dallas and Downtown.
- It forces drivers who wish to remain on Grand and reach I-30 to take a left turn to do so.
- It removes a full tane of traffic from Gariand to Grand through the intersection, thereby disproportionally burdening Gaston Avenue.
- It encourages commercial trucks wishing to reach I-30 and Downtown to leave SH78 a designated truck route – and take Gaston Avenue, a smaller roadway that is NOT a truck route.

Option 2 was selected by 71 individuals who do not represent all of the affected stakeholders and neighbor-hoods. Option 2 is not a community preferred plan because TxDOT has NOT to considered the impact that this project will have on the surrounding community.

(Per Texas Transportation Code, §201.811(a)(5)); check each of the following boxes that apply to you:	
☐ I am employed by TxDOT	
☐ I do business with TxDOT	
☐ I could benefit monetarily from the project or other item about which I am commenting	

NAME:	Heidi	Alexander	
ADDRESS:			
0.477			
CITY:			



Proposed Intersection Improvement
State Highway (SH) 78 (Garland Road/East Grand Avenue) at Gaston Avenue
Dallas County, Texas
CSJ: 0009-02-067
November 13, 2018

The Texas Department of Transportation is seeking your comments on the proposed project. All written comments are welcome. All written comments must be postmerked by November 28, 2018.

Please Print

I oppose TxDOT's current Option 2 design because it disrupts the current balance of traffic between Gaston and Grand. Specifically, I am opposed to the current plan because:

- Option 2 re-aligns Garland Road directly onto Gaston Avenue, making Gaston the more accessible route and directing a larger proportion of traffic onto it.
- It removes the straight alignment of Garland/Grand and thereby impedes direct access to I-30, South Dallas and Downtown.
- . It forces drivers who wish to remain on Grand and reach I-30 to take a left turn to do so.
- It removes a full lane of traffic from Garland to Grand through the intersection, thereby disproportionally burdening Gaston Avenue.
- It encourages commercial trucks wishing to reach I-30 and Downtown to leave SH78 a designated truck route – and take Gaston Avenue, a smaller roadway that is NOT a truck route.

Option 2 was selected by 71 Individuals who do not represent all of the affected stakeholders and neighborhoods. Option 2 is not a community preferred plan because TxDOT has NOT to considered the impact that this project will have on the surrounding community.

(Per Texas Transportation Code, §201.811(a)(5)): check each of the following boxes that apply to you:
☐ I am employed by TxDOT
☐ I do business with TxDOT
☐ I could benefit monetarily from the project or other item about which I am commenting

NAME:	Michael Wie	
ADDRESS:		
City:		



Proposed Intersection Improvement
State Highway (SH) 78 (Garland Road/East Grand Avenue) at Gaston Avenue
Dallas County, Texas
CSJ: 0009-02-067
November 13, 2018

The Texas Department of Transportation is seeking your comments on the proposed project. All written comments are welcome. All written comments must be postmerked by November 28, 2018.

Please Print

I oppose TxDOT's current Option 2 design because it disrupts the current balance of traffic between Gaston and Grand. Specifically, I am opposed to the current plan because:

- Option 2 re-aligns Gariand Road directly onto Gaston Avenue, making Gaston the more accessible route and directing a larger proportion of traffic onto it.
- It removes the straight alignment of Garland/Grand and thereby impedes direct access to I-30, South Dallas and Downtown.
- . It forces drivers who wish to remain on Grand and reach I-30 to take a left turn to do so.
- It removes a full lane of traffic from Garland to Grand through the intersection, thereby disproportionally burdening Gaston Avenue.
- It encourages commercial trucks wishing to reach I-30 and Downtown to leave SH78 a designated truck route – and take Gaston Avenue, a smaller roadway that is NOT a truck route.

Option 2 was selected by 71 Individuals who do not represent all of the affected stakeholders and neighborhoods. Option 2 is not a community preferred plan because TxDOT has NOT to considered the impact that this project will have on the surrounding community.

(Per Texas Transportation Code, §201.811(a)(5)): check each of the following boxes that apply to you:	
(recreases transportation code, 9201.013(a)(3)). Check each of the following soxes that apply to you.	
☐ I am employed by TxDOT	
☐ I do business with TxDOT	
☐ I could benefit monetarily from the project or other item about which I am commenting	
was a supplied to the supplied of the supplied to the supplied	100.0

The environmental review, consultation, and other actions required by applicable Federal environmental laws for this project are being, or have been, carried-out by TxDOT pursuant to 23 U.S.C. 327 and a Memorandum of Understanding dated December 16, 2014, and executed by FHWA and TxDOT.



Proposed Intersection Improvement
State Highway (SH) 78 (Garland Road/East Grand Avenue) at Gaston Avenue
Dallas County, Texas
CSJ: 0009-02-067
November 13, 2015

The Texas Department of Transportation is seeking your comments on the proposed project. All written comments are welcome. All written comments must be postmarked by November 28, 2018.

Please Print

I oppose TxDOT's current Option 2 design because it disrupts the current balance of traffic between Gaston and Grand. Specifically, I am opposed to the current plan because:

- Option 2 re-aligns Garland Road directly onto Gaston Avenue, making Gaston the more accessible route and directing a larger proportion of traffic onto it.
- It removes the straight alignment of Garland/Grand and thereby impedes direct access to I-30, South Dallas and Downtown.
- It forces drivers who wish to remain on Grand and reach I-30 to take a left turn to do so.
- It removes a full tane of traffic from Garland to Grand through the intersection, thereby disproportionally burdening Gaston Avenue.
- It encourages commercial trucks wishing to reach I-30 and Downtown to leave SH78 a designated truck route – and take Gaston Avenue, a smaller roadway that is NOT a truck route.

Option 2 was selected by 71 Individuals who do not represent all of the affected stakeholders and neighborhoods. Option 2 is not a community preferred plan because TxDOT has NOT to considered the impact that this project will have on the surrounding community.

(Per Texas Transportation Code, §201.811(a)(5)): check each of the following boxes that apply to you:
☐ I am employed by TxDOT
☐ I do business with TxDOT
□ I could benefit monetarily from the project or other item about which I am commenting

NAME	Susan Meyer	
ADDRESS:		
22		
CITY:	7 - 2	———————————————————————————————————————



Proposed Intersection Improvement
State Highway (SH) 78 (Garland Road/East Grand Avenue) at Gaston Avenue
Dallas County, Texas
CSJ: 0009-02-067
November 13, 2018

The Texas Department of Transportation is seeking your comments on the proposed project. All written comments are welcome. All written comments must be postmarked by November 28, 2018.

Please Print

I oppose TxDOTs current Option 2 design because it disrupts the current balance of traffic between Gaston and Grand. Specifically, I am opposed to the current plan because:

- Option 2 re-aligns Garland Road directly onto Gaston Avenue, making Gaston the more accessible route and directing a larger proportion of traffic onto it.
- It removes the straight alignment of Garland/Grand and thereby impedes direct access to I-30, South Dallas and Downtown.
- . It forces drivers who wish to remain on Grand and reach I-30 to take a left turn to do so.
- It removes a full lane of traffic from Garland to Grand through the intersection, thereby disproportionally burdening Gaston Avenue.
- It encourages commercial trucks wishing to reach I-30 and Downtown to leave SH78 a designated truck route – and take Gaston Avenue, a smaller roadway that is NOT a truck route.

Option 2 was selected by 71 individuals who do not represent all of the affected stakeholders and neighborhoods. Option 2 is not a community preferred plan because TxDOT has NOT to considered the impact that this project will have on the surrounding community.

(Per Texas Transportation Code, §201.811(a)(5)): check each of the following boxes that apply to you:
☐ I am employed by TxDOT
☐ I do business with TxDOT
☐ I could benefit monetarily from the project or other item about which I am commenting

NAME:	Sintt	Lewis	
ADDRESS:			
-			
CITY:			



Proposed Intersection Improvement
State Highway (SH) 78 (Garland Road/East Grand Avenue) at Gaston Avenue
Dallas County, Texas
CSJ: 0009-02-067
November 13, 2018

The Texas Department of Transportation is seeking your comments on the proposed project. All written comments are welcome. All written comments must be postmarked by November 28, 2018.

Please Print

I oppose TxDOT's current Option 2 design because it disrupts the current balance of traffic between Gaston and Grand. Specifically, I am opposed to the current plan because:

- Option 2 re-aligns Garland Road directly onto Gaston Avenue, making Gaston the more accessible routs and directing a larger proportion of traffic onto it.
- It removes the straight alignment of Garland/Grand and thereby impedes direct access to I-30, South Dallas and Downtown.
- . It forces drivers who wish to remain on Grand and reach I-30 to take a left turn to do so.
- It removes a full lane of traffic from Gartand to Grand through the intersection, thereby disproportionally burdening Gaston Avenue.
- It encourages commercial trucks wishing to reach I-30 and Downtown to leave SH78 a designated truck route – and take Gaston Avenue, a smaller roadway that is NOT a truck route.

Option 2 was selected by 71 individuals who do not represent all of the affected stakeholders and neighborhoods. Option 2 is not a community preferred plan because TxDOT has NOT to considered the impact that this project will have on the surrounding community.

(Per Texas Transportation Code, §201.811(a)(5)): check each of the following boxes that apply to you:	
☐ I am employed by TxDOT	
☐ I do business with TxDOT	
☐ I could benefit monetarily from the project or other Item about which I am commenting	
The province mental student constitution and other actions are sized by applicable Endains actions mental t	

The environmental review, consultation, and other actions required by applicable Federal environmental laws for this project are being, or have been, carried-out by TxDOT pursuant to 23 U.S.C. 327 and a Memorandum of Understanding dated December 16, 2014, and executed by FHWA and TxDOT.

NAME: SUSAU TOU ADDRESS:



Proposed Intersection Improvement
State Highway (SH) 78 (Garland Road/East Grand Avenue) at Gaston Avenue
Dallas County, Texas
CSJ: 0009-02-067
November 13, 2018

The Texas Department of Transportation is seeking your comments on the proposed project. All written comments are welcome. All written comments must be postmerked by November 28, 2018.

Please Print

I oppose TxDOT's current Option 2 design because it disrupts the current balance of traffic between Gaston and Grand. Specifically, I am opposed to the current plan because:

- Option 2 re-aligns Garland Road directly onto Gaston Avenue, making Gaston the more accessible route and directing a larger proportion of traffic onto it.
- It removes the straight alignment of Garland/Grand and thereby impedes direct access to I-30, South Dallas and Downtown.
- . It forces drivers who wish to remain on Grand and reach i-30 to take a left turn to do so.
- It removes a full lane of traffic from Garland to Grand through the intersection, thereby disproportionally burdening Gaston Avenue.
- It encourages commercial trucks wishing to reach I-30 and Downtown to leave SH78 a designated truck route – and take Gaston Avenue, a smaller roadway that is NOT a truck route.

Option 2 was selected by 71 Individuals who do not represent all of the affected stakeholders and neighbor-hoods. Option 2 is not a community preferred plan because TxDOT has NOT to considered the impact that this project will have on the surrounding community.

(Per Texas Transportation Code, §201.811(a)(5)): check each of the following boxes that apply to you:
☐ I am employed by TxDOT
☐ I do business with TxDOT
! could benefit monetarily from the project or other item about which I am commenting

The environmental review, consultation, and other actions required by applicable Federal environmental laws for this project are being, or have been, carried-out by TxDOT pursuant to 23 U.S.C. 327 and a Memorandum of Understanding dated December 16, 2014, and executed by FHWA and TxDOT.

NAME: CITY:



Proposed Intersection Improvement
State Highway (SH) 78 (Garland Road/East Grand Avenue) at Gaston Avenue
Dallas County, Texas
CSJ: 0009-02-067
November 13, 2018

The Texas Department of Transportation is seeking your comments on the proposed project. All written comments are welcome. All written comments must be postmarked by November 28, 2018.

Please Print

Loppose TxDOT's current Option 2 design because it disrupts the current balance of traffic between Gaston and Grand. Specifically, I am opposed to the current plan because:

- Option 2 re-aligns Garland Road directly onto Gaston Avenue, making Gaston the more accessible route and directing a larger proportion of traffic onto it.
- It removes the straight alignment of Garland/Grand and thereby impedes direct access to I-30, South Dallas and Downtown.
- . It forces drivers who wish to remain on Grand and reach I-30 to take a left turn to do so.
- It removes a full lane of traffic from Garland to Grand through the intersection, thereby disproportionally burdening Gaston Avenue.
- It encourages commercial trucks wishing to reach I-30 and Downtown to leave SH78 a designated truck route — and take Gaston Avenue, a smaller roadway that is NOT a truck route.

Option 2 was selected by 71 individuals who do not represent all of the affected stakeholders and neighborhoods. Option 2 is not a community preferred plan because TxDOT has NOT to considered the impact that this project will have on the surrounding community.

(Per Texas Transportation Code, §201.811(a)(5)); check each of the following boxes that apply to you:	
☐ I am employed by TxDOT	
☐ I do business with TxDOT	
I could benefit monetarily from the project or other item about which I am commenting	

The environmental review, consultation, and other actions required by applicable Federal environmental laws for this project are being, or have been, carried-out by TxDOT pursuant to 23 U.S.C. 327 and a Memorandum of Understanding dated December 16, 2014, and executed by FHWA and TxDOT.

NAME: DOMS BONGS
ADDRESS



Proposed Intersection Improvement
State Highway (SH) 78 (Garland Road/East Grand Avenue) at Gaston Avenue
Dallas County, Texas
CSJ: 0009-02-067
November 13, 2018

The Texas Department of Transportation is seeking your comments on the proposed project. All written comments are welcome. All written comments must be postmarked by November 28, 2018.

Please Print

I oppose TxDOT's current Option 2 design because it disrupts the current balance of traffic between Gaston and Grand. Specifically, I am opposed to the current plan because:

- Option 2 re-aligns Garland Road directly onto Gaston Avenue, making Gaston the more accessible route and directing a larger proportion of traffic onto it.
- It removes the straight alignment of Garland/Grand and thereby impedes direct access to I-30, South Dallas and Downtown.
- . It forces drivers who wish to remain on Grand and reach I-30 to take a left turn to do so.
- It removes a full lane of traffic from Garland to Grand through the intersection, thereby disproportionally burdening Gaston Avenue.
- It encourages commercial trucks wishing to reach I-30 and Downtown to leave SH78 a designated truck route – and take Gaston Avenue, a smaller roadway that is NOT a truck route.

Option 2 was selected by 71 individuals who do not represent all of the affected stakeholders and neighborhoods. Option 2 is not a community preferred plan because TxDOT has NOT to considered the impact that this project will have on the surrounding community.

(Per Texas Transportation Code, §201.811(a)(5)): check each of the following boxes that apply to you:
☐ I am employed by TxDOT
☐ I do business with TxDOT
☐ I could benefit monetarily from the project or other item about which I am commenting
The environmental review consultation and other actions required by applicable Federal environmental laws

The environmental review, consultation, and other actions required by applicable Federal environmental laws for this project are being, or have been, carried-out by TxDOT pursuant to 23 U.S.C. 327 and a Memorandum of Understanding dated December 16, 2014, and executed by FHWA and TxDOT.

NAME: LANS B. MOSE
ADDRESS:



Proposed Intersection Improvement
State Highway (SH) 78 (Garland Road/East Grand Avenue) at Gaston Avenue
Dallas County, Texas
CSJ: 0009-02-067
November 13, 2018

The Texas Department of Transportation is seeking your comments on the proposed project. All written comments are welcome. All written comments must be postmarked by November 28, 2018.

Please Print

I oppose TxDOTs current Option 2 design because it disrupts the current balance of traffic between Gaston and Grand. Specifically, I am opposed to the current plan because:

- Option 2 re-aligns Garland Road directly onto Gaston Avenue, making Gaston the more accessible route and directing a larger proportion of traffic onto it.
- It removes the straight alignment of Garland/Grand and thereby impedes direct access to I-30, South Dallas and Downtown.
- It forces drivers who wish to remain on Grand and reach I-30 to take a left turn to do so.
- It removes a full lane of traffic from Garland to Grand through the intersection, thereby disproportionally burdening Gaston Avenue.
- It encourages commercial trucks wishing to reach i-30 and Downtown to leave SH78 -- a designated truck
   route -- and take Gaston Avenue, a smaller roadway that is NOT a truck route.

Option 2 was selected by 71 individuals who do not represent all of the affected stakeholders and neighborhoods. Option 2 is not a community preferred plan because TxDOT has NOT to considered the impact that this project will have on the surrounding community.

(Per Texas Transportation Code, §201.811(a)(5)): check each of the following boxes that apply to you:
☐ I am employed by TxDOT
☐ I do business with TxDOT
☐ I could benefit monetarily from the project or other item about which I am commenting

The environmental review, consultation, and other actions required by applicable Federal environmental laws for this project are being, or have been, carried-out by TxDOT pursuant to 23 U.S.C. 327 and a Memorandum of Understanding dated December 16, 2014, and executed by FHWA and TxDOT.

NAME: May Kathyn Reese
ADDRESS:



Proposed Intersection Improvement
State Highway (SH) 78 (Garland Road/East Grand Avenue) at Gaston Avenue
Dallas County, Texas
CSJ: 0009-02-067
November 13, 2018

The Texas Department of Transportation is seeking your comments on the proposed project. All written comments are welcome. All written comments must be postmarked by November 28, 2018.

Please Print

I oppose TxDOT's current Option 2 design because it disrupts the current balance of traffic between Gaston and Grand. Specifically, I am opposed to the current plan because:

- Option 2 re-aligns Garland Road directly onto Gaston Avenue, making Gaston the more accessible route and directing a larger proportion of traffic onto it.
- It removes the straight alignment of Garland/Grand and thereby impedes direct access to I-30, South Dallas and Downtown.
- It forces drivers who wish to remain on Grand and reach I-30 to take a left turn to do so.
- It removes a full lane of traffic from Garland to Grand through the intersection, thereby disproportionally burdening Gaston Avenue.
- It encourages commercial trucks wishing to reach I-30 and Downtown to leave SH78 a designated truck
  route and take Gaston Avenue, a smaller roadway that is NOT a truck route.

Option 2 was selected by 71 Individuals who do not represent all of the affected stakeholders and neighborhoods. Option 2 is not a community preferred plan because TxDOT has NOT to considered the impact that this project will have on the surrounding community.

(Per Texas Transportation Code, §201.811(a)(5)); check each of the following boxes that apply to you:

□ I am employed by TxDOT	
☐ I do business with TxDOT	
☐ I could benefit monetarily from the p	roject or other item about which I am commenting
project are being, or have been, ca	, and other actions required by applicable Federal environmental laws for the cried-out by TxDOT pursuant to 23 U.S.C. 327 and a Memorandum 114, and executed by FHWA and TxDOT.

NAME: Denvitor Sherrill
ADDRESS:

CITY:



Proposed Intersection Improvement
State Highway (SH) 78 (Garland Road/East Grand Avenue) at Gaston Avenue
Dallas County, Texas
CSJ: 0009-02-067
November 13, 2018

The Texas Department of Transportation is seeking your comments on the proposed project. All written comments are welcome. All written comments must be postmerked by November 28, 2018.


Please Print

I oppose TxDOT's current Option 2 design because it disrupts the current balance of traffic between Gaston and Grand. Specifically, I am opposed to the current plan because:

- Option 2 re-aligns Gariand Road directly onto Gaston Avenue, making Gaston the more accessible route and directing a larger proportion of traffic onto it.
- It removes the straight alignment of Garland/Grand and thereby impedes direct access to I-30, South Datlas and Downtown.
- It forces drivers who wish to remain on Grand and reach I-30 to take a left turn to do so.
- It removes a full lane of traffic from Garland to Grand through the intersection, thereby disproportionally burdening Gaston Avenue.
- It encourages commercial trucks wishing to reach I-30 and Downtown to leave SH78 a designated truck route – and take Gaston Avenue, a smaller roadway that is NOT a truck route.

Option 2 was selected by 71 individuals who do not represent all of the affected stakeholders and neighborhoods. Option 2 is not a community preferred plan because TxDOT has NOT to considered the impact that this project will have on the surrounding community.

(Per Texas Transportation Code, §201.811(a)(5)): check each of the following boxes that apply to you:
☐ I am employed by TxDOT
☐ I do business with TxDOT
☐ I could benefit monetarily from the project or other hem about which I am commenting





Proposed Intersection Improvement
State Highway (SH) 76 (Garland Road/East Grand Avenue) at Gaston Avenue
Dallas County, Texas
CSJ: 0009-02-067
November 13, 2018

The Texas Department of Transportation is seeking your comments on the proposed project. All written comments are welcome. All written comments must be postmarked by November 28, 2018.

Please Print

I oppose TxDOT's current Option 2 design because it disrupts the current balance of traffic between Gaston and Grand. Specifically, I am opposed to the current plan because:

- Option 2 re-aligns Garland Road directly onto Gaston Avenue, making Gaston the more accessible route and directing a larger proportion of traffic onto it.
- It removes the straight alignment of Garland/Grand and thereby impedes direct access to I-30, South Dallas and Downtown.
- . It forces drivers who wish to remain on Grand and reach I-30 to take a left turn to do so.
- It removes a full lane of traffic from Garland to Grand through the intersection, thereby disproportionally burdening Gaston Avenue.
- It encourages commercial trucks wishing to reach I-30 and Downtown to leave SH78 a designated truck route – and take Gaston Avenue, a smaller roadway that is NOT a truck route.

Option 2 was selected by 71 individuals who do not represent all of the affected stakeholders and neighborhoods. Option 2 is not a community preferred plan because TxDOT has NOT to considered the impact that this project will have on the surrounding community.

(Per Texas Transportation Code, §201.811(a)(5)): check each of the following boxes that apply to you:
☐ I am employed by TxDOT
☐ I do business with TxDOT
☐ I could benefit monetarily from the project or other item about which I am commenting

NAME:	JEFF SCHLOFUK	
ADDRESS		
City		



Proposed Intersection Improvement
State Highway (SH) 78 (Garland Road/East Grand Avenue) at Gaston Avenue
Dallas County, Texas
CSJ: 0009-02-067
November 13, 2018

The Texas Department of Transportation is seeking your comments on the proposed project. All written comments are welcome. All written comments must be postmarked by November 28, 2018.

Please Print

I oppose TxDOT's current Option 2 design because it disrupts the current balance of traffic between Gaston and Grand. Specifically, I am opposed to the current plan because:

- Option 2 re-aligns Garland Road directly onto Gaston Avenue, making Gaston the more accessible route and directing a larger proportion of traffic onto it.
- It removes the straight alignment of Garland/Grand and thereby impedes direct access to I-30, South Dallas and Downtown.
- . It forces drivers who wish to remain on Grand and reach I-30 to take a left turn to do so.
- It removes a full lane of traffic from Garland to Grand through the intersection, thereby disproportionally burdening Gaston Avenue.
- It encourages commercial trucks wishing to reach I-30 and Downtown to leave SH78 a designated truck route – and take Gaston Avenue, a smaller roadway that is NOT a truck route.

Option 2 was selected by 71 individuals who do not represent all of the affected stakeholders and neighborhoods. Option 2 is not a community preferred plan because TxDOT has NOT to considered the impact that this project will have on the surrounding community.

(Per Texas Transportation Code, §201.811(a)(5)): check each of the following boxes that apply to you:
☐ I am employed by TxDOT
☐ I do business with TxDOT
☐ I could benefit monetarity from the project or other Item about which I am commenting

NAME	Mexedille	Wiggins	
ADDRESS:			
City:			



Proposed Intersection Improvement.

State Highway (SH) 78 (Garland Road/East Grand Avenue) at Gaston Avenue
Dallas County, Taxas
CSJ: 0009-02-067
November 13, 2018

The Texas Department of Transportation is seeking your comments on the proposed project. All written comments are welcome. All written comments must be postmarked by November 28, 2018.

Please Print

I oppose TxDOT's current Option 2 design because it disrupts the current balance of traffic between Gaston and Grand. Specifically, I am opposed to the current plan because:

- Option 2 re-aligns Gariand Road directly onto Gaston Avenue, making Gaston the more accessible route and directing a larger proportion of traffic onto it.
- It removes the straight alignment of Garland/Grand and thereby impedes direct access to I-30, South Dallas and Downtown.
- It forces drivers who wish to remain on Grand and reach I-30 to take a left turn to do so.
- It removes a full lane of traffic from Garland to Grand through the intersection, thereby disproportionally burdening Gaston Avenue.
- It encourages commercial trucks wishing to reach I-30 and Downtown to leave SH78 a designated truck route – and take Gaston Avenue, a smaller roadway that is NOT a truck route.

Option 2 was selected by 71 Individuals who do not represent all of the affected stakeholders and neighborhoods. Option 2 is not a community preferred plan because TxDOT has NOT to considered the impact that this project will have on the surrounding community.

(Per Texas Transportation Code, §201.811(a)(5)); check each of the following boxes that apply to you:
☐ I am employed by TxDOT
☐ I do business with TxDOT
☐ I could benefit monetarily from the project or other Item about which I am commenting

The environmental review, consultation, and other actions required by applicable Federal environmental laws for this project are being, or have been, carried-out by TxDOT pursuant to 23 U.S.C. 327 and a Memorandum of Understanding deted December 16, 2014, and executed by FHWA and TxDOT.

NAME	De Sullivan	
ADDRESS:		
City:	t.	



Proposed Intersection Improvement
State Highway (SH) 78 (Garland Road/East Grand Avenue) at Gaston Avenue
Dallas County, Texas
CSJ: 0009-02-067
November 13, 2018

The Texas Department of Transportation is seeking your comments on the proposed project. All written comments are welcome. All written comments must be postmarked by November 28, 2018.

Please Print


I oppose TxDOT's current Option 2 design because it disrupts the current balance of traffic between Gaston and Grand. Specifically, I am opposed to the current plan because:

- Option 2 re-aligns Garland Road directly onto Gaston Avenue, making Gaston the more accessible route and directing a larger proportion of traffic onto it.
- It removes the straight alignment of Garland/Grand and thereby impedes direct access to I-30, South Dallas and Downtown.
- It forces drivers who wish to remain on Grand and reach I-30 to take a left turn to do so.
- It removes a full lane of traffic from Garland to Grand through the intersection, thereby disproportionally burdening Gaston Avenue.
- It encourages commercial trucks wishing to reach I-30 and Downtown to leave SH78 a designated truck route – and take Gaston Avenue, a smaller roadway that is NOT a truck route.

Option 2 was selected by 71 individuals who do not represent all of the affected stakeholders and neighborhoods. Option 2 is not a community preferred plan because TxDOT has NOT to considered the impact that this project will have on the surrounding community.

(Per Texas Transportation Code, §201.811(a)(5)); check each of the following boxes that a	pply to you:
☐ I am employed by TxDOT	
☐ I do business with TxDOT	
☐ I could benefit monetarily from the project or other item about which I am commenting	

The environmental review, consultation, and other actions required by applicable Federal environmental laws for this project are being, or have been, carried-out by TxDOT pursuant to 23 U.S.C. 327 and a Memorandum of Understanding dated December 16, 2014, and executed by FHWA and TxDOT.





Proposed Intersection Improvement
State Highway (SH) 78 (Garland Road/East Grand Avenue) at Gaston Avenue
Dallas County, Texas
CSJ: 0009-02-067
November 13, 2018

The Texas Department of Transportation is seeking your comments on the proposed project. All written comments are welcome. All written comments must be postmerked by November 28, 2018.

Please Print

I oppose TxDOTs current Option 2 design because it disrupts the current balance of traffic between Gaston and Grand. Specifically, I am opposed to the current plan because:

- Option 2 re-aligns Garland Road directly onto Gaston Avenue, making Gaston the more accessible route and directing a larger proportion of traffic onto it.
- It removes the straight alignment of Garland/Grand and thereby impedes direct access to I-30, South Dallas and Downtown.
- It forces drivers who wish to remain on Grand and reach I-30 to take a left turn to do so.
- It removes a full lane of traffic from Garland to Grand through the intersection, thereby disproportionally burdening Gaston Avenue.
- It encourages commercial trucks wishing to reach I-30 and Downtown to leave SH78 a designated truck route – and take Gaston Avenue, a smaller roadway that is NOT a truck route.

Option 2 was selected by 71 individuals who do not represent all of the affected stakeholders and neighborhoods. Option 2 is not a community preferred plan because TxDOT has NOT to considered the impact that this project will have on the surrounding community.

(Per Texas Transportation Code, §201.811(a)(5)); check each of the following boxes that apply to you:
☐ I am employed by TxDQT
☐ I do business with TxDOT
☐ I could benefit monetarity from the project or other Item about which I am commenting
The environmental review consultation and other actions required by applicable Federal environments

The environmental review, consultation, and other actions required by applicable Federal environmental laws for this project are being, or have been, carried-out by TxDOT pursuant to 23 U.S.C. 327 and a Memorandum of Understanding dated December 16, 2014, and executed by FHWA and TxDOT.

NAME: Slis Freeman

ADDRESS:

CITY:



Proposed Intersection Improvement

State Highway (SH) 78 (Garland Road/East Grand Avenue) at Gaston Avenue

Dallas County, Texas

CSJ: 0009-02-067

November 13, 2018

The Texas Department of Transportation is seeking your comments on the proposed project. All written comments are welcome. All written comments must be postmarked by Nevember 28, 2018.

Please Print

i oppose TxDOT's current Option 2 design because it disrupts the current balance of traffic between Gaston and Grand. Specifically, I am opposed to the current plan because:

- Option 2 re-aligns Gariand Road directly onto Gaston Avenue, making Gaston the more accessible route and directing a larger proportion of traffic onto it.
- It removes the straight alignment of Garland/Grand and thereby impedes direct access to I-30, South Dallas and Downtown.
- · It forces drivers who wish to remain on Grand and reach I-30 to take a left turn to do so.
- It removes a full lane of traffic from Garland to Grand through the Intersection, thereby disproportionally burdening Gaston Avenue.
- It encourages commercial trucks wishing to reach I-30 and Downtown to leave SH78 a designated truck route – and take Gaston Avenue, a smaller roadway that is NOT a truck route.

Option 2 was selected by 71 individuals who do not represent all of the affected stakeholders and neighborhoods. Option 2 is not a community preferred plan because TxDOT has NOT to considered the impact that this project will have on the surrounding community.

(Per Texas Transportation Code, §201.811(a)(5)): check each of the following boxes that apply to you:
☐ I am employed by TxDOT
☐ I do business with TxDOT
☐ I could benefit monetarily from the project or other item about which I am commenting
The equipmental society association and other actions society by applicable Endowl applicaments

The environmental review, consultation, and other actions required by applicable Federal environmental laws for this project are being, or have been, carried-out by TxDOT pursuant to 23 U.S.C. 327 and a Memorandum of Understanding dated December 16, 2014, and executed by FHWA and TxDOT.

NAME Brandi Lewis	
ADDRESS	
Cirra	



Proposed Intersection Improvement
State Highway (SH) 78 (Garland Road/East Grand Avenue) at Gaston Avenue
Dallas County, Texas
CSJ: 0009-02-067
November 13, 2018

The Texas Department of Transportation is seeking your comments on the proposed project. All written comments are welcome. All written comments must be postmarked by November 28, 2018.

I oppose TxDOT's current Option 2 design because it disrupts the current balance of traffic between Gaston and Grand. Specifically, I am opposed to the current plan because:

- Option 2 re-aligns Garland Road directly onto Gaston Avenue, making Gaston the more accessible route and directing a larger proportion of traffic onto it.
- It removes the straight alignment of Garland/Grand and thereby impedes direct access to I-30, South Dallas and Downtown.
- It forces drivers who wish to remain on Grand and reach I-30 to take a left turn to do so.
- It removes a full lane of traffic from Garland to Grand through the intersection, thereby disproportionally burdening Gaston Avenue.
- It encourages commercial trucks wishing to reach I-30 and Downtown to leave SH78 a designated truck route and take Gaston Avenue, a smaller roadway that is NOT a truck route.

Option 2 was selected by 71 individuals who do not represent all of the affected stakeholders and neighborhoods. Option 2 is not a community preferred plan because TxDOT has NOT to considered the impact that this project will have on the surrounding community.

(Per Texas Transportation Code, §201.811(a)(5)); check each of the following boxes that apply to you:

I could benefit monetarily from the project or other item about which! am commenting

□ I am employed by TxDOT
□ I do business with TxDOT

The environmental review,	consultation and oth	or actions	required by an	onlicable Fe	doral onvi	ironment	al laws for th	a i e
project are being, or hav Understanding dated Oece	e been, carried-out	by TxDOT	pursuant to	23 U.S.C.				
	NAME: QU	wiva"	Bruce					
	ADDRESS:							



Proposed Intersection Improvement
State Highway (SH) 78 (Garland Road/East Grand Avenue) at Gaston Avenue
Dallas County, Texas
CSJ: 0009-02-067
November 13, 2016

The Texas Department of Transportation is seeking your comments on the proposed project. All written comments are welcome. All written comments must be postmarked by November 28, 2018.

Please Print

I oppose TxDOT's current Option 2 design because it disrupts the current balance of traffic between Gaston and Grand. Specifically, I am opposed to the current plan because:

- Option 2 re-aligns Garland Road directly onto Gaston Avenue, making Gaston the more accessible route and directing a larger proportion of traffic onto it.
- It removes the straight alignment of Garland/Grand and thereby impedes direct access to I-30, South Dallas and Downtown.
- . It forces drivers who wish to remain on Grand and reach I-30 to take a left turn to do so.
- It removes a full lane of traffic from Garland to Grand through the intersection, thereby disproportionally burdening Gaston Avenue.
- It encourages commercial trucks wishing to reach I-30 and Downtown to leave SH78 a designated truck route – and take Gaston Avenue, a smaller roadway that is NOT a truck route.

Option 2 was selected by 71 individuals who do not represent all of the affected stakeholders and neighborhoods. Option 2 is not a community preferred plan because TxDOT has NOT to considered the impact that this project will have on the surrounding community.

(Per Texas Transportation Code, §201.811(a)(5)); check each of the following boxes that apply to you:
☐ I am employed by TxDOT
☐ I do business with TxDOT
☐ I could benefit monetarily from the project or other item about which I am commenting

The environmental review, consultation, and other actions required by applicable Federal environmental laws for this project are being, or have been, carried-out by TxDOT pursuant to 23 U.S.C. 327 and a Memorandum of Understanding dated December 16, 2014, and executed by FHWA and TxDOT.

NAME: JOHN JUNEY
ADDRESS:



Proposed Intersection Improvement
State Highway (SH) 78 (Garland Road/East Grand Avenue) at Gaston Avenue
Dallas County, Texas
CSJ: 0009-02-067
November 13, 2018

The Texas Department of Transportation is seeking your comments on the proposed project. All written comments are welcome. All written comments must be postmarked by November 28, 2018.

Please Print

I oppose TxDOT's current Option 2 design because it disrupts the current balance of traffic between Gaston and Grand. Specifically, I am opposed to the current plan because:

- Option 2 re-aligns Garland Road directly onto Gaston Avenue, making Gaston the more accessible route and directing a larger proportion of traffic onto it.
- It removes the straight alignment of Garland/Grand and thereby impedes direct access to I-30, South Dallas and Downtown.
- . It forces drivers who wish to remain on Grand and reach I-30 to take a left turn to do so.
- It removes a full tane of traffic from Garland to Grand through the intersection, thereby disproportionally burdening Gaston Avenue.
- It encourages commercial trucks wishing to reach I-30 and Downtown to leave SH78 a designated truck route – and take Gaston Avenue, a smaller roadway that is NOT a truck route.

Option 2 was selected by 71 individuals who do not represent all of the affected stakeholders and neighborhoods. Option 2 is not a community preferred plan because TxDOT has NOT to considered the impact that this project will have on the surrounding community.

5)); check each of the following boxes that apply to you:
r other item about which I am commenting
ther actions required by applicable Federal environmental laws for this at by TxDOT pursuant to 23 U.S.C. 327 and a Memorandum of executed by FHWA and TxDOT.  CHRIS FRIDER



Proposed Intersection Improvement
State Highway (SH) 78 (Garland Road/East Grand Avenue) at Gaston Avenue
Dallas County, Texas
CSJ: 0009-02-067
November 13, 2016

The Texas Department of Transportation is seeking your comments on the proposed project. All written comments are welcome. All written comments must be postmarked by November 28, 2018.

Please Print

I oppose TxDOT's current Option 2 design because it disrupts the current balance of traffic between Gaston and Grand. Specifically, I am opposed to the current plan because:

- Option 2 re-aligns Gariand Road directly onto Gaston Avenue, making Gaston the more accessible route and directing a larger proportion of traffic onto it.
- It removes the straight alignment of Garland/Grand and thereby impedes direct access to I-30, South Datles and Downtown.
- It forces drivers who wish to remain on Grand and reach I-30 to take a left turn to do so.
- It removes a full lane of traffic from Garland to Grand through the intersection, thereby disproportionally burdening Gaston Avenue.
- It encourages commercial trucks wishing to reach I-30 and Downtown to leave SH78 a designated truck route – and take Gaston Avenue, a smaller roadway that is NOT a truck route.

Option 2 was selected by 71 individuals who do not represent all of the affected stakeholders and neighborhoods. Option 2 is not a community preferred plan because TxDOT has NOT to considered the impact that this project will have on the surrounding community.

(Per Texas Transportation Code, §201.811(a)(5)): check each of the following boxes that apply to you:	
☐ I am employed by TxDOT	
☐ I do business with TxDOT	
☐ I could benefit monetarily from the project or other item about which I am commenting	
The agricum manual regions appropriately and other actions specified by applicable Endard equipmental law	

The environmental review, consultation, and other actions required by applicable Federal environmental laws for this project are being, or have been, carried-out by TxDOT pursuant to 23 U.S.C. 327 and a Memorandum of Understanding dated December 16, 2014, and executed by FHWA and TxDOT.

NAME: DON-FOOLC
ADDRESS:



Proposed Intersection Improvement
State Highway (SH) 78 (Garland Road/East Grand Avenue) at Gaston Avenue
Dallas County, Texas
CSJ: 0009-02-067
November 13, 2018

The Texas Department of Transportation is seeking your comments on the proposed project. All written comments are welcome. All written comments must be postmarked by November 28, 2018.

Please Print

oppose TxDOTs current Option 2 design because it disrupts the current balance of traffic between Gaston and Grand. Specifically, I am opposed to the current plan because:

- Option 2 re-aligns Garland Road directly onto Gaston Avenue, making Gaston the more accessible routs and directing a larger proportion of traffic onto it.
- It removes the straight alignment of Garland/Grand and thereby impedes direct access to I-30, South Dallas and Downtown.
- · It forces drivers who wish to remain on Grand and reach I-30 to take a left turn to do so.
- It removes a full tane of traffic from Garland to Grand through the intersection, thereby disproportionally burdening Gaston Avenue.
- It encourages commercial trucks wishing to reach i-30 and Downtown to leave SH78 a designated truck route – and take Gaston Avenue, a smaller roadway that is NOT a truck route.

Option 2 was selected by 71 Individuals who do not represent all of the affected stakeholders and neighborhoods. Option 2 is not a community preferred plan because TxDOT has NOT to considered the impact that this project will have on the surrounding community.

(Per Texas Transportation Code, §201.611(a)(5)): check each of the following boxes that apply to you:
☐ I am employed by TxDOT
☐ I do business with TxDOT
I could benefit monetarity from the project or other item about which I am commenting
manufacture of the second seco

The environmental review, consultation, and other actions required by applicable Federal environmental laws for this project are being, or have been, carried-out by TxDOT pursuant to 23 U.S.C. 327 and a Memorandum of Understanding dated December 16, 2014, and executed by FHWA and TxDOT.

NAME:	THERESA	PANTER	
ADDRESS:			
CITY:			



Proposed Intersection Improvement
State Highway (SH) 78 (Garland Road/East Grand Avenue) at Gaston Avenue
Dallas County, Texas
CSJ: 0009-02-067
November 13, 2018

The Texas Department of Transportation is seeking your comments on the proposed project. All written comments are welcome. All written comments must be postmarked by November 28, 2018.

Please Print

I oppose TxDOT's current Option 2 design because it disrupts the current balance of traffic between Gaston and Grand. Specifically, I am opposed to the current plan because:

- Option 2 re-aligns Garland Road directly onto Gaston Avenue, making Gaston the more accessible route and directing a larger proportion of traffic onto it.
- It removes the straight alignment of Garland/Grand and thereby impedes direct access to I-30, South Dallas and Downtown.
- . It forces drivers who wish to remain on Grand and reach I-30 to take a left turn to do so.
- It removes a full lane of traffic from Garland to Grand through the intersection, thereby disproportionally burdening Gaston Avenue.
- It encourages commercial trucks wishing to reach I-30 and Downtown to leave SH78 a designated truck route — and take Gaston Avenue, a smaller roadway that is NOT a truck route.

Option 2 was selected by 71 individuals who do not represent all of the affected stakeholders and neighborhoods. Option 2 is not a community preferred plan because TxDOT has NOT to considered the impact that this project will have on the surrounding community.

(Per Texas Transportation Code, §201.811(a)(5)): check each of the following boxes that apply to you:	
☐ I am employed by TxDOT	
☐ I do business with TxDOT	
☐ I could benefit monetarity from the project or other item about which I am commenting	

The environmental review, consultation, and other actions required by applicable Federal environmental laws for this project are being, or have been, carried-out by TxDOT pursuant to 23 U.S.C. 327 and a Memorandum of Understanding dated December 16, 2014, and executed by FHWA and TxDOT.

NAME	RICK PANTER	
ADDRESS:		
_		
City:		

-7

TxDOT Dallas District Office Attn: Lani Marshall, PE., CSJ 0009-02-067, SH78 4777 E. US Highway 80 Dallas, Texas 75150-6643

Re: Public Comments for the proposed Garland Road / E. Grand Avenue at Gaston Avenue intersection improvements, Dallas, Texas

This letter is to state my strong opposition to TxDOT's current version of design Option 2 for improvements at the Garland Road / E. Grand Avenue at Gaston intersection. As an introduction, my name is Marcel Quimby and I live at in Dallas - approximately a half-mile from this intersection. I am a preservation architect, have served as President of the Dallas Chapter of the AIA, President of Preservation Dallas, Advisor Emeritus of the National Trust of Historic Preservation and former Board Member of Greater Dallas Planning Council. I currently serve on the City of Dallas' Urban Design Peer Review Panel.

I am one of <u>many residents</u> in the Hollywood Santa Monica neighborhood that are in strong opposition to the current version of Option 2. The Lakewood/East Dallas community deserve a Compromise Plan that reduces broader community impacts to its existing traffic issues, responds to demands for community-based criteria (not only highway design), recognizes the community cultural/neighborhood/and historical context, as well as balances short- and long-term mobility and safety for all users — and not just commuters during rush hour.

My reasons for my opposition are multiple, as follows:

- This diversion will re-direct most of the southbound traffic from Garland Road onto Gaston Avenue, increasing traffic onto this largely residential street. By TxDOT's own calculations this will result in increased traffic onto not only this section of Gaston between Garland Road and Abrams, but this increased traffic will then travel thru other Lakewood and East Dallas neighborhoods as drivers navigate to their final destinations in or around downtown Dallas. This additional 'downstream' traffic and its adverse effect on Lakewood's historic neighborhoods has not been taken into consideration in TxDOT's design a major flaw of the process to date. This increased traffic problem will impact these East Dallas neighborhoods for decodes to come.
- Re-directing this traffic onto Gaston Avenue will greatly increase the traffic onto a local road that
  is already overburdened. The proposed 2-lane large sweeping curve at this intersection will
  encourage both southbound and northbound traffic on Garland and E. Grand to make this turn at
  a higher speed and increase likelihood of accidents making this intersection even more
  dangerous than it is already. Traffic on Garland Road and Grand Avenue should be encouraged to
  remain on these wider, 6-lane roads instead of being redirected to the narrower, 4-lane Gaston
  Avenue.
- I fear a likely, completely foreseeable result will be future proposals to widen the residential section of Gaston immediately east of the subject intersection due to these increased traffic counts. In the mid-1960s, Gaston Ave was included on the City's Thoroughfare Plan along with a bridge over Garland Road and extension to I-30. This was publicly debated and defeated... as should any current plans that increase vehicular traffic on Gaston Avenue.

- A related traffic problem that has also not been addressed are the existing traffic backup at
  dawnstream Goston Avenue intersections at Abrams, Skillman and other already heavily backed
  intersection throughout the day. With the additional traffic proposed for Gaston Road, these
  intersections will become even more congested and simply move the existing problem at
  Garland and Grand to other intersections that will then become the City of Dallas' problem.
- Garland Road and Grand Avenue is the original route of the 1921-1930 Texas Highway 1 the first fully paved road that traversed Texas; this was part of the second transcontinental highway from California to the East Coast. This original route continued past Fair Park to Downtown Dallas and west to Fort Worth, West Texas and to California. This historic highway across the US and Texas is a historic highway and preceded Highway 66 by decades. Many communities are building on their location as Texas's first state highway as an economic development tool as is Garland. This proposed realignment to Gaston Road will odversely affect the natural flow of this historic route and limit future economic development possibilities.
- The 'straight' alignment of Garland Road /Grand Ave with a T-intersection is the logical route for traffic to continue south to I-30 and Fair Park instead of encouraging traffic to turn on Gaston Avenue. Re-directing more traffic as Option 2 proposed is yet another badly planned decision that may benefit TxDot at this intersection but will result greatly increase east-west traffic thru our neighborhoods and adversely affect the quality of life in East Dallas issues that are currently not part of Tx Dot's plan nor being studied by anyone else. As one speaker noted at the Nov. 13, 2018 public meeting noted, the Garland Road / Grand Ave route should be returned to its straight alignment to remove the current 'kink'.

While we understand the desire of many neighbors who live north of this intersection who desire a faster way to traverse East Dallas as they travel to work weekday mornings and evenings, the current design in Option 2 provides this – but is at the expense of dozens of residential neighborhoods in East Dallas, many of them among the most historic and beautiful inner-city neighborhoods in the City. These 'downstream' neighborhoods should not be subjected to increased traffic seven days/week, 24-hours a day due to the Option 2 plan. Surely the impact to those who have the most to lose (living near safe roads, and not subjected to additional traffic on Gaston and downstream areas) should not pay the price for lack of planning of the larger community by TxDot and the City of Dallas.

I oppose Option 2 for the above reasons and because it is <u>not</u> the preferred plan of those whose homes and neighborhoods will be directly and adversely affected. I strongly urge TxDot to review and revise Option 2 to provide a Compromise Plan that is community-based, reduces broader community impacts to its existing traffic issues, responds to demands for community-based criteria (not only highway design), recognizes the historic importance of these neighborhoods and original Texas-1 highway as well as balances short- and long-term mobility and safety for all users.

Sincerely,

Marcel Quimby, FAIA

Marion Quimos



Proposed Intersection Improvement
State Highway (SH) 78 (Garland Road/East Grand Avenue) at Gaston Avenue
Dallas County, Texas
CSJ: 0009-02-067
November 13, 2018

Please Print I OPPOSE OPTION 2 BECAUSE
1) traffic goes from 6-love to 4-love on Gaston
a) negatine traffic effect on a very broad area
3) makes it impossible to an straight down Garland/Gra
4) Violetes Dallos Complete Streets Manual st
5) violates Dallas Theroughtore Tlan
6) ignores Ix DioT traffic Projections
1) deliberately disconnects the direct path between (yorlar
and Grand Alle.
**************************************
(Per Texas Transportation Code, §201.811(a)(5)): check each of the following boxes that apply to you:
☐ I am employed by TxDOT
<ul> <li>I do business with TxDOT</li> <li>I could benefit monetarily from the project or other item about which I am commenting</li> </ul>
The environmental review, consultation, and other actions required by applicable Federal environmental laws for this project are being, or have been, carried-out by TxDOT pursuant to 23 U.S.C. 327 and a Memorandum of Understanding dated December 16, 2014, and executed by FHWA and TxDOT.
NAME: Linda Salomon
ADDRESS
Circ
11/27/10



Proposed Intersection Improvement
State Highway (SH) 78 (Gariand Road/East Grand Avenue) at Gaston Avenue
Dallas County, Texas
CSJ: 0009-02-067
November 13, 2018

The Texas Department of Transportation is seeking your comments on the proposed project. All written comments are welcome. All written comments must be postmarked by November 28, 2018.

Please Print

I oppose TxDOT's current Option 2 design because it disrupts the current balance of traffic between Gaston and Grand. Specifically, I am opposed to the current plan because:

- Option 2 re-aligns Garland Road directly onto Gaston Avenue, making Gaston the more accessible route and directing a larger proportion of traffic onto it.
- It removes the straight alignment of Garland/Grand and thereby impedes direct access to I-30, South Dallas and Downtown.
- It forces drivers who wish to remain on Grand and reach I-30 to take a left turn to do so.
- It removes a full tane of traffic from Garland to Grand through the intersection, thereby disproportionally burdening Gaston Avenue.
- it encourages commercial trucks wishing to reach I-30 and Downtown to leave SH78 a designated truck route – and take Gaston Avenue, a smaller roadway that is NOT a truck route.

Option 2 was selected by 71 individuals who do not represent all of the affected stakeholders and neighborhoods. Option 2 is not a community preferred plan because TxDOT has NOT to considered the impact that this project will have on the surrounding community.

(Per Texas Transportation Code, §201.811(a)(5)): check each of the following boxes that apply to you:	
☐ I am employed by TxDOT	
☐ I do business with TxDOT	
I could benefit monetarily from the project or other item about which I am commenting	
The environmental review consultation and other actions required by annicable Federal environmental l	0

The environmental review, consultation, and other actions required by applicable Federal environmental laws for this project are being, or have been, carried-out by TxDOT pursuant to 23 U.S.C. 327 and a Memorandum of Understanding dated December 16, 2014, and executed by FHWA and TxDOT.

NAME:	Marga	Mecou		
ADDRESS:			))	
CITY				



Proposed Intersection Improvement
State Highway (SH) 78 (Garland Road/East Grand Avenue) at Gaston Avenue
Dallas County, Texas
CSJ: 0009-02-067
November 13, 2018

The Texas Department of Transportation is seeking your comments on the proposed project. All written comments are welcome. All written comments must be postmarked by November 28, 2018.

Please Print


I oppose TxDQT's current Option 2 design because it disrupts the current balance of traffic between Gaston and Grand. Specifically, I am opposed to the current plan because:

- Option 2 re-aligns Garland Road directly onto Gaston Avenue, making Gaston the more accessible routs and directing a larger proportion of traffic onto it.
- It removes the straight alignment of Garland/Grand and thereby impedes direct access to I-30, South Dallas and Downtown.
- . It forces drivers who wish to remain on Grand and reach I-30 to take a left turn to do so.
- It removes a full lane of traffic from Garland to Grand through the intersection, thereby disproportionally burdening Gaston Avenue.
- It encourages commercial trucks wishing to reach I-30 and Downtown to leave SH78 a designated truck route – and take Gaston Avenue, a smaller roadway that is NOT a truck route.

Option 2 was selected by 71 Individuals who do not represent all of the affected stakeholders and neighborhoods. Option 2 is not a community preferred plan because TxDOT has NOT to considered the impact that this project will have on the surrounding community.

(Per Texas Transportation Code, §201.811(a)(5)); check each of the following boxes that apply to you:
☐ I am employed by TxDOT
☐ I do business with TxDOT
☐ I could benefit monetarily from the project or other item about which I am commenting

The environmental review, consultation, and other actions required by applicable Federal environmental laws for this project are being, or have been, carried-out by TxDOT pursuant to 23 U.S.C. 327 and a Memorandum of Understanding dated December 16, 2014, and executed by FHWA and TxDOT.





Proposed Intersection Improvement
State Highway (SH) 78 (Garland Road/East Grand Avenue) at Gaston Avenue
Dallas County, Texas CSJ: 0009-02-067 November 13, 2018

The Texas Department of Transportation is seeking your comments on the proposed project. All written comments are welcome. All written comments must be postmarked by November 28, 2018.

RETURN:
TxDOT DALLAS DISTRICT OFFICE
ATTN: LANI MARSHALL, P.E., CSJ 0009-02-067, SH 78
4777 E. U.S. HIGHWAY 80
MESQUITE, TEXAS 75150-6643

I oppose Option 2 in its current form. It has a dual negative effect. It funnels
additional traffic through many historic residentail neighborshoods. And at
the same time it makes it harder to reach the many alternate routes, both
current and planned, along Grand to access I-30, Fair Park, Deep Ellum and
downtown Dallas.
(Per Texas Transportation Code, §201.811(a)(5)): check each of the following boxes that apply to you:
☐ I am employed by TxDOT
☐ I do business with TxDOT
☐ I could benefit monetarily from the project or other item about which I am commenting
The environmental review, consultation, and other actions required by applicable Federal environmental laws for this project are being, or have been, carried-out by TxDOT pursuant to 23 U.S.C. 327 and a Memorandum of Understanding dated December 16, 2014, and executed by FHWA and TxDOT.
NAME: Elizabeth Gunby
Address



Proposed Intersection Improvement

State Highway (SH) 78 (Garland Road/East Grand Avenue) at Gaston Avenue

Dallas County, Texas CSJ: 0009-02-067 November 13, 2018

The Texas Department of Transportation is seeking your comments on the proposed project. All written comments are welcome. All written comments must be postmarked by November 28, 2016.

RETURN:

TXDOT DALLAS DISTRICT OFFICE
ATTN: LANI MARSHALL, P.E., CSJ 0009-02-067, SH 78
4777 E. U.S. HIGHWAY 80
MESQUITE, TEXAS 75150-6643

I oppose Option 2 in its current form. It has a dual negative effect. It funnels
additional traffic through many historic residentail neighborshoods. And at
the same time it makes it harder to reach the many alternate routes, both
current and planned, along Grand to access I-30, Fair Park, Deep Ellum and
downtown Dallas.
(Per Texas Transportation Code, §201.811(a)(5)); check each of the following boxes that apply to you:
☐ I am employed by TxDOT
<ul> <li>I do business with TxDOT</li> <li>I could benefit monetarily from the project or other item about which I am commenting</li> </ul>
The environmental review, consultation, and other actions required by applicable Federal environmental laws for this project are being, or have been, carried-out by TxDOT pursuant to 23 U.S.C. 327 and a Memorandum of Understanding dated December 16, 2014, and executed by FHWA and TxDOT.
NAME: Rulan Hebeler
Address:



Proposed Intersection Improvement

State Highway (SH) 78 (Garland Road/East Grand Avenue) at Gaston Avenue

Dailas County, Texas CSJ: 0009-02-067 November 13, 2018

The Texas Department of Transportation is seeking your comments on the proposed project. All written comments are welcome. All written comments must be postmarked by November 28, 2018.

RETURN:

TXDOT DALLAS DISTRICT OFFICE
ATTN: LANI MARSHALL, P.E., CSJ 0009-02-067, SH 78
4777 E. U.S. HIGHWAY 80
MESQUITE, TEXAS 75150-6643

I oppose Option 2 in its current form. It has a dual negative effect. It funnels additional traffic through many historic residentail neighborshoods. And at
the same time it makes it harder to reach the many alternate routes, both
current and planned, along Grand to access I-30, Fair Park, Deep Ellum and
downtown Dallas.
(Per Texas Transportation Code, §201.811(a)(5)): check each of the following boxes that apply to you:
☐ I am employed by TxDOT
☐ I do business with TxDOT
☐ I could benefit monetarily from the project or other item about which I am commenting
The environmental review, consultation, and other actions required by applicable Federal environmental laws for this project are being, or have been, carried-out by TxDOT pursuant to 23 U.S.C. 327 and a Memorandum of Understanding dated December 16, 2014, and executed by FHWA and TxDOT.
NAME: Laura Noe (Lame 8/oc)
ADDRESS:



Proposed Intersection Improvement
State Highway (SH) 78 (Garland Road/East Grand Avenue) at Gaston Avenue
Dallas County, Texas
CSJ: 0009-02-067
November 13, 2018

	oppose	opt	2,		
I	Support	tga	1 1		· · · · · · · · · · · · · · · · · · ·
□ 1 am e	as Transportation Code, § employed by TxDOT usiness with TxDOT d benefit monetarily from				pply to you:
project a	ronmental review, consult are being, or have bee anding dated December 1	n, carried-out by Tx	DOT pursuant t	o 23 U.S.C. 327	environmental laws for t and a Memorandum
	1	ADDRESS:			



Proposed Intersection Improvement
State Highway (SH) 78 (Garland Road/East Grand Avenue) at Gaston Avenue
Dallas County, Texas CSJ: 0009-02-067 November 13, 2018

The Texas Department of Transportation is seeking your comments on the proposed project. All written comments are welcome. All written comments must be postmarked by November 28, 2018.

MESQUITE, TEXAS 75150-6643

RETURN: TxDOT DALLAS DISTRICT OFFICE ATTN: LANI MARSHALL, P.E., CSJ 0009-02-067, SH 78 4777 E. U.S. HIGHWAY 80

Please Print

I oppose Option 2 in its current form. It has a dual negative effect. It funnels
additional traffic through many historic residentail neighborshoods. And at
the same time it makes it harder to reach the many alternate routes, both
current and planned, along Grand to access I-30, Fair Park, Deep Ellum and
downtown Dallas.
(Per Texas Transportation Code, §201.811(a)(5)); check each of the following boxes that apply to you:
☐ I am employed by TxDOT
<ul> <li>□ I do business with TxDOT</li> <li>□ I could benefit monetarily from the project or other item about which I am commenting</li> </ul>
The environmental review, consultation, and other actions required by applicable Federal environmental laws for this
project are being, or have been, carried-out by TxDOT pursuant to 23 U.S.C. 327 and a Memorandum of Understanding dated December 16, 2014, and executed by FHWA and TxDOT.
NAME: Lasha Jarmer
Address:

CITY



Proposed Intersection Improvement
State Highway (SH) 78 (Garland Road/East Grand Avenue) at Gaston Avenue
Dallas County, Texas CSJ: 0009-02-067 November 13, 2018

The Texas Department of Transportation is seeking your comments on the proposed project. All written comments are welcome. All written comments must be postmarked by November 28, 2018.

RETURN:

TXDOT DALLAS DISTRICT OFFICE
ATTN: LANI MARSHALL, P.E., CSJ 0009-02-087, SH 78
4777 E. U.S. HIGHWAY 80
MESQUITE, TEXAS 75150-6643

I oppose Option 2 in its current form. It has a dual negative effect. It funnels
additional traffic through many historic residentail neighborshoods. And at
the same time it makes it harder to reach the many alternate routes, both
current and planned, along Grand to access I-30, Fair Park, Deep Ellum and
downtown Dallas.
(Per Texas Transportation Code, §201.811(a)(5)): check each of the following boxes that apply to you:
☐ I am employed by TxDOT
☐ I do business with TxDOT
I could benefit monetarily from the project or other item about which I am commenting
The environmental review, consultation, and other actions required by applicable Federal environmental laws for the project are being, or have been, carried-out by TxDOT pursuant to 23 U.S.C. 327 and a Memorandum of Understanding dated December 16, 2014, and executed by FHWA and TxDOT.  NAME: \ \ \ \ \ \ \ \ \ \ \ \ \ \ \ \ \ \ \
Apperes



Proposed Intersection Improvement
State Highway (SH) 78 (Garland Road/East Grand Avenue) at Gaston Avenue
Dallas County, Texas CSJ: 0009-02-067 November 13, 2018

The Texas Department of Transportation is seeking your comments on the proposed project. All written comments are welcome. All written comments must be postmarked by November 28, 2018.

RETURN:

TXDOT DALLAS DISTRICT OFFICE
ATTN: LANI MARSHALL, P.E., CSJ 0009-02-067, SH 78
4777 E. U.S. HIGHWAY 80
MESQUITE, TEXAS 75150-6643

I oppose Option 2 in its current form. It has a dual negative effect. It funnels
additional traffic through many historic residentail neighborshoods. And at
the same time it makes it harder to reach the many alternate routes, both
current and planned, along Grand to access I-30, Fair Park, Deep Ellum and
downtown Dallas.
(Per Texas Transportation Code, §201.811(a)(5)): check each of the following boxes that apply to you:
☐ i am employed by TxDOT
☐ I do business with TxDOT
1 could benefit monetarily from the project or other item about which I am commenting
The environmental review, consultation, and other actions required by applicable Federal environmental laws for this project are being, or have been, carried-out by TxDOT pursuant to 23 U.S.C. 327 and a Memorandum of Understanding dated December 16, 2014, and executed by FHWA and TxDOT.
NAME: ARIBA KAMAK
ADDRESS:



Proposed Intersection Improvement
State Highway (SH) 78 (Garland Road/East Grand Avenue) at Gaston Avenue
Dallas County, Texas CSJ: 0009-02-067 November 13, 2018

The Texas Department of Transportation is seeking your comments on the proposed project. All written comments are welcome. All written comments must be postmarked by November 28, 2018.

RETURN:

TXDOT DALLAS DISTRICT OFFICE
ATTN: LANI MARSHALL, P.E., CSJ 0009-02-067, SH 78
4777 E. U.S. HIGHWAY 80
MESQUITE, TEXAS 75150-6643

I oppose Option 2 in its current form. It has a dual negative effect. It funnels
additional traffic through many historic residentail neighborshoods. And at
the same time it makes it harder to reach the many alternate routes, both
current and planned, along Grand to access I-30, Fair Park, Deep Ellum and
downtown Dallas.
Per Texas Transportation Code, §201.811(a)(5)): check each of the following boxes that apply to you:
☐ I am employed by TxDOT
□ I do business with TxDOT □ I could benefit monetarily from the project or other item about which I am commenting
The environmental review, consultation, and other actions required by applicable Federal environmental laws for the project are being, or have been, carried-out by TxDDT pursuant to 23 U.S.C. 327 and a Memorandum of Understanding dated December 16, 2014, and executed by FHWA and TxDOT.
NAME: LANCASTER PANKER JAMES
Address:



Proposed Intersection Improvement
State Highway (SH) 78 (Garland Road/East Grand Avenue) at Gaston Avenue
Dallas County, Texas CSJ: 0009-02-067 November 13, 2018

The Texas Department of Transportation is seeking your comments on the proposed project. All written comments are welcome.

All written comments must be postmarked by November 28, 2018.

RETURN:

TXDOT DALLAS DISTRICT OFFICE
ATTN: LANI MARSHALL, P.E., CSJ 0009-02-067, SH 78
4777 E. U.S. HIGHWAY 80
MESQUITE, TEXAS 75150-6643

I oppose Option 2 in its current form. It has a dual negative effect. It funnels additional traffic through many historic residentail neighborshoods. And at
the same time it makes it harder to reach the many alternate routes, both
current and planned, along Grand to access I-30, Fair Park, Deep Ellum and
downtown Dallas.
(Per Texas Transportation Code, §201.811(a)(5)); check each of the following boxes that apply to you:  ☐ I am employed by TxDOT  ☐ I do business with TxDOT
☐ I could benefit monetarily from the project or other item about which I am commenting
The environmental review, consultation, and other actions required by applicable Federal environmental laws for this project are being, or have been, carried-out by TxDOT pursuant to 23 U.S.C. 327 and a Memorandum of Understanding dated December 16, 2014, and executed by FHWA and TxDOT.
NAME: Milanii Parker
Address:



Proposed Intersection Improvement
State Highway (SH) 78 (Garland Road/East Grand Avenue) at Gaston Avenue
Dallas County, Texas
CSJ: 0009-02-067
November 13, 2018

Please Print
I OPPOSE OPTION 2. I LIVE ON
SAN MATER AND THE WINNEWT PLAN
DOES NOT ADDRESS THE NEEDS OF THE WEIGHBORTE
(Per Texas Transportation Code, §201.811(a)(5)): check each of the following boxes that apply to you:
☐ I am employed by TxDOT ☐ I do business with TxDOT
☐ I could benefit monetarily from the project or other item about which I am commenting
The environmental review, consultation, and other actions required by applicable Federal environmental laws for this project are being, or have been, carried-out by TxDOT pursuant to 23 U.S.C. 327 and a Memorandum of Understanding dated December 16, 2014, and executed by FHWA and TxDOT.
NAME: RUSSELL PHARK
Address:



Proposed Intersection Improvement

State Highway (SH) 78 (Garland Road/East Grand Avenue) at Gaston Avenue

Dallas County, Texas CSJ: 0009-02-067 November 13, 2018

The Texas Department of Transportation is seeking your comments on the proposed project. All written comments are welcome. All written comments must be postmarked by November 28, 2018.

CSI: 0009-02-067 November 13,2018

I oppose TxDot's current Option 2 design because it disrupts the current balance of traffic between Gaston and Grand. Specifically, I am opposed to the current plan because:

Option 2 re-aligns Garland Road directly to Gaston Avenue, making Gaston the more accessible route and directing a larger proportion of traffic onto it.

It removes the straight alignment of Garland/Gaston and thereby impedes direct access to I-30, South Dallas and downtown.

It forces drivers who wish to remain on Grand and reach I-30 to take a left turn to do so.

It removes a full lane of traffic from Garland to Grand through the intersection, thereby disproportionately burdening Gaston Avenue.

It encourages commercial trucks wishing to reach I-30 and downtown to leave SH78, a designated truck route - and take Gaston Avenue, a smaller roadway that is NOT a truck route.

Option 2 was selected by 71 individuals who do not represent all of the affected stakeholders and neighborhoods. Option 2 is NOT a community preferred plan because TxDot has NOT considered the impact that this project will have on the surrounding community.

Per Texas Transportation Code	§201.811(a)(5)): check each of	the following boxes that apply to you:
-------------------------------	--------------------------------	--

- ☐ I am employed by TxDOT
- ☐ I do business with TxDOT
- I could benefit monetarily from the project or other item about which I am commenting

The environmental review, consultation, and other actions required by applicable Federal environmental laws for this project are being, or have been, carried-out by TxDDT pursuant to 23 U.S.C. 327 and a Memorandum of Understanding dated December 16, 2014, and executed by FHWA and TxDDT.

NAME:	HEIDE STARR	
ADDRESS:		
CITY:		



Proposed Intersection Improvement
State Highway (SH) 78 (Garland Road/East Grand Avenue) at Gaston Avenue
Dallas County, Texas
CSJ: 0009-02-067
November 13, 2018

Please Print	1					
<u></u>	abbar abt	n 2				
-						
						-
				-		
					n'	
(Per Texas Tran	sportation Code, §20	01.811(a)(5)):	check each of t	the following box	es that apply to y	ou:
☐ I am employe						
	it monetarily from th	e project or ot	her item about	which I am com	menting	
project are be	ntal review, consulta ing, or have been, dated December 16	carried-out b	by TxDOT purs	uant to 23 U.S		
William	H Scott, Sr.	NAME:	w) eller	A hell	Sr.	
		DDRESS:				
		CITY:				



Proposed Intersection Improvement
State Highway (SH) 78 (Garland Road/East Grand Avenue) at Gaston Avenue
Dallas County, Texas
CSJ: 0009-02-067
November 13, 2018

The Texas Department of Transportation is seeking your comments on the proposed project. All written comments are welcome. All written comments must be postmarked by November 28, 2018.

Please Print	I oppose option two
-	
	portation Code, §201.811(a)(5)): check each of the following boxes that apply to you:
☐ I am employed ☐ I do business v	
	monetarily from the project or other item about which I am commenting
project are bein	tal review, consultation, and other actions required by applicable Federal environmental laws for thing, or have been, carried-out by TxDOT pursuant to 23 U.S.C. 327 and a Memorandum of ated December 16, 2014, and executed by FMWA and TxDOT.
Hal	Scott NAME: Sal for 4
1,04,	ADDRESS:

CITY:



Proposed Intersection Improvement
State Highway (SH) 78 (Garland Road/East Grand Avenue) at Gaston Avenue
Dallas County, Texas
CSJ: 0009-02-067
November 13, 2018

Please Print	I 07705E 2
-	
(Per Texas Transpo	rtation Code, §201.811(a)(5)): check each of the following boxes that apply to you:
☐ I am employed b	
☐ I do business wit	
i could benefit m	nonetarily from the project or other item about which I am commenting
project are being,	review, consultation, and other actions required by applicable Federal environmental laws for this or have been, carried-out by TxDOT pursuant to 23 U.S.C. 327 and a Memorandum of the december 16, 2014, and executed by FHWA and TxDOT.
	NAME: _ Scrauce & coult
	Address:
	CITY:



Proposed Intersection Improvement
State Highway (SH) 78 (Garland Road/East Grand Avenue) at Gaston Avenue
Dallas County, Texas
CSJ: 0009-02-067
November 13, 2018

□ I am employed by TxDOT □ I do business with TxDOT □ I could benefit monetarily from the project or other item about which I am commenting  The environmental review, consultation, and other actions required by applicable Federal environmental laws for this project are being, or have been, carried-out by TxDOT pursuant to 23 U.S.C. 327 and a Memorandum of Understanding dated December 16, 2014, and executed by FHWA and TxDOT.  NAME: Edward Whittler	Please Print
□ I am employed by TxDOT □ I do business with TxDOT □ I could benefit monetarily from the project or other item about which I am commenting  The environmental review, consultation, and other actions required by applicable Federal environmental laws for this project are being, or have been, carried-out by TxDOT pursuant to 23 U.S.C. 327 and a Memorandum of Understanding dated December 16, 2014, and executed by FHWA and TxDOT.  NAME: Edward Whitter	I oppose Option 2
□ I am employed by TxDOT □ I do business with TxDOT □ I could benefit monetarily from the project or other item about which I am commenting  The environmental review, consultation, and other actions required by applicable Federal environmental laws for this project are being, or have been, carried-out by TxDOT pursuant to 23 U.S.C. 327 and a Memorandum of Understanding dated December 16, 2014, and executed by FHWA and TxDOT.  NAME: Edward Whitter	
□ I am employed by TxDOT □ I do business with TxDOT □ I could benefit monetarily from the project or other item about which I am commenting  The environmental review, consultation, and other actions required by applicable Federal environmental laws for this project are being, or have been, carried-out by TxDOT pursuant to 23 U.S.C. 327 and a Memorandum of Understanding dated December 16, 2014, and executed by FHWA and TxDOT.  NAME: Edward Whitter	
□ I am employed by TxDOT □ I do business with TxDOT □ I could benefit monetarily from the project or other item about which I am commenting  The environmental review, consultation, and other actions required by applicable Federal environmental laws for this project are being, or have been, carried-out by TxDOT pursuant to 23 U.S.C. 327 and a Memorandum of Understanding dated December 16, 2014, and executed by FHWA and TxDOT.  NAME: Edward Whitter	
□ I am employed by TxDOT □ I do business with TxDOT □ I could benefit monetarily from the project or other item about which I am commenting  The environmental review, consultation, and other actions required by applicable Federal environmental laws for this project are being, or have been, carried-out by TxDOT pursuant to 23 U.S.C. 327 and a Memorandum of Understanding dated December 16, 2014, and executed by FHWA and TxDOT.  NAME: Edward Whitter	
□ I am employed by TxDOT □ I do business with TxDOT □ I could benefit monetarily from the project or other item about which I am commenting  The environmental review, consultation, and other actions required by applicable Federal environmental laws for this project are being, or have been, carried-out by TxDOT pursuant to 23 U.S.C. 327 and a Memorandum of Understanding dated December 16, 2014, and executed by FHWA and TxDOT.  NAME: Edward Whitter	
□ I am employed by TxDOT □ I do business with TxDOT □ I could benefit monetarily from the project or other item about which I am commenting  The environmental review, consultation, and other actions required by applicable Federal environmental laws for this project are being, or have been, carried-out by TxDOT pursuant to 23 U.S.C. 327 and a Memorandum of Understanding dated December 16, 2014, and executed by FHWA and TxDOT.  NAME: Edward Whitter	
□ I am employed by TxDOT □ I do business with TxDOT □ I could benefit monetarily from the project or other item about which I am commenting  The environmental review, consultation, and other actions required by applicable Federal environmental laws for this project are being, or have been, carried-out by TxDOT pursuant to 23 U.S.C. 327 and a Memorandum of Understanding dated December 16, 2014, and executed by FHWA and TxDOT.  NAME: Edward Whitter	
□ I am employed by TxDOT □ I do business with TxDOT □ I could benefit monetarily from the project or other item about which I am commenting  The environmental review, consultation, and other actions required by applicable Federal environmental laws for this project are being, or have been, carried-out by TxDOT pursuant to 23 U.S.C. 327 and a Memorandum of Understanding dated December 16, 2014, and executed by FHWA and TxDOT.  NAME: Edward Whitter	
□ I am employed by TxDOT □ I do business with TxDOT □ I could benefit monetarily from the project or other item about which I am commenting  The environmental review, consultation, and other actions required by applicable Federal environmental laws for this project are being, or have been, carried-out by TxDOT pursuant to 23 U.S.C. 327 and a Memorandum of Understanding dated December 16, 2014, and executed by FHWA and TxDOT.  NAME: Edward Whitter	
□ I am employed by TxDOT □ I do business with TxDOT □ I could benefit monetarily from the project or other item about which I am commenting  The environmental review, consultation, and other actions required by applicable Federal environmental laws for this project are being, or have been, carried-out by TxDOT pursuant to 23 U.S.C. 327 and a Memorandum of Understanding dated December 16, 2014, and executed by FHWA and TxDOT.  NAME: Edward Whitter	
□ I am employed by TxDOT □ I do business with TxDOT □ I could benefit monetarily from the project or other item about which I am commenting  The environmental review, consultation, and other actions required by applicable Federal environmental laws for this project are being, or have been, carried-out by TxDOT pursuant to 23 U.S.C. 327 and a Memorandum of Understanding dated December 16, 2014, and executed by FHWA and TxDOT.  NAME: Edward Whitter	
□ I do business with TxDOT □ I could benefit monetarily from the project or other item about which I am commenting  The environmental review, consultation, and other actions required by applicable Federal environmental laws for this project are being, or have been, carried-out by TxDOT pursuant to 23 U.S.C. 327 and a Memorandum of Understanding dated December 16, 2014, and executed by FHWA and TxDOT.  NAME: Edward Whitter	(Per Texas Transportation Code, §201.811(a)(5)): check each of the following boxes that apply to you:
I could benefit monetarily from the project or other item about which I am commenting  The environmental review, consultation, and other actions required by applicable Federal environmental laws for this project are being, or have been, carried-out by TxDOT pursuant to 23 U.S.C. 327 and a Memorandum of Understanding dated December 16, 2014, and executed by FHWA and TxDOT.  NAME: Edward Whitter	☐ I am employed by TxDOT
The environmental review, consultation, and other actions required by applicable Federal environmental laws for this project are being, or have been, carried-out by TxDOT pursuant to 23 U.S.C. 327 and a Memorandum of Understanding dated December 16, 2014, and executed by FHWA and TxDOT.  NAME: Edward Whitter	
project are being, or have been, carried-out by TxDOT pursuant to 23 U.S.C. 327 and a Memorandum of Understanding dated December 16, 2014, and executed by FHWA and TxDOT.  NAME: Edward Whitler	☐ I could benefit monetarily from the project or other item about which I am commenting
	NAME: Edward Whittler
The state of the s	Address:



Proposed Intersection Improvement
State Highway (SH) 78 (Garland Road/East Grand Avenue) at Gaston Avenue
Dallas County, Texas
CSJ: 0009-02-067
November 13, 2018

ease Print J oppose option 2	_
	_
	_
	_
	_
	_
	_
	_
	_
	—
	—
r Texas Transportation Code, §201.811(a)(5)); check each of the following boxes that apply to you:	
am employed by TxDOT	
I do business with TxDOT I could benefit monetarily from the project or other item about which I am commenting	
e environmental review, consultation, and other actions required by applicable Federal environmental laws for to be environmental laws for the environmental	
NAME: Valenting, myer on	_
Address:	



Proposed Intersection Improvement
State Highway (SH) 78 (Garland Road/East Grand Avenue) at Gaston Avenue
Dallas County, Texas
CSJ: 0009-02-067
November 13, 2018

Please Print Melissa Mispedden & Valente Sonne -
We oppose aption 2
(Per Texas Transportation Code, §201.811(a)(5)): check each of the following boxes that apply to you:
☐ I am employed by TxDOT
☐ I do business with TxDOT
☐ I could benefit monetarily from the project or other item about which I am commenting
The environmental review, consultation, and other actions required by applicable Federal environmental laws for this project are being, or have been, carried-out by TxDDT pursuant to 23 U.S.C. 327 and a Memorandum of Understanding dated December 16, 2014, and executed by FHWA and TxDOT.  NAME:
Address
CITY



Proposed Intersection Improvement
State Highway (SH) 78 (Garland Road/East Grand Avenue) at Gaston Avenue
Dallas County, Texas
CSJ: 0009-02-067
November 13, 2018

Please Print T	option 2
+ (1,0)	1100
(Per Texas Transportation Code.	§201.811(a)(5)): check each of the following boxes that apply to you:
☐ I am employed by TxDOT	
☐ I do business with TxDOT	
☐ I could benefit monetarily from	n the project or other item about which I am commenting
project are being, or have be	ultation, and other actions required by applicable Federal environmental laws for this een, carried-out by TxDOT pursuant to 23 U.S.C. 327 and a Memorandum of 16, 2014, and executed by FHWA and TxDOT.
Lagar Work	NAME: Lagan Lidh
Logan Webb	Appress:



Proposed Intersection Improvement
State Highway (SH) 78 (Garland Road/East Grand Avenue) at Gaston Avenue
Dallas County, Texas
CSJ: 0009-02-067
November 13, 2018

The Texas Department of Transportation is seeking your comments on the proposed project. All written comments are welcome.

All written comments must be postmarked by November 28, 2018.

Please Print T
1 1900 Ostland
(Per Texas Transportation Code, §201.811(a)(5)): check each of the following boxes that apply to you:  ☐ I am employed by TxDOT
☐ I do business with TxDOT
☐ I could benefit monetarily from the project or other item about which I am commenting
The environmental review, consultation, and other actions required by applicable Federal environmental laws for this project are being, or have been, carried-out by TxDOT pursuant to 23 U.S.C. 327 and a Memorandum of Understanding dated December 16, 2014, and executed by FHWA and TxDOT.
NAME: Pat Travis
Address:

CITY:



Proposed Intersection Improvement
State Highway (SH) 78 (Garland Road/East Grand Avenue) at Gaston Avenue
Dallas County, Texas
CSJ: 0009-02-067
November 13, 2018

Please Print I conse
prot aprox
(Per Texas Transportation Code, §201.811(a)(5)): check each of the following boxes that apply to you:
☐ I am employed by TxDOT ☐ I do business with TxDOT
☐ I could benefit monetarily from the project or other item about which I am commenting
The environmental review, consultation, and other actions required by applicable Federal environmental laws for this project are being, or have been, carried-out by TxDOT pursuant to 23 U.S.C. 327 and a Memorandum of Understanding dated December 16, 2014, and executed by FHWA and TxDOT.
NAME: Chark Marchall
ADDRES



Proposed Intersection Improvement
State Highway (SH) 78 (Garland Road/East Grand Avenue) at Gaston Avenue
Dallas County, Texas
CSJ: 0009-02-067
November 13, 2018

Please Print I oppose option # Z_
(Per Texas Transportation Code, §201.811(a)(5)): check each of the following boxes that apply to you:
☐ I am employed by Tx00T
☐ I do business with TxDOT
☐ I could benefit monetarily from the project or other item about which I am commenting
The environmental review, consultation, and other actions required by applicable Federal environmental laws for this project are being, or have been, carried-out by TxDOT pursuant to 23 U.S.C. 327 and a Memorandum of Understanding dated December 16, 2014, and executed by FHWA and TxDOT.
NAME: KOSERT MARSHALL
Address
CITY: STATE: ZIP:



Proposed Intersection Improvement
State Highway (SH) 78 (Garland Road/East Grand Avenue) at Gaston Avenue
Dallas County, Texas
CSJ: 0009-02-067
November 13, 2018

The Texas Department of Transportation is seeking your comments on the proposed project. All written comments are welcome. All written comments must be postmarked by November 28, 2018.

DOLACE ANTIAN A

ADDRESS:

The spinor 2
(Per Tayer Transportation Code, 5001,011/a)/5))) sheet, and afth a faller line have that and the
(Per Texas Transportation Code, §201.811(a)(5)): check each of the following boxes that apply to you:
☐ I am employed by TxDOT ☐ I do business with TxDOT
☐ I could benefit monetarily from the project or other item about which I am commenting
The environmental review, consultation, and other actions required by applicable Federal environmental laws for this project are being, or have been, carried-out by TxDOT pursuant to 23 U.S.C. 327 and a Memorandum of Understanding dated December 16, 2014, and executed by FHWA and TxDOT.
NAME: Katy Roach



Proposed Intersection Improvement
State Highway (SH) 78 (Garland Road/East Grand Avenue) at Gaston Avenue
Dallas County, Texas
CSJ: 0009-02-067
November 13, 2018

Please Print _ coppescople
(Per Texas Transportation Code, §201.811(a)(5)): check each of the following boxes that apply to you:
□ I am employed by TxDOT
<ul> <li>□ I do business with TxDOT</li> <li>□ I could benefit monetarily from the project or other item about which I am commenting</li> </ul>
The environmental review, consultation, and other actions required by applicable Federal environmental laws for this project are being, or have been, carried-out by TxDOT pursuant to 23 U.S.C. 327 and a Memorandum of Understanding dated December 16, 2014, and executed by FHWA and TxDOT
Address:



Proposed Intersection Improvement
State Highway (SH) 78 (Garland Road/East Grand Avenue) at Gaston Avenue
Dallas County, Texas
CSJ: 0009-02-067
November 13, 2018

1	offose of TION 2
-	
(Per Texas T	ransportation Code, §201.811(a)(5)): check each of the following boxes that apply to you:
	loyed by TxDOT
The second second second	ness with TxDOT
☐ I could be	nefit monetarily from the project or other item about which I am commenting
project are	mental review, consultation, and other actions required by applicable Federal environmental laws for this being, or have been, carried-out by TxDOT pursuant to 23 U.S.C. 327 and a Memorandum of ing dated December 16, 2014, and executed by FHWA and TxDOT.
	NAME: PAUL BISKET
	ADDRESS:
	ADDRESON



Proposed Intersection Improvement
State Highway (SH) 78 (Garland Road/East Grand Avenue) at Gaston Avenue
Dallas County, Texas
CSJ: 0009-02-067
November 13, 2018

All written comments must be postmarked by November 28, 2018.
Please Print I Apose option 2
(Per Texas Transportation Code, §201.811(a)(5)): check each of the following boxes that apply to you:
<ul> <li>□ I am employed by TxDOT</li> <li>□ I do business with TxDOT</li> <li>□ I could benefit monetarily from the project or other item about which I am commenting</li> </ul>
The environmental review, consultation, and other actions required by applicable Federal environmental laws for this project are being, or have been, carried-out by TxDOT pursuant to 23 U.S.C. 327 and a Memorandum of Understanding dated December 16, 2014, and executed by FHWA and TxDOT.
NAME: John Sle
Address:



Proposed Intersection Improvement
State Highway (SH) 78 (Garland Road/East Grand Avenue) at Gaston Avenue
Dallas County, Texas
CSJ: 0009-02-067
November 13, 2018

Please Print
JAMES D MELTON
I oppose THE TX DOT PLAN # Z FOR
THE GRAND/GARDON GARLAND INTORSECTION.
(Per Texas Transportation Code, §201.811(a)(5)): check each of the following boxes that apply to you:
☐ I am employed by TxDOT
☐ I do business with TxDOT ☐ I could benefit monetarily from the project or other item about which I am commenting
The environmental review, consultation, and other actions required by applicable Federal environmental laws for this project are being, or have been, carried-out by TxDOT pursuant to 23 U.S.C. 327 and a Memorandum of Understanding dated December 16, 2014, and executed by FHWA and TxDOT.
NAME: JAMES D. MELTON
ADDRESS:



Proposed Intersection Improvement
State Highway (SH) 78 (Garland Road/East Grand Avenue) at Gaston Avenue
Dallas County, Texas
CSJ: 0009-02-067
November 13, 2018

Please Print	I OPPOSE OPTION 2.
	J S PPIOSE UPTION -
78.47	
/Des Toygo Trops	anastation Code, 5304 944(a)(5)); chook each of the following haven that analy to your
☐ I am employe	sportation Code, §201.811(a)(5)): check each of the following boxes that apply to you:  ed by TxDOT
☐ I do business	· ·
☐ I could benefi	it monetarily from the project or other item about which I am commenting
project are bei	ntal review, consultation, and other actions required by applicable Federal environmental laws for this ing, or have been, carried-out by TxDOT pursuant to 23 U.S.C. 327 and a Memorandum of dated December 16, 2014, and executed by FHWA and TxDOT.
	NAME: Rosa III ana amala
	ADDRESS:



Proposed Intersection Improvement
State Highway (SH) 78 (Garland Road/East Grand Avenue) at Gaston Avenue
Dallas County, Texas
CSJ: 0009-02-067
November 13, 2018

Please Print T UPPOSE OPTION 1
——————————————————————————————————————
(Per Texas Transportation Code, §201.811(a)(5)): check each of the following boxes that apply to you:
☐ I am employed by TxDOT ☐ I do business with TxDOT
☐ I could benefit monetarily from the project or other item about which I am commenting
The environmental review, consultation, and other actions required by applicable Federal environmental laws for this project are being, or have been, carried-out by TxDOT pursuant to 23 U.S.C. 327 and a Memorandum of Understanding dated December 16, 2014, and executed by FHWA and TxDOT.
NAME: Judson Rowe
Address:



Proposed Intersection Improvement
State Highway (SH) 78 (Garland Road/East Grand Avenue) at Gaston Avenue
Dallas County, Texas CSJ: 0009-02-067 November 13, 2018

The Texas Department of Transportation is seeking your comments on the proposed project. All written comments are welcome. All written comments must be postmarked by November 28, 2018.

CSI: 0009-02-067 November 13,2018						
oppose TxDot's current Option 2 design because it disrupts the current balance of traffic between Gaston and Grand. Specifically, I am opposed to the current plan because:						
and directing a larger proportion of traffic onto it.						
It removes the straight alignment of Garland/Gaston and thereby impedes direct access to I-30, South						
Dallas and downtown.						
It forces drivers who wish to remain on Grand and reach I-30 to take a left turn to do so.						
It removes a full lane of traffic from Garland to Grand through the intersection, thereby disproportionate						
burdening Gaston Avenue.						
It encourages commercial trucks wishing to reach I-30 and downtown to leave SH78, a designated trucks						
route - and take Gaston Avenue, a smaller roadway that is NOT a truck route.						
Option 2 was selected by 71 individuals who do not represent all of the affected stakeholders and						
neighborhoods. Option 2 is NOT a community preferred plan because TxDot has NOT considered the						
impact that this project will have on the surrounding community.						
(Per Texas Transportation Code, §201.811(a)(5)): check each of the following boxes that apply to you:						
☐ I am employed by TxDOT						
<ul> <li>□ I do business with TxDOT</li> <li>□ I could benefit monetarily from the project or other item about which I am commenting</li> </ul>						
The environmental review, consultation, and other actions required by applicable Federal environmental laws for this project are being, or have been, carried-out by TxDOT pursuant to 23 U.S.C. 327 and a Memorandum of Understanding dated December 16, 2014, and executed by FHWA and TxDOT.						

NAME: ROBERT STARR
ADDRESS:
CITY:



Proposed Intersection Improvement
State Highway (SH) 78 (Garland Road/East Grand Avenue) at Gaston Avenue
Dallas County, Texas
CSJ: 0009-02-067
November 13, 2018

The Texas Department of Transportation is seeking your comments on the proposed project. All written comments are welcome. All written comments must be postmarked by November 28, 2018.

SETH KRANZ - I OPPOSE OPTION #)

Please Print

(Per Texas Transportation Code, §201.811(a)(5)): check each of the following boxes that apply to you:
☐ I am employed by TxDOT
☐ I do business with TxDOT
☐ I could benefit monetarily from the project or other item about which I am commenting
The environmental review, consultation, and other actions required by applicable Federal environmental laws for this
project are being, or have been, carried-out by TxDOT pursuant to 23 U.S.C. 327 and a Memorandum of Understanding dated December 16, 2014, and executed by FHWA and TxDOT.
NAME: SETH LRANT

ADDRESS:

CITY:



Proposed Intersection Improvement
State Highway (SH) 78 (Garland Road/East Grand Avenue) at Gaston Avenue
Dallas County, Texas
CSJ: 0009-02-067
November 13, 2018

The Texas Department of Transportation is seeking your comments on the proposed project. All written comments are welcome.

All written comments must be postmarked by November 28, 2018.

Please Print	TREON WROND-I OPPOSE OPTION #2
(Per Texas Transpo	ortation Code, §201.811(a)(5)): check each of the following boxes that apply to you:
☐ I am employed b	
☐ I do business wi	ith TxDOT nonetarily from the project or other item about which I am commenting
a reduid benefit fi	nonetality from the project of other fleth about which rain commenting
	I review, consultation, and other actions required by applicable Federal environmental laws for this

The environmental review, consultation, and other actions required by applicable Federal environmental laws for this project are being, or have been, carried-out by TxDOT pursuant to 23 U.S.C. 327 and a Memorandum of Understanding dated December 16, 2014, and executed by FHWA and TxDOT.

NAME: TRECAT KRADR TARMA

ADDRESS:

CITY:



**Proposed Intersection improvement** State Highway (SH) 78 (Garland Road/East Grand Avenue) at Gaston Avenue **Dallas County, Texas** CSJ: 0009-02-067 November 13, 2018

The Texas Department of Transportation is seeking your comments on the proposed project. All written comments are welcome. All written comments must be postmarked by November 28, 2018.

Please Print	I Oppost	OPLIS	two
		,	
		** ** **	
		· · · · · · · · · · · · · · · · · · ·	
		~	
			1
(Per Texas Transpor	rtation Code, §201.811(a)(5)):	check each of the follo	owing boxes that apply to you:
☐ I am employed by		0.21.0522.00	
☐ I do business with	h TxOOT onetarily from the project or ot	her item about which I	am commenting
project are being,		by TxDOT pursuant to	oplicable Federal environmental laws for this 23 U.S.C. 327 and a Memorandum of TxDOT.
	NAME:	) Aw Plassic	X
	Address:		

CITY:



Proposed Intersection Improvement State Highway (SH) 78 (Garland Road/East Grand Avenue) at Gaston Avenue **Dallas County, Texas** CSJ: 0009-02-067 November 13, 2018

The Texas Department of Transportation is seeking your comments on the proposed project. All written comments are welcome. All written comments must be postmarked by November 28, 2018.

Please Print	T	also	00000	ophoc	#2
			7/		
				w	
	<del>,</del>				
	-				
		**			
_	-				
(Per Texas Trans	sportation Co	ode, §201.81	1(a)(5)): check ea	ach of the following	ng boxes that apply to you:
☐ I am employe					
I do business	with TxDOT				
☐ I could benef	it monetarily	from the proj	ect or other item	about which I an	n commenting
project are bei	ing, or have	e been, carri	ed-out by TxDO		icable Federal environmental laws for this 23 U.S.C. 327 and a Memorandum of 10T.
		Nami	E: AMY	Warmtz	
		Address	s:	i)	



Proposed Intersection Improvement
State Highway (SH) 78 (Garland Road/East Grand Avenue) at Gaston Avenue
Dallas County, Texas
CSJ: 0009-02-067
November 13, 2018

The Texas Department of Transportation is seeking your comments on the proposed project. All written comments are welcome. All written comments must be postmarked by November 28, 2018.

+ oppose option 2
(Per Texas Transportation Code, §201.811(a)(5)): check each of the following boxes that apply to you:
☐ I am employed by TxDOT
☐ I do business with TxDOT
☐ I could benefit monetarily from the project or other item about which I am commenting
The environmental review, consultation, and other actions required by applicable Federal environmental laws for this project are being, or have been, carried-out by TxDOT pursuant to 23 U.S.C. 327 and a Memorandum of Understanding dated December 16, 2014, and executed by FHWA and TxDOT.
Understanding dated December 16, 2014, and executed by PHWA and TXDOT.
NAME: Jeanne M. Ellert
ADDRESS:



Proposed Intersection Improvement
State Highway (SH) 78 (Garland Road/East Grand Avenue) at Gaston Avenue
Dallas County, Texas
CSJ: 0009-02-067
November 13, 2018

The Texas Department of Transportation is seeking your comments on the proposed project. All written comments are welcome. All written comments must be postmarked by November 28, 2018.

Please Print

oppose option 2

(Per Texas Transportation Code, §201.811(a)(5)): check each of the following boxes that apply to you:
☐ I am employed by TxDOT
□ I do business with TxDOT
☐ I could benefit monetarily from the project or other item about which I am commenting
The environmental review, consultation, and other actions required by applicable Federal environmental laws for the project are being, or have been, carried-out by TxDOT pursuant to 23 U.S.C. 327 and a Memorandum Understanding dated December 16, 2014, and executed by FHWA and TxDOT.
NAME: Kenneth J. Ehlet
Address:



Proposed Intersection Improvement
State Highway (SH) 78 (Garland Road/East Grand Avenue) at Gaston Avenue
Dallas County, Texas
CSJ: 0009-02-067
November 13, 2018

The Texas Department of Transportation is seeking your comments on the proposed project. All written comments are welcome. All written comments must be postmarked by November 28, 2018.

T. oppose Option 2
(Per Texas Transportation Code, §201.811(a)(5)): check each of the following boxes that apply to you:
☐ I am employed by TxDOT
☐ 1 do business with TxDOT
☐ I could benefit monetarily from the project or other item about which I am commenting
The environmental review, consultation, and other actions required by applicable Federal environmental laws for this project are being, or have been, carried-out by TxDOT pursuant to 23 U.S.C. 327 and a Memorandum of Understanding dated December 16, 2014, and executed by FHWA and TxDOT.
NAME: Stephanie A. Phelps
Address:



Proposed Intersection Improvement
State Highway (SH) 78 (Garland Road/East Grand Avenue) at Gaston Avenue
Dallas County, Texas
CSJ: 0009-02-067
November 13, 2018

The Texas Department of Transportation is seeking your comments on the proposed project. All written comments are welcome. All written comments must be postmarked by November 28, 2018.

<del></del>
(Per Texas Transportation Code, §201.811(a)(5)): check each of the following boxes that apply to you:
□ I am employed by TxDOT
☐ I do business with TxDOT
☐ I could benefit monetarily from the project or other item about which I am commenting
The environmental review, consultation, and other actions required by applicable Federal environmental laws for this project are being, or have been, carried-out by TxDOT pursuant to 23 U.S.C. 327 and a Memorandum of Understanding dated December 16, 2014, and executed by FHWA and TxDOT.
NAME: Susan Brown
ADDRESS:



Proposed Intersection Improvement
State Highway (SH) 78 (Garland Road/East Grand Avenue) at Gaston Avenue
Dallas County, Texas
CSJ: 0009-02-067
November 13, 2018

The Texas Department of Transportation is seeking your comments on the proposed project. All written comments are welcome. All written comments must be postmarked by November 28, 2018.

1 appear opher Z
(Per Texas Transportation Code, §201.811(a)(5)): check each of the following boxes that apply to you:
☐ I am employed by TxDOT
<ul> <li>□ I do business with TxDOT</li> <li>□ I could benefit monetarily from the project or other item about which I am commenting</li> </ul>
The environmental review, consultation, and other actions required by applicable Federal environmental laws for this project are being, or have been, carried-out by TxDOT pursuant to 23 U.S.C. 327 and a Memorandum of Understanding dated December 16, 2014, and executed by FHWA and TxDOT.
NAME: Domes M JoHuson
Address:



Proposed Intersection Improvement
State Highway (SH) 78 (Garland Road/East Grand Avenue) at Gaston Avenue
Dallas County, Texas
CSJ: 0009-02-067
November 13, 2018

I	Oppose C	potion	Z.
	//		
(Per Texas Tra	nsportation Code, §201.8	11(a)(5)); che	ck each of the following boxes that apply to you:
i am emplo			
☐ I do busines	ss with TxDOT		
☐ I could bene	efit monetarily from the pr	oject or other	item about which I am commenting
project are b		rried-out by 1	tions required by applicable Federal environmental laws for this TxDOT pursuant to 23 U.S.C. 327 and a Memorandum of Ited by FHWA and TxDOT.
	NA	ME: Nicl	was Simon
	ADDRE		



Proposed Intersection Improvement
State Highway (SH) 78 (Garland Road/East Grand Avenue) at Gaston Avenue
Dallas County, Texas
CSJ: 0009-02-067
November 13, 2018

Please Print 1000 opton 2
(Per Texas Transportation Code, §201.811(a)(5)): check each of the following boxes that apply to you:
☐ I am employed by TxDOT
☐ I do business with TxDOT
☐ I could benefit monetarily from the project or other item about which I am commenting
The environmental review, consultation, and other actions required by applicable Federal environmental laws for this project are being, or have been, carried-out by TxDOT pursuant to 23 U.S.C. 327 and a Memorandum of Understanding dated December 16, 2014, and executed by FHWA and TxDOT.
NAME: fallerine fil
ADDRESS:



Proposed Intersection Improvement
State Highway (SH) 78 (Garland Road/East Grand Avenue) at Gaston Avenue
Dallas County, Texas
CSJ: 0009-02-067
November 13, 2018

The Texas Department of Transportation is seeking your comments on the proposed project. All written comments are welcome. All written comments must be postmarked by November 28, 2018.

Please Print

O PPOSE

(Per Texas Transportation Code, §201.811(a)(5)): check each of the following boxes that apply to you:
☐ I am employed by TxDOT
☐ I do business with TxDOT
☐ I could benefit monetarily from the project or other item about which I am commenting
The environmental review, consultation, and other actions required by applicable Federal environmental laws for this project are being, or have been, carried-out by TxDOT pursuant to 23 U.S.C. 327 and a Memorandum of Understanding dated December 16, 2014, and executed by FHWA and TxDOT.
NAME: Ton Tinner
ADDRESS:
ADDRESS:



Proposed Intersection Improvement
State Highway (SH) 78 (Garland Road/East Grand Avenue) at Gaston Avenue
Dallas County, Texas
CSJ: 0009-02-067
November 13, 2018

Please Print I Oppose option # Z.		
	****	
		- **
		-
(Per Texas Transportation Code, §201.811(a)(5)); check each of th	e following haves that apply t	o von:
☐ I am employed by TxDOT	e following boxes that apply t	o you.
☐ I do business with TxDOT		
☐ I could benefit monetarily from the project or other item about w	hich I am commenting	
The environmental review, consultation, and other actions required project are being, or have been, carried-out by TxDOT pursuant Understanding dated December 16, 2014, and executed by FHWA	ant to 23 U.S.C. 327 and	
NAME: What	<i>r</i>	
Address:		
O TOTAL O	Cwamp.	7(0)
CITY:	STATE:	ZIP:



Proposed Intersection Improvement
State Highway (SH) 78 (Garland Road/East Grand Avenue) at Gaston Avenue
Dallas County, Texas
CSJ: 0009-02-067
November 13, 2018

Please Print I oppose option #	2
	<del></del>
	40.5
(Per Texas Transportation Code, §201.811(a)(5)): check each of	of the following hoves that apply to you:
☐ I am employed by TxDOT	the following boxes that apply to you.
☐ I do business with TxDOT	
$oldsymbol{\square}$ I could benefit monetarily from the project or other item about	ut which I am commenting
The environmental review, consultation, and other actions required project are being, or have been, carried-out by TxDOT pure Understanding dated December 16, 2014, and executed by France 2014, and execu	rsuant to 23 U.S.C. 327 and a Memorandum of IWA and TxDOT.
NAME: Vince	tikes
Address:	
City:	STATE: ZIP:



Proposed Intersection Improvement
State Highway (SH) 78 (Garland Road/East Grand Avenue) at Gaston Avenue
Dallas County, Texas
CSJ: 0009-02-067
November 13, 2018

Please Print	7 oppose	Option 2.
	*** ·	N
(Per Texas Transpor	tation Code, §201.811(a	(a)(5)): check each of the following boxes that apply to you:
☐ I am employed by		
☐ I do business with		et as other item chaut which I am commenting
		ct or other item about which I am commenting
project are being,	or have been, carried	d other actions required by applicable Federal environmental laws for this d-out by TxDOT pursuant to 23 U.S.C. 327 and a Memorandum of and executed by FHWA and TxDOT.
	NAME:	2, 1 1
	ADDRESS:	
	Спт	STATE: ZIP:



Proposed Intersection Improvement
State Highway (SH) 78 (Garland Road/East Grand Avenue) at Gaston Avenue
Dallas County, Texas
CSJ: 0009-02-067
November 13, 2018

Please Print
Fallise of tire?
(Per Texas Transportation Code, §201.811(a)(5)): check each of the following boxes that apply to you:
☐ I am employed by TxDOT
☐ I do business with TxDOT ☐ I could benefit monetarily from the project or other item about which I am commenting
The environmental review, consultation, and other actions required by applicable Federal environmental laws for to project are being, or have been, carried-out by TxDOT pursuant to 23 U.S.C. 327 and a Memorandum Understanding dated December 16, 2014, and executed by FHWA and TxDOT.
NAME: Millis ~
ADDRESS:
CITY:



Proposed intersection Improvement
State Highway (SH) 78 (Garland Road/East Grand Avenue) at Gaston Avenue
Dallas County, Texas
CSJ: 0009-02-067
November 13, 2018

Please Print
1 oppose optina
(Per Texas Transportation Code, §201.811(a)(5)): check each of the following boxes that apply to you:
☐ I am employed by TxDOT
☐ I do business with TxDOT
☐ I could benefit monetarily from the project or other item about which I am commenting
The environmental review, consultation, and other actions required by applicable Federal environmental laws for to project are being, or have been, carried-out by TxDOT pursuant to 23 U.S.C. 327 and a Memorandum Understanding dated December 16, 2014, and executed by FHWA and TxDOT.
NAME: SMENI GOSIO
ADDRESS:



Proposed Intersection Improvement
State Highway (SH) 78 (Garland Road/East Grand Avenue) at Gaston Avenue
Dallas County, Texas
CSJ: 0009-02-067
November 13, 2018

Please Print	
Debriah Verto.	+-
I	offore online 2.
-	
	***
Per Texas Transportation C  I am employed by TxDOT	Code, §201.811(a)(5)): check each of the following boxes that apply to you:
☐ I do business with TxDO	
☐ I could benefit monetaril	y from the project or other item about which I am commenting
project are being, or have	consultation, and other actions required by applicable Federal environmental laws for this ve been, carried-out by TxDOT pursuant to 23 U.S.C. 327 and a Memorandum of mber 16, 2014, and executed by FHWA and TxDOT.
	NAME: Debord A. Vert.
	Address:
	CITY



Proposed Intersection Improvement State Highway (SH) 78 (Garland Road/East Grand Avenue) at Gaston Avenue **Dallas County, Texas** CSJ: 0009-02-067 November 13, 2018

The Texas Department of Transportation is seeking your comments on the proposed project. All written comments are welcome. All written comments must be postmarked by November 28, 2018.

Please Print
I oppose of tion ?
(Per Texas Transportation Code, §201.811(a)(5)): check each of the following boxes that apply to you:
☐ I am employed by TxDOT
☐ I do business with TxDOT
☐ I could benefit monetarily from the project or other item about which I am commenting
The environmental review, consultation, and other actions required by applicable Federal environmental laws for this project are being, or have been, carried-out by TxDOT pursuant to 23 U.S.C. 327 and a Memorandum of

Understanding dated December

NAME:	Jesslag	Laguar	
	0835104	Con your	
DDRESS:			
CITY:			



Proposed Intersection Improvement
State Highway (SH) 78 (Garland Road/East Grand Avenue) at Gaston Avenue
Dallas County, Texas
CSJ: 0009-02-067
November 13, 2018

Please Print	I oppose Option Z
	portation Code, §201.811(a)(5)): check each of the following boxes that apply to you:
<ul><li>□ I am employed</li><li>□ I do business v</li></ul>	
	monetarily from the project or other item about which I am commenting
project are bein	al review, consultation, and other actions required by applicable Federal environmental laws for this ag, or have been, carried-out by TxDOT pursuant to 23 U.S.C. 327 and a Memorandum of atted December 16, 2014, and executed by FHWA and TxDOT.
	NAME: SUGAN FRANKS
	Address:
	CITY:



Proposed Intersection Improvement
State Highway (SH) 78 (Garland Road/East Grand Avenue) at Gaston Avenue
Dallas County, Texas
CSJ: 0009-02-067
November 13, 2018

The Texas Department of Transportation is seeking your comments on the proposed project. All written comments are welcome. All written comments must be postmarked by November 28, 2018.

Please Print	I appor Option 2
_	
(Per Texas Transp	portation Code, §201.811(a)(5)); check each of the following boxes that apply to you:
☐ I am employed	
☐ I do business v	monetarily from the project or other item about which I am commenting
project are bein	al review, consultation, and other actions required by applicable Federal environmental laws for this g, or have been, carried-out by TxDOT pursuant to 23 U.S.C. 327 and a Memorandum of ated December 16, 2014, and executed by FHWA and TxDOT.
	NAME: DAN LEAN ARD
	Address:

CITY:



Proposed Intersection Improvement
State Highway (SH) 78 (Garland Road/East Grand Avenue) at Gaston Avenue
Dallas County, Texas
CSJ: 0009-02-067
November 13, 2018

Please Print	I oppose options Z
· · · · · · · · · · · · · · · · · · ·	
	A STATE OF THE STA
(Per Texas Transno	ortation Code, §201.811(a)(5)): check each of the following boxes that apply to you:
☐ I am employed b	
☐ I do business wit	th TxDOT nonetarily from the project or other item about which I am commenting
The environmental project are being	review, consultation, and other actions required by applicable Federal environmental laws for this, or have been, carried-out by TxDOT pursuant to 23 U.S.C. 327 and a Memorandum of ted December 16, 2014, and executed by FHWA and TxDOT.
	NAME: DAVID SHIND
	Address:
	City:



Proposed Intersection Improvement
State Highway (SH) 78 (Garland Road/East Grand Avenue) at Gaston Avenue
Dallas County, Texas
CSJ: 0009-02-067
November 13, 2018

Please Print	
ea I	oppose option 2!!
☐ I am employed by ☐ I do business with	
project are being,	review, consultation, and other actions required by applicable Federal environmental laws for this or have been, carried-out by TxDOT pursuant to 23 U.S.C. 327 and a Memorandum of ed December 16, 2014, and executed by FHWA and TxDOT.
	NAME: 1777 beth When then ADDRESS:
	City:



Proposed Intersection Improvement
State Highway (SH) 78 (Garland Road/East Grand Avenue) at Gaston Avenue
Dallas County, Texas
CSJ: 0009-02-067
November 13, 2018

Please Print DAVID D	UNCAN	1 oppose Options
	-	
(Per Texas Transportation Code, §201.8	811(a)(5)): check each of t	he following boxes that apply to you:
<ul> <li>□ I am employed by TxDOT</li> <li>□ I do business with TxDOT</li> <li>□ I could benefit monetarily from the p</li> </ul>	roject or other item about	which I am commenting
	arried-out by TxDOT pursu	ed by applicable Federal environmental laws for this uant to 23 U.S.C. 327 and a Memorandum of VA and TxDOT.
N/	AME: DAVID D	INCAN
Addr	ESS:	



Proposed Intersection Improvement
State Highway (SH) 78 (Garland Road/East Grand Avenue) at Gaston Avenue
Dallas County, Texas
CSJ: 0009-02-067
November 13, 2018

Please Print	
1 oppose C	option 2. Intertionally directing traffic from a state highway
onto an a	lready over-capacity residential street is irresponsible short-sighter
dangerous, C	entrury to sound unban development and totally nonrunsical-
Chaining H	t Pretending that removing a lane and creating a left two
to stay on	Hay 78 it the will not direct traffice is rediculence.
Do the respon	insible thing for Pallar residents and maintain a straight
alianment ar	I balanced intersection. How it that not striens?
7	
(Per Texas Transport	ation Code, §201.811(a)(5)): check each of the following boxes that apply to you:
☐ I am employed by	
$\square$ I do business with	
☐ I could benefit mo	netarily from the project or other item about which I am commenting
project are being,	eview, consultation, and other actions required by applicable Federal environmental laws for this or have been, carried-out by TxDOT pursuant to 23 U.S.C. 327 and a Memorandum of December 16, 2014, and executed by FHWA and TxDOT.
	NAME: _ Mate Blackburn
	- LIGIC DIAURENT
	ADDRESS:



Proposed Intersection Improvement
State Highway (SH) 78 (Garland Road/East Grand Avenue) at Gaston Avenue
Dallas County, Texas
CSJ: 0009-02-067
November 13, 2018

The Texas Department of Transportation is seeking your comments on the proposed project. All written comments are welcome. All written comments must be postmarked by November 28, 2018.

I oppose TxDOT's current Option 2 design because it disrupts the current balance of traffic between Gaston and Grand. Specifically, I am opposed to the current plan because:

- Option 2 re-aligns Garland Road directly onto Gaston Avenue, making Gaston the more accessible route and directing a larger proportion of traffic onto it.
- It removes the straight alignment of Garland/Grand and thereby impedes direct access to I-30, South Dallas and Downtown.
- It forces drivers who wish to remain on Grand and reach I-30 to take a left turn to do so.
- It removes a full lane of traffic from Garland to Grand through the intersection, thereby disproportionally burdening Gaston Avenue.
- It encourages commercial trucks wishing to reach I-30 and Downtown to leave SH78 a designated truck route – and take Gaston Avenue, a smaller roadway that is NOT a truck route.

Option 2 was selected by 71 individuals who do not represent all of the affected stakeholders and neighborhoods. Option 2 is not a community preferred plan because TxDOT has NOT to considered the impact that this project will have on the surrounding community.

(1 a) toward transfer and 2 and 2 and 1 an
☐ I am employed by TxDOT
☐ I do business with TxDOT
I could benefit monetarily from the project or other item about which I am commenting

(Per Texas Transportation Code, \$201,811(a)(5)); check each of the following boxes that apply to you:

The environmental review, consultation, and other actions required by applicable Federal environmental laws for this project are being, or have been, carried-out by TxDOT pursuant to 23 U.S.C. 327 and a Memorandum of Understanding dated December 16, 2014, and executed by FHWA and TxDOT.

NAME:	Jonathan + Julian Kehl	
ADDRESS:		
2.1		
CITY:		- 13

My name is Amber Hartmann, and I live at

lam

- extremely opposed to Option 2 as it is currently designed.
  - Gaston Avenue is a 4 lane, undivided neighborhood street that passes hundreds of single family homes and through 4 historic districts, the historic Lakewood Shopping Center, multiple neighborhoods and through Baylor Medical Center.
  - Gaston Avenue is designated as a Community Collector on the Thoroughfare Plan and it is currently severely over capacity.
  - Garland/Grand is also State Highway 78 and is designated as a Principal Arterial on the Thoroughfare Plan (this is 2 classifications higher than Gaston Avenue) and it serves as an important link from far northeast suburbs to I-30, South Dallas and Downtown.
  - 4. Garland/Grand is 6 lanes, divided, and is currently under-capacity.
  - TxDOT's Option 2 realigns State Highway 78 onto Gaston Avenue, which will at least double the traffic on an already severely over-capacity residential street.
  - 6. Gaston Avenue is already the most dangerous street in East Dallas according to 2017 accident statistics. At a time when we should be addressing safety issues, this intersection design makes them worse!
  - 7. Option 2 removes the straight alignment of Garland/Grand and thereby impedes direct access to I-30, South Dallas and Downtown.
  - 8. TxDOT is working on improvements to I-30 that will make this route a very important link for regional traffic. Option 2 unnecessarily impedes this link. This makes no sense!
  - 9. TxDOT's process has been flawed. Specifically, TxDOT requested Public Written Comments following their 4<sup>th</sup> public meeting this past January. They received 266 responses. Of these, 175 OPPOSED Option 2, 66 supported Option 2 and 25 addressed other issues or were inconclusive. TxDOT also received a change.org petition with over 500 signatures (and growing) Opposing Option 2 that they ignored.
  - 10. Option 2 is CLEARLY NOT the "community preferred plan" and more time must be taken to better evaluate Gaston Avenue and the downstream effects that this plan will have on our City streets and neighborhoods.
  - 11. These are all very important community impacts that TxDOT has failed to address. I oppose Option 2 and call for a balanced plan that maintains the straight alignment of Garland/Grand and existing lane counts through the intersection.

The City of Dallas needs to do adequate traffic studies of the impact that ANY OPTION will have on Gaston Avenue and surrounding streets. There are constant wrecks at our intersection alone (Gaston and Pearson) and we have 11 children that reside at our intersection alone. This needs to be addressed NOW, because the last thing we need is traffic closer to our homes and families than it already is. This is about SAFETY!!!!

Amber Montgomery Hartmann

ambell Hertmann

My name is Clay Hartmann and Lstrongly oppose Option 2. I live at the intersection of Gaston and Pearson, at

Gaston Avenue is a 4 lane, undivided neighborhood street that passes hundreds of single family homes and through 4 historic districts, the historic Lakewood Shopping Center, multiple neighborhoods and through Baylor Medical Center.

Gaston Avenue is designated as a Community Collector on the Thoroughfare Plan and it is currently severely over capacity.

Garland/Grand is also State Highway 78 and is designated as a Principal Arterial on the Thoroughfare Plan (this is 2 classifications higher than Gaston Avenue) and it serves as an important link from far northeast suburbs to I-30, South Dallas and Downtown.

Garland/Grand is 6 lanes, divided, and is currently under-capacity. TxDOT's Option 2 realigns State Highway 78 onto Gaston Avenue, which will at least double the traffic on an already severely over-capacity residential street.

Gaston Avenue is already the most dangerous street in East Dallas according to 2017 accident statistics. At a time when we should be addressing safety issues, this intersection design makes them worse!

Option 2 removes the straight alignment of Garland/Grand and thereby impedes direct access to I-30, South Dallas and Downtown.

TxDOT is working on improvements to I-30 that will make this route a very important link for regional traffic. Option 2 unnecessarily impedes this link. This makes no sense!

TxDOT's process has been flawed. Specifically, TxDOT requested Public Written Comments following their 4<sup>th</sup> public meeting this past January. They received 266 responses. Of these, 175 OPPOSED Option 2, 66 supported Option 2 and 25 addressed other issues or were inconclusive. TxDOT also received a change.org petition with over 500 signatures (and growing) Opposing Option 2 that they ignored.

Option 2 is CLEARLY NOT the "community preferred plan" and more time must be taken to better evaluate Gaston Avenue and the downstream effects that this plan will have on our City streets and neighborhoods.

These are all very important community impacts that TxDOT has failed to address. I oppose Option 2 and call for a balanced plan that maintains the straight alignment of Garland/Grand and existing lane counts through the intersection.





Proposed Intersection Improvement
State Highway (SH) 78 (Garland Road/East Grand Avenue) at Gaston Avenue
Dallas County, Texas CSJ: 0009-02-067 November 13, 2018

The Texas Department of Transportation is seeking your comments on the proposed project. All written comments are welcome. All written comments must be postmarked by November 28, 2018.

RETURN:
TxDOT DALLAS DISTRICT OFFICE
ATTN: LANI MARSHALL, P.E., CSJ 0009-02-067, SH 78
4777 E. U.S. HIGHWAY 80
MESQUITE, TEXAS 75150-6843

I oppose Option 2 in its current form. It has a dual negative effect. It funnels
additional traffic through many historic residentail neighborshoods. And at
the same time it makes it harder to reach the many alternate routes, both
current and planned, along Grand to access I-30, Fair Park, Deep Ellum and
downtown Dallas.
(Per Texas Transportation Code, §201.811(a)(5)): check each of the following boxes that apply to you:
□ I am employed by TxDOT
<ul> <li>I do business with TxDOT</li> <li>I could benefit monetarily from the project or other item about which I am commenting</li> </ul>
The environmental review, consultation, and other actions required by applicable Federal environmental laws for this project are being, or have been, carried-out by TxDOT pursuant to 23 U.S.C. 327 and a Memorandum of Understanding dated December 16, 2014, and executed by FHWA and TxDOT.  NAME: Bob RACKER
Address:
CITY:



Proposed Intersection Improvement

State Highway (SH) 78 (Garland Road/East Grand Avenue) at Gaston Avenue
Dallas County, Texas CSJ: 0009-02-067 November 13, 2018

The Texas Department of Transportation is seeking your comments on the proposed project. All written comments are welcome. All written comments must be postmarked by November 28, 2018.

RETURN:

ADDRESS:

TxDOT DALLAS DISTRICT OFFICE
ATTN: LANI MARSHALL, P.E., CSJ 0009-02-067, SH 78
4777 E. U.S. HIGHWAY 80
MESQUITE, TEXAS 75150-6843

I oppose Option 2 in its current form. It has a dual negative effect. It funnels
additional traffic through many historic residentail neighborshoods. And at
the same time it makes it harder to reach the many alternate routes, both
current and planned, along Grand to access I-30, Fair Park, Deep Ellum and
downtown Dallas.
(Per Texas Transportation Code, §201.811(a)(5)): check each of the following boxes that apply to you:
☐ I am employed by TxDOT
☐ I do business with TxDOT
I could benefit monetarily from the project or other item about which I am commenting
The environmental review, consultation, and other actions required by applicable Federal environmental laws for thi project are being, or have been, carried-out by TxDOT pursuant to 23 U.S.C. 327 and a Memorandum of Understanding dated December 16, 2014, and executed by FHWA and TxDOT.
NAME: Jack Leutz



Proposed Intersection Improvement

State Highway (SH) 78 (Garland Road/East Grand Avenue) at Gaston Avenue

Dalias County, Texas CSJ: 0009-02-067 November 13, 2018

The Texas Department of Transportation is seeking your comments on the proposed project. All written comments are welcome. All written comments must be postmarked by November 28, 2018.

RETURN:

TXDOT DALLAS DISTRICT OFFICE
ATTN: LANI MARSHALL, P.E., CSJ 0009-02-067, SH 78
4777 E. U.S. HIGHWAY 80
MESQUITE, TEXAS 75150-6643

I oppose Option 2 in its current form. It has a dual negative effect. It funnels				
additional traffic through many historic residentail neighborshoods. And at				
the same time it makes it harder to reach the many alternate routes, both				
current and planned, along Grand to access I-30, Fair Park, Deep Ellum and				
downtown Dallas.				
(Per Texas Transportation Code, §201.811(a)(5)): check each of the following boxes that apply to you:				
☐ I am employed by TxDOT				
<ul> <li>□ I do business with TxDOT</li> <li>□ I could benefit monetarily from the project or other item about which I am commenting</li> </ul>				
The environmental review, consultation, and other actions required by applicable Federal environmental laws for this project are being, or have been, carried-out by TxDOT pursuant to 23 U.S.C. 327 and a Memorandum of Understanding dated December 16, 2014, and executed by FHWA and TxDOT.  NAME:				
-				
Address:				



Proposed Intersection Improvement
State Highway (SH) 78 (Garland Road/East Grand Avenue) at Gaston Avenue
Dallas County, Texas CSJ: 0009-02-067 November 13, 2018

The Texas Department of Transportation is seeking your comments on the proposed project. All written comments are welcome.

All written comments must be postmarked by November 28, 2018.

RETURN:

CITY:

TxDOT DALLAS DISTRICT OFFICE
ATTN: LANI MARSHALL, P.E., CSJ 0009-02-067, SH 78
4777 E. U.S. HIGHWAY 80
MESQUITE, TEXAS 75150-6843

I oppose Option 2 in its current form. It has a dual negative effect. It funnels
additional traffic through many historic residentail neighborshoods. And at
the same time it makes it harder to reach the many alternate routes, both
current and planned, along Grand to access I-30, Fair Park, Deep Ellum and
downtown Dallas.
Per Texas Transportation Code, §201.811(a)(5)): check each of the following boxes that apply to you:
☐ I am employed by TxDOT
☐ I do business with TxDOT
☐ I could benefit monetarily from the project or other item about which I am commenting
The environmental review, consultation, and other actions required by applicable Federal environmental laws for this project are being, or have been, carried-out by TxDOT pursuant to 23 U.S.C. 327 and a Memorandum of Understanding dated December 16, 2014, and executed by FHWA and TxDOT.
NAME: Mouren Eason
ADDRESS:



Proposed Intersection Improvement

State Highway (SH) 78 (Garland Road/East Grand Avenue) at Gaston Avenue

Dallas County, Texas CSJ: 0009-02-067 November 13, 2018

The Texas Department of Transportation is seeking your comments on the proposed project. All written comments are welcome. All written comments must be postmarked by November 28, 2018.

RETURN:

TXDOT DALLAS DISTRICT OFFICE
ATTN: LANI MARSHALL, P.E., CSJ 0009-02-067, SH 78
4777 E. U.S. HIGHWAY 80
MESQUITE, TEXAS 75150-6643

I oppose Option 2 in its current form. It has a dual negative effect. It funnels
additional traffic through many historic residentail neighborshoods. And at
the same time it makes it harder to reach the many alternate routes, both
current and planned, along Grand to access I-30, Fair Park, Deep Ellum and
downtown Dallas.
(Per Texas Transportation Code, §201.811(a)(5)): check each of the following boxes that apply to you:
☐ I am employed by TxDOT
☐ I do business with TxDOT
☐ I could benefit monetarily from the project or other item about which I am commenting
The environmental review, consultation, and other actions required by applicable Federal environmental laws for this project are being, or have been, carried-out by TxDOT pursuant to 23 U.S.C. 327 and a Memorandum of Understanding dated December 16, 2014, and executed by FHWA and TxDOT.  NAME: A BOLEC Ea S
ADDRESS:



Proposed Intersection Improvement

State Highway (SH) 78 (Garland Road/East Grand Avenue) at Gaston Avenue

Dallas County, Texas CSJ: 0009-02-067 November 13, 2018

The Texas Department of Transportation is seeking your comments on the proposed project. All written comments are welcome.

All written comments must be postmarked by November 28, 2018.

RETURN:

TXDOT DALLAS DISTRICT OFFICE
ATTN: LANI MARSHALL, P.E., CSJ 0009-02-067, SH 78
4777 E. U.S. HIGHWAY 80
MESQUITE, TEXAS 75150-6843

I oppose Option 2 in its current form. It has a dual negative effect. It funnels
additional traffic through many historic residentail neighborshoods. And at
the same time it makes it harder to reach the many alternate routes, both
current and planned, along Grand to access I-30, Fair Park, Deep Ellum and
downtown Dallas.
(Per Texas Transportation Code, §201.811(a)(5)): check each of the following boxes that apply to you:
☐ I am employed by TxDOT
<ul> <li>□ I do business with TxDOT</li> <li>□ I could benefit monetarily from the project or other item about which I am commenting</li> </ul>
The environmental review, consultation, and other actions required by applicable Federal environmental laws for this project are being, or have been, carried-out by TxDOT pursuant to 23 U.S.C. 327 and a Memorandum of Understanding dated December 16, 2014, and executed by FHWA and TxDOT.  NAME:  NAME:  NAME:
ADDRESS:
20 To the field in the section of



Proposed Intersection Improvement
State Highway (SH) 78 (Garland Road/East Grand Avenue) at Gaston Avenue
Dallas County, Texas CSJ: 0009-02-067 November 13, 2018

The Texas Department of Transportation is seeking your comments on the proposed project. All written comments are welcome. All written comments must be postmarked by November 28, 2018.

RETURN:

TXDOT DALLAS DISTRICT OFFICE
ATTN: LANI MARSHALL, P.E., CSJ 0009-02-067, SH 78
4777 E. U.S. HIGHWAY 80
MESQUITE, TEXAS 75150-6643

Toppose Option 2 in its current form. It has a dual negative effect. It funnels
additional traffic through many historic residentail neighborshoods. And at
the same time it makes it harder to reach the many alternate routes, both
current and planned, along Grand to access I-30, Fair Park, Deep Ellum and
downtown Dallas.
(Per Texas Transportation Code, §201.811(a)(5)): check each of the following boxes that apply to you:
□ I am employed by TxDOT
<ul> <li>□ I do business with TxDOT</li> <li>□ I could benefit monetarily from the project or other item about which I am commenting</li> </ul>
The environmental review, consultation, and other actions required by applicable Federal environmental laws for this project are being, or have been, carried-out by TxDOT pursuant to 23 U.S.C. 327 and a Memorandum of Understanding dated December 16, 2014, and executed by FHWA and TxDOT.  NAME: 120 M Brown
Address:



Proposed Intersection Improvement

State Highway (SH) 78 (Garland Road/East Grand Avenue) at Gaston Avenue

Dallas County, Texas CSJ: 0009-02-067 November 13, 2018

The Texas Department of Transportation is seeking your comments on the proposed project. All written comments are welcome. All written comments must be postmarked by November 28, 2018.

RETURN:

CITY!

TXDOT DALLAS DISTRICT OFFICE
ATTN: LANI MARSHALL, P.E., CSJ 0009-02-067, SH 78
4777 E. U.S. HIGHWAY 80
MESQUITE, TEXAS 75150-6643

I oppose Option 2 in its current form. It has a dual negative effect. It funnels
additional traffic through many historic residentail neighborshoods. And at
the same time it makes it harder to reach the many alternate routes, both
current and planned, along Grand to access I-30, Fair Park, Deep Ellum and
downtown Dallas.
(Per Texas Transportation Code, §201.811(a)(5)): check each of the following boxes that apply to you:
☐ I am employed by TxDOT
☐ I do business with TxDOT
☐ I could benefit monetarily from the project or other item about which I am commenting
The environmental review, consultation, and other actions required by applicable Federal environmental laws for this project are being, or have been, carried-out by TxDOT pursuant to 23 U.S.C. 327 and a Memorandum of Understanding dated December 16, 2014, and executed by FHWA and TxDOT.  NAME: 10 1 1 1 1 1 1 1 1 1 1 1 1 1 1 1 1 1 1
Address:



Proposed intersection Improvement

State Highway (SH) 78 (Garland Road/East Grand Avenue) at Gaston Avenue

Dallas County, Texas CSJ: 0009-02-067 November 13, 2018

The Texas Department of Transportation is seeking your comments on the proposed project. All written comments are welcome. All written comments must be postmarked by November 28, 2018.

RETURN:

TXDOT DALLAS DISTRICT OFFICE
ATTN: LANI MARSHALL, P.E., CSJ 0009-02-067, SH 78
4777 E. U.S. HIGHWAY 80
MESQUITE, TEXAS 75150-6643

Please Print

I oppose Option 2 in its current form. It has a dual negative effect. It funnels				
additional traffic through many historic residentail neighborshoods. And at				
the same time it makes it harder to reach the many alternate routes, both				
current and planned, along Grand to access I-30, Fair Park, Deep Ellum and				
downtown Dallas.				
(Per Texas Transportation Code, §201.811(a)(5)): check each of the following boxes that apply to you:				
☐ I am employed by TxDOT				
☐ I do business with TxDOT				
☐ I could benefit monetarily from the project or other item about which I am commenting				
The equirenmental region, consultation, and other actions required by applicable Enderal equirenmental laws for this				

The environmental review, consultation, and other actions required by applicable Federal environmental laws for this project are being, or have been, carried-out by TxDOT pursuant to 23 U.S.C. 327 and a Memorandum of Understanding dated December 16, 2014, and executed by FHWA and TxDDT.

NAME: Robert T. Genby Jr.
Address:



Proposed Intersection Improvement

State Highway (SH) 78 (Garland Road/East Grand Avenue) at Gaston Avenue

Dallas County, Texas CSJ: 0009-02-067 November 13, 2018

The Texas Department of Transportation is seeking your comments on the proposed project. All written comments are welcome. All written comments must be postmarked by November 28, 2018.

RETURN:

TXDOT DALLAS DISTRICT OFFICE
ATTN: LANI MARSHALL, P.E., CSJ 0009-02-067, SH 78
4777 E. U.S. HIGHWAY 80
MESQUITE, TEXAS 75150-6643

Please Print

I oppose Option 2 in its current form. It has a dual negative effect. It funnels		
additional traffic through many historic residentail neighborshoods. And at		
the same time it makes it harder to reach the many alternate routes, both		
current and planned, along Grand to access I-30, Fair Park, Deep Ellum and		
downtown Dallas.		
(Per Texas Transportation Code, §201.811(a)(5)): check each of the following boxes that apply to you:		
☐ I am employed by TxDOT		
□ I do business with TxDOT		
☐ I could benefit monetarily from the project or other item about which I am commenting		
ne environmental review, consultation, and other actions required by applicable Federal environmental laws for the		

The environmental review, consultation, and other actions required by applicable Federal environmental laws for this project are being, or have been, carried-out by TxDOT pursuant to 23 U.S.C. 327 and a Memorandum of Understanding dated December 16, 2014, and executed by FHWA and TxDOT.

NAME:	Sarah Hardin	
ADDRESS:		
CITY:		



Proposed Intersection Improvement

State Highway (SH) 78 (Garland Road/East Grand Avenue) at Gaston Avenue

Dallas County, Texas CSJ: 0009-02-067 November 13, 2018

The Texas Department of Transportation is seeking your comments on the proposed project. All written comments are welcome. All written comments must be postmarked by November 28, 2018.

RETURN:

TXDOT DALLAS DISTRICT OFFICE
ATTN: LANI MARSHALL, P.E., CSJ 0009-02-067, SH 78
4777 E. U.S. HIGHWAY 80
MESQUITE, TEXAS 75150-6643

I oppose Option 2 in its current form. It has a dual negative effect. It funnels
additional traffic through many historic residentail neighborshoods. And at
the same time it makes it harder to reach the many alternate routes, both
current and planned, along Grand to access I-30, Fair Park, Deep Ellum and
downtown Dallas.
(Per Texas Transportation Code, §201.811(a)(5)): check each of the following boxes that apply to you:
☐ I am employed by TxDOT
☐ I do business with TxDOT
I could benefit monetarily from the project or other item about which I am commenting
The environmental review, consultation, and other actions required by applicable Federal environmental laws for this project are being, or have been, carried-out by TxDOT pursuant to 23 U.S.C. 327 and a Memorandum of Understanding dated December 16, 2014, and executed by FHWA and TxDOT.  NAME:
Appress:



Proposed Intersection Improvement State Highway (SH) 78 (Garland Road/East Grand Avenue) at Gaston Avenue Dallas County, Texas CSJ: 0009-02-067 November 13, 2018

The Texas Department of Transportation is seeking your comments on the proposed project. All written comments are welcome. All written comments must be postmarked by November 28, 2018.

Loppose Option 2 in its current form. It has a dual negative effect. It funnels

RETURN:

**TXDOT DALLAS DISTRICT OFFICE** ATTN: LANI MARSHALL, P.E., CSJ 0009-02-067, SH 78 4777 E. U.S. HIGHWAY 80 MESQUITE, TEXAS 75150-6643

Please Print

additional traffic through many historic residentail neighborshoods. And at
the same time it makes it harder to reach the many alternate routes, both
current and planned, along Grand to access I-30, Fair Park, Deep Ellum and
downtown Dallas.
(Per Texas Transportation Code, §201.811(a)(5)): check each of the following boxes that apply to you:
☐ I am employed by TxDOT
☐ I do business with TxDOT
I could benefit monetarily from the project or other item about which I am commenting
The environmental review, consultation, and other actions required by applicable Federal environmental laws for to project are being, or have been, carried-out by TxDOT pursuant to 23 U.S.C. 327 and a Memorandum

Understanding dated December 16, 2014, and executed by FHWA and TxDOT.

NAME: BECKIN POR ADDRESS:



Proposed Intersection Improvement
State Highway (SH) 78 (Garland Road/East Grand Avenue) at Gaston Avenue
Dallas County, Texas CSJ: 0009-02-067 November 13, 2018

The Texas Department of Transportation is seeking your comments on the proposed project. All written comments are welcome. All written comments must be postmarked by November 28, 2018.

RETURN:

TxDOT DALLAS DISTRICT OFFICE
ATTN: LANI MARSHALL, P.E., CSJ 0009-02-067, SH 78
4777 E. U.S. HIGHWAY 80
MESQUITE, TEXAS 75150-6643

I oppose Option 2 in its current form. It has a dual negative effect. It funnels
additional traffic through many historic residentail neighborshoods. And at
the same time it makes it harder to reach the many alternate routes, both
current and planned, along Grand to access I-30, Fair Park, Deep Ellum and
downtown Dallas.
(Per Texas Transportation Code, §201.811(a)(5)): check each of the following boxes that apply to you:
☐ I am employed by TxDOT
☐ I do business with TxDOT
☐ I could benefit monetarily from the project or other item about which I am commenting
The environmental review, consultation, and other actions required by applicable Federal environmental laws for this project are being, or have been, carried-out by TxDOT pursuant to 23 U.S.C. 327 and a Memorandum of Understanding dated December 16, 2014, and executed by FHWA and TxDOT.  NAME: Davenda Find
Address:



Proposed Intersection Improvement
State Highway (SH) 78 (Garland Road/East Grand Avenue) at Gaston Avenue
Dallas County, Texas CSJ: 0009-02-067 November 13, 2018

The Texas Department of Transportation is seeking your comments on the proposed project. All written comments are welcome. All written comments must be postmarked by November 28, 2018.

I oppose Option 2 in its current form. It has a dual negative effect. It funnels

RETURN:

Understanding dated December 16, 2014, and executed by FHWA and TxDOT.

ADDRESS:

TXDOT DALLAS DISTRICT OFFICE
ATTN: LANI MARSHALL, P.E., CSJ 0009-02-067, SH 78
4777 E. U.S. HIGHWAY 80
MESQUITE, TEXAS 75150-6643

Please Print

additional traffic through many historic resid	entail neighborshoods. And at
the same time it makes it harder to reach the	many alternate routes, both
current and planned, along Grand to access	I-30, Fair Park, Deep Ellum and
downtown Dallas.	
Per Texas Transportation Code, §201.811(a)(5)): check each of the	following boxes that apply to you:
☐ I am employed by TxDOT	
O I do business with TxDDT	
$\square$ I could benefit monetarily from the project or other item about whi	ich I am commenting
The environmental review, consultation, and other actions required by	

Joanna W. North

Dear TxDOT,
My name is and I am a local resident impacted by the decisions made relating to the Gaston/Garland/Grand intersection. I am writing you today to let you know my opinion on the proposed changes at the Garland/Gaston/Grand ("3G") intersection. We would like to inform you of our support of the process (and subsequent result) surrounding the improvement to the 3G intersection. We believe that the public input process was fair, transparent, and that the result ("Option 2") is representative of the feedback provided by the public from those meetings. We further understand the following:

· There were 4 public input meetings dating back to May 2016

- These meetings were advertised through direct mail campaigns to nearby residents, posted on social media, neighborhood association pages, and covered by the Lakewood Advocate
- We feel that adequate notice/coverage was provided by the various groups involved

 "Option 2" was selected by residents who took the time to go to the public input meetings beginning back in 2016

- 70% (14 of 20) of the tables chose some version of the "Reverse-T" intersection (8 tables chose Option 2, 3 tables chose Option 4, and 3 tables chose Option 5)
- . 25% (5 of 20) of the tables voted for Option 1
- "Option 1" was among the 5 options presented the first time, but was not selected
- Option I would increase the wait time at 3G by 3-4x over Option 2
  - This will result in people cutting down side streets and overfilling neighborhood streets that were not intended to support the level of traffic

· 70% of the morning traffic currently takes Gaston from Garland

TxDOT has studied Option 1 and Option 2 and does not anticipate any additional traffic being driven onto Gaston from Garland as a result of Option 2 versus Option 1

We support the decision that has been made by the public and TxDOT through the public input process, which is "Option 2".

Please do not delay this much needed enhancement to the 3G intersection any further and continue the process that was selected by local residents during the public input meetings.

Thank you,

Email to TxDOT: Lani, Marshall @txdot.gov

Mail to TxDOT: TxDOT Dallas District Office - 4777 East

Highway 80, Mesquite, Texas 75150

Dear TxDOT.

My name is Phuse B. Mew Gashals saind I am a local resident impacted by the decisions made relating to the Gaston/Garland/Grand intersection. I am writing you today to let you know my opinion on the proposed changes at the Garland/Gaston/Grand ("3G") intersection. We would like to inform you of our support of the process (and subsequent result) surrounding the improvement to the 3G intersection. We believe that the public input process was fair, transparent, and that the result ("Option 2") is representative of the feedback provided by the public from those meetings. We further understand the following:

- There were 4 public input meetings dating back to May 2016
  - These meetings were advertised through direct mail campaigns to nearby residents, posted on social media, neighborhood association pages, and covered by the Lakewood Advocate
  - · We feel that adequate notice/coverage was provided by the various groups involved
- •"Option 2" was selected by residents who took the time to go to the public input meetings beginning back in 2016
  - •70% (14 of 20) of the tables chose some version of the "Reverse-T" intersection (8 tables chose Option 2, 3 tables chose Option 4, and 3 tables chose Option 5)
  - •25% (5 of 20) of the tables voted for Option 1
  - "Option 1" was among the 5 options presented the first time, but was not selected
- Option 1 would increase the wait time at 3G by 3-4x over Option 2
  - This will result in people cutting down side streets and overfilling neighborhood streets that were not intended to support the level of traffic
- 70% of the morning traffic currently drives to Gaston from Garland
  - TxDOT has studied Option 1 and Option 2 and does not anticipate any additional traffic being driven onto
     Gaston from Garland as a result of Option 2 versus Option 1

We support the decision that has been made by the public and TxDOT through the public input process, which is "Option 2". Please do not delay this much needed enhancement to the 3G intersection any further and continue the process that was selected by local residents during the public input meetings.

Thank you,

Email to TxDOT: Lani.Marshall@txdot.gov

Wenderlauen 11/15/2018

Dear TxDOT

- There were 4 public input meetings dating back to May 2016
  - These meetings were advertised through direct mail campaigns to nearby residents, posted on social media, neighborhood association pages, and covered by the Lakewood Advocate
  - We feel that adequate notice/coverage was provided by the various groups involved
- •"Option 2" was selected by residents who took the time to go to the public input meetings beginning back in 2016
  - •70% (14 of 20) of the tables chose some version of the "Reverse-T" intersection (8 tables chose Option 2, 3 tables chose Option 4, and 3 tables chose Option 5)
  - •25% (5 of 20) of the tables voted for Option 1
  - . "Option 1" was among the 5 options presented the first time, but was not selected
- Option 1 would increase the wait time at 3G by 3-4x over Option 2
  - This will result in people cutting down side streets and overfilling neighborhood streets that were not intended to support the level of traffic
- 70% of the morning traffic currently drives to Gaston from Garland
  - TxDOT has studied Option 1 and Option 2 and does not anticipate any additional traffic being driven onto
     Gaston from Garland as a result of Option 2 versus Option 1

We support the decision that has been made by the public and TxDOT through the public input process, which is "Option 2". Please do not delay this much needed enhancement to the 3G intersection any further and continue the process that was selected by local residents during the public input meetings.

Thank you,

Name

Email to TxDOT: Lani.Marshall@txdot.gov

Dear TxDOT,

My name is CHRIS COTS HALL and I am a local resident impacted by the decisions made relating to the Gaston/Garland/Grand intersection. I am writing you today to let you know my opinion on the proposed changes at the Garland/Gaston/Grand ("3G") intersection. We would like to inform you of our support of the process (and subsequent result) surrounding the improvement to the 3G intersection. We believe that the public input process was fair, transparent, and that the result ("Option 2") is representative of the feedback provided by the public from those meetings. We further understand the following:

- There were 4 public input meetings dating back to May 2016
  - These meetings were advertised through direct mail campaigns to nearby residents, posted on social media, neighborhood association pages, and covered by the Lakewood Advocate
  - · We feel that adequate notice/coverage was provided by the various groups involved
- •"Option 2" was selected by residents who took the time to go to the public input meetings beginning back in 2016
  - •70% (14 of 20) of the tables chose some version of the "Reverse-T" intersection (8 tables chose Option 2, 3 tables chose Option 4, and 3 tables chose Option 5)
  - •25% (5 of 20) of the tables voted for Option 1
  - "Option 1" was among the 5 options presented the first time, but was not selected
- Option 1 would increase the wait time at 3G by 3-4x over Option 2
  - This will result in people cutting down side streets and overfilling neighborhood streets that were not intended to support the level of traffic
- 70% of the morning traffic currently drives to Gaston from Garland
  - TxDOT has studied Option 1 and Option 2 and does not anticipate any additional traffic being driven onto
     Gaston from Garland as a result of Option 2 versus Option 1

We support the decision that has been made by the public and TxDOT through the public input process, which is "Option 2". Please do not delay this much needed enhancement to the 3G intersection any further and continue the process that was selected by local residents during the public input meetings.

Thankyou,

Mame

Email to TxDOT: Lani.Marshall@txdot.gov



Proposed Intersection Improvement
State Highway (SH) 78 (Garland Road/East Grand Avenue) at Gaston Avenue
Dallas County, Texas
CSJ: 0009-02-067
November 13, 2018

The Texas Department of Transportation is seeking your comments on the proposed project. All written comments are welcome.

All written comments must be postmarked by November 28, 2018.

Please Print	,,,,,,,,,,,,,,,,,,,,,,,,,,,,,,,,,,,,,,,		
I support	option 2. I	Know TXDOT h	195
listened +	o businesses,	homeowhers.	
You have	presented a ga	of way to	
Keep us	Siffer 28	Jestnans, and	11.
auto driv	iers. You of	SER SIDEWA	IKS.
Thank you	for all of (y)	our hard wol	K
You can !	never please "	Sveryone, This	plan
Seems +	o adrieve its	goal.	
# People	Say 18 doesn'	f have tums.	liken
follow	78 to wyke,	I make a m	ght
they and	about 10	blochs later a	1.51114
1 left +	ourn to follow 5 us and it pr		101-00
	de, §201.811(a)(5)): check each	of the following boxes that apply to	
		hat shows Gastor	traffic
☐ I could benefit monetarily	WOULD IN COLASE. J	out which I am commenting	are bollow
The environmental review, co	onsultation, and other actions req	TURN LEFT ON PROTO	mental laws for this
	been, carried-out by TxDOT po ber 16, 2014, and executed by Fi	ursuant to 23 U.S.C. 327 and a HWA and TxDOT.	Memorandum of
	NAME: LAURIE	Mc CLURG	
	Address:		

Dear TxDOT,

- There were 4 public input meetings dating back to May 2016
  - These meetings were advertised through direct mail campaigns to nearby residents, posted on social media, neighborhood association pages, and covered by the Lakewood Advocate
  - · We feel that adequate notice/coverage was provided by the various groups involved
- •"Option 2" was selected by residents who took the time to go to the public input meetings beginning back in 2016
  - •70% (14 of 20) of the tables chose some version of the "Reverse-T" intersection (8 tables chose Option 2, 3 tables chose Option 4, and 3 tables chose Option 5)
  - •25% (5 of 20) of the tables voted for Option 1
  - "Option 1" was among the 5 options presented the first time, but was not selected
- Option 1 would increase the wait time at 3G by 3-4x over Option 2
  - This will result in people cutting down side streets and overfilling neighborhood streets that were not intended to support the level of traffic
- 70% of the morning traffic currently drives to Gaston from Garland
  - TxDOT has studied Option 1 and Option 2 and does not anticipate any additional traffic being driven onto
     Gaston from Garland as a result of Option 2 versus Option 1

We support the decision that has been made by the public and TxDOT through the public input process, which is "Option 2". Please do not delay this much needed enhancement to the 3G intersection any further and continue the process that was selected by local residents during the public input meetings.

Thank you,

Jame

Email to TxDOT: Lani.Marshall@txdot.gov

My name is and I am a local resident impacted by the decisions made relating to the Gaston/Garland/Grand intersection. I am writing you today to let you know my opinion on the proposed changes at the Garland/Gaston/Grand ("3G") intersection. We would like to inform you of our support of the process (and subsequent result) surrounding the improvement to the 3G intersection. We believe that the public input process was fair, transparent, and that the result ("Option

2") is representative of the feedback provided by the public from those meetings. We further

understand the following:

- There were 4 public input meetings dating back to May 2016
  - These meetings were advertised through direct mail campaigns to nearby residents, posted on social media, neighborhood association pages, and covered by the Lakewood Advocate
  - We feel that adequate notice/coverage was provided by the various groups involved
- "Option 2" was selected by residents who took the time to go to the public input meetings beginning back in 2016
  - 70% (14 of 20) of the tables chose some version of the "Reverse-T" intersection (8 tables chose Option 2, 3 tables chose Option 4, and 3 tables chose Option 5)
  - o 25% (5 of 20) of the tables voted for Option 1
  - "Option 1" was among the 5 aptions presented the first time, but was not selected
- Option 1 would increase the wait time at 3G by 3-4x over Option 2
  - This will result in people cutting down side streets and overfilling neighborhood streets that were not intended to support the level of traffic
- 70% of the morning traffic currently takes Gaston from Garland
  - TxDOT has studied Option 1 and Option 2 and does not anticipate any additional traffic being driven onto Gaston from Garland as a result of Option 2 versus Option 1

We support the decision that has been made by the public and TxDOT through the public input process, which is "Option 2".

Please do not delay thismuch needed enhancement to the 3G intersection any further and continue the process that was selected by local residents during the public input meetings.

Thank you,

Email to TxDOT: Lani. Marshall@txdot.gov

Dear TxDOT,

My name is <u>Differed</u> Diggramand I am a local resident impacted by the decisions made relating to the Gaston/Garland/Grand intersection. I am writing you today to let you know my opinion on the proposed changes at the Garland/Gaston/Grand ("3G") intersection. We would like to inform you of our support of the process (and subsequent result) surrounding the improvement to the 3G intersection. We believe that the public input process was fair, transparent, and that the result ("Option 2") is representative of the feedback provided by the public from those meetings. We further understand the following:

- There were 4 public input meetings dating back to May 2016
  - These meetings were advertised through direct mail campaigns to nearby residents, posted on social media, neighborhood association pages, and covered by the Lakewood Advocate
  - We feel that adequate notice/coverage was provided by the various groups involved
- "Option 2" was selected by residents who took the time to go to the public input meetings beginning back in 2016
  - 70% (14 of 20) of the tables chose some version of the "Reverse-T" intersection (8 tables chose Option 2, 3 tables chose Option 4, and 3 tables chose Option 5)
  - o 25% (5 of 20) of the tables voted for Option 1
  - "Option 1" was among the 5 options presented the first time, but was not selected
- Option 1 would increase the wait time at 3G by 3-4x over Option 2
  - This will result in people cutting down side streets and overfilling neighborhood streets that were not intended to support the level of traffic
- 70% of the morning traffic currently takes Gaston from Garland
  - TxDOT has studied Option 1 and Option 2 and does not anticipate any additional traffic being driven onto Gaston from Garland as a result of Option 2 versus Option 1

We support the decision that has been made by the public and TxDOT through the public input process, which is "Option 2".

Please do not delay thismuch needed enhancement to the 3G intersection any further and continue the process that was selected by local residents during the public input meetings.

Thank you,

Email to TxDOT: Lani.Marshall@txdot.gov

Dolores Dignan

Dear TxDOT,

My name is Shannon O'Brien and I am a local resident impacted by the decisions made relating to the Gaston/Garland/Grand intersection. I am writing you today to let you know my opinion on the proposed changes at the Garland/Gaston/Grand ("3G") intersection. We would like to inform you of our support of the process (and subsequent result) surrounding the improvement to the 3G intersection. We believe that the public input process was fair, transparent, and that the result ("Option 2") is representative of the feedback provided by the public from those meetings. We further understand the following:

- There were 4 public input meetings dating back to May 2016
  - These meetings were advertised through direct mail campaigns to nearby residents, posted on social media, neighborhood association pages, and covered by the Lakewood Advacate
  - We feel that adequate notice/coverage was provided by the various groups involved
- "Option 2" was selected by residents who took the time to go to the public input meetings beginning back in 2016
  - 70% (14 of 20) of the tables chose some version of the "Reverse-T" intersection (8 tables chose Option 2, 3 tables chose Option 4, and 3 tables chose Option 5)
  - o 25% (5 of 20) of the tables voted for Option 1
  - "Option 1" was among the 5 options presented the first time, but was not selected
- Option 1 would increase the wait time at 3G by 3-4x over Option 2
  - This will result in people cutting down side streets and overfilling neighborhood streets that were not intended to support the level of traffic
- 70% of the morning traffic currently takes Gaston from Garland
  - TxDOT has studied Option 1 and Option 2 and does not anticipate any additional traffic being driven onto Gaston from Garland as a result of Option 2 versus Option 1

We support the decision that has been made by the public and TxDOT through the public input process, which is "Option 2".

Please do not delay this much needed enhancement to the 3G intersection any further and continue the process that was selected by local residents during the public input meetings.

Thank you,

Email to TxDOT: Lani.Marshall@txdot.gov

Dear TxDOT,

My name is John E. Wilson and I am a local resident impacted by the decisions made relating to the Gaston/Garland/Grand intersection. I am writing you today to let you know my opinion on the proposed changes at the Garland/Gaston/Grand ("3G") intersection. We would like to inform you of our support of the process (and subsequent result) surrounding the improvement to the 3G intersection. We believe that the public input process was fair, transparent, and that the result ("Option 2") is representative of the feedback provided by the public from those meetings. We further understand the following:

- There were 4 public input meetings dating back to May 2016
  - These meetings were advertised through direct mail campaigns to nearby residents, posted on social media, neighborhood association pages, and covered by the Lakewood Advocate
  - We feel that adequate notice/coverage was provided by the various groups involved
- •"Option 2" was selected by residents who took the time to go to the public input meetings beginning back in 2016
  - •70% (14 of 20) of the tables chose some version of the "Reverse-T" intersection (8 tables chose Option 2, 3 tables chose Option 4, and 3 tables chose Option 5)
  - •25% (5 of 20) of the tables voted for Option 1
  - "Option 1" was among the 5 options presented the first time, but was not selected
- Option 1 would increase the wait time at 3G by 3-4x over Option 2
  - This will result in people cutting down side streets and overfilling neighborhood streets that were not intended to support the level of traffic
- 70% of the morning traffic currently drives to Gaston from Garland
  - TxDOT has studied Option 1 and Option 2 and does not anticipate any additional traffic being driven onto
     Gaston from Garland as a result of Option 2 versus Option 1

We support the decision that has been made by the public and TxDOT through the public input process, which is "Option 2". Please do not delay this much needed enhancement to the 3G intersection any further and continue the process that was selected by local residents during the public input meetings.

Thank you,

yame

Email to TxDOT: Lani.Marshall@txdot.gov

our fler



Proposed Intersection Improvement
State Highway (SH) 78 (Garland Road/East Grand Avenue) at Gaston Avenue
Dallas County, Texas
CSJ: 0009-02-067
November 13, 2018

The Texas Department of Transportation is seeking your comments on the proposed project. All written comments are welcome. All written comments must be postmarked by November 28, 2018.

Please Print MY NAME IS RANDY SHEAR, WE HAVE
LIVED IN OUR HOME &
SINCE 2003 - WE ARE IN OPPOSITION
to THE REVERSET'S CHEME - I WAS
ON THE ITEAM INTERECTION-BUT
FEEL AFTER LAST NIGHT THAT THE
SCHEME 2 15 FLAWED. THE INTERSO
SHOWN IS 120' DEED-THE ENGINEERS100
SAID THEY HAVE NOT STUDIED THE
BAISTING CONDITION (WITH NO TURN
OFF LANE THE 2 LANES/ BARLAND TO.
GASTON) 1500 CARS AT PUSH HOUR (STARBUCK
DRIVE THEN BACKS Up! THEN THE LANGS
WILL BE BLOCKED PEDPLE WILL BE
(Per Texas Transportation Code, §201.811(a)(5)): check each of the following boxes that apply to you:
Uldo business with TxDOT CEST LANE WILL CONFELCT
Di could benefit monetanily from the project or other item about which I am commenting TININ6
The environmental review, consultation, and other actions required by applicable Federal environmental laws for this project are being, or have been, carried-out by TxDOT pursuant to 23 U.S.C. 327 and a Memorandum of
Understanding dated December 16, 2014, and executed by EHWA and TVDOT
PROVE ME WADNE - THANK YOU
Address

Dear TxDOT,

My name is Jennifer O'Brien and I am a local resident impacted by the decisions made relating to the Gaston/Garland/Grand intersection. I am writing you today to let you know my opinion on the proposed changes at the Garland/Gaston/Grand ("3G") intersection. We would like to inform you of our support of the process (and subsequent result) surrounding the improvement to the 3G intersection. We believe that the public input process was fair, transparent, and that the result ("Option 2") is representative of the feedback provided by the public from those meetings. We further understand the following:

- There were 4 public input meetings dating back to May 2016
  - These meetings were advertised through direct mail campaigns to nearby residents, posted on social media, neighborhood association pages, and covered by the Lakewood Advocate
  - o We feel that adequate notice/coverage was provided by the various groups involved
- "Option 2" was selected by residents who took the time to go to the public input meetings beginning back in 2016
  - 70% (14 of 20) of the tables chose some version of the "Reverse-T" intersection (8 tables chose Option 2, 3 tables chose Option 4, and 3 tables chose Option 5)
  - 25% (5 of 20) of the tables voted for Option 1
  - "Option 1" was among the 5 options presented the first time, but was not selected
- Option 1 would increase the wait time at 3G by 3-4x over Option 2
  - This will result in people cutting down side streets and overfilling neighborhood streets that were not intended to support the level of traffic
- 70% of the morning traffic currently takes Gaston from Garland
  - TxDOT has studied Option 1 and Option 2 and does not anticipate any additional traffic being driven onto Gaston from Garland as a result of Option 2 versus Option 1

We support the decision that has been made by the public and TxDOT through the public input process, which is "Option 2".

Please do not delay this much needed enhancement to the 3G intersection any further and continue the process that was selected by local residents during the public input meetings.

Thank you,

Email to TxDOT: Lani.Marshall@txdot.gov

Dear TxDOT,

My name is Linda Fuller and I am a local resident impacted by the decisions made relating to the Gaston/Garland/Grand intersection. I am writing you today to let you know my opinion on the proposed changes at the Garland/Gaston/Grand ("3G") intersection. We would like to inform you of our support of the process (and subsequent result) surrounding the improvement to the 3G intersection. We believe that the public input process was fair, transparent, and that the result ("Option 2") is representative of the feedback provided by the public from those meetings. We further understand the following:

- There were 4 public input meetings dating back to May 2016
  - These meetings were advertised through direct mail campaigns to nearby residents, posted on social media, neighborhood association pages, and covered by the Lakewood Advocate
  - · We feel that adequate notice/coverage was provided by the various groups involved
- •"Option 2" was selected by residents who took the time to go to the public input meetings beginning back in 2016
  - •70% (14 of 20) of the tables chose some version of the "Reverse-T" intersection (8 tables chose Option 2, 3 tables chose Option 4, and 3 tables chose Option 5)
  - •25% (5 of 20) of the tables voted for Option 1
  - "Option 1" was among the 5 options presented the first time, but was not selected
- Option 1 would increase the wait time at 3G by 3-4x over Option 2
  - This will result in people cutting down side streets and overfilling neighborhood streets that were not intended to support the level of traffic
- 70% of the morning traffic currently drives to Gaston from Garland
  - TxDOT has studied Option 1 and Option 2 and does not anticipate any additional traffic being driven onto
     Gaston from Garland as a result of Option 2 versus Option 1

We support the decision that has been made by the public and TxDOT through the public input process, which is "Option 2". Please do not delay this much needed enhancement to the 3G intersection any further and continue the process that was selected by local residents during the public input meetings.

Thank you,

Name

Email to TxDOT: Lani.Marshall@txdot.gov

Linde 3

Dear TxDOT,

My name is <u>Carrie Finley</u> and I am a local resident impacted by the decisions made relating to the Gaston/Garland/Grand intersection. I am writing you today to let you know my opinion on the proposed changes at the Garland/Gaston/Grand ("3G") intersection. We would like to inform you of our support of the process (and subsequent result) surrounding the improvement to the 3G intersection. We believe that the public input process was fair, transparent, and that the result ("Option 2") is representative of the feedback provided by the public from those meetings. We further understand the following:

- There were 4 public input meetings dating back to May 2016
  - These meetings were advertised through arrect mail campaigns to nearby residents, posted on social media, neighborhood association pages, and covered by the Lakewood Advocate
  - · We feel that adequate notice/coverage was provided by the various groups involved
- •"Option 2" was selected by residents who took the time to go to the public input meetings beginning back in 2016
  - •70% (14 of 20) of the tables chose some version of the "Reverse-T" intersection (8 tables chose Option 2, 3 tables chose Option 4, and 3 tables chose Option 5)
  - •25% (5 of 20) of the tables voted for Option 1
  - "Option 1" was among the 5 options presented the first time, but was not selected
- Option 1 would increase the wait time at 3G by 3-4x over Option 2
  - This will result in people cutting down side streets and overfilling neighborhood streets that were not intended to support the level of traffic
- 70% of the morning traffic currently drives to Gaston from Garland
  - TxDOT has studied Option 1 and Option 2 and does not anticipate any additional traffic being driven onto Gaston from Garland as a result of Option 2 versus Option 1

We support the decision that has been made by the public and TxDOT through the public input process, which is "Option 2". Please do not delay this much needed enhancement to the 3G intersection any further and continue the process that was selected by local residents during the public input meetings.

Thank you,

Name

Email to TxDOT: Lani.Marshall@txdot.gov

Dear TxDOT,

My name is Stoppine Lurney and I am a local resident impacted by the decisions made relating to the Gaston/Garland/Grand intersection. I am writing you today to let you know my opinion on the proposed changes at the Garland/Gaston/Grand ("3G") intersection. We would like to inform you of our support of the process (and subsequent result) surrounding the improvement to the 3G intersection. We believe that the public input process was fair, transparent, and that the result ("Option 2") is representative of the feedback provided by the public from those meetings. We further understand the following:

- There were 4 public input meetings dating back to May 2016
  - These meetings were advertised through direct mail campaigns to nearby residents, posted on social media, neighborhood association pages, and covered by the Lakewood Advocate
  - We feel that adequate notice/coverage was provided by the various groups involved
- "Option 2" was selected by residents who took the time to go to the public input meetings beginning back in 2016
  - 70% (14 of 20) of the tables chase some version of the "Reverse-T" intersection (8 tables chose Option 2, 3 tables chose Option 4, and 3 tables chose Option 5)
  - o 25% (5 of 20) of the tables voted for Option 1
  - "Option 1" was among the 5 options presented the first time, but was not selected
- Option 1 would increase the wait time at 3G by 3-4x over Option 2
  - This will result in people cutting down side streets and overfilling neighborhood streets that were not intended to support the level of traffic
- 70% of the morning traffic currently takes Gaston from Garland
  - TxDOT has studied Option 1 and Option 2 and daes not anticipate any additional troffic being driven onto Gaston from Garland as a result of Option 2 versus Option 1

We support the decision that has been made by the public and TxDOT through the public input process, which is "Option 2".

Please do not delay this much needed enhancement to the 3G intersection any further and continue the process that was selected by local residents during the public input meetings.

Thank you,

Email to TxDOT: Lani.Marshall@txdot.gov

shawi 2

11/15/2018 Nextdoor

Stephanie Turney, Lakewood Hills · 2d ago Thank you , Brad.

Problems like this intersection will never be easily fixed and there is no perfect fix. I choose to think that all the people involved are doing their best to find the best solution. Since processes like this often take years, there are some folks who were not here for the beginning and that may be part of the problem. Speaking as someone who has lived two blocks off this intersection, who has watched this part of Dallas change and grow, who has experienced increased and sometimes dangerous diverted traffic for one reason or another, I am thankful that something is about to be done!

For me, the biggest problem is to try to get local drivers and commuters to stop treating Abrams/Gaston and E. Grand/Garland as high speed corridors. I am thankful beyond words for the light at Tucker. It has been scary waiting to cross the street there only to have a car accident right in front of me because a car decided to come full speed around the corner off Garland Road and another vehicle decided to turn left without using a turn signal. It is also scary trying to walk on the sidewalks of Gaston with cars traveling over the speed limit.

The intersection will hopefully be more safe and even before it is done, we can all begin requesting a lowering of the speed limit to reflect the residential nature of these streets. Stephanie

Please don't delay improving this intersection!

Please lower the speed limits as soon as possible!

Thank you!

Dear TxDOT,

My name is Joseph JugGeno de and I am a local resident impacted by the decisions made relating to the Gaston/Garland/Grand intersection. I am writing you today to let you know my opinion on the proposed changes at the Garland/Gaston/Grand ("3G") intersection. We would like to inform you of our support of the process (and subsequent result) surrounding the improvement to the 3G intersection. We believe that the public input process was fair, transparent, and that the result ("Option 2") is representative of the feedback provided by the public from those meetings. We further understand the following:

- There were 4 public input meetings dating back to May 2016
  - These meetings were advertised through direct mail campaigns to nearby residents, posted on social media, neighborhood association pages, and covered by the Lakewood Advocate
  - · We feel that adequate notice/coverage was provided by the various groups involved
- •"Option 2" was selected by residents who took the time to go to the public input meetings beginning back in 2016
  - •70% (14 of 20) of the tables chose some version of the "Reverse-T" intersection (8 tables chose Option 2, 3 tables chose Option 4, and 3 tables chose Option 5)
  - •25% (5 of 20) of the tables voted for Option 1
  - "Option 1" was among the 5 options presented the first time, but was not selected
- Option 1 would increase the wait time at 3G by 3-4x over Option 2
  - This will result in people cutting down side streets and overfilling neighborhood streets that were not intended to support the level of traffic
- 70% of the morning traffic currently drives to Gaston from Garland
  - TxDOT has studied Option 1 and Option 2 and does not anticipate any additional traffic being driven onto
     Gaston from Garland as a result of Option 2 versus Option 1

We support the decision that has been made by the public and TxDOT through the public input process, which is "Option 2" Please do not delay this much needed enhancement to the 3G intersection any further and continue the process that was selected by local residents during the public input meetings.

Thank you,

Email to TxDOT: Lani.Marshall@txdot.gov

Janne L Stroer af



Proposed Intersection Improvement
State Highway (SH) 78 (Barland Road/East Grand Avenue) at Gaston Avenue
Dallas County, Texas
CSJ: 0009-02-067
November 13, 2018

The Texas Department of Transportation is seaking your comments on the proposed project. All written comments are welcome. All written comments must be postmarked by November 28, 2018.

Please Print

I oppose TxDOT's current Option 2 design because it disrupts the current balance of traffic between Gaston and Grand. Specifically, I am opposed to the current plan because:

It can take more than 5 minutes to get in and out of our driveway during the morning and evening.

- Option 2 re-aligns Garland Road directly onto Gaston Avenue, making Gaston the more accessible route and directing a larger proportion of traffic onto it.
- It removes the straight alignment of Garland/Grand and thereby impedes direct access to I-30, South Dallas and Downtown.
- · It forces drivers who wish to remain on Grand and reach I-30 to take a left turn to do so.

City:

- It removes a full lane of traffic from Garland to Grand through the intersection, thereby disproportionally burdening Gaston Avenue.
- . It encourages commercial trucks wishing to reach 1-30 and Downtown to leave SH78 a designated truck
- route and take Gaston Avenue, a smaller roadway that is NOT a truck route. The street already gets blocked during trash pick up times, and can be completely stopped during heavy trash. It can be difficult to sleep at night with the current traffic noise.

Option 2 was selected by 71 individuals who do not represent all of the affected stakeholders and neighborhoods. Option 2 is not a community preferred plan because TxDOT has NOT to considered the impact that this project will have on the surrounding community.

Per Texas Transportation Code, §201.811(a)(5)): check each of the following boxes that apply to you:
I am employed by TxDOT
I do business with TxDOT
I could benefit monetarily from the project or other item about which I am commenting
the environmental review, consultation, and other actions required by applicable Federal environmental laws for this project are being, or have been, carried-out by TxDOT pursuant to 23 U.S.C. 327 and a Memorandum of Inderstanding dated December 16, 2014, and executed by FHWA and TxDOT.  NAME: Richard Metzner
Anapara.



Proposed Intersection Improvement
State Highway (SH) 78 (Garland Road/East Grand Avenue) at Gaston Avenue
Dallas County, Taxas
CSJ: 0009-02-067
November 13, 2018

The Texas Department of Transportation is seeking your comments on the proposed project. All written comments are welcome. All written comments must be postmarked by November 28, 2018.

Please Print

I oppose TxDQT's current Option 2 design because it disrupts the current balance of traffic between Gaston and Grand. Specifically, I am opposed to the current plan because:

- Option 2 re-aligns Garland Road directly onto Gaston Avenue, making Gaston the more accessible route and directing a larger proportion of traffic onto it.
- It removes the straight alignment of Garland/Grand and thereby impedes direct access to I-30, South Dallas and Downtown.
- . It forces drivers who wish to remain on Grand and reach I-30 to take a left turn to do so.
- It removes a full lane of traffic from Garland to Grand through the intersection, thereby disproportionally burdening Gaston Avenue.
- It encourages commercial trucks wishing to reach I-30 and Downtown to leave SH78 a designated truck route – and take Gaston Avenue, a smaller roadway that is NOT a truck route.

Option 2 was selected by 71 individuals who do not represent all of the affected stakeholders and neighborhoods. Option 2 is not a community preferred plan because TxDOT has NOT to considered the impact that this project will have on the surrounding community.

(Per Texas Transportation Code, §201.811(a)(5)); check each of the following boxes that apply to you:
☐ I am employed by TxDOT
☐ I do business with TxDOT
☐ I could benefit monetarily from the project or other item about which I am commenting
The equirenmental review consultation and other actions required by applicable Federal equirenmental

The environmental review, consultation, and other actions required by applicable Federal environmental laws for this project, are being, or have been, carried-out by TxDOT pursuant to 23 U.S.C. 327 and a Memorandum of Understanding dated December 16, 2014, and executed by FHWA and TxDOT.

NAME:	MAYK SAPITSKY	
ADDRESS		
7.00		
CITY		

Dear TxDOT,

My name is Allin Arct and I am a local resident impacted by the decisions made relating to the Gaston/Garland/Grand intersection. I am writing you today to let you know my opinion on the proposed changes at the Garland/Gaston/Grand ("3G") intersection. We would like to inform you of our support of the process (and subsequent result) surrounding the improvement to the 3G intersection. We believe that the public input process was fair, transparent, and that the result ("Option 2") is representative of the feedback provided by the public from those meetings. We further understand the following:

- There were 4 public input meetings dating back to May 2016
  - These meetings were advertised through direct mail campaigns to nearby residents, posted on social media, neighborhood association pages, and covered by the Lokewood Advocate
  - We feel that adequate notice/coverage was provided by the various groups involved
- "Option 2" was selected by residents who took the time to go to the public input meetings beginning back in 2016
  - 70% (14 of 20) of the tables chose same version of the "Reverse-T" intersection (8 tables chose Option 2, 3 tables chase Option 4, and 3 tables chose Option 5)
  - o 25% (5 of 20) of the tables voted for Option 1
  - "Option 1" was among the 5 options presented the first time, but was not selected
- Option 1 would increase the wait time at 3G by 3-4x over Option 2
  - This will result in people cutting down side streets and overfilling neighborhood streets that were not intended to support the level of traffic
- 70% of the morning traffic currently takes Gaston from Garland
  - TxDOT has studied Option 1 and Option 2 and does not anticipate any additional traffic being driven anta Gaston from Garland as a result of Option 2 versus Option 1

We support the decision that has been made by the public and TxDOT through the public input process, which is "Option 2".

Please do not delay this much needed enhancement to the 3G intersection any further and continue the process that was selected by local residents during the public input meetings.

Thank you,

Email to TxDOT: Lani.Marshall@txdot.gov

Dear TxDOT,

My name is Perry (avenue) and I am a local resident impacted by the decisions made relating to the Gaston/Garland/Grand intersection. I am writing you today to let you know my opinion on the proposed changes at the Garland/Gaston/Grand ("3G") intersection. We would like to inform you of our support of the process (and subsequent result) surrounding the improvement to the 3G intersection. We believe that the public input process was fair, transparent, and that the result ("Option 2") is representative of the feedback provided by the public from those meetings. We further understand the following:

- There were 4 public input meetings dating back to May 2016
  - These meetings were advertised through direct moil campaigns to nearby residents, posted on social media, neighborhood association pages, and covered by the Lakewood Advocate
  - We feel that adequate notice/coverage was provided by the various groups involved
- "Option 2" was selected by residents who took the time to go to the public input meetings beginning back in 2016
  - 70% (14 of 20) of the tables chose some version of the "Reverse-T" intersection (8 tables chose Option 2, 3 tables chose Option 4, and 3 tables chose Option 5)
  - o 25% (5 of 20) of the tables vated for Option 1
  - "Option 1" was among the 5 options presented the first time, but was not selected
- Option 1 would increase the wait time at 3G by 3-4x over Option 2
  - This will result in people cutting down side streets and overfilling neighborhood streets that were not intended to support the level of traffic
- 70% of the morning traffic currently takes Gaston from Garland
  - TxDOT has studied Option 1 and Option 2 and does not anticipate any additional troffic being driven onto Gaston from Garland as a result of Option 2 versus Option 1

# We support the decision that has been made by the public and TxDOT through the public input process, which is "Option 2".

Please do not delay this much needed enhancement to the 3G intersection any further and continue the process that was selected by local residents during the public input meetings.

Also, I don't want to have to bury my kids behind a "pet senetary,"

Thank you,

Email to TxDOT: Lani.Marshall@txdot.gov



Proposed Intersection Improvement
State Highway (SH) 78 (Garland Road/East Grand Avenue) at Gaston Avenue
Dallas County, Texas
CSJ: 0009-02-067
November 13, 2018

The Texas Department of Transportation is seeking your comments on the proposed project. All written comments are welcome. All written comments must be postmarked by November 28, 2018.

Please Print

I oppose TxDOT's current Option 2 design because it disrupts the current belance of traffic between Gaston and Grand. Specifically, I am opposed to the current plan because:

- Option 2 re-aligns Gariand Road directly onto Gaston Avenue, making Gaston the more accessible route and directing a larger proportion of traffic onto it.
- It removes the straight alignment of Garland/Grand and thereby impedes direct access to I-30, South Dallas and Downtown.
- It forces drivers who wish to remain on Grand and reach I-30 to take a left turn to do so.
- it removes a full lane of traffic from Garland to Grand through the intersection, thereby disproportionally burdening Gaston Avenue.
- It encourages commercial trucks wishing to reach I-30 and Downtown to leave SH78 a designated truck route – and take Gaston Avenue, a smaller roadway that is NOT a truck route.

Option 2 was selected by 71 Individuals who do not represent all of the affected stakeholders and neighborhoods. Option 2 is not a community preferred plan because TxDOT has NOT to considered the impact that this project will have on the surrounding community.

(Per Texas Transportation Code, §201.811(a)(5)): check each of the following boxes that apply to you:
☐ I am employed by TxDOT
☐ I do business with TxDOT
☐ I could benefit monetarity from the project or other Item about which I am commenting
The environmental review, consultation, and other actions required by applicable Federal environmental laws for the project are being, or have been, carried-out by TxDOT pursuant to 23 U.S.C. 327 and a Memorandum of
Understanding dated December 16, 2014, and executed by FHWA and TxDOT.

NAME: AUSTIN IN-FOGETHO
ADDRESS:



Proposed Intersection Improvement
State Highway (SH) 78 (Garland Road/East Grand Avenue) at Gaston Avenue
Dallas County, Texas
CSJ: 0009-02-067
November 13, 2018

The Texas Department of Transportation is seeking your comments on the proposed project. All written comments are welcome. All written comments must be postmarked by November 28, 2018.

Please Print (Per Texas Transportation Code, §201.811(a)(5)): check each of the following boxes that apply to you: ☐ I am employed by TxDOT ☐ I do business with TxDOT I could benefit monetarily from the project or other item about which I am commenting The environmental review, consultation, and other actions required by applicable Federal environmental laws for this project are being, or have been, carried-out by TxDOT pursuant to 23 U.S.C. 327 and a Memorandum of Understanding dated December 16, 2014, and executed by FHWA and TxDOT. NAME: **ADDRESS** 

CITY



Proposed Intersection Improvement
State Highway (SH) 78 (Gariand Road/East Grand Avenue) at Gaston Avenue
Dallas County, Texas
CSJ: 0009-02-067
November 13, 2018

The Texas Department of Transportation is seeking your comments on the proposed project. All written comments are welcome. All written comments must be postmarked by November 28, 2018.

The environmental review, consultation, and other actions required by applicable Federal environmental laws for this project are being, or have been, carried-out by TxDOT pursuant to 23 U.S.C. 327 and a Memorandum of Understanding dated December 16, 2014, and executed by FHWA and TxDOT.

NAME:	Joel Nelson	
ADDRESS		
CITY		



Proposed Intersection Improvement
State Highway (SH) 78 (Garland Road/East Grand Avenue) at Gaston Avenue
Dallas County, Texas
CSJ: 0009-02-067
November 13, 2018

The Texas Department of Transportation is seeking your comments on the proposed project. All written comments are welcome.

All written comments must be postmarked by November 28, 2018.

Please Print

After hearing pros + cons for Option 2,
I am in favor of it. I think that it would
be best all around.
(Per Texas Transportation Code, §201.811(a)(5)): check each of the following boxes that apply to you: ☐ I am employed by TxDOT ☐ I do business with TxDOT ☐ I could be refit monetarily from the project or other item about which I am commenting
□ I could benefit monetarily from the project or other item about which I am commenting  The environmental review, consultation, and other actions required by applicable Federal environmental laws for this project are being, or have been, carried-out by TxDOT pursuant to 23 U.S.C. 327 and a Memorandum of Understanding dated December 16, 2014, and executed by FHWA and TxDOT.
NAME: Douglas Gilpin
Address:



Proposed Intersection Improvement
State Highway (SH) 78 (Garland Road/East Grand Avenue) at Gaston Avenue
Dallas County, Texas
CSJ: 0009-02-067
November 13, 2018

Please Print I oppose option 2 cutil a study is done on how this may affect traffic in lakewood Hills, especially on La Vizta. Also there are tong of accidents at Goston and West shore and more traffic on Graston will make that intersection worse.
(Per Texas Transportation Code, §201.811(a)(5)): check each of the following boxes that apply to you:  I am employed by TxDOT
☐ I do business with TxDOT
☐ I could benefit monetarily from the project or other item about which I am commenting
The environmental review, consultation, and other actions required by applicable Federal environmental laws for this project are being, or have been, carried-out by TxDOT pursuant to 23 U.S.C. 327 and a Memorandum of Understanding dated December 16, 2014, and executed by FHWA and TxDOT.
NAME: Steve Yoost
Address



Proposed Intersection Improvement
State Highway (SH) 78 (Garland Road/East Grand Avenue) at Gaston Avenue
Dallas County, Texas
CSJ: 0009-02-067
November 13, 2018

Please Print I parage Option 2 until a study
as traffic didibilities is done There is
on trattic distribution is done. There is
a bready too much traffic on through Lakewood
Hills on La Vista / Coronado ICasa Loma and
Option 2 has the potential to increase
that as well as tiaston having tons
of me accidents and Ontim a ideressin
of an acceptance
J. Dans
(Per Toyon Transportation Code, 5201 911/a)/5)); shock each of the following boyon that apply to your
(Per Texas Transportation Code, §201.811(a)(5)): check each of the following boxes that apply to you:
☐ I am employed by TxDOT ☐ I do business with TxDOT
□ I could benefit monetarily from the project or other item about which I am commenting
a result serient monetality from the project of other item about which rain commenting
The environmental review, consultation, and other actions required by applicable Federal environmental laws for this
project are being, or have been, carried-out by TxDOT pursuant to 23 U.S.C. 327 and a Memorandum of Understanding dated December 16, 2014, and executed by FHWA and TxDOT.
NAME: Many 460st
Address:
CITY:



Please Print

with the terrible backup of tradic That
occurs from Winiterd to past the San
Raphael light. The road between
San Raphael + Gaston must be widered to
accommodate FOUR LANES. Two for
continuing on to East Grant and two to turn
on Gaston, Unless this is done NOTHING WILL
IMPROVE. The dedicated lane turning Right
to E. Grand from Gaston must be changed to
be both one gring to Garland Rd. as well,
as right turn to East Brand. All improvements
beyond Port are just to help businesses - NOT SAFET
15 people are in crosswalks theree
(Per Texas Transportation Code, §201.811(a)(5)): check each of the following boxes that apply to you:
I am employed by TxDOT  I do business with TxDOT  Line to the year of the year.
1 11 61 (01 1100)
I could benefit monetarily from the project or other item about which I am commenting
The environmental review, consultation, and other actions required by applicable Federal environmental laws for this
project are being, or have been, carried-out by TxDOT pursuant to 23 U.S.C. 327 and a Memorandum of
Understanding dated December 16, 2014, and executed by FHWA and TxDOT.
NAME: Valevice Limond
ADDRESS



Proposed Intersection Improvement
State Highway (SH) 78 (Garland Road/East Grand Avenue) at Gaston Avenue
Dallas County, Texas
CSJ: 0009-02-067
November 13, 2018

Please Print
I am in Favor & OPTION 2 , while
has already beds blacked! This
project should not be delayed because
a new scale who chose to live on a
way, pour-lane uty street don't
want trappic on their etreet which
las clusys been busy.
(Per Texas Transportation Code, §201.811(a)(5)): check each of the following boxes that apply to you:
☐ I am employed by TxDOT
☐ I do business with TxDOT ☐ I could benefit monetarily from the project or other item about which I am commenting
The environmental review, consultation, and other actions required by applicable Federal environmental laws for
project are being, or have been, carried-out by TxDOT pursuant to 23 U.S.C. 327 and a Memorandu Understanding dated December 16, 2014, and executed by FHWA and TxDOT.
NAME: Jamie Johnson
Address:
CITY:



Proposed Intersection Improvement
State Highway (SH) 78 (Garland Road/East Grand Avenue) at Gaston Avenue
Dallas County, Texas
CSJ: 0009-02-067
November 13, 2018

The Texas Department of Transportation is seeking your comments on the proposed project. All written comments are welcome. All written comments must be postmarked by November 28, 2018.

Please Print (Per Texas Transportation Code, §201.811(a)(5)): check each of the following boxes that apply to you: ☐ I am employed by TxDOT ☐ I do business with TxDOT ☐ I could benefit monetarily from the project or other item about which I am commenting The environmental review, consultation, and other actions required by applicable Federal environmental laws for this project are being, or have been, carried-out by TxDOT jursuant to 23 U.S.C. 327 and a Memorandum of Understanding dated December 16, 2014, and executed by FHWA and TxDOT. NAME: ADDRESS:

CITY:



Proposed Intersection Improvement
State Highway (SH) 78 (Garland Road/East Grand Avenue) at Gaston Avenue
Dallas County, Texas
CSJ: 0009-02-067
November 13, 2018

The Texas Department of Transportation is seeking your comments on the proposed project. All written comments are welcome. All written comments must be postmarked by November 28, 2018.

Disease Driet
No one has come to my home on Gaston and talked with me. I have lived
on Gaston for 23 is we bought abouse noone wanted and fixed it up. I've
had loads of traffic every morning and every afternoon. Sometimes in fact
quite often I can't hun on Gaston. We've had for many wrestes due to
the state of the s
speeding, speeding and bud weather and cars and night rough our ward
Unacceptable, the police have stopped lats of speeders at 50,60, + even to
moh, anacceptable, who wants that in their font yard? No one,
We teel were heing suchfield. Traffic can flow down Peak, Grund to
Interstate to down town instead of making Gasten asportcut to down-
town. The intersection can be managed with slow and steady
traffic lights and proper turn tunes not tanes like an on-rump,
Please listen to Jus neighbor. Que home life is at stake.
(Per Texas Transportation Code, §201.811(a)(5)): check each of the following boxes that apply to you:
□ I am employed by TxDOT
☐ I do business with TxDOT
☐ I could benefit monetarily from the project or other Item about which I am commenting
The environmental review, consultation, and other actions required by applicable Federal environmental laws for this project are being, or have been, carried-out by TxDOT pursuant to 23 U.S.C. 327 and a Memorandum of Understanding dated December 16, 2014, and executed by FHWA and FxDOT.
NAMES Hely Milming

ADDRESS:



Proposed Intersection Improvement
State Highway (SH) 78 (Garland Road/East Grand Avenue) at Gaston Avenue
Dallas County, Texas
CSJ: 0009-02-067
November 13, 2018

The Texas Department of Transportation is seeking your comments on the proposed project. All written comments are welcome. All written comments must be postmarked by November 28, 2018.

Please Print I support a redesign of this intersection
But do not understand why the city 1sit also
involved an incorporating plans for "complete streets"
wa on and ground fastow. It makes no sense to
Funnel traffic into this area, which is in antradiction
to city efforts to improve Neighborhood quality of life.
specific to option #2 I object based on the
to lowing;
1) It Irealians Garland Road (St Hwy 78) outo Gaston,
putting there traffic on Egston Real.
1) It removes the straight alignment of failquil
turough the intersected, ultimately to US 30 - the
preferred route to Down town.
(Per Texas Transportation Code, §201.811(a)(5)); check each of the following boxes that apply to you:
☐ ! am employed by TxDOT
☐ I do business with TxDOT
☐ I could benefit monetarily from the project or other item about which I am commenting
The environmental review, consultation, and other actions required by applicable Federal environmental laws for this project are being, or have been, carried-out by TxDOT pursuant to 23 U.S.C. 327 and a Memorandum of Understanding dated December 16, 2014, and executed by FHWA and TxDOT.

NAME: Steve Putnam

ADDRESS:

CITY:

- (3) It removes a lane of traffic from barland

  to Grand, puting more emphasis on baston traffic

  (4) All of this applies to commercial vehicles,

  which are more tikely to choose baston as
  - their route down town.



Proposed Intersection Improvement
State Highway (SH) 78 (Garland Road/East Grand Avenue) at Gaston Avenue
Dallas County, Texas
CSJ: 0009-02-067
November 13, 2018

The Texas Department of Transportation is seeking your comments on the proposed project. All written comments are welcome. All written comments must be postmarked by November 28, 2018.

Please Print		
Please Add My same to		
the list in SUPPORT OF		
DATINA 2.		
THANLES.		
(Per Texas Transportation Code, §201.811(a)(5)): check each of the following boxes that apply to you:		
☐ I am employed by TxDOT		
☐ I do business with TxDOT ☐ I could benefit monetarily from the project or other item about which I am commenting		
The environmental review, consultation, and other actions required by applicable Federal environmental laws for this project are being, or have been, carried-out by TxDOT pursuant to 23 U.S.C. 327 and a Memorandum of Understanding dated December 16, 2014, and executed by FHWA and TxDOT.		
NAME: COLE RAMEY		

ADDRESS:

CITY:



Proposed Intersection Improvement
State Highway (SH) 78 (Garland Road/East Grand Avenue) at Gaston Avenue
Dallas County, Texas
CSJ: 0009-02-067
November 13, 2018

The Texas Department of Transportation is seeking your comments on the proposed project. All written comments are welcome. All written comments must be postmerked by Nevember 28, 2018.

Please Print

l oppose TxDOT's current Option 2 design because it disrupts the current belance of traffic between Gaston and Grand. Specifically, I am opposed to the current plan because:

- Option 2 re-aligns Garland Road directly onto Gaston Avenue, making Gaston the more accessible route and directing a larger proportion of traffic onto it.
- It removes the straight alignment of Garland/Grand and thereby impedes direct access to I-30, South Dallas and Downtown.
- It forces drivers who wish to remain on Grand and reach I-30 to take a left turn to do so.
- It removes a full lane of traffic from Garland to Grand through the intersection, thereby disproportionally burdening Gaston Avenue.
- It encourages commercial trucks wishing to reach i-30 and Downtown to leave SH78 -- a designated truck route -- and take Gaston Avenue, a smaller roadway that is NOT a truck route.

Option 2 was selected by 71 individuals who do not represent all of the affected stakeholders and neighborhoods. Option 2 is not a community preferred plan because TxDQT has NQT to considered the impact that this project will have on the surrounding community.

(Per Texas Transportation Code, §201.811(a)	(5)); check each of the following boxes that apply to you:
☐ I am employed by TxDOT	
☐ I do business with TxDOT	
i could benefit monetarily from the project of	or other item about which I am commenting
The environmental review, consultation, and opposed are being, or have been, carried-out of the control of the	other actions required by applicable Federal environmental laws for this ut by TxDOT pursuant to 23 U.S.C. 327 and a Memorandum of dexectled by FHWA and TxDOT.



Proposed Intersection Improvement
State Highway (SH) 78 (Garland Road/East Grand Avenue) at Gaston Avenue
Dallas County, Taxas
CSJ: 0009-02-067
November 13, 2018

The Texas Department of Transportation is seeking your comments on the proposed project. All written comments are welcome. All written comments must be postmarked by November 28, 2018.

Please Print

t oppose TxDOTs current Option 2 design because it disrupts the current belance of traffic between Gaston and Grand. Specifically, I am opposed to the current plan because:

- Option 2 re-aligns Gariand Road directly onto Gaston Avenue, making Gaston the more accessible route and directing a larger proportion of traffic onto it.
- It removes the straight alignment of Garland/Grand and thereby impedes direct access to 1-30, South Dalias
  and Downtown.
- It forces drivers who wish to remain on Grand and reach i-30 to take a jeft turn to do so.
- It removes a full tane of truffic from Garland to Grand through the intersection, thereby disproportionally burdening Gaston Avenue.
- It encourages commercial trucks wishing to reach I-30 and Downtown to leave SH78 a designated truck route and take Gaston Avenue, a smaller roadway that is NOT a truck route.

Option 2 was selected by 71 individuals who do not represent all of the affected stakeholders and neighborhoods. Option 2 is not a community preferred plan because TxDOT has NOT to considered the impact that this project will have on the surrounding community.

this project will have on the surrounding community.	
(Per Texas Transportation Code, §201.811(a)(5)); check each of the following boxes that apply to you:	
☐ I am employed by TxDOY	
☐ (do business with TxDOT	
☐ I could benefit monetarily from the project or other item about which I am commenting	
The environmental review, consultation, and other actions required by applicable Federal environmental laws for the project are being, or have been, carried-out by TxDOT pursuant to 23 U.S.C. 327 and a Memorandum Understanding dated December 16, 2014, and executed by FHWA and TxDOT.	

ADDRESS:

CITY:

Dear TxDOT,

My name is Fortest Blaylock and I am a local resident impacted by the decisions made relating to the Gaston/Garland/Grand intersection. I am writing you today to let you know my opinion on the proposed changes at the Garland/Gaston/Grand ("3G") intersection. We would like to inform you of our support of the process (and subsequent result) surrounding the improvement to the 3G intersection. We believe that the public input process was fair, transparent, and that the result ("Option 2") is representative of the feedback provided by the public from those meetings. We further understand the following:

# There were 4 public input meetings dating back to May 2016

- These meetings were advertised through direct mail campaigns to nearby residents, posted on social media, neighborhood association pages, and covered by the Lakewood Advocate
- We feel that adequate notice/coverage was provided by the various groups involved

# "Option 2" was selected by residents who took the time to go to the public input meetings beginning back in 2016

- o 70% (14 of 20) of the tables chose some version of the "Reverse-T" intersection (8 tables chose Option 2, 3 tables chose Option 4, and 3 tables chose Option 5)
- o 25% (5 of 20) of the tobles voted for Option 1
- "Option 1" was among the 5 options presented the first time, but was not selected

#### Option 1 would increase the wait time at 3G by 3-4x over Option 2

 This will result in people cutting down side streets and overfilling neighborhood streets that were not intended to support the level of traffic

#### 70% of the morning traffic currently takes Gaston from Garland

 TxDOT has studied Option 1 and Option 2 and does not anticipate any additional traffic being driven onto Gaston from Garland as a result of Option 2 versus Option 1

# We support the decision that hos been made by the public and TxDOT through the public input process, which is "Option 2".

Please do not delay this much needed enhancement to the 3G intersection any further and continue the process that was selected by local residents during the public input meetings.

Thank you,

Email to TxDOT: Lani.Marshall@txdot.gov

Dear TxDOT,

My name is Signor and I am a local resident impacted by the decisions made relating to the Gaston/Garland/Grand intersection. I am writing you today to let you know my opinion on the proposed changes at the Garland/Gaston/Grand ("3G") intersection. We would like to inform you of our support of the process (and subsequent result) surrounding the improvement to the 3G intersection. We believe that the public input process was fair, transparent, and that the result ("Option 2") is representative of the feedback provided by the public from those meetings. We further understand the following:

# There were 4 public input meetings dating back to May 2016

- o These meetings were advertised through direct mail campaigns to nearby residents, posted on social media, neighborhoad association pages, and covered by the Lakewood Advocate
- We feel that adequate notice/coverage was provided by the various groups involved

# "Option 2" was selected by residents who took the time to go to the public input meetings beginning back in 2016

- o 70% (14 of 20) of the tables chose some version of the "Reverse-T" intersection (8 tables chose Option 2, 3 tables chose Option 4, and 3 tables chose Option 5)
- 25% (5 of 20) of the tables vated for Option 1
- "Option 1" was among the 5 options presented the first time, but was not selected

#### Option 1 would increase the wait time at 3G by 3-4x over Option 2

 This will result in people cutting down side streets and overfilling neighborhood streets that were not intended to support the level of traffic

#### 70% of the morning traffic currently takes Gaston from Garland

 TxDOT has studied Option 1 and Option 2 and does not anticipate any additional traffic being driven onto Gaston from Garland as a result of Option 2 versus Option 1

# We suppart the decision that has been made by the public and TxDOT through the public input process, which is "Option 2".

Please do not delay this much needed enhancement to the 3G intersection any further and continue the process that was selected by local residents during the public input meetings.

Thank you,

Email to TxDOT: Lani.Marshall@txdot.gov

# Garland/Gaston/East Grand Intersection Option 2

Dear TxDOT,

My name is \_\_\_\_\_ and I am a local resident impacted by the decisions made relating to the Gaston/Garland/Grand intersection. I am writing you today to let you know my opinion on the proposed changes at the Garland/Gaston/Grand ("3G") intersection. We would like to inform you of our support of the process (and subsequent result) surrounding the improvement to the 3G intersection. We believe that the public input process was fair, transparent, and that the result ("Option 2") is representative of the feedback provided by the public from those meetings. We further understand the following:

# • There were 4 public input meetings dating back to May 2016

- These meetings were advertised through direct mail campaigns to nearby residents, posted on social media, neighborhood association pages, and covered by the Lakewood Advocate
- We feel that adequate notice/coverage was provided by the various groups involved

# •"Option 2" was selected by residents who took the time to go to the public input meetings beginning back in 2016

- •70% (14 of 20) of the tables chose some version of the "Reverse-T" intersection (8 tables chose Option 2, 3 tables chose Option 4, and 3 tables chose Option 5)
- •25% (5 of 20) of the tables voted for Option 1
- "Option 1" was among the 5 options presented the first time, but was not selected

#### Option 1 would increase the wait time at 3G by 3-4x over Option 2

• This will result in people cutting down side streets and overfilling neighborhood streets that were not intended to support the level of traffic

# 70% of the morning traffic currently drives to Gaston from Garland

• TxDOT has studied Option 1 and Option 2 and does not anticipate any additional traffic being driven onto Gaston from Garland as a result of Option 2 versus Option 1

We support the decision that has been made by the public and TxDOT through the public input process, which is "Option 2". Please do not delay this much needed enhancement to the 3G intersection any further and continue the process that was selected by local residents during the public input meetings.

Thank you,

Email to TxDOT: Lani.Marshall@txdot.gov

Dregg Swing Juli Dwing

Dear TxDOT,

My name is Kevin Felton and I am a local resident impacted by the decisions made relating to the Gaston/Garland/Grand intersection. I am writing you today to let you know my opinion on the proposed changes at the Garland/Gaston/Grand ("3G") intersection. We would like to inform you of our support of the process (and subsequent result) surrounding the improvement to the 3G intersection. We believe that the public input process was fair, transparent, and that the result ("Option 2") is representative of the feedback provided by the public from those meetings. We further understand the following:

- There were 4 public input meetings dating back to May 2016
  - o These meetings were advertised through direct mail campaigns to nearby residents, posted on social media, neighborhoad association pages, and covered by the Lakewood Advocate
  - We feel that adequate notice/coverage was provided by the various groups involved
- "Option 2" was selected by residents who took the time to go to the public input meetings beginning back in 2016
  - o 70% (14 of 20) of the tables chose some version of the "Reverse-T" intersection (8 tables chose Option 2, 3 tables chose Option 4, and 3 tables chose Option 5)
  - o 25% (5 of 20) of the tables voted for Option 1
  - o "Option 1" was among the 5 options presented the first time, but was not selected
- Option 1 would increase the wait time at 3G by 3-4x over Option 2
  - This will result in people cutting down side streets and overfilling neighborhood streets that were not intended to support the level of traffic
- 70% of the morning traffic currently takes Gaston from Garland
  - TxDOT has studied Option 1 and Option 2 and does not anticipate any additional traffic being driven onto Gaston from Garland os a result of Option 2 versus Option 1

We support the decision that has been made by the public and TxDOT through the public input pracess, which is "Option 2".

Please do not delay this much needed enhancement to the 3G intersection any further and continue the process that was selected by local residents during the public input meetings.

Thank you.

Kevin Felton

Email to TxDOT: Lani.Marshall@txdot.gov

4-

# Garland/Gaston/East Grand Intersection Option 2

Dear TxDOT,

# There were 4 public input meetings dating back to May 2016

- These meetings were advertised through direct mail campaigns to nearby residents, posted on social media, neighborhood association pages, and covered by the Lakewood Advocate
- We feel that adequate notice/coverage was provided by the various groups involved

# •"Option 2" was selected by residents who took the time to go to the public input meetings beginning back in 2016

- •70% (14 of 20) of the tables chose some version of the "Reverse-T" intersection (8 tables chose Option 2, 3 tables chose Option 4, and 3 tables chose Option 5)
- •25% (5 of 20) of the tables voted for Option 1
- "Option 1" was among the 5 options presented the first time, but was not selected

# Option 1 would increase the wait time at 3G by 3-4x over Option 2

- This will result in people cutting down side streets and overfilling neighborhood streets that were not intended to support the level of traffic
- 70% of the morning traffic currently drives to Gaston from Garland
  - TxDOT has studied Option 1 and Option 2 and does not anticipate any additional traffic being driven onto
     Gaston from Garland as a result of Option 2 versus Option 1

We support the decision that has been made by the public and TxDO'l' through the public input process, which is "Option 2". Please do not delay this much needed enhancement to the 3G intersection any further and continue the process that was selected by local residents during the public input meetings.

Thank	you,
-------	------

Name

Email to TxDOT: Lani, Marshall@txdot.gov

Dear TxDOT,

My name is Alyson Cobb and 1 am a local resident impacted by the decisions made relating to the Gaston/Garland/Grand intersection. 1 am writing you today to let you know my opinion on the proposed changes at the Garland/Gaston/Grand ("3G") intersection. We would like to inform you of our support of the process (and subsequent result) surrounding the improvement to the 3G intersection. We believe that the public input process was fair, transparent, and that the result ("Option 2") is representative of the feedback provided by the public from those meetings. We further understand the following:

## There were 4 public input meetings dating back to May 2016

- These meetings were advertised through direct mail campaigns to nearby residents, posted on social media, neighbarhood association pages, and covered by the Lakewood Advocate
- We feel that adequate notice/coverage was provided by the various groups involved
- "Option 2" was selected by residents who took the time to go to the public input meetings beginning back in 2016
  - o 70% (14 of 20) of the tables chose some version of the "Reverse-T" intersection (8 tables chose Option 2, 3 tables chose Option 4, and 3 tables chose Option 5)
  - o 25% (5 of 20) of the tables voted for Option 1
  - "Option 1" was among the 5 options presented the first time, but was not selected
- Option 1 would increase the wait time at 3G by 3-4x over Option 2
  - o This will result in people cutting down side streets and overfilling neighborhood streets that were not intended to support the level of traffic
- 70% of the morning traffic currently takes Gaston from Garland
  - TxDOT has studied Option 1 and Option 2 and does not anticipate any odditional traffic being driven onto Gaston from Garland as a result of Option 2 versus Option 1

We support the decision that has been made by the public and TxDOT through the public input process, which is "Option 2".

Please do not delay this much needed enhancement to the 3G intersection any further and continue the process that was selected by local residents during the public input meetings.

Thank you,

Email to TxDOT: Lani.Marshall@txdot.gov

Dear TxDOT,

My name is Mark Cobb and I am a local resident impacted by the decisions made relating to the Gaston/Garland/Grand intersection. I am writing you today to let you know my opinion on the proposed changes at the Garland/Gaston/Grand ("3G") intersection. We would like to inform you of our support of the process (and subsequent result) surrounding the improvement to the 3G intersection. We believe that the public input process was fair, transparent, and that the result ("Option 2") is representative of the feedback provided by the public from those meetings. We further understand the following:

## There were 4 public input meetings dating back to May 2016

- These meetings were advertised through direct mail campaigns to nearby residents, posted on social media, neighborhood association pages, and covered by the Lakewood Advocate
- We feel that adequate natice/coverage was provided by the various graups involved

# "Option 2" was selected by residents who took the time to go to the public input meetings beginning back in 2016

- 70% (14 of 20) of the tables chose some version of the "Reverse-T" intersection (8 tobles chose Option 2, 3 tables chose Option 4, and 3 tables chose Option 5)
- o 25% (5 of 20) of the tables voted for Option 1
- "Option 1" was among the 5 options presented the first time, but was not selected

## Option 1 would increase the wait time at 3G by 3-4x over Option 2

 This will result in people cutting down side streets and overfilling neighborhood streets that were not intended to support the level of traffic

## 70% of the morning traffic currently takes Gaston from Garland

 TxDOT has studied Option 1 and Option 2 and does not anticipate any additional traffic being driven onto Gaston from Garland as a result of Option 2 versus Option 1

# We support the decision that has been made by the public and TxDOT through the public input process, which is "Option 2".

Please do not delay this much needed enhancement to the 3G intersection any further and continue the process that was selected by local residents during the public input meetings.

Thank you,

Email to TxDOT: Lani.Marshall@txdot.gov

North Oall

Assemblage of folding fans, postcards, ESALLAS TX 750
and nistoric flags designed by Kit Hinrich Property of the Control of th

Dear TxDOT.

INFOREST HILLS

My name is Donna Dwanson and I am a local resident/impacted by the decisions made relating to the Gaston/Garland/Grand intersection. I am writing you today to let you know my opinion on the proposed changes at the Garland/Gaston/Grand ("3G") intersection. We would like to inform you of our support of the process (and subsequent result) surrounding the improvement to the 3G intersection. We believe that the public input process was fair, transparent, and that the result ("Option 2") is representative of the feedback provided by the public from those meetings. We further understand the following:

- There were 4 public input meetings dating back to May 2016
  - These meetings were advertised through direct mail campaigns to nearby residents, posted on social media, neighborhood association pages, and covered by the Lakewood Advocate
  - We feel that adequate notice/coverage was provided by the various groups involved
- "Option 2" was selected by residents who took the time to go to the public input meetings beginning back in 2016
  - 70% (14 of 20) of the tables chose some version af the "Reverse-T" intersection (8 tables chose Option 2, 3 tables chose Option 4, and 3 tables chose Option 5)
  - 25% (5 of 20) of the tables voted for Option 1
  - "Option 1" was among the 5 options presented the first time, but was not selected
- Option 1 would increase the wait time at 3G by 3-4x over Option 2
  - This will result in people cutting down side streets and overfilling neighborhood streets that were not intended to support the level of traffic
- 70% of the morning traffic currently takes Gaston from Garland
  - TxDOT has studied Option 1 and Option 2 and does not anticipate any additional traffic being driven onto Gaston from Garlond as a result of Option 2 versus Option 1

We support the decision that has been made by the <u>public and TxDOT through</u> the public input process, which is "Option 2".

Please do not delay this much needed enhancement to the 3G Intersection any further and continue the process that was selected by local residents during the public input meetings. We have 3 drivERS in our family and All 3

will be impacted.

Thankyou!

Inkyou, thankyou!

Swanson

Email to TxDOT: Lani.Marshall@txdot.gov

My name is \_\_\_\_\_\_ and I am a local resident impacted by the decisions made relating to the Gaston/Garland/Grand intersection. I am writing you today to let you know my opinion on the proposed changes at the Garland/Gaston/Grand ("3G") intersection. We would like to inform you of our support of the process (and subsequent result) surrounding the improvement to the 3G intersection. We believe that the public input process was fair, transparent, and that the result ("Option 2") is representative of the feedback provided by the public from those meetings. We further understand the following:

- · There were 4 public input meetings dating back to May 2016
  - These meetings were advertised through direct mail campaigns to nearby residents, posted on social media, neighborhood association pages, and covered by the Lakewood Advocate
  - We feel that adequate notice/coverage was provided by the various groups involved
- "Option 2" was selected by residents who took the time to go to the public input meetings beginning back in 2016
  - 70% (14 of 20) of the tables chose some version of the "Reverse-T" intersection (8 tables chose Option 2, 3 tables chose Option 4, and 3 tables chose Option 5)
  - o 25% (5 of 20) of the tables voted for Option 1
  - "Option 1" was among the 5 options presented the first time, but was not selected
- Option I would increase the wait time at 3G by 3-4x over Option 2
  - This will result in people cutting down side streets and overfilling neighborhood streets that were not intended to support the level of traffic
- · 70% of the morning traffic currently takes Gaston from Garland
  - TxDOT has studied Option 1 and Option 2 and does not anticipate any additional traffic being driven onto Gaston from Garland as a result of Option 2 versus Option 1

We support the decision that has been made by the public and TxDOT through the public input process, which is "Option 2".

Please do not delay this much needed enhancement to the 3G intersection any further and continue the process that was

selected by local residents during the public input meetings.

Thank you,

Email to TxDOT: Lani.Marshall Otxdot.gov

Mail to TxDOT: TxDOT Dallas District Office - 4777 East

Highway 80, Mesquite, Texas 75150

Dear TxDQT,

My name is Aaron Hubbard and I am a local resident impacted by the decisions made relating to the Gaston/Garland/Grand intersection. I am writing you today to let you know my opinion on the proposed changes at the Garland/Gaston/Grand ("3G") intersection. We would like to inform you of our support of the process (and subsequent result) surrounding the improvement to the 3G intersection. We believe that the public input process was fair, transparent, and that the result ("Option 2") is representative of the feedback provided by the public from those meetings. We further understand the following:

- There were 4 public input meetings dating back to May 2016
  - These meetings were advertised through direct mail campaigns to nearby residents, posted on social media, neighborhood association pages, and covered by the Lakewood Advocate
  - We feel that adequate notice/coverage was provided by the various groups involved
- "Option 2" was selected by residents who took the time to go to the public input meetings beginning back in 2016
  - o 70% (14 of 20) of the tables chose some version of the "Reverse-T" intersection (8 tables chose Option 2, 3 tables chose Option 4, and 3 tables chose Option 5)
  - 25% (5 of 20) of the tables voted for Option 1
  - "Option 1" was among the 5 options presented the first time, but was not selected
- Option 1 would increase the wait time at 3G by 3-4x over Option 2
  - This will result in people cutting down side streets and overfilling neighborhood streets that were not intended to support the level of traffic
- 70% of the morning traffic currently takes Gaston from Garland
  - TxDOT has studied Option 1 and Option 2 and does not anticipate any additional traffic being driven onto Gaston from Gorland as a result of Option 2 versus Option 1

We support the decision that has been made by the public and TxDOT through the public input process, which is "Option 2".

Please do not delay this much needed enhancement to the 3G intersection any further and continue the process that was selected by local residents during the public input meetings.

Thank you,

Email to TxDOT: Vani.Marshall@txdot.gov

Dear TxDOT,

My name is Tiffany Hubbard and I am a local resident impacted by the decisions made relating to the Gaston/Garland/Grand intersection. I am writing you today to let you know my opinion on the proposed changes at the Garland/Gaston/Grand ("3G") intersection. We would like to inform you of our support of the process (and subsequent result) surrounding the improvement to the 3G intersection. We believe that the public input process was fair, transparent, and that the result ("Option 2") is representative of the feedback provided by the public from those meetings. We further understand the following:

- There were 4 public input meetings dating back to May 2016
  - o These meetings were odvertised through direct mail campaigns to nearby residents, posted on social media, neighborhood association pages, and covered by the Lakewood Advocate
  - We feel that adequate notice/coverage was provided by the various graups involved
- "Option 2" was selected by residents who took the time to go to the public input meetings beginning back in 2016
  - 70% (14 of 20) of the tables chose some version of the "Reverse-T" intersection (8 tables chose Option 2, 3 tables chose Option 4, and 3 tables chose Option 5)
  - o 25% (5 of 20) of the tables voted for Option 1
  - "Option 1" was among the 5 options presented the first time, but was not selected
- Option 1 would increase the wait time at 3G by 3-4x over Option 2
  - This will result in people cutting down side streets and overfilling neighborhood streets that were not intended to support the level of troffic
- 70% of the morning traffic currently takes Gaston from Garland
  - TxDOT has studied Option 1 and Option 2 and does not anticipate any additional traffic being driven anto Gaston from Garland as a result of Option 2 versus Option 1

We support the decision that has been made by the public and TxDOT through the public input process, which is "Option 2".

Please do not delay this much needed enhancement to the 3G intersection any further and continue the process that was selected by local residents during the public input meetings.

Thank you,

Email to TxD@T. Lani.Ma/shall@txdot.gov

Dear TxDOT,
My name is \_\_\_\_\_\_\_\_ and I am a local resident impacted by the decisions made relating to the Gaston/Garland/Grand intersection. I am writing you today to let you know my opinion on the proposed changes at the Garland/Gaston/Grand ("3G") intersection. We would like to inform you of our support of the process (and subsequent result) surrounding the improvement to the 3G intersection. We believe that the public input process was fair, transparent, and that the result ("Option 2") is representative of the feedback provided by the public from those meetings. We further understand the following:

- · There were 4 public input meetings dating back to May 2016
  - These meetings were advertised through direct mail campaigns to nearby residents, posted on social media, neighborhood association pages, and covered by the Lakewood Advocate
  - We feel that adequate notice/coverage was provided by the various groups involved
- "Option 2" was selected by residents who took the time to go to the public input meetings beginning back in 2016
  - . 70% (14 of 20) of the tables chose some version of the "Reverse-T" intersection (8 tables chose Option 2, 3 tables chose Option 4, and 3 tables chose Option 5)
  - . 25% (5 of 20) of the tables voted for Option 1
  - "Option 1" was among the 5 options presented the first time, but was not selected
- · Option 1 would increase the wait time at 3G by 3-4x over Option 2
  - This will result in people cutting down side streets and overfilling neighborhood streets that were not intended to support the level of traffic
- · 70% of the morning traffic currently takes Gaston from Garland
  - TxDOT has studied Option 1 and Option 2 and does not anticipate any additional traffic being driven onto Gaston from Garland as a result of Option 2 versus Option 1

We support the decision that has been made by the public and TxDOT through the public input process, which is "Option 2".

Please do not delay this much needed enhancement to the 3G intersection any further and continue the process that was

selected by local residents during the public input meetings.

Thank you,

Email to TxDOT:

Mail to TxDOT: TxDOT Dallas District Office - 4777 East

Highway 80, Mesquite, Texas 75150

Dear TxDOT,

My name is Michael Matthew Fontane and I am a local resident impacted by the decisions made relating to the Gaston/Garland/Grand intersection. I am writing you today to let you know my opinion on the proposed changes at the Garland/Gaston/Grand ("3G") intersection. We would like to inform you of our support of the process (and subsequent result) surrounding the improvement to the 3G intersection. We believe that the public input process was fair, transparent, and that the result ("Option 2") is representative of the feedback provided by the public from those meetings. We further understand the following:

- There were 4 public input meetings dating back to May 2016
  - These meetings were advertised through direct mail campaigns to nearby residents, posted on social media, neighborhood association pages, and covered by the Lakewood Advacate
  - o We feel that adequate notice/coverage was provided by the various groups involved
- "Option 2" was selected by residents who took the time to go to the public input meetings beginning back in 2016
  - o 70% (14 of 20) of the tables chose some version af the "Reverse-T" intersection (8 tobles chose Option 2, 3 tables chose Option 4, and 3 tobles chose Option 5)
  - o 25% (5 af 20) of the tables voted for Option 1
  - "Option 1" was among the 5 options presented the first time, but was not selected
- Option 1 would increase the wait time at 3G by 3-4x over Option 2
  - This will result in people cutting down side streets and overfilling neighborhood streets that were not intended to support the level of troffic
- 70% of the morning traffic currently takes Gaston from Garland
  - TxDOT has studied Option 1 and Option 2 and does not anticipate ony additional traffic being driven onto Gaston from Garland as a result of Option 2 versus Option 1

We support the decision that has been made by the public and TxDOT through the public input pracess, which is "Option 2".

Please do not delay this much needed enhancement to the 3G intersection any further and continue the process that was selected by local residents during the public input meetings.

Thank you,

Email to TxDOT: Lani.Marshall@txdot.gov

#### Dear TxDOT,

My name is Blair Pogue and my family and I live at 8372 Garland Road. We are impacted by the decisions made relating to the Gaston/Garland/Grand intersection, as we live less than a mile from the intersection. I am Writing you today to let you know my opinion on the proposed changes at the Garland/Gaston/Grand ("3G") intersection. We would like to inform you of our support of the process (and subsequent result) surrounding the improvement to the 3G intersection. We believe that the public input process was fair, transparent, and that the result ("Option 2") is representative of the feedback provided by the public from those meetings. We further understand the following:

# There were 4 public input meetings dating back to May 2016

- These meetings were advertised through direct mail campaigns to nearby residents, posted on social media, neighborhood ossociation pages, and cavered by the Lakewood Advocate
- We feel that adequate notice/coverage was provided by the various groups involved

# "Option 2" was selected by residents who toak the time to go to the public input meetings beginning back in 2016

- 70% (14 of 20) of the tables chose some version of the "Reverse-T" intersection (8 tables chose Option 2, 3 tables chose Option 4, and 3 tables chose Option 5)
- 25% (5 of 20) of the tables voted for Option 1
- "Option 1" was among the 5 options presented the first time, but was not selected

#### Option 1 would increase the wait time at 3G by 3-4x over Option 2

 This will result in people cutting down side streets and overfilling neighborhood streets that were not intended to support the level of traffic

#### 70% of the morning traffic currently takes Gaston from Garland

 TxDOT has studied Option 1 and Option 2 and does not onticipate any additional traffic being driven onto Gaston from Garland as a result of Option 2 versus Option 1

# We support the decision that has been made by the public and TxDOT through the public input process, which is "Option 2".

Please do not delay this much needed enhancement to the 3G intersection any further and continue the process that was selected by local residents during the public input meetings.

Blair & Cristin Pogue

Dear TxDOT,

My name is work and I am a local resident impacted by the decisions made relating to the Gaston/Garland/Grand intersection. I am writing you today to let you know my opinion on the proposed changes at the Garland/Gaston/Grand ("3G") intersection. We would like to inform you of our support of the process (and subsequent result) surrounding the improvement to the 3G intersection. We believe that the public input process was fair, transparent, and that the result ("Option 2") is representative of the feedback provided by the public from those meetings. We further understand the following:

- There were 4 public input meetings dating back to May 2016
  - These meetings were advertised through direct mail campaigns to nearby residents, posted on social media, neighborhood association pages, and covered by the Lakewood Advocate
  - We feel that adequate notice/coverage was provided by the various groups involved
- "Option 2" was selected by residents who took the time to go to the public input meetings beginning back in 2016
  - 70% (14 of 20) of the tables chose some version of the "Reverse-T" intersection (8 tables chose Option 2, 3 tables chose Option 4, and 3 tables chose Option 5)
  - 25% (5 of 20) of the tables voted for Option 1
  - "Option 1" was among the 5 options presented the first time, but was not selected
- Option 1 would increase the wait time at 3G by 3-4x aver Option 2
  - o This will result in people cutting dawn side streets and overfilling neighborhood streets that were not intended to support the level of traffic
- 70% of the morning traffic currently takes Gaston fram Garland
  - TxDOT has studied Option 1 and Option 2 and does not anticipate any additional traffic being driven anto Gaston from Garland as a result of Option 2 versus Option 1

We support the decision that has been made by the public and TxDOT through the public input process, which is "Option 2".

Please do not delay this much needed enhancement to the 3G intersection any further and continue the process that was selected by local residents during the public input meetings.

Thank you,

Email to TxDOT: Lani.Marshall@txdot.gov

Trace Crans

Dear TxDOT,

My name is James W. EVAVS and I am a local resident impacted by the decisions made relating to the Gaston/Garland/Grand intersection. I am writing you today to let you know my opinion on the proposed changes at the Garland/Gaston/Grand ("3G") intersection. We would like to inform you of our support of the process (and subsequent result) surrounding the improvement to the 3G intersection. We believe that the public input process was fair, transparent, and that the result ("Option 2") is representative of the feedback provided by the public from those meetings. We further understand the following:

- There were 4 public input meetings dating back to May 2016
  - These meetings were advertised through direct mail campaigns to nearby residents, posted on social media, neighborhood association pages, and covered by the Lakewood Advocate
  - We feel that adequate notice/coverage was provided by the various groups involved
- "Option 2" was selected by residents who took the time to go to the public input meetings beginning back in 2016
  - o 70% (14 of 20) of the tables chose some version of the "Reverse-T" intersection (8 tables chose Option 2, 3 tables chose Option 4, and 3 tables chose Option 5)
  - 25% (5 of 20) of the tables voted for Option 1
  - o "Option 1" was among the 5 options presented the first time, but was not selected
- Option 1 would increase the wait time at 3G by 3-4x aver Option 2
  - o This will result in people cutting down side streets and overfilling neighborhood streets that were not intended to support the level of traffic
- 70% of the morning traffic currently takes Gaston from Garland
  - TxDOT hos studied Option 1 and Option 2 and does not anticipate ony additional traffic being driven onto Gaston from Garland os a result of Option 2 versus Option 1

We support the decision that has been made by the public and TxDOT through the public input process, which is "Optian 2".

Please do not delay this much needed enhancement to the 3G intersection any further and continue the process that was selected by local residents during the public input meetings.

Thank you,

Email to TxDOT: Lani.Marshall@txdot.gov

Dear TxDOT.

Our names: H.W.Cage and Pat Cage. We are two local residents impacted by the decisions made relating to the Gaston/Garland/Grand intersection. We are writing you today to let you know our opinion on the proposed changes at the Garland/Gaston/Grand ("3G") intersection. We would like to inform you of our support of the process (and subsequent result) surrounding the improvement to the 3G intersection. We believe that the public input process was fair, transparent, and that the result ("Option 2") is representative of the feedback provided by the public from those meetings. We further understand the following:

#### There were 4 public input meetings dating back to May 2016

- These meetings were advertised through direct mail campaigns to nearby residents, posted on social media, neighborhood association pages, and covered by the Lakewood Advocate
- We feel that adequate notice/coverage was provided by the various groups involved

# "Option 2" was selected by residents who took the time to go to the public input meetings beginning back in 2016

- o 70% (14 of 20) of the tables chose some version of the "Reverse-T" intersection (8 tables chose Option 2, 3 tables chase Option 4, and 3 tables chose Option 5)
- o 25% (5 of 20) of the tables voted far Option 1
- "Option 1" was among the 5 options presented the first time, but was not selected

#### Option 1 would increose the wait time at 3G by 3-4x over Option 2

 This will result in people cutting down side streets and overfilling neighborhood streets that were not intended to support the level of traffic

#### 70% of the morning traffic currently tokes Gaston from Garland

 TxDOT has studied Option 1 and Option 2 and does not anticipate any additional traffic being driven onto Gaston from Garland as a result of Option 2 versus Option 1

# We support the decision that has been made by the public and TxDOT through the public input process, which is "Option 2".

Please do not delay this much needed enhancement to the 3G intersection any further and continue the process that was selected by local residents during the public input meetings.

Email to TxDOT: Lani.Marshall@txdot.gov

Thank you.

Email to TxDOT: Lani.Marshall@txdot.gov



Proposed Intersection Improvement
State Highway (SH) 78 (Garland Road/East Grand Avenue) at Gaston Avenue
Dallas County, Texas
CSJ: 0009-02-067
November 13, 2018

All written comments must be postmarked by November 28, 2018.
Please Print OPTION 2 IS A BAD SOLUTION
IT DIVIDES A VERY CONESIVE NEIGHBORHOOD.
THE LAKEWOOD AREA WILL BE DESTROYED BY THEY POORLY
CONCETVED INEA.
NO ONE WHO LIVES IN THIC AREA WOULD EVER COME
UP WITH THEK DESTRUCTIVE, DANGEROUX LOEA.
IT WILL BE HOPRIBLE FUR PROPERTY VALUES ON
BOTH SEDES OF THIS "WALL" OF TRUFFER!
DO NOT DESTROY LAKEWOOD!
(Per Texas Transportation Code, §201.811(a)(5)): check each of the following boxes that apply to you:
☐ I am employed by TxDOT
□ I do business with TxDOT
☐ I could benefit monetarily from the project or other item about which I am commenting
The environmental review, consultation, and other actions required by applicable Federal environmental laws for this project are being, or have been, carried-out by TxDOT pursuant to 23 U.S.C. 327 and a Memorandum of Understanding dated December 16, 2014, and executed by FHWA and TxDOT.
NAME: CALLY CHIM CARGE L- CELLY
ADDRESS



Proposed Intersection Improvement
State Highway (SH) 78 (Garland Road/East Grand Avenue) at Gaston Avenue
Dallas County, Texas
CSJ: 0009-02-067
November 13, 2018

The Texas Department of Transportation is seeking your comments on the proposed project. All written comments are welcome. All written comments must be postmarked by Nevember 28, 2-018.

Please Print

i oppose TxDOT's current Option 2 design because it disrupts the current balance of traffic between Gaston and Grand. Specifically, I am opposed to the current plan because:

- Option 2 re-aligns Gariand Road directly onto Gaston Avenue, making Gaston the more accessible route and directing a larger proportion of traffic onto it.
- It removes the straight alignment of Garland/Grand and thereby impedes direct access to I-30, South Dallas
  and Downtown.
- It forces drivers who wish to remain on Grand and reach I-30 to take a left turn to do so.

ADDRESS:

CITY:

- It removes a full lane of traffic from Garland to Grand through the intersection, thereby disproportionally burdening Gaston Avenue.
- It encourages commercial trucks wishing to reach 1-30 and Downtown to leave SH78 -- a designated truck route -- and take Gaston Avenue, a smaller roadway that is NOT a truck route.

Option 2 was selected by 71 individuals who do not represent all of the affected stakeholders and neighborhoods. Option 2 is not a community preferred plan because TxDOT has NOT to considered the impact that this project will have on the surrounding community.

(Per Texas Transportation Code, §201.811(a)(5)); check each of the following boxes that apply to you:
☐ I am employed by TxDOT
☐ I do business with TxDOT
☐ I could benefit monetarity from the project or other Item about which I am commenting
The environmental review, consultation, and other actions required by applicable Federal environmental laws for the project are being, or have been, carried-out by TxDOT pursuant to 23 U.S.C. 327 and a Memorandum of Understanding dated December 16, 2014, and executed by FHWA and TxDOT.  NAME: + + + + + + + + + + + + + + + + + + +



Proposed Intersection Improvement
State Highway (SH) 76 (Garland Road/East Grand Avenue) at Gaston Avenue
Dalles County, Texas
CSI: 0009-02-067
Hovember 13, 2016

The Texas Department of Transportation is seeking your comments on the proposed project. All written comments are welcome. All written comments must be postmerited by November 28, 2018.

Please Print

I oppose TxDOT's current Option 2 design because it disrupts the current belance of traffic between Gaston and Grand. Specifically, I am opposed to the current plan because:

- Option 2 re-aligns Garland Road directly onto Gaston Avenue, making Gaston the more accessible routs and directing a larger proportion of traffic onto it.
- It removes the straight alignment of Garland/Grand and theraby impedes direct access to I-30, South Dallas
  and Downtown.
- It forces drivers who wish to remain on Grand and reach I-30 to take a left turn to do so.
- It removes a full tane of traffic from Garland to Grand through the intersection, thereby disproportionally burdening Gaston Avenue.
- It encourages commercial trucks wishing to reach I-30 and Downtown to leave SH78 a designated truck route – and take Gaston Avenue, a smaller roadway that is NOT a truck route.

Option 2 was selected by 71 individuals who do not represent all of the affected stakeholders and neighborhoods. Option 2 is not a community preferred plan because TxDOT has NOT to considered the impact that this project will have on the surrounding community.

(Per Texas Transportation Code, §201.811(a)(5)); check each of the following boxes that apply to you:
☐ i am employed by TxDOT
☐ I do business with TxDOT
☐ I could benefit monetarily from the project or other item about which I am commenting
The environmental review, consultation, and other actions required by applicable Federal environmental is

The environmental review, consultation, and other actions required by applicable Federal environmental laws for this project are being, or have been, carried-out by TxDOT pursuant to 23 U.S.C. 327 and a Memorandum of Understanding dated December 16, 2014, and executed by FHWA and TxDOT.

NAME Stephanie Hilliard

CITY



Proposed Intersection Improvement
State Highway (SH) 78 (Garland Road/East Grand Avenue) at Gaston Avenue
Dallas County, Texas
CSJ: 0009-02-067
November 13, 2018

The Texas Department of Transportation is seeking your comments on the proposed project. All written comments are welcome. All written comments must be postmarked by November 28, 2018.

Please Print

I oppose TxDOT's current Option 2 design because it disrupts the current belance of traffic between Gaston and Grand. Specifically, I am opposed to the current plan because:

- Option 2 re-aligns Gariand Road directly onto Gaston Avenue, making Gaston the more accessible route and directing a larger proportion of traffic onto it.
- It removes the straight alignment of Garland/Grand and thereby impedes direct access to I-30, South Daties and Downtown.
- It forces drivers who wish to remain on Grand and reach I-30 to take a left turn to do so.
- It removes a full lane of traffic from Garland to Grand through the intersection, thereby disproportionally burdening Gaston Avenue.
- It encourages commercial trucks wishing to reach 1-30 and Downtown to leave \$H78 a designated truck route - and take Gaston Avenue, a smaller roadway that is NOT a truck route.

Option 2 was selected by 71 individuals who do not represent all of the affected stakeholders and neighborhoods. Option 2 is not a community preferred plan because TxDOT has NOT to considered the impact that this project will have on the surrounding community.

(Per Texas Transportation Code, §201.811(a)(5)): check each of the following boxes that apply to you:
☐ I am employed by TxDOT
☐ I do business with TxDOT
☐ I could benefit monetarily from the project or other Item about which I am commenting

The environmental review, consultation, and other actions required by applicable Federal environmental laws for this project are being, or have been, carried-out by TxDOT pursuant to 23 U.S.C. 327 and a Memorandum of Understanding dated December 16, 2014, and executed by FHWA and TxDOT.





Proposed Intersection Improvement
State Highway (SH) 78 (Garland Road/East Grand Avenue) at Gaston Avenue
Delies County, Texas
CSI: 0009-02-067
November 13, 2018

The Texas Department of Transportation is seeking your comments on the proposed project. All written comments are welcome, All written comments must be postmarked by November 28, 2018.

Please Print

I oppose TxDOT's current Option 2 design because it disrupts the current balance of traffic between Gaston and Grand. Specifically, I am opposed to the current plan because:

- Option 2 re-aligns Garland Road directly onto Gaston Avenue, making Gaston the more accessible route and directing a larger proportion of traffic onto it.
- It removes the straight alignment of Garland/Grand and thereby impedes direct access to I-30, South Datles
  and Downtown.
- It forces drivers who wish to remain on Grand and reach i-30 to take a left turn to do so.
- It removes a full lane of traffic from Garland to Grand through the intersection, thereby disproportionally burdening Gaston Avenue.
- It encourages commercial trucks wishing to reach i-30 and Downtown to leave SH78 a designated truck route – and take Gaston Avenue, a smaller roadway that is NOT a truck route.

Option 2 was selected by 71 Individuals who do not represent all of the affected stakeholders and neighborhoods. Option 2 is not a community preferred plan because TxDOT has NOT to considered the impact that this project will have on the surrounding community.

(Per Texas Transportation Code, \$201,811(a)(5)); check each of the following boxes that apply to you:

,	- No We can also an arrange at the case of
D I am employed by TxDOT	
O I do business with TxDOT	
I could benefit monetarily from the project	t or other item about which I am commenting
	Lucersus
NAME:	Ken + Lisa Rubenstein Josa Rubensteni
Address:	



Proposed Intersection Improvement
State Highway (SH) 78 (Garland Road/East Grand Avenue) at Gaston Avenue
Dellas County, Taxas
CSI: 0009-02-067
November 13, 2016

The Texas Department of Transportation is seeking your comments on the proposed project. All written comments are welcome. All written comments must be postmarked by November 28, 2018.

Please Print

I am employed by TxDOT

Loppose TxDOT's current Option 2 design because it disrupts the current belance of traffic between Gaston and Grand. Specifically, I am opposed to the current plan because:

- Option 2 re-aligns Garland Road directly onto Gaston Avenue, making Gaston the more accessible route and directing a larger proportion of traffic onto it.
- It removes the straight alignment of Garland/Grand and thereby impedes direct access to I-30, South Dallas and Downtown.
- It forces drivers who wish to remain on Grand and reach I-30 to take a left turn to do so.
- It removes a full lane of traffic from Garland to Grand through the intersection, thereby disproportionally burdening Gaston Avenue.
- It encourages commercial trucks wishing to reach I-30 and Downtown to leave SH78 a designated truck route — and take Gaston Avenue, a smaller roadway that is NOT a truck route.

Option 2 was selected by 71 individuals who do not represent all of the affected stakeholders and neighborhoods. Option 2 is not a community preferred plan because TxDQT has NOT to considered the impact that this project will have on the surrounding community.

(Per Texas Transportation Code, §201.811(a)(5)); check each of the following boxes that apply to you:

☐ I do business with TxDOT			
I could benefit monetarily from the	project or other item abo	out which I am commenti	ng
The environmental review, consultation project are being, or have been, Understanding dated December 16, 2	carried-out by TxDOT p 2014, and executed by F	oursuant to 23 U.S.C. 3 FHWA and TxDOT.	127 and a Memorandum of
	NAME: // M	MU Nanc	y Crume

CITY:

ADDRESS:



Proposed Intersection Improvement
State Highway (SH) 78 (Garland Road/East Grand Avenue) at Gaston Avenue
Dallas County, Texas
CSI: 0008-02-067
November 13, 2018

The Texas Department of Transportation is seeking your comments on the proposed project. All written comments are welcome. All written comments must be postmarked by Nevember 28, 2018.

Please Print

l oppose TxDOT's current Option 2 design because it disrupts the current belance of traffic between Gaston and Grand. Specifically, I am opposed to the current plan because:

- Option 2 re-atigns Gariand Road directly onto Gaston Avenue, making Gaston the more accessible route and directing a larger proportion of traffic onto it.
- It removes the straight alignment of Garland/Grand and thereby impedes direct access to I-30, South Dallas and Downtown.
- It forces drivers who wish to remain on Grand and reach I-30 to take a left turn to do so.
- It removes a full lane of traffic from Garland to Grand through the intersection, thereby disproportionally burdening Gaston Avenue.
- It encourages commercial trucks wishing to reach I-30 and Downtown to leave SH78 a designated truck
   route and take Geston Avenue, a smaller roadway that is NOT a truck route.

Option 2 was selected by 71 individuals who do not represent all of the affected stakeholders and neighborhoods. Option 2 is not a community preferred plan because TxDOT has NOT to considered the impact that this project will have on the surrounding community.

The state of the s	AND THE PERSON NAMED IN COLUMN 2 IN COLUMN	
this project will have on the surrounding community.		
(Per Texas Transportation Code, §201.611(a)(5)); check each of the following boxes to	hat apply to you:	
☐ I am employed by TxDOT		
☐ I do business with TxDOT	1	
☐ I could benefit monetarily from the project or other item about which I am commen	ting	
The environmental review, consultation, and other actions required by applicable Fed project are being or have been, carried-out by TxDOT pursuant to 23 U.S.C. Understanding dated December 16, 2014, and executed by FHWA and TxDOT.		
NAME: Jeff Hilliard		

CITY:

ADDRESS:

-



Proposed Intersection Improvement
State Highway (SH) 78 (Garland Road/East Grand Avenue) at Gaston Avenue
Dallas County, Texas
CSJ: 0009-02-067
November 13, 2018

Please Print
I support option z. I attended the meeting
to hear both sides of the issue. Option 2 is
avost improvement of owner + strustion. It is
clear to me the traffic is not being diverted
on to Gaston Ave. It looks like the column
to the bridge is in the way preventing straight
alignment of Garland/Gastingad. The intersection
now good is dangenes with dedicated through lanes and
can drive so fast through the intersection. There
is usual to stop toffic if you are trapped in the
CENTER Island, I once saw a person in a hondicapped
scooler trapped in the traffic as there is no pedestrian
crosswork or light once you are in the center Island.
(Per Texas Transportation Code, §201.811(a)(5)): check each of the following boxes that apply to you:
□ I am employed by TxDOT
☐ I do business with TxDOT ☐ I could benefit monetarily from the project or other item about which I am commenting
a round benefit monetarily from the project of other term about which rain commenting
The environmental review, consultation, and other actions required by applicable Federal environmental laws for this project are being, or have been, carried-out by TxDOT pursuant to 23 U.S.C. 327 and a Memorandum of Understanding dated December 16, 2014, and executed by FHWA and TxDOT.
THUNK UN NAME: OHO MANQUEZ
EN ALL MAN ADDRESS:



Proposed Intersection Improvement
State Highway (SH) 78 (Garland Road/East Grand Avenue) at Gaston Avenue
Dailas County, Texas
CSJ: 0009-02-067
November 13, 2018

The Texas Department of Transportation is seeking your comments on the proposed project. All written comments are welcome. All written comments must be postmarked by November 28, 2018.

Please Print

I oppose TXDOT'S current Option Z design because
it disrupts the believe of traffic between Gaston
and Grand / Garland Road, specifically:
Dotion 2 re-aligns Garland to divert traffix directly
onto Gaston, Garland/Grand is a State highway and
is more equipped to hardle increased traffix than
Gaston.
Option 2 forces drivers on Grand to take a
left turn to reach I-30.
TXDOT do needs to consider the impact this
poject will have on the surrounding community.
7 3

(Per Texas Transportation Code, §201.811(a)(5)): check each of the following boxes that apply to you:

- ☐ I am employed by TxDOT
- ☐ f do business with TxDOT
- The could benefit monetarily from the project or other item about which I am commenting

The environmental review, consultation, and other actions required by applicable Federal environmental laws for this project are being, or have been, carried-out by TxDOT pursuant to 23 U.S.C. 327 and a Memorandum of Understanding dated December 16, 2014, and executed by FHWA and TxDOT.

NAME:	Mark	Roden		
ADDRESS:				
CITY:				



Proposed Intersection improvement State Highway (SH) 78 (Garland Road/East Grand Avenue) at Gaston Avenue Dallas County, Texas CSJ: 0009-02-067 November 13, 2018

The Texas Department of Transportation is seeking your comments on the proposed project. All written comments are welcome.

All written comments must be postmarked by November 28, 2018.
Please Print I oppose Option # 2!
I live in one of the many residential neighborbooks running
along Gaston Ave, specifically Trinus Heights. It among many
others, or including Juiss Ave, Munger Place, Peak's Addition, ( Yould
90 80) will have what is appertise they 78 diverted auto a Z-buse road
Turrier polit through our neighborhoods. We have shoots here. Our homes
are hore. We value our safety and neighborhood tranquility. I can't believe
we're even having a nonversation about and having to argue against
a Han that will let , not kny ourselves) divert a large volume of troffic
1) of How 18 is and onto and through our neighborhoods. How 78 (E.
Grand was obsigned to carry this traffic. It's more lanes, It's a feeder
directly onto Hay 30 from the gobar 15 past. Those east a White Rock
and of Hury 78 now are saking to make their problem ours. Then argue
thes Don't merease traffic on Gaston and decrease it on Huy 78. If het,
(Per Texas Transportation Code, §201.811(a)(5)): check each of the following boxes that apply to you: Hun why
□ I am employed by TxDOT  □ I do business with TxDOT  □ I do business with TxDOT
i could benefit monetarily from the project or other item about which I am commenting
The environmental review, consultation, and other actions required by applicable Federal environmental laws for this project are being, or have been, carried-out by TxDOT pursuant to 23 U.S.C. 327 and a Memorandum of Understanding dated December 16, 2014, and executed by FHWA and TxDOT.
NAME: _ wie Ruties

ADDRESS:



Proposed Intersection Improvement
State Highway (SH) 78 (Garland Road/East Grand Avenue) at Gaston Avenue
Dallas County, Texas
CSJ: 0009-02-067
November 13, 2018

Please F	Print
	I am in support of option 2 100%. I affined
The	meating and to hear both sides. The current
in	tersection is not safe. It is clear on option
2	that traffic is not diverted, the lanes are
no	+ arashcally changed and finally there are
Sto	experience usual so pearstnan freedly as
cel	mently it is notatall. The amont intesection causes
tro	cidents with mersing lanes and dedicated
the	with Inticlanis. Aprilikes ware and Goode
dic	est-anners through-nighburhards to avoid traffic.
H	s not clear so me that option 2 will cause some
CA	Hist and force people to take a route they
CU	menting chase not to take.
	as Transportation Code, §201.811(a)(5)): check each of the following boxes that apply to you:
	employed by TxDOT usiness with TxDOT
	d benefit monetarily from the project or other item about which I am commenting
project Underst	ironmental review, consultation, and other actions required by applicable Federal environmental laws for this are being, or have been, carried-out by TxDOT pursuant to 23 U.S.C. 327 and a Memorandum of anding dated December 16, 2014, and executed by FHWA and TxDOT.
Thomas	WOUTH WOUNS NAME: // LIM Edge  AND WOUTH WOUND ADDRESS:  LOPHIMS  CITY:
J. K. W.	ASTA WOLL ADDRESS:
IN IN	11 potenta
YILL a	CITY:



Proposed Intersection Improvement
State Highway (SH) 78 (Garland Road/East Grand Avenue) at Gaston Avenue
Dallas County, Texas
CSJ: 0009-02-067
November 13, 2018

The Texas Department of Transportation is seeking your comments on the proposed project. All written comments are welcome. All written comments must be postmarked by November 28, 2018.

	Please Print Please Vote no to Option 2.
	My wife and I are definately against any
	plan which would increase traffic on Gaston Ave.
	Traffic on Gaston is very heavy already. At
	certain times of the day, turning across traffic
	onto side streets off Gaston is Virtually impossible.
	Diverting commercial traffic onto Gaston would
	also be a major mistake. Commercial traffic
	moving thru residential areas is never a good idea.
	Also, the weight of the trucks would cause the roadway
	pavement to wear out at a much faster rate, Eliminating
	anes and creating a turn lane at Garland and Grand
i	would create additional congestion and add to drive times
Ι÷	15 time to explore other options and more Viable options than (Per Texas Transportation Code, §201.811(a)(5)): check each of the following boxes that apply to you: option 2.
	☐ I do business with TxDOT
	☐ I could benefit monetarily from the project or other item about which I am commenting
	The environmental review, consultation, and other actions required by applicable Federal environmental laws for this project are being, or have been, carried-out by TxDOT pursuant to 23 U.S.C. 327 and a Memorandum of Understanding dated December 16, 2014, and executed by FHWA and TxDOT.

NAME: Patrick and Patricia Riler

ADDRESS:

CITY:



Proposed Intersection Improvement
State Highway (SH) 78 (Garland Road/East Grand Avenue) at Gaston Avenue
Dallas County, Texas
CSJ: 0009-02-067
November 13, 2018

Please Print I oppose Tx DOT's current option 2 design!
· It is already difficult to get on doft Gaston.
Oct 2 would divert even more traffic out oaston
· Opt. impedes direct a cross to I-30 south vallagel.
Downtown by removing to straight a signment of Garland Grana
1 1 0 C / h :
· Upt. 2 torrestatives who want to use brand to waces 30,
to tale a lett
· Opt a romoves a tull lone of traffice toom barland
do brand thru the intersection & over by dens Gastin the /
· Upta encourages commercial trucks that need to a ccess &
ISD & DOWNHAUM to leave SH78, a designated truck route stie &
Jake baston- a smaller roadway Rot atruck rootel. Es
This is a terrible ideal This in the Array Aux 15:
need borhoods! NO NO NO III
(Per Texas Transportation Code, §201.811(a)(5)): check each of the following boxes that apply to you:
□ I am employed by TxDOT
☐ I do business with TxDOT ☐ I could benefit monetarily from the project or other item about which I am commenting
in the
The environmental review, consultation, and other actions required by applicable Federal environmental laws for this project are being, or have been, carried-out by TxDOT pursuant to 23 U.S.C. 327 and a Memorandum of
Understanding dated December 16, 2014, and executed by FHWA and TxDOT.
NAME: Linda (Wahas Capus)
ADDRESS:
1 stall
City: 1
71 : Li Turk Who are
not 2 was chosen by the inarranas, my
Opt. 2 was chosen by 71 individuals, mot a sun representation of all stakeholders + neighborhoods. I never heard about it until that making was made!
The half about it wat I what make was made!
I here have along it along the



Proposed Intersection Improvement
State Highway (SH) 78 (Garland Road/East Grand Avenue) at Gaston Avenue
Dallas County, Texas
CSJ: 0009-02-067

November 13, 2018	
The Texas Department of Transportation is seeking your comments on the proposed project. All written comments are welcome.  All written comments must be postmarked by November 28, 2018.  I Oppose Tabor's current option 2 design.	
Please Print - Gaston is already over baded with traffic + dangerous,	
Opt-2 would divert still more traffic onto Gaston.	
- not impedes direct across to I-30 south Dallast Downtown	
by removing the straight alignment of Garland/Orang	
· Opta forces drivers who want to use Grand to across I-30,	
to take a lett.	
· Pot. 2 removes a full lake of traffic from Garland to Grand	
thru the intersection of ever our dens Gaston the	
· Opt a encourages commercial trucks that need	
across to T30 & Downtown to leave SH7B, an established truckroth	
& tale Gaston- a smaller roadway & not a Frech Toute.	
- Opt 2 was chosen by +1 people, who do not retlect all	
made before I even knew there was again to change the	
(Per Texas Transportation Code, §201.811(a)(5)): check each of the following boxes that apply to you: intersection	
☐ I am employed by TxDOT	
☐ I could benefit monetarily from the project or other item about which I am commenting	
The environmental review, consultation, and other actions required by applicable Federal environmental laws for this project are being, or have been, carried-out by TxDOT pursuant to 23 U.S.C. 327 and a Memorandum of	
Understanding dated December 16, 2014, and executed by FHWA and TxDOT.	
NAME: CM (NAM Ch W). (T) (NAM Ch )	
ADDRESS:	
City:	
notice of it closely better not the community	
· Uption a 13 absoluted the committed	
eforsed plan, because TxDOI has not considered.	
eferred plan, because TxDOT has not considered.  Re impact that this project will have on the surrounding	-



Proposed Intersection Improvement
State Highway (SH) 78 (Geriand Road/East Grand Avenue) at Gaston Avenue
Dallas County, Texas
CSJ: 0009-02-087
November 13, 2018

Please Print OPTION I 15 the DREST aholes.
As a resident of Gaston Ave, I unge
a Reference of
(Per Texes Transportation Code, §201.811(a)(5)): check each of the following boxes that apply to you:
<ul> <li>☐ I am employed by TxDOT</li> <li>☐ I do business with TxDOT</li> <li>☐ I could benefit monetarily from the project or other item about which I am commenting</li> </ul>
The environmental review, consultation, and other actions required by applicable Federal environmental laws for this project are being, or have been, carried-out by TxDOT pursuant to 23 U.S.C. 327 and a Memorandum of Understanding dated December 16, 2014, and executed by FHWA and TxDOT.
NAME: ELIZABETH C GAU AGHEC
Спу:



Proposed Intersection Improvement
State Highway (SM) 78 (Garland Road/East Grand Avenue) at Gaston Avenue
Dallas County, Yaxas
CSI: 0009-02-067
November 13, 2018

Please Print
Slike Option I much
Althe: Option & to pad for
Msidential Medition houte
The state of the s
Per Texas Transportation Code, §201.811(a)(5)): check each of the following boxes that apply to you:
I do business with TxDOT
☐ F could benefit monetarily from the project or other item about which Fam commenting
The environmental review, consultation, and other actions required by applicable Federal environmental laws for this project are being, or have been, carried-out by TxDOT pursuant to 23 U.S.C. 327 and a Memorandum of Understanding dated December 16, 2014, and executed by FHWA and TxDOT.
NAME (also Bushart
Address:
CITY



# Proposed Intersection Improvement State Highway (SH) 76 (Carland Road/East Grand Avenue) at Oaston Avenue Dallas County, Toxas CSJ: 0008-02-067 November 13, 2018

Please Print	OPTION	2 15	BAD.
	OPTION	1 15	FAIR
I am employed by Ta I do business with Ta			
project are being, or	niew, consultation, and other actions re- have been, carried-out by TxDOT December 16, 2014, and executed by  NAMIE: ADDRESS:	pursuant to 23 U.S.C.	leral environmental laws for this 327 and a Memorandum of



Proposed Intersection Improvement
State Highway (SH) 78 (Gerland Ross/East Grand Avenue) at Gaston Avenue
Dallas County, Texas
CSJ: 0009-02-067
November 13, 2018

Please Print WE LIVE AT	CORNER OF GASTON FLONTLEY
WE BOUGHT	90+ YROLD HOUSE 10 YEARS AGO IN
ARE	SADENIAL NEIGHBORHOOD.
NOW TX	SI WANTS TO TURN GASTON INTO STATE AWAY
GASTON/C	SRAND IS A STATE ALGHWAY
-OX/LY /	REASON FOR A STATEHIGHWAY & TRAFFIC.
KEEP GAR	LLAND/GRAND A STATE HIGHWAY
KEEP [7]	ASTON A RESIDENIAL STREET! NT INTERSECTION ONLY MINOR PROFIEM
OPT	10N 1 15 ONLY 1
☐ I am employed by TxDOT WE >/	ANTIFICATION AND AND AND AND AND AND AND AND AND AN
The environmental review, consultation, an project are being, or have been, carried Understanding dated December 16, 2014,	d other actions required by applicable Federal environmental laws for this fout by TxDOT pursuant to 23 U.S.C. 327 and a Memorandum of and executed by FHWR and TXDOT.
Name:	). RICHERD GALLAGHER
AODRE59:	
City:	



Proposed Intersection Improvement
State Highway (SH) 78 (Garland Road/East Grand Avenue) at Gaston Avenue
Dallas County, Texas CSJ: 0009-02-067 November 13, 2018

The Texas Department of Transportation is seeking your comments on the proposed project. All written comments are welcome. All written comments must be postmarked by November 28, 2018.

MESQUITE, TEXAS 75150-6643

RETURN:
TXDOT DALLAS DISTRICT OFFICE
ATTN: LANI MARSHALL, P.E., CSJ 0009-02-067, SH 78
4777 E. U.S. HIGHWAY 80

Please Print

I oppose Option 2 in its current form. It has a dual negative effect. It funnels
additional traffic through many historic residentail neighborshoods. And at
the same time it makes it harder to reach the many alternate routes, both
current and planned, along Grand to access 1-30, Fair Park, Deep Ellum and
downtown Dallas.
(Per Texas Transportation Code, §201.811(a)(5)); check each of the following boxes that apply to you:
☐ Lam employed by TxDOT
<ul> <li>☐ I do business with TxDOT</li> <li>☐ I could benefit monetarily from the project or other item about which I am commenting</li> </ul>
The environmental review, consultation, and other actions required by applicable Federal environmental laws for this project are being, or have been, carried-out by TxDOT pursuant to 23 U.S.C. 327 and a Memorandum of Understanding dated December 16, 2014, and executed by FHWA and TxDOT.

NAME: Max Paixter

ADDRESS

CITY



Proposed Intersection Improvement
State Highway (SH) 78 (Garland Road/East Grand Avenue) at Gaston Avenue
Dallas County, Texas CSJ: 0009-02-067 November 13, 2018

The Texas Department of Transportation is seeking your comments on the proposed project. All written comments are welcome. All written comments must be postmarked by November 28, 2018.

**RETURN:** 

TXDOT DALLAS DISTRICT OFFICE
ATTN: LANI MARSHALL, P.E., CSJ 0009-02-067, SH 78
4777 E. U.S. HIGHWAY 80
MESQUITE, TEXAS 75150-6843

Please Print

I oppose Option 2 in its current form. It has a dual negative effect. It funnels
additional traffic through many historic residentail neighborshoods. And at
the same time it makes it harder to reach the many alternate routes, both
current and planned, along Grand to access I-30, Fair Park, Deep Ellum and
downtown Dallas.
(Per Texas Transportation Code. §201.811(a)(5)); check each of the following boxes that apply to you: ☐ I am employed by TxDOT ☐ I do business with TxDOT ☐ I could benefit monetarily from the project or other item about which I am commenting

The environmental review, consultation, and other actions required by applicable Federal environmental laws for this

project are being, or have been, carried-out by TxDOT pursuant to 23 U.S.C. 327 and a Memorandum of Understanding dated December 16, 2014, and executed by FHWA and TxDOT.

NAME: EVELYX ADDRESS:

CITY:



Proposed Intersection Improvement
State Highway (SH) 78 (Garland Road/East Grand Avenue) at Gaston Avenue
Dallas County, Texas
CSJ: 0009-02-067
November 13, 2018

Please Print
Loppose Tr DOT's Current option 2 design because it disrupts the balance of traffic betwee Grand and Gaston Specifically, I object to the diversion of a larger proportion of traffic onlo Gaston which was never designed for this amount of traffic. Additionally, truck traffic will be diverted to Gaston which is not a designated truck mute
(Per Texas Transportation Code, §201.811(a)(5)): check each of the following boxes that apply to you:
☐ I am employed by TxDOT ☐ I do business with TxDOT ☐ I could benefit monetarily from the project or other item about which I am commenting
The environmental review, consultation, and other actions required by applicable Federal environmental laws for this project are being, or have been, carried-out by TxDOT pursuant to 23 U.S.C. 327 and a Memorandum of Understanding dated December 16, 2014, and executed by FHWA and TxDOT.
NAME: Laura Mallett Address: City:



Proposed Intersection Improvement
State Highway (SH) 78 (Garland Road/East Grand Avenue) at Gaston Avenue
Dallas County, Texas
CSJ: 0009-02-067
November 13, 2018

Please Print T came to Support APTION 2
We may be to far down the ROAN to consider any of the
other options. But when I saw option 3 (the Roundahout
I thought it made a lot of sense "Keep Ax/As moving"
Right now the Right hand Lines of southbound GARLAMA Rd
of NERTH BOURD GRANN are DO not have to stop (or go through a light
this is desirable and the Royalabout would help facilitate the
Pelestrian Han hizyele traffic should make full use of the exis
hridge. The inner circle of the Roundahout should not be
accessible by pedestrians/bizycles because that would require teast
to stop.
ROUND Abouts have worked seamlessly everywhere . I've
encontered them.
(Per Texas Transportation Code, §201.811(a)(5)): check each of the following boxes that apply to you:
☐ I am employed by TxDOT ☐ I do business with TxDOT
☐ I could benefit monetarily from the project or other item about which I am commenting
The environmental review, consultation, and other actions required by applicable Federal environmental laws for this project are being, or have been, carried-out by TxDOT pursuant to 23 U.S.C. 327 and a Memorandum of Understanding dated December 16, 2014, and executed by FHWA and TxDOT.
NAME: Win Bruning
Address:



Proposed Intersection Improvement
State Highway (SH) 78 (Garland Road/East Grand Avenue) at Gaston Avenue
Dallas County, Texas
CSJ: 0009-02-067
November 13, 2018

Please Print I Support Option #2 be come
it is imperative as quality & new development
occurs Eastward in Ballas that we have
a safe and efficient method by which
to havigate from our community to other
parts Jof the city
I travel through the 36 intersection
at least 2x alaily,
Please approve Atton #2, after
careful consideration it is the safest
Dlan. Thank you.
(Per Texas Transportation Code, §201.811(a)(5)): check each of the following boxes that apply to you:
☐ I am employed by TxDOT
☐ I do business with TxDOT
I could benefit monetarily from the project or other item about which I am commenting
The environmental review, consultation, and other actions required by applicable Federal environmental laws for this project are being, or have been, carried-out by TxDOT pursuant to 23 U.S.C. 327 and a Memorandum of Understanding dated December 16, 2014, and executed by FHWA and TxDOT.
NAME: VIKH J. Martin
ADDRESS



Proposed Intersection Improvement
State Highway (SH) 78 (Garland Road/East Grand Avenue) at Gaston Avenue
Dallas County, Texas
CSJ: 0009-02-067
November 13, 2018

Please Print
I am concerned about the current will
Situation, where many porivers overlade
the sign and booker cause a potential danger
by not yielding of an interested in
the Satest option which will offer an
expedient, flow of trajic through the 36
intersection.
I do not believe that Option 2 forces.
more traffic onto factor. Traffic as is determined
based on where one needs to bo. I lived
(Per Texas Transportation Code, §201.811(a)(5)): check each of the following boxes that apply to you: Later Section
am employed by TxDOT  I do business with TxDOT
☐ I could benefit monetarily from the project or other item about which I am commenting
The environmental review, consultation, and other actions required by applicable Federal environmental laws for this project are being, or have been, carried-out by TxDOT pursuant to 23 U.S.C. 327 and a Memorandum of Understanding dated December 16, 2014, and executed by FHWA and TxDOT.
NAME: Vicle Wartin
ADDRESS



Proposed Intersection Improvement
State Highway (SH) 78 (Garland Road/East Grand Avenue) at Gaston Avenue
Dallas County, Texas
CSJ: 0009-02-067
November 13, 2018

Please Print
I have lived in CASA HINDA FOR 58YES.
Thave family members who live in Lakewood. 50
of course we want a 3-6 improvement that is better
and safer for all the deighborhoods in the immediate
area. While co-president of the LFH-NA, I attended the 2016
public meetings and provided our imput in the future 3-G
changes & options. ALL the options were discussed and vorce upon
at these public meetings. It seemed like a very democratic
process to me. Option 2 was eventually selected by the majority
of the folks who attended these meerings. Option 2 had the
majorities the support/vores and I still strongly believe to be
BEST SUITED FOR THE SAFETY of ALL East Dalles residents.
(Dor Toyon Transportation Code, \$204.911/a)/E)\s about analysis of the following boyon that emply to your
(Per Texas Transportation Code, §201.811(a)(5)); check each of the following boxes that apply to you:  ☐ I am employed by TxDOT
☐ 1 do business with TxDOT
☐ I could benefit monetarily from the project or other item about which I am commenting
The environmental review, consultation, and other actions required by applicable Federal environmental laws for this project are being, or have been, carried-out by TxDOT pursuant to 23 U.S.C. 327 and a Memorandum of Understanding dated December 16, 2014, and executed by FHWA and TxDOT.
NAME: Vail Fassett
Address:



Proposed Intersection Improvement
State Highway (SH) 78 (Garland Road/East Grand Avenue) at Gaston Avenue
Dallas County, Texas
CSJ: 0009-02-067
November 13, 2018

The Texas Department of Transportation is seeking your comments on the proposed project. All written comments are welcome. All written comments must be postmarked by November 28, 2018.

MY issue is The speed + density of

Please Print

troffic down GASTON. The lack of	
lights The lack of speed enforceme	ntand
the tack of safety. The citus se	Mary
concern are not the residents of.	east'
pallas. It seems to be getting to	offic
in + out of downtown.	
what will it take a child gett	129
het on Gaston for them to realize	The
unlease ton o GARLand + Gaston slow	ed be
a Standard halted T" and the 12.	e should
be numerous addit would lights do	とう
COSTON JOR DE JESTRIAN SOFTER & HOWER	mel
I am employed by TxDOT	ou.
☐ I do business with TxDOT	
☐ I could benefit monetarily from the project or other item about which I am commenting	
The environmental review, consultation, and other actions required by applicable Federal environmoroject are being, or have been, carried-out by TxDOT pursuant to 23 U.S.C. 327 and a Understanding dated December 16, 2014, and executed by FHWA and TxDOT.	
Name:	
Address:	
CITY: STATE:	ZIP:



Proposed Intersection Improvement
State Highway (SH) 78 (Garland Road/East Grand Avenue) at Gaston Avenue
Dallas County, Texas
CSJ: 0009-02-067
November 13, 2018

	SIDEWALKS NEED to BE MOVED AWAY FLOOM
	CUMB to MAKE INTERSECTION & SAFE/WALKABLE
v	SIDWALKS SHOULD WE CONTINUOUS & LEVEL ACIZOSS
	AU DRIVEWAYS
ø	constoer removing on at LEAST MOVING STOEWAY
	AWAY FROM MOADWAY AT "GREEN" BUMP-OUT
•	THIS IS A GATEWAY OPPORTUNITY W/ LANDSCAME
	ENHANGEMENT POTENTIAL THAT SHOULD NOT BE
	MISSED
	71133
Oor Tex	vae Transportation Code, \$201,811/a)/5)); check each of the following hoves that apply to your
	cas Transportation Code, §201.811(a)(5)): check each of the following boxes that apply to you:
llam	cas Transportation Code, §201.811(a)(5)): check each of the following boxes that apply to you: employed by TxDOT business with TxDOT
llam lldol	employed by TxDOT
l am l do l l cou he env	employed by TxDOT  ousiness with TxDOT  Id benefit monetarily from the project or other item about which I am commenting  vironmental review, consultation, and other actions required by applicable Federal environmental laws for this
l am l do l l cou he env	employed by TxDOT  ousiness with TxDOT  Id benefit monetarily from the project or other item about which I am commenting  vironmental review, consultation, and other actions required by applicable Federal environmental laws for this are being, or have been, carried-out by TxDOT pursuant to 23 U.S.C. 327 and a Memorandum of



Proposed Intersection Improvement
State Highway (SH) 78 (Garland Road/East Grand Avenue) at Gaston Avenue
Dallas County, Texas
CSJ: 0009-02-067
November 13, 2018

Please Print
Tomose action 2 Option 2 disputs the 50/50
balance of traffic through this intersection and
will rause increased traffic on Gastan Ave
Gaston Are is a neighborhood streat that does
not need throughout handle the appacity of
a city highway Trouversed traffic will
reportuely imposed par community
negatively impact or commaning,
(Per Texas Transportation Code, §201.811(a)(5)): check each of the following boxes that apply to you:
☐ I am employed by TxDOT ☐ I do business with TxDOT
☐ I could benefit monetarily from the project or other item about which I am commenting
The environmental review, consultation, and other actions required by applicable Federal environmental laws for this project are being, or have been, carried-out by TxDOT pursuant to 23 U.S.C. 327 and a Memorandum of Understanding dated December 16, 2014, and executed by FHWA and TxDOT.
NAME: TOSKA Seldel
Address:



Proposed Intersection Improvement
State Highway (SH) 78 (Garland Road/East Grand Avenue) at Gaston Avenue
Dallas County, Texas
CSJ: 0009-02-067
November 13, 2018

Please Print
REGARDING THE VACANT NORTHWEST TRACT OF LAND. PLEASE DO NOT
TAKE ANDITIONAL RIGHT-OF-WAY FROM THIS TRACT. OR JUST REDUCE
THE AMOUNT REQUESTED TO A MINIMAL AMOUNT THAT DOES NOT
IMPACT THIS TRACT. IF POSSIBLE AN BASEMONT GRANTON FOR THIS ANGA
WALLO BE BETTER AND WESE IMPACTFUL TO THE ALREADY SILVALL
312G OF THE TRACT.
Per Texas Transportation Code, §201.811(a)(5)): check each of the following boxes that apply to you:
☐ I am employed by TxDOT ☐ I do business with TxDOT
☐ I could benefit monetarily from the project or other item about which I am commenting
a record benefit monetally from the project of other ferm about which rain commenting
The environmental review, consultation, and other actions required by applicable Federal environmental laws for this project are being, or have been, carried-out by TxDOT pursuant to 23 U.S.C. 327 and a Memorandum of Understanding dated December 16, 2014, and executed by FHWA and TxDOT.
NAME: GASTON GRAND LTD - TOM SMITH
Address:



Proposed Intersection Improvement
State Highway (SH) 78 (Garland Road/East Grand Avenue) at Gaston Avenue
Dallas County, Texas
CSJ: 0009-02-067
November 13, 2018

Please Print
I AM A long time resident
on Dorrington off of
Forguson. My hosband and
I use the 36 intersection
Alot We ARE in SUPPORA
OF OPTION 2.
Please Continue with Option 2
Thank you for your work on This
(Per Texas Transportation Code, §201.811(a)(5)): check each of the following boxes that apply to you:
☐ i am employed by TxDOT
<ul> <li>I do business with TxDOT</li> <li>I could benefit monetarily from the project or other item about which I am commenting</li> </ul>
The environmental review, consultation, and other actions required by applicable Federal environmental laws for this
project are being, or have been, carried-out by TxDOT pursuant to 23 U.S.C. 327 and a Memorandum of Understanding dated December 16, 2014, and executed by FHWA and TxDOT.
1 1 5/ Stimpt
Address: _



Proposed Intersection Improvement
State Highway (SH) 78 (Garland Road/East Grand Avenue) at Gaston Avenue
Dallas County, Texas
CSJ: 0009-02-067
November 13, 2018

The Texas Department of Transportation is seeking your comments on the proposed project. All written comments are welcome.

All written comments must be postmarked by November 28, 2018.

Please Print
I have lived in the area of of Coaston + least strong for porty years
and am in opposition to Option 2 The Potin 2 plan
discourages that tracke from barland Rd on to East
Corand with a fest turk lane
with the current proposal (Design 2) - the traffic form
Caston curine right on to E. Grand does not stop pulling
any dedustrian at rish who is attempting to cross. As I use
this route often & experience major traffice turning right on
to East Grand, often at higher speeds.
I opinge Odin 2 and en rourge a reconstideration
that protects Coaston as a residential street while sometime
morried Safety for outes peterstrans and bites
(Per Texas Transportation Code, §201.811(a)(5)): check each of the following boxes that apply to you:
☐ I am employed by TxDOT
☐ I do business with TxDOT
☐ i could benefit monetarily from the project or other item about which I am commenting
The environmental review, consultation, and other actions required by applicable Federal environmental laws for this

project are being, or have been, carried-out by TxDOT pursuant to 23 U.S.C. 327 and a Memorandum of

Understanding dated December 16, 2014, and executed by FHWA and TxDOT.

ADDRESS:

CITY:



Proposed Intersection Improvement
State Highway (SH) 78 (Garland Road/East Grand Avenue) at Gaston Avenue
Dallas County, Texas
CSJ: 0009-02-067
November 13, 2018

The Texas Department of Transportation is seeking your comments on the proposed project. All written comments are welcome. All written comments must be postmarked by November 28, 2018.

· Please Print
I live 1/2 wite from the 3 @ intersection
and travel thru this intusection many time
every day, Option 2 must improve to the
For read who live and work in Eas
Declas needaccess to Lakenood. The
majorstreets (Garland, Grand, and
Casar ) are me designed to const the
to FAC. I do not vant traffic apring
thus actual neighborhood streets I
do not consider Estona neighborhood St
Joston is like live Oak or Ross, These street
are designed to convitation into down to
250267
(Per Texas Transportation Code, §201.811(a)(5)): check each of the following boxes that apply to you:
☐ I am employed by TxDOT
☐ I do business with TxDOT
☐ I could benefit monetarily from the project or other item about which I am commenting
The environmental review, consultation, and other actions required by applicable Federal environmental laws for this project are being, or have been, carried-out by TxDOT pursuant to 23 U.S.C. 327 and a Memorandum of

NAME: SUSON SKOKENS

Understanding dated December 16, 2014, and executed by FHWA and TxDOT.

ADDRESS



Proposed Intersection Improvement
State Highway (SH) 78 (Garland Road/East Grand Avenue) at Gaston Avenue
Dallas County, Texas
CSJ: 0009-02-067
November 13, 2018

Please Print
I Do not have an issue with the idea
that the intersection needs to be improved, But
I do not understand why we do not have
an option to encourage traffic to flow south
on TX 78 to US 30 as the preterred voute juto
towntown - This option practically and visually
encourages more traffic to flow south from 178
and tion onto Easton, and through the neighborhood
into downtown. We will live with this aimendment
for so Years. The city wants to improve
guality of the in the neighborhood 5 - Sec Cokumbia
Bike lane project. Why would we not have an
(Per Texas Transportation Code, §201.811(a)(5)): check each of the following boxes that apply to you:
☐ I am employed by TxDOT
☐ I do business with TxDOT
I could benefit monetarily from the project or other item about which I am commenting
The environmental review, consultation, and other actions required by applicable Federal environmental laws for this project are being, or have been, carried-out by TxDOT pursuant to 23 U.S.C. 327 and a Memorandum of Understanding dated December 16, 2014, and executed by FHWA and TxDOT.
NAME: Steve Putnam
Address

option that makes the easiest (preferred) route into	Š
	1
Downtown be 18 - 150 - 100 want traffic to af this option Clearly you want traffic to	
flow on Gaston - I live on the stife I am not	
Flow on Gaston. I live on Gaston, more traffic flow on Gaston. I live on Gaston, more traffic is not good for my quality of life. I am not saying the intersection should not be improved.	
But if we are spending the many to do it,	
Shouldn't improving neighbor hood goality of	
DVIOVANT IM DIOVING VICIGITIES D	-77
ite be of equal consideration to traffic flour	J
Stamp Here	

TXDOT DALLAS DISTRICT OFFICE
ATTN: LANI MARSHALL, P.E., CSJ 0009-02-067, SH 78
4777 E. U.S. HIGHWAY 80
MESQUITE, TEXAS 75150-6643



Proposed Intersection Improvement
State Highway (SH) 78 (Garland Road/East Grand Avenue) at Gaston Avenue
Dallas County, Texas
CSJ: 0009-02-067
November 13, 2018

The Texas Department of Transportation is seeking your comments on the proposed project. All written comments are welcome. All written comments must be postmarked by November 28, 2018.

Please Print

THE TURN LAND INTO CANES ChicKEN  SHOULD BE BlockedAND Access through  Stop Light AT STARBUCKS
SHOULD BE BlockedAND Access through
Stop Light AT STARBUCKS
<u> </u>
(Per Texas Transportation Code, §201.811(a)(5)): check each of the following boxes that apply to you:
□ ! am employed by TxDOT
$\square$ I do business with TxDOT $\square$ I could benefit monetarily from the project or other item about which I am commenting
The environmental review, consultation, and other actions required by applicable Federal environmental laws for this project are being, or have been, carried-out by TxDOT pursuant to 23 U.S.C. 327 and a Memorandum of Understanding dated December 16, 2014, and executed by FHWA and TxDOT.
NAME: Steve MeeNTS
Address:

CITY:



Proposed Intersection Improvement
State Highway (SH) 78 (Garland Road/East Grand Avenue) at Gaston Avenue
Dallas County, Texas
CSJ: 0009-02-067
November 13, 2018

The Texas Department of Transportation is seeking your comments on the proposed project. All written comments are welcome. All written comments must be postmarked by November 28, 2018.

Please Print I live on GASTON. The only Thing
The Garland (GRAND - GASTON intersection needs  ARE one or two TRAFFIC lights to slow tenting said  Allow pedestrians passage. That should not a  sequire 5 million to Rudich. The green sepa toughted  as the Garland (GRAND - GASTON intersection needs  as the Garland (GRAND - GASTON intersection needs  Allow pedestrians passage. That should not a  as the Garland (GRAND - GASTON intersection needs  Allow pedestrians passage. That should not a  as the Garland (GRAND - GASTON intersection needs  Allow pedestrians passage. That should not a  as the Garland (GRAND - GASTON intersection needs  Allow pedestrians passage. That should not a  as the Garland (GRAND - GASTON intersection needs  Allow pedestrians passage. That should not a  as the Garland (GRAND - GASTON intersection needs  Allow pedestrians passage. That should not a  as the Garland (GRAND - GASTON intersection needs  Allow pedestrians passage. That should not a  as the Garland (GRAND - GASTON intersection needs  Allow pedestrians passage. That should not a  as the Garland (GRAND - GASTON intersection needs)  Allow pedestrians passage. That should not a  as the Garland (GRAND - GASTON intersection needs)  Allow pedestrians passage. That should not a  as the Garland (GRAND - GASTON intersection needs)  Allow pedestrians passage. That should not a  as the Garland (GRAND - GASTON intersection needs)  Allow pedestrians passage. That should need to be a separation need to be
No for Proposed option 2
Paston Ave, is Already over congested and does not reed to be come a sport hyway 78 porte, Gaston is mostly Residencial please help on the following boxes that apply to you:
☐ I am employed by TxDOT ☐ I do business with TxDOT ☐ I could benefit monetarily from the project or other item about which I am commenting
The environmental review, consultation, and other actions required by applicable Federal environmental laws for this project are being, or have been, carried-out by TxDOT pursuant to 23 U.S.C. 327 and a Memorandum of Understanding dated December 16, 2014, and executed by FHWA and TxDOT.  NAME: $SimonLewis$

ADDRESS:

CITY:



Proposed Intersection Improvement
State Highway (SH) 78 (Garland Road/East Grand Avenue) at Gaston Avenue
Dallas County, Texas
CSJ: 0009-02-067
November 13, 2018

Please Print
I am opposed to Option NO. 2 because it will
ove builden baston ave. It will torce those that
Wish to stay on Grand to take a left in
order to do 30.
1950, the traffic from Garland Grund to 130
will be bucked up and force traffic through
the residential neighborhood- without a
midering of the bridge traffic will most
definitely by deed up onto winstead.
Please listen to the residents - we do not
Want this common option!
(Per Texas Transportation Code, §201.811(a)(5)): check each of the following boxes that apply to you:
☐ I am employed by TxDOT
☐ I do business with TxDOT
I could benefit monetarily from the project or other item about which I am commenting
The environmental review, consultation, and other actions required by applicable Federal environmental laws for the project are being, or have been, carried-out by TxDOT pursuant to 23 U.S.C. 327 and a Memorandum Understanding dated December 16, 2014, and executed by FHWA and TxDOT.
NAME: Shannon Cahalan
ADDRESS



Proposed Intersection Improvement
State Highway (SH) 78 (Garland Road/East Grand Avenue) at Gaston Avenue
Dallas County, Texas
CSJ: 0009-02-067
November 13, 2018

The Texas Department of Transportation is seeking your comments on the proposed project. All written comments are welcome. All written comments must be postmarked by November 28, 2018.

Please Print There Looks to be too much emphase on eastband
Gustand turning worth anto baston. Very few cars do that You are
Charleson att a westhound love to Garland road heading toward
I - 30 - 3-down to I lanca. This will fore Care unto Gaston
or Wington. You should focus on keeping traffic Flowing Wighton
on tractand hand This is the widest Road and can handle
must at the traffic. Option 2 will flood take wood with
Cars trains to get would this new congestion area.
Once the Light turns orden bresk hand total it will shart
blocking the traffic trings anto baston. It hopes there only
about 10 cars will fit who the 2 two loves before blocking
the basker traffic This will cause people to Tung of Gent
ante weatherd.
(Per Texas Transportation Code, §201.811(a)(5)): check each of the following boxes that apply to you:
☐ I am employed by TxDOT
☐ I do business with TxDOT
☐ I could benefit monetarily from the project or other item about which I am commenting
The environmental review, consultation, and other actions required by applicable Federal environmental laws for this project are being, or have been, carried-out by TxDOT pursuant to 23 U.S.C. 327 and a Memorandum of Understanding dated December 16, 2014, and executed by FHWA and TxDOT.
NAME: ScotlBurnett
ADDRESS:

CITY:



Proposed Intersection Improvement
State Highway (SH) 78 (Garland Road/East Grand Avenue) at Gaston Avenue
Dallas County, Texas
CSJ: 0009-02-067
November 13, 2018

Please Print					11/13/18
My nan	ne is	Sarah	Papert	and I	
live at					
I sur	port	"0p	tion 2	11 as	proposed.
My has	band	had'	a at	ended	a
previous	pul	olic	hearin	gan	4
we p	revious	sty (ar	d from	2 De	beginning)
hoth '	Supp	07+ 1	Optio	n 2."	
I curl	ently	trave	1 mi	oug th	is intersection
every	day	and	feel	A 8	option 2
will pro	ovide	the	best	flow	and
Safety	10	local	resid	dents.	
1	mank	- you			
(Per Texas Transportation (	Codo 6001 911	(a)/E)): abaak aa	sh of the following	haves that apply	to ways
☐ I am employed by TxD01		(a)(5)). Check ea	on or the following	boxes that apply	to you.
☐ I do business with TxDO	Γ				
☐ I could benefit monetari	ly from the proje	ct or other item a	ibout which I am o	ommenting	
The environmental review, project are being, or hav Understanding dated Dece	ve been, carried	d-out by TxDOT	pursuant to 23	U.S.C. 327 and	
	Name:	Sara	n Pape	rt	
	Address:				



Proposed Intersection Improvement
State Highway (SH) 78 (Garland Road/East Grand Avenue) at Gaston Avenue
Dallas County, Texas
CSJ: 0009-02-067
November 13, 2018

Please Print
Please Say No to Option 2. I realize it is more
work for tex Dot to go with the alternative aption
but it is worth it for the Dallas community &
specifically for the safety o vibrancy of Lakersood
that we lave! The of Gastan / Garland intersects
is dangerors- specifically for those turning into the
shopping center (Starbucks/Raising Canet) & directing
more Fratir down Gaston is going to rost lives.
People cannot turn into the YMCA how without
denger of being hit.
All we ast is for a 4-way stoplisht that equally
directs trade down the 8 lave Goard The o you'll
protect lakewood for generations.
(Per Texas Transportation Code, §201.811(a)(5)): check each of the following boxes that apply to you:
☐ I am employed by TxDOT
☐ I do business with TxDOT
☐ I could benefit monetarily from the project or other item about which I am commenting
The environmental review, consultation, and other actions required by applicable Federal environmental laws for this project are being, or have been, carried-out by TxDOT pursuant to 23 U.S.C. 327 and a Memorandum of Understanding dated December 16, 2014, and executed by FHWA and TxDOT.
NAME: Sava Knuholz
ADDRESS:



Proposed Intersection Improvement
State Highway (SH) 78 (Garland Road/East Grand Avenue) at Gaston Avenue
Dallas County, Texas
CSJ: 0009-02-067
November 13, 2018

Please Print I Support Option 2. The current
intersection is prorty designed and
dangerous, particularly with the new
businesses that have come to the area.
option 2 presents a safer option,
that Still keeps East Ballas Connected,
respects the flow of traffic of
commuters and maken the intersection
Sales. The current meral lanes
are confusing and contribute to accidents
Please Proceed with option 2 for the good
of all East Dallas residents. Thankyou.
(Per Texas Transportation Code, §201.811(a)(5)): check each of the following boxes that apply to you:
☐ I am employed by TxDOT
☐ I do business with TxDOT
☐ I could benefit monetarily from the project or other item about which I am commenting
The environmental review, consultation, and other actions required by applicable Federal environmental laws for this project are being, or have been, carried-out by TxDOT pursuant to 23 U.S.C. 327 and a Memorandum of Understanding dated December 16, 2014, and executed by FHWA and TxDOT.
NAME: Sara Chelette
Address:

Subject: Crooked 3G project from TxDOT

To: Whom it may concern,

I oppose Option 2 mainly because of the lack of transparency that was offered in the process to the public from TxDOT. I know that if you are part of that devious process than you do not care for my reason, so I decided to add a litany of reasons below for your review or likely crooked dismissal. These reasons are dealing with public safety, and standards of how a residential street is defined; these reasons are not dealing with backroom-politics so try and keep up as there is no cash reward for completion of reading.

- I Oppose Option 2 because it does not maintain a straight alignment for Garland/Grand.
- I Oppose Option 2 because it will divert traffic onto Gaston Avenue
- I Oppose Option 2 because it will cause cut-through traffic through my neighborhood by over-burdening Gaston Avenue.
- I Oppose Option 2 because it disrupts the 50/50 daily balance of traffic through this intersection and will cause increased traffic on Gaston Avenue.
- I Oppose Option 2 because the large radius curve from Garland to Gaston is unsafe and causes accidents as drivers turn in and out of the local businesses at the intersection.
- I Oppose Option 2 because it diverts traffic through our historic neighborhoods.
- I Oppose Option 2 because it prevents safe walkability in our neighborhoods and to surrounding local businesses such as Lakewood Shopping Center, Whole Foods, and the YMCA.
- I Oppose Option 2 because it prevents my children from safely walking to school at Lipscomb, Long, or Woodrow Wilson and to our area parks and recreation facilities.
- I Oppose Option 2 because additional traffic on Gaston prevents me from being able to turn on and off of Gaston Avenue into my residence or into my neighborhood.
- I Oppose Option 2 because it ignores the historic character of State Highway 78.
- I Oppose Option 2 because it threatens ongoing Complete Streets projects such as the Columbia/Abrams and Richmond projects.

- I Oppose Option 2 because TxDOT has not performed a Community Impact
  Assessment to fully understand and address the impacts beyond the
  boundaries of the intersection.
- I Oppose Option 2 because it disrupts access to I-30.
- I Oppose Option 2 because it will divert large commercial truck traffic off of Garland/Grand (a designated truck route) and onto Gaston Avenue which is NOT a truck route.
- I Oppose Option 2 because it is NOT the community preferred plan and TxDOT has ignored public feedback for 2 years, including the public written comments submitted following their January 2018 meeting which overwhelmingly Opposed Option 2.
- It threatens ongoing Complete Streets projects such as the Columbia/Abrams and Richmond projects.
- TxDOT has not performed a Community Impact Assessment to fully understand and address the impacts beyond the boundaries of the intersection.
- It disrupts access to I-30.
- It will divert large commercial truck traffic off of Garland/Grand (a
  designated truck route) and onto Gaston Avenue, which is NOT a truck route.
- It is NOT the community preferred plan and TxDOT has ignored public feedback for 2 years, including the public written comments submitted following their January 2018 meeting which overwhelmingly Opposed Option 2.

Sincerely,

Ronald M. Lamb



Proposed Intersection Improvement
State Highway (SH) 78 (Garland Road/East Grand Avenue) at Gaston Avenue
Dallas County, Texas
CSJ: 0009-02-067
November 13, 2018

Please Print Option I's six straight lanes at the Garland
Rd. East grand merge will incoase speeds.
because drivers in both directions will be
trying to beat the light.
Option 2 will encourage
drivers to show down and thus increase both pedestry
and vehicle safety.
Option I does not fix the
current jeft turn merge problem from East Grand
anto Gaston, where the two garland Rd. to Gaston
lanes intersect.
Currently southbound traffic on
Garland Rd, has two James onto gaston, and option ?
does not increase that number.
(Per Texas Transportation Code, §201.811(a)(5)): check each of the following boxes that apply to you:
☐ i am employed by TxDOT
☐ I do business with TxDOT
☐ I could benefit monetarily from the project or other item about which I am commenting
The environmental review, consultation, and other actions required by applicable Federal environmental laws for this project are being, or have been, carried-out by TxDOT pursuant to 23 U.S.C. 327 and a Memorandum of Understanding dated December 16, 2014, and executed by FHWA and TxDOT.
NAME: Robert G. Hoque
Address:



Proposed Intersection Improvement
State Highway (SH) 78 (Garland Road/East Grand Avenue) at Gaston Avenue
Dallas County, Texas
CSJ: 0009-02-067
November 13, 2018

The Texas Department of Transportation is seeking your comments on the proposed project. All written comments are welcome. All written comments must be postmarked by November 28, 2018.

Please Print he presentation made no mention of the tradeoffs
be tween the options considered, Nary disappointing
Supporters of Option ? Seemed to believe that commuters would experience moderated travel times. This was not supported by any dutu, and it seems anlikely, given the other bottlemecks on Guston Ave.
would experience moderad coul Fines. This
was not supported by any duta, and it seems anlikely,
given the other bottlemecks on Guston Ave.
Opponents of Option 2 expect worsening frafile
on Gaston WITHDUT any attendant benefit
to commuters. Sadly this seems more
likely. Better to leave as-is!
· · · · · · · · · · · · · · · · · · ·
(Per Texas Transportation Code, §201.811(a)(5)): check each of the following boxes that apply to you:
☐ I am employed by TxDOT
☐ I do business with TxDOT
☐ I could benefit monetarily from the project or other item about which I am commenting
The environmental review, consultation, and other actions required by applicable Federal environmental laws for this project are being, or have been, carried-out by TxDOT pursuant to 23 U.S.C. 327 and a Memorandum of Understanding dated December 16, 2014, and executed by FHWA and TxDOT.

Robert Farrier

NAME:

ADDRESS:



Proposed Intersection Improvement
State Highway (SH) 78 (Garland Road/East Grand Avenue) at Gaston Avenue
Dallas County, Texas
CSJ: 0009-02-067
November 13, 2018

The Texas Department of Transportation is seeking your comments on the proposed project. All written comments are welcome. All written comments must be postmarked by November 28, 2018.

Please Print	I oppose	OPTION 2	since Traff	ic will	Be dive	ted
through	au neight	norhood ple	ady ares b	undened	day loca	al terfic.
In addition	1) THE LO	ig curve in	hich dive	to Hw	1 48 W	6astan
is really	dangerou	I dive	in this pr	ca fag	uenky 1 a	nol
have w	itnessed as	cidents + v	neer - misse	2 00 V	14Merous	constan
WITH THE	new vetail	1 this i	nesection	wen	eed muc	h more
Contol	of traffic	to reduce	2 traffic o	and be	p he vet	ail
and a	ssoluted of	eas more	e walkab	le. t	tw78 she	seld .
be the	natural u	ay facts o	get to I	36 + D	own-Town	n Dallas -
A Can	rolled Light	t would in	hale alot	of ser	1se and	help
Contol	the huse	amount of	tastic in	an al	ready by	usy
mtesee	eton				1	/

(Per Texas Transportation Code, §201.811(a)(5)): check each of the following boxes that apply to you:

I am employed by TxDOT

☐ I do business with TxDOT

☐ I could benefit monetarily from the project or other item about which I am commenting

The environmental review, consultation, and other actions required by applicable Federal environmental laws for this project are being, or have been, carried-out by TxDOT pursuant to 23 U.S.C. 327 and a Memorandum of Understanding dated December 16, 2014, and executed by FHWA and TxDOT.

NAME: Richard Brownjohn
ADDRESS:

CITY:



Proposed Intersection Improvement
State Highway (SH) 78 (Garland Road/East Grand Avenue) at Gaston Avenue
Dallas County, Texas
CSJ: 0009-02-067
November 13, 2018

Please Print	A5 4	resident	who	*wels	this	Intersection
duly,	T. do v	of tens to	want	a single	Secon	1 longer
to ges	to an	y destination	ien.	I SUPPO	BY OP	TON #2
It is	pedestr:	an. Frie	nelly,	Mas less	lishts	causins
	ngestia	100	e in	access to	etho	r I30
	raston.	This o	project		ready	GEM 8
through	on the	Frading			ne.	opposition
to it	has	been mi	sinfor		out m	en i et
the .	le fails	4	presa		benef	icial to
411	-cas.	I ho	pe to	see thi	s bus	v and
Scary	Whersen	chin im	1		( -	
(Per Texas Transport	ation Code, §2	201.811(a)(5)); che	eck each of	the following boxes	that apply to	vou:
☐ I am employed by					11.2	
☐ I do business with						
☐ I could benefit mo	netarily from t	he project or other	item about	which I am comme	nting	
The environmental re project are being, o Understanding dated	or have been	, carried-out by	TxDOT purs	uant to 23 U.S.C.		
		NAME:	(Zer	ne Borre	ra	
	А	DDRESS:				



Proposed Intersection Improvement
State Highway (SH) 78 (Garland Road/East Grand Avenue) at Gaston Avenue
Dallas County, Texas
CSJ: 0009-02-067
November 13, 2018

Please Print
I fully support Option 2, and trust the process that has taken
place to get us there. Tx Dut has done an incredible job engineering a safer intersection for pedestrians, cyclist
and commuters.
(Per Texas Transportation Code, §201.811(a)(5)): check each of the following boxes that apply to you:
☐ I am employed by TxDOT ☐ I do business with TxDOT
☐ I could benefit monetarily from the project or other item about which I am commenting
The environmental review, consultation, and other actions required by applicable Federal environmental laws for this project are being, or have been, carried-out by TxDOT pursuant to 23 U.S.C. 327 and a Memorandum of Understanding dated December 16, 2014, and executed by FHWA and TxDOT.
NAME: Rebekah Shamsa
Address:

## **REASONS TO OPPOSE OPTION 2 - SUMMARY**

## PLEASE CHOOSE ANY & ALL POINTS THAT ARE IMPORTANT TO YOU.

FEEL FREE TO ADD PERSONAL COMMENTS AND CONCERNS. TO BE COUNTED: EACH ATTENDEE MUST PRESENT CONCERNS AT THE MEETING BY SPEAKING AND/OR SUBMITTING THEM IN WRITING AT THE MEETING. (repeating issues is encouraged)

AT THE MEETING BY SPEAKING AND/OR SUBMITTING THEM IN WRITING AT THE MEETING. (repeating issu	es is encouraged
1 Oppose Option 2 hacause it does not maintain a straight alignment for Garland/Grand	

- Oppose Option 2 because it will divert more traffic and congestion onto Gaston Avenue which is <u>already</u> over-burdened.
- I Oppose Option 2 because it is NOT the community preferred plan. TxDOT made this false proclamation after only 1 meeting where design options were shown to a very limited group. And TxDOT has <u>ignored</u> public feedback for 2 years, including a petition of nearly 700 opposing Option 2, as well as formal public written comments submitted during and following their December 2016 meeting and the January 2018 meeting which overwhelmingly Opposed Option 2.
- Oppose Option 2 because it will cause cut-through traffic through my neighborhood by over-burdening Gaston Avenue.
  - I Oppose Option 2 because it disrupts the 50/50 daily balance of traffic through this intersection and will cause increased traffic on Gaston Avenue.
  - I Oppose Option 2 because the large radius curve from Garland to Gaston is unsafe and causes accidents as drivers turn in and out of the local businesses at the intersection.
- I Oppose Option 2 because it does not allow direct access into businesses such as the LOT and Local Traveler and instead requires drivers to make a U-Turn.
- Oppose Option 2 because it diverts traffic through our Old East Dallas historic neighborhoods, which also represent the largest contiguous group of historic neighborhoods in the Southwest.
- Oppose Option 2 because it diverts even more dangerous traffic through Lakewood Shopping Center.
- Oppose Option 2 because it prevents safe walkability in our neighborhoods and to surrounding local businesses such as Lakewood Shopping Center, Whole Foods, community services, and the YMCA.
- I Oppose Option 2 because it prevents our children from safely walking or biking to school at Lipscomb, Long, or Woodrow Wilson, to the library, and to our area parks and recreation facilities.
- I Oppose Option 2 because additional traffic on Gaston prevents me from being able to safely turn on and off of Gaston Avenue into my own driveway or onto my own neighborhood streets.
- Oppose Option 2 because it ignores historic resources and potential of SH 78, the original Bankhead Hwy.
- Oppose Option 2 because it threatens the success of ongoing Complete Streets projects, such as the Columbia/Abrams and Richmond projects that promote calming traffic and improving safety for everyone.
  - I Oppose Option 2 because TxDOT has not performed a broad community impact assessment to fully understand and address the impacts beyond the boundaries of the intersection.
- Oppose Option 2 because it disrupts access to I-30.
  - I Oppose Option 2 because it will divert large commercial truck traffic off of Garland/Grand (a designated truck route) and onto Gaston Avenue which is NOT a truck route.

#### **REASONS TO OPPOSE OPTION 2**

# THESE ARE JUST OPTIONS - PLEASE CHOOSE AND READ ANY POINTS THAT ARE IMPORTANT TO YOU AND FEEL FREE TO ADD PERSONAL COMMENTS AND CONCERNS

- 1 Oppose Option 2 because it does not maintain a straight alignment for Garland/Grand.
- Oppose Option 2 because it will divert traffic onto Gaston Avenue
- I Oppose Option 2 because it will cause cut-through traffic through my neighborhood by overburdening Gaston Avenue.
  - I Oppose Option 2 because it disrupts the 50/50 daily balance of traffic through this intersection and will cause increased traffic on Gaston Avenue.
  - I Oppose Option 2 because the large radius curve from Garland to Gaston is unsafe and causes accidents as drivers turn in and out of the local businesses at the intersection.
  - I Oppose Option 2 because it does not allow direct access into businesses such as the LOT and Local Traveler and instead requires drivers to make a U-Turn.
- I Oppose Option 2 because it diverts traffic through our historic neighborhoods.
  - I Oppose Option 2 because it diverts traffic through Lakewood Shopping Center
  - I Oppose Option 2 because it prevents safe walkability in our neighborhoods and to surrounding local businesses such as Lakewood Shopping Center, Whole Foods, and the YMCA.
  - I Oppose Option 2 because it prevents my children from safely walking to school at Lipscomb,

    Long, or Woodrow Wilson and to our area parks and recreation facilities.
  - I Cippose Option 2 because additional traffic on Gaston prevents me from being able to turn
    on and off of Gaston Avenue into my residence or into my neighborhood.
  - I Oppose Option 2 because it ignores the historic character of State Highway 78.
  - I Oppose Option 2 because it threatens ongoing Complete Streets projects such as the Columbia/Abrams and Richmond projects.
  - I Oppose Option 2 because TxDOT has not performed a Community Impact Assessment to fully understand and address the impacts beyond the boundaries of the intersection.
  - IC)ppose Option 2 because it disrupts access to I-30.
  - I Oppose Option 2 because it will divert large commercial truck traffic off of Garland/Grand (a designated truck route) and onto Gaston Avenue which is NOT a truck route.
  - I Oppose Option 2 because it is NOT the community preferred plan and TxDOT has ignored public feedback for 2 years, including the public written comments submitted following their January 2018 meeting which overwhelmingly Opposed Option 2.

VICKERS (UNNINGHAM



Proposed Intersection Improvement
State Highway (SH) 78 (Garland Road/East Grand Avenue) at Gaston Avenue
Dallas County, Texas
CSJ: 0009-02-067
November 13, 2018

Please Print
I HAVE LIVED IN FOREST ALLS FOR ALMOST
30 YEARS. THIS IS THE BEST PLAN FOR
THIS INTERSECTION!
INEIL PLANNED!
I VOTE FOR + SUPPORT 2
Shanh Gu!
(Per Texas Transportation Code, §201.811(a)(5)): check each of the following boxes that apply to you:
□ I am employed by TxDOT □ I do business with TxDOT □ I could benefit monetarily from the project or other item about which I am commenting
The environmental review, consultation, and other actions required by applicable Federal environmental laws for this project are being, or have been, carried-out by TxDOT pursuant to 23 U.S.C. 327 and a Memorandum of Understanding dated December 16, 2014, and executed by FHWA and TxDOT.
NAME: RANDOLPH P. KALIC LIRES HIGGI
NAME:
Address:



Proposed Intersection Improvement
State Highway (SH) 78 (Garland Road/East Grand Avenue) at Gaston Avenue
Dallas County, Texas
CSJ: 0009-02-067
November 13, 2018

The Texas Department of Transportation is seeking your comments on the proposed project. All written comments are welcome. All written comments must be postmarked by November 28, 2018.

All Witten comments must be postmarked by november 26, 2016.
Please Print I have lived in the area for
44 yrs. As for the extensive pedestrian
Walkuans on the Southside I think that is
a waste. The few pelestrians are the homeless
Who camp on the southwest side of White Rock
Creck below the spillway
<u> </u>
(Per Texas Transportation Code, §201.811(a)(5)): check each of the following boxes that apply to you:
☐ i am employed by TxDOT
□ I do business with TxDOT
$\square$ I could benefit monetarily from the project or other item about which I am commenting
The environmental review, consultation, and other actions required by applicable Federal environmental laws for this project are being, or have been, carried-out by TxDOT pursuant to 23 U.S.C. 327 and a Memorandum of Understanding dated December 16, 2014, and executed by FHWA and TxDOT.
NAME: Ralph Taite
Address:

CITY:



Proposed Intersection Improvement
State Highway (SH) 78 (Garland Road/East Grand Avenue) at Gaston Avenue
Dallas County, Texas
CSJ: 0009-02-067
November 13, 2018

Please Print
In support option#2
As a resident of Forest Hills, I drive Garland to Gaston
multiple times a day to bakehold frep. School, Words Foods;
and my office downtown (as and back). If forland to
Gaston gres to a single lane I will take wintered to
Looling 60 to Lakewood Blud.
I am also an axid cyclist, Option 2 will superfunproke
podestolar and my clong access. Not chosed of of then
2 will endanger cyclists and force more traffic through
the heart of takeninde
(Per Texas Transportation Code, §201.811(a)(5)): check each of the following boxes that apply to you:  □ I am employed by TxDOT  □ I do business with TxDOT
☐ I could benefit monetarily from the project or other item about which I am commenting
The environmental review, consultation, and other actions required by applicable Federal environmental laws for this project are being, or have been, carried-out by TxDOT pursuant to 23 U.S.C. 327 and a Memorandum of Understanding dated December 16, 2014, and executed by FHWA and TxDOT.
NAME: POLCE TO MOSON
Address:



Proposed Intersection Improvement
State Highway (SH) 78 (Garland Road/East Grand Avenue) at Gaston Avenue
Dallas County, Texas
CSJ: 0009-02-067
November 13, 2018

The Texas Department of Transportation is seeking your comments on the proposed project. All written comments are welcome. All written comments must be postmarked by November 28, 2018.

All written comments must be postmarked by November 28, 2018.
Please Print Putting 29K cars/dup on 695ton
groups the most dange our street in Fast
Add the sportsiffe.
1X1015 constantly shifting statements
reduced its CRDIBILITY to rero.
(Par Tarra Transportation Ondo COO4 O44/aV5)); also also add a fall a size fall and a fa
(Per Texas Transportation Code, §201.811(a)(5)): check each of the following boxes that apply to you: □ I am employed by TxDOT □ I do business with TxDOT
□ I could benefit monetarily from the project or other item about which I am commenting
The environmental review, consultation, and other actions required by applicable Federal environmental laws for this project are being, or have been, carried-out by TxDOT pursuant to 23 U.S.C. 327 and a Memorandum of Understanding dated December 16, 2014, and executed by FHWA and TxDOT.  NAME:

ADDRESS:

CITY:



Proposed Intersection Improvement
State Highway (SH) 78 (Garland Road/East Grand Avenue) at Gaston Avenue
Dallas County, Texas
CSJ: 0009-02-067
November 13, 2018

Please Print I am a home owner near the intersection of East Goans
Garland Road, and Gaston, I dige through that intersection weekly,
if not daily.
Knowing that the level of toatfic will continue to increase
along with population growth, I am in tovor of a solution that
has the least adverse impact on traffic Flow, safely, and
Lakewood lifestyle
Having driven thousands of miles in France, I strongly
advocate the use of a round about (traffic circle)
as a practical option. Those not used to them may be
skeptical but my experiences both in Texas and Europe, make
me extremely confident that a roundabout (OPTION 3) would
permit a smooth flow, reduce congestion, and be user triendly
(Per Texas Transportation Code, §201.811(a)(5)); check each of the following boxes that apply to you:
☐ I am employed by TxDOT
☐ I do business with TxDOT
☐ I could benefit monetarily from the project or other item about which I am commenting
The environmental review, consultation, and other actions required by applicable Federal environmental laws for this project are being, or have been, carried-out by TxDOT pursuant to 23 U.S.C. 327 and a Memorandum of Understanding dated December 16, 2014, and executed by FHWA and TxDOT.
NAME: Phil Mayfield
Address:



Proposed Intersection Improvement
State Highway (SH) 78 (Garland Road/East Grand Avenue) at Gaston Avenue
Dallas County, Texas
CSJ: 0009-02-067
November 13, 2018

Please Print	
LANOW AS	ESIDENTS OF THE PROJECT OPTION#2
	PATRICK LIEBY AMY WANDSTRAT
☐ I am employed by TxDOT☐ I do business with TxDOT	(5)): check each of the following boxes that apply to you:
The environmental review, consultation, and project are being, or have been, carried- Understanding dated December 16, 2014, a	other actions required by applicable Federal environmental laws for this out by TxDOT pursuant to 23 U.S.C. 327 and a Memorandum of and executed by FHWA and TxDOT.
NAME:	
Address:	
City:	STATE: ZIP:



Proposed Intersection Improvement
State Highway (SH) 78 (Garland Road/East Grand Avenue) at Gaston Avenue
Dallas County, Texas
CSJ: 0009-02-067
November 13, 2018

Please Print OPP 0 SE JPTION 2
(Per Texas Transportation Code, §201.811(a)(5)); check each of the following boxes that apply to you:
<ul> <li>I am employed by TxDOT</li> <li>I do business with TxDOT</li> <li>I could benefit monetarily from the project or other item about which I am commenting</li> </ul>
The environmental review, consultation, and other actions required by applicable Federal environmental laws for this project are being, or have been, carried-out by TxDOT pursuant to 23 U.S.C. 327 and a Memorandum of Understanding dated December 16, 2014, and executed by FHWA and TxDOT.  NAME: VICKERS CUNDING GHAMME
Address:



Proposed Intersection Improvement
State Highway (SH) 78 (Garland Road/East Grand Avenue) at Gaston Avenue
Dallas County, Texas
CSJ: 0009-02-067
November 13, 2018

The Texas Department of Transportation is seeking your comments on the proposed project. All written comments are welcome. All written comments must be postmarked by November 28, 2018.

Please Print
2 oppose Option 2.
<u> </u>
(Per Texas Transportation Code, §201.811(a)(5)): check each of the following boxes that apply to you: □ I am employed by TxDOT □ I do business with TxDOT □ I could benefit monetarily from the project or other item about which I am commenting
The environmental review, consultation, and other actions required by applicable Federal environmental laws for this project are being, or have been, carried-out by TxDOT pursuant to 23 U.S.C. 327 and a Memorandum of Understanding dated December 16, 2014, and executed by FHWA and TxDOT.
NAME: Donna Canning Da

ADDRESS

CITY



Proposed Intersection Improvement
State Highway (SH) 78 (Garland Road/East Grand Avenue) at Gaston Avenue
Dallas County, Texas
CSJ: 0009-02-067
November 13, 2018

Please Print I strongly oppose option 2, and I strongly
support the community preferred plan, Option I.
VP T T that could see a seek and a fall a vind haven that could be
(Per Texas Transportation Code, §201.811(a)(5)): check each of the following boxes that apply to you: □ I am employed by TxDOT
□ I do business with TxDOT
☐ I could benefit monetarily from the project or other item about which I am commenting
The environmental review, consultation, and other actions required by applicable Federal environmental laws for this project are being, or have been, carried-out by TxDOT pursuant to 23 U.S.C. 327 and a Memorandum of Understanding dated December 16, 2014, and executed by FHWA and TxDOT.
NAME: MACK MORRES
Appress



Proposed Intersection Improvement
State Highway (SH) 78 (Garland Road/East Grand Avenue) at Gaston Avenue
Dallas County, Texas
CSJ: 0009-02-067
November 13, 2018

Please Print
I support option 2. I think it is ridiculous that we,
are still discussing this.
Traffic on braston was set in Stone 50+ years ago
stores and it is for too late to change it.
The last thing we need is to force traffic into
the neighborhoods on SH78 (where it is uncontrolled)
versus heeping it moving on baston where it is
much better controlled.
Gaston has been a mess as long as I have lived
bere and I have trouble believing people who occur
homes there didn't know it when they bought
them.
(Per Texas Transportation Code, §201.811(a)(5)): check each of the following boxes that apply to you:
☐ I am employed by TxDOT
□ I do business with TxDOT
☐ I could benefit monetarily from the project or other item about which I am commenting
The environmental review, consultation, and other actions required by applicable Federal environmental laws for this project are being, or have been, carried-out by TxDOT pursuant to 23 U.S.C. 327 and a Memorandum of Understanding dated December 16, 2014, and executed by FHWA and TxDOT.
NAME: Wils Benson
ADDRESS



Proposed Intersection Improvement
State Highway (SH) 78 (Garland Road/East Grand Avenue) at Gaston Avenue
Dallas County, Texas
CSJ: 0009-02-067
November 13, 2018

The Texas Department of Transportation is seeking your comments on the proposed project. All written comments are welcome. All written comments must be postmarked by November 28, 2018.

Please Print OVer (Per Texas Transportation Code, §201.811(a)(5)): check each of the following boxes that apply to you: □ I am employed by TxDOT ☐ I do business with TxDOT I could benefit monetarily from the project or other item about which I am commenting The environmental review, consultation, and other actions required by applicable Federal environmental laws for this project are being, or have been, carried-out by TxDOT pursuant to 23 U.S.C. 327 and a Memorandum of

Understanding dated December 16, 2014, and executed by FHWA and TxDOT.

NAME:

CITY:

ADDRESS:



Proposed Intersection Improvement
State Highway (SH) 78 (Garland Road/East Grand Avenue) at Gaston Avenue
Dallas County, Texas
CSJ: 0009-02-067
November 13, 2018

The Texas Department of Transportation is seeking your comments on the proposed project. All written comments are welcome. All written comments must be postmarked by November 28, 2018.

Please Print
I support option I because its the logical
TX DOT option- I do not believe 13
men sitting at a table decided upon
option 2 and are not the voice for
our neighborhood. Diverting more traffic
onto Guston so someones commute is
shorter 15n't the right decision for a
bommunity artery. The Dublic plus not
involved in this process and its
apparent tonight at this neeting
that the publics voice was not
heard or listered to,
(Per Texas Transportation Code, §201.811(a)(5)): check each of the following boxes that apply to you:
☐ I am employed by TxDOT
☐ I do business with TxDOT
☐ I could benefit monetarily from the project or other item about which I am commenting
The environmental review, consultation, and other actions required by applicable Federal environmental laws for this project are being, or have been, carried-out by TxDOT pursuant to 23 U.S.C. 327 and a Memorandum of

Nancy Wilson

Understanding dated December 16, 2014, and executed by FHWA and TxDOT.

NAME:

CITY:

ADDRESS:



Proposed Intersection Improvement
State Highway (SH) 78 (Garland Road/East Grand Avenue) at Gaston Avenue
Dallas County, Texas
CSJ: 0009-02-067
November 13, 2018

Please Print
I fully support Option 2 - it is a much safer design - and allows for traffic flow while improving pedestrian
access and green space.
This design HAS ATREADY been through the public hearing
process- and was approved by the public. The grap of
THE
misquided reasons why Opton 2 should be stopped.
It is not tricker a small wealthy commonty to
had hostage a public project that will greatly infrare
a dangerous intersection Especially when their reasoning
is flawed.
(Per Texas Transportation Code, §201.811(a)(5)): check each of the following boxes that apply to you:
☐ I am employed by TxDOT
☐ I do business with TxDOT
☐ I could benefit monetarily from the project or other item about which I am commenting
The environmental review, consultation, and other actions required by applicable Federal environmental laws for this project are being, or have been, carried-out by TxDOT pursuant to 23 U.S.C. 327 and a Memorandum of Understanding dated December 16, 2014, and executed by FHWA and TxDOT.
NAME: Mikila Zhovski
Address



Proposed Intersection Improvement
State Highway (SH) 78 (Garland Road/East Grand Avenue) at Gaston Avenue
Dallas County, Texas
CSJ: 0009-02-067
November 13, 2018

All Written comments must be postmarked by November 28, 2018.
Please Print It is impenators we have better
and sater trattio flow throughour 36
Shortdo Detrons
FAR EAST Dallas of over 60000 folks week to
commutes via 36 to employment conten
Also two intersection is the action to
a lange part of EALT Dollar - it weights
be aesthetically improved.
2/50 padestman bike as need saten acress/2 grows and crossing this intensection
(Per Texas Transportation Code, §201.811(a)(5)): check each of the following boxes that apply to you:
☐ I am employed by TxDOT ☐ I do business with TxDOT
☐ I could benefit monetarily from the project or other item about which I am commenting
The environmental review, consultation, and other actions required by applicable Federal environmental laws for this project are being, or have been, carried-out by TxDOT pursuant to 23 U.S.C. 327 and a Memorandum of Understanding dated December 16, 2014, and executed by FHWA and TxDOT.
NAME: MIKENURRE
Address:



Proposed Intersection Improvement
State Highway (SH) 78 (Garland Road/East Grand Avenue) at Gaston Avenue
Dallas County, Texas
CSJ: 0009-02-067
November 13, 2018

Please Print The protion#Z1's a great improvement
Honk in for your work to improve East Dall
(Per Texas Transportation Code, §201.811(a)(5)): check each of the following boxes that apply to you:
☐ I am employed by TxDOT
☐ I do business with TxDOT
☐ I could benefit monetarily from the project or other item about which I am commenting
The environmental review, consultation, and other actions required by applicable Federal environmental laws for this project are being, or have been, carried-out by TxDOT pursuant to 23 U.S.C. 327 and a Memorandum of Understanding dated December 16, 2014, and executed by FHWA and TxDOT.
NAME: Melane 4 hito
ADDRESS:



Proposed Intersection Improvement
State Highway (SH) 78 (Garland Road/East Grand Avenue) at Gaston Avenue
Dallas County, Texas
CSJ: 0009-02-067
November 13, 2018

The Texas Department of Transportation is seeking your comments on the proposed project. All written comments are welcome. All written comments must be postmarked by November 28, 2018.

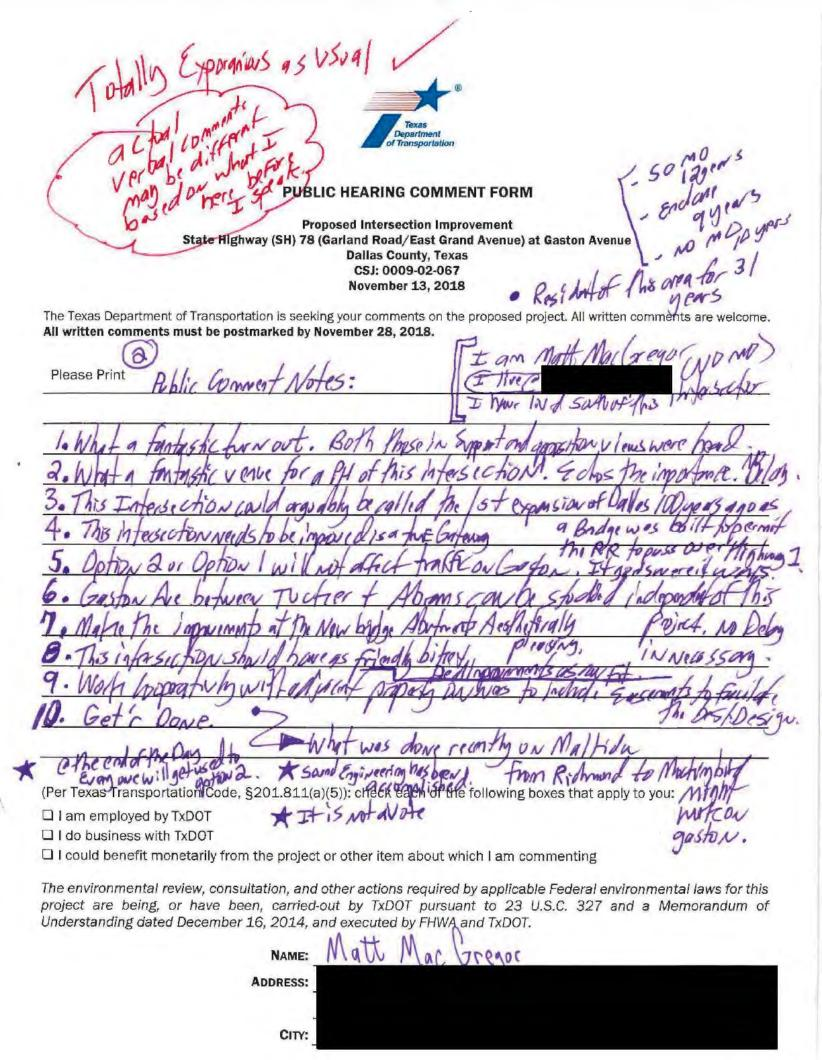
Please Print I oppose Option 2. DOption 2 is NOT-the preferred community
plan-it does not reflect community-wide concerns, and TxDOT was applied a very
small notification radius particularly for the 1st 2 meetings where so called desistants
reflected a very narrow sample of those directly impacted. TXDOT has ignored public
fieldback for 2 years. @ Tx DOT has performed NO analysis of the community import
This lack of community analysis 15 regigent. @ Option 2 does not
maintain a balance of traffic volumes by blocking the direct link between
Galland Rd and East Grand. Option 2 funces traffic onto Gaston even Though
DOT'S own traffic projections show E. Grand will eventually need to carry
greater traffic them Gaston. Maintain the straight alignment for Garland-
Grand. @ Gaston is OVEN- Capacity TODAY while E. Grand's 6 lanes are
under-capacity. Furneling more traffic onto Gaston & disconsaging traffic onto
Gand is regregat to safety and long-term efficient use of E. Grand.
(Per Texas Transportation Code, §201.811(a)(5)): check each of the following boxes that apply to you:
(Per Texas Transportation Code, §201.811(a)(5)): check each of the following boxes that apply to you:
[] I am employed by TxDOT [Focus on safety for all-not speed for
□ I do business with TXDOT a few Which is the ONLY focus of option 2
☐ I could benefit monetarily from the project or other item about which I am commenting
The environmental review, consultation, and other actions required by applicable Federal environmental laws for this
project are being, or have been, carried-out by TxDOT pursuant to 23 U.S.C. 327 and a Memorandum of
Understanding dated December 16, 2014, and executed by FHWA and TxDOT.
NAME: Melanic Vanlandinaham

Address:



Proposed Intersection Improvement
State Highway (SH) 78 (Garland Road/East Grand Avenue) at Gaston Avenue
Dallas County, Texas
CSJ: 0009-02-067
November 13, 2018

Please Print Observations Made befor Public Commit period
1. Improved lane alignment + storage is provided
2. I moved bike and pedachian space is pravided.
3. Full traffic signal bontrol will belo slow traffict inprove Safety.
4. Traffic at this infersection today favors Goston gowardly. This opton
down he same. Traffic on Goston from Notice to Weststorit
to Redmand About can be shalled Logarthy.
5. Work to move all utilities / overhead to a tode the sidewalk
to impace site lives. Preferably bitelly out of anniew loves suport
6. Inoute Asstrate Treatment of the New Bridge Abutments & colours
7. White upoperative for TCP to have portinues from during construction
as bestor possible figher construction have at Road Pld gassings
(Per Texas Transportation Code, §201.811(a)(5)): check each of the following boxes that apply to you:
(Per Texas Transportation Code, §201.811(a)(b)): check each of the following boxes that apply to you:  □ I am employed by TxDOT
☐ I do business with TxDOT
☐ I could benefit monetarily from the project or other item about which I am commenting
The environmental review, consultation, and other actions required by applicable Federal environmental laws for this project are being, or have been, carried-out by TxDOT pursuant to 23 U.S.C. 327 and a Memorandum of Understanding dated December 16, 2014, and executed by FHWA and TxDOT.
NAME: Matt Mac Grenor
Address:



Matt Mar Gregor Really a Valid downert PLEASE CHOOSE ANY & ALL POINTS THAT ARE IMPORTANT TO Y FEEL FREE TO ADD PERSONAL COMMENTS AND CONCERNS. TO BE COUNTED: EACH ATTENDEE MUST PRESENT CONCERNS AT THE MEETING BY SPEAKING AND/OR SUBMITTING THEM IN WRITING AT THE MEETING. (repeating issues is encouraged) I Oppose Option, 2 because it does not maintain a straight alignment for Garland/Grand. I Oppose Option 2 because it will divert more traffic and congestion onto Gaston Avenue which is already in a crown dates more foots. over-burdened. I Oppose Option 2 because it is NOT the community preferred plan. TxDOT made this false proclamation after only 1 meeting where design options were shown to a very limited group. And TxDOT has ignored public feedback for 2 years, including a petition of nearly 700 opposing Option 2, as well as formal public written comments submitted during and following their December 2016 meeting and the January 2018 meeting which overwhelmingly Opposed Option 2. I Oppose Option 2 because it will cause cut-through traffic through my neighborhood by over-burdening I Oppose Option 2 because it disrupts the 50/50 daily balance of traffic through this intersection and will cause increased traffic on Gaston Avenue. I Oppose Option 2 because the large radius curve from Garland to Gaston is unsafe and causes accidents as drivers turn in and out of the local businesses at the intersection. 51 my I Oppose Option 2 because it does not allow direct access into businesses such as the LOT and Local Traveler and instead requires drivers to make a UtTurn I Oppose Option 2 because it diverts traffic through our Old East Dallas historic neighborhoods, which also represent the largest contiguous group of historic neighborhoods in the Southwest. 💢 I Oppose Option 2 because it diverts even more dangerous traffic through Lakewood Shopping Center 15. The sume trastit I Oppose Option 2 because it prevents safe walkability in our neighborhoods and to surrounding local businesses such as Lakewood Shopping Center, Whole Foods, community services, and the YMO I Oppose Option 2 because it prevents our children from safely warking or biking to school at Lipscomb, Long, or Woodrow Wilson, to the library, and to our area parks and recreation facilities. Oppose Option 2 because additional traffic on Gaston prevents me from being able to safely turnion and

off of Gaston Avenue into my own driveway or onto my own neighborhood streets,

understand and address the impacts beyond the boundaries of the intersection,

truck route) and onto Gaston Avenue - which is NOT a truck route.

I Oppose Option 2 because it disrupts a see

I Oppose Option 2 because it ignores historic resources and potential of SH 78, the original Bankhead Hwy.

Columbia/Abrams and Richmond projects that promote calming traffic and improving safety for everyone

I Oppose Option 2 because it will divert large commercial truck traffic off of Garland/Grand (a designated

Band a Bitce Rather

I Oppose Option 2 because in threatens the success of agoing Complete Streets projects, such as the

I Oppose Option 2 because TxDOT has not performed a broad community impact assessment to fully



Proposed Intersection Improvement
State Highway (SH) 78 (Garland Road/East Grand Avenue) at Gaston Avenue
Dallas County, Texas
CSJ: 0009-02-067
November 13, 2018

Please Print
I am an East Dallas resident with serious concerns
about the proposal for option 2. While I gave with
the piposes of the project, I find the proposal counter
productive to achieving the needs artlined. Greating a large
radius cure convecting Gaston to Grarland will simply
increase the traffic burden into our right borhad by, in effect
centing an increased speed on-vamp. This "improvement"
would only be seen as such if Gaston Are were widered
beyond the intersection with adjoining frontage on both
sides. The correct proposal acts Redustrians, bikers, and
shopers at risk and meanwhile leaving a primary thorough
to down fown under utilized, Granel Are.
(Day Tayon Transportation Code SOO4 O44/aVE)); about and afthe following house that made to your
(Per Texas Transportation Code, §201.811(a)(5)): check each of the following boxes that apply to you:  ☐ I am employed by TxDOT
□ I do business with TxDOT
I could benefit monetarily from the project or other item about which I am commenting
The environmental review, consultation, and other actions required by applicable Federal environmental laws for this project are being, or have been, carried-out by TxDOT pursuant to 23 U.S.C. 327 and a Memorandum of Understanding dated December 16, 2014, and executed by FHWA and TxDOT.
NAME: Matt Henry
Address:



Proposed Intersection Improvement
State Highway (SH) 78 (Garland Road/East Grand Avenue) at Gaston Avenue
Dallas County, Texas
CSJ: 0009-02-067
November 13, 2018

Please Print I think option 2 is
process. Please Start The
v — — — — — — — — — — — — — — — — — — —
· · · · · · · · · · · · · · · · · · ·
(Per Texas Transportation Code, §201.811(a)(5)): check each of the following boxes that apply to you:  I am employed by TxDOT  I do business with TxDOT
□ I could benefit monetarily from the project or other item about which I am commenting  The environmental review, consultation, and other actions required by applicable Federal environmental laws for this project are being, or have been, carried-out by TxDOT pursuant to 23 U.S.C. 327 and a Memorandum of Understanding dated December 16, 2014, and executed by FHWA and TxDOT.
NAME: Mary Weir
Address:



Proposed Intersection Improvement
State Highway (SH) 78 (Garland Road/East Grand Avenue) at Gaston Avenue
Dallas County, Texas
CSJ: 0009-02-067
November 13, 2018

Please Print
I completely trust the engineers and experts
of Ix Dot to have some the proper due diligence
+ studies in order to protect the citizens
of east pains Both inside & outside
Defluir vehicles.
The Right on Garland Rd - For the past 8.
years and I Rave been awazed how well the traffic
Allows in the mornings & evening. Option 2
seggis very well thought out to benefit All in
The community - including our,
CHILDREN + grandchildren who have to spend
Way too much time in the car.
(Des Texas Tennes de la Code COOA COA (a)/F\\\ abelle a la code coa la companya (baranca de la companya de la c
(Per Texas Transportation Code, §201.811(a)(5)): check each of the following boxes that apply to you:
□ I am employed by TxDOT □ I do business with TxDOT
☐ I could benefit monetarily from the project or other item about which I am commenting
The environmental review, consultation, and other actions required by applicable Federal environmental laws for this project are being, or have been, carried-out by TxDOT pursuant to 23 U.S.C. 327 and a Memorandum of Understanding dated December 16, 2014, and executed by FHWA and TxDOT.
NAME: MARY SCHAAR
ADDRESS:



Proposed Intersection Improvement
State Highway (SH) 78 (Garland Road/East Grand Avenue) at Gaston Avenue
Dallas County, Texas
CSJ: 0009-02-067
November 13, 2018

The Texas Department of Transportation is seeking your comments on the proposed project. All written comments are welcome. All written comments must be postmarked by November 28, 2018.

Please Print (Per Texas Transportation Code, §201.811(a)(5)): check each of the following boxes that apply to you: ☐ I am employed by TxDOT ☐ I do business with TxDOT ☐ I could benefit monetarily from the project or other item about which I am commenting The environmental review, consultation, and other actions required by applicable Federal environmental laws for this project are being, or have been, carried-out by TxDOT pursuant to 23 U.S.C. 327 and a Memorandum of Understanding dated December 16, 2014, and executed by FHWA and TxDOT. **ADDRESS:** 



Proposed Intersection Improvement
State Highway (SH) 78 (Garland Road/East Grand Avenue) at Gaston Avenue
Dallas County, Texas
CSJ: 0009-02-067
November 13, 2018

The Texas Department of Transportation is seeking your comments on the proposed project. All written comments are welcome. All written comments must be postmarked by November 28, 2018.

Please Print Jan Mainly Concerned with a coss
to I30 From Garland Rd. It seems to
me that Option 2 sufficiently Addresses
that Access. Iam interested in The
environ Mestal impact on the creek that
TUNS along the liquor Store parking lot.
I would like it to be enhanced as
much as possible. I am also interested
IN as many sidewalks and pedest Rian
CPOSSWalks as possible
It seems to me that Option 2 soffi-
ciatly addresses my concerns
(Per Texas Transportation Code, §201.811(a)(5)): check each of the following boxes that apply to you:
□ I am employed by TxDOT □ I do business with TxDOT
I could benefit monetarily from the project or other item about which I am commenting
The environmental review, consultation, and other actions required by applicable Federal environmental laws for this

project are being, or have been, carried-out by TxDOT pursuant to 23 U.S.C. 327 and a Memorandum of

Understanding dated December 16, 2014, and executed by FHWA and TxDOT.

ADDRESS:

a. A. I
PUBLIC HEARING COMMENT FORM  Proposed Intersection Improvement  State Highway (SH)  Proposed Intersection Improvement  78 (Garland Road/East Grand Avenue) at Gaston Avenue  Dallas County, Texas  CSJ: 0009-02-067  November 13, 2018  The Texas Department of Transportation is seeking your comments on the proposed project. All written comments are welcome.  All written comments must be postmarked by November 28, 2018.
Please Print I oppose prop 2. At-stop is more
que Unite Rall tolls a short cut
Heights, Surs Ave, 3 PEAK Suburlan
HASTURIC Districts.
We are in the process in Julias
program to shrink 36/1000s to 4
Shopping Center and Main Deep Ellur
(Per Texas Transportation Code, §201.811(a)(5)): check each of the following boxes that apply to you:
I am employed by TXDOT MORE Traffic down mystreet 1
☐ I do business with TxDOT ☐ I could benefit monetarily from the project or other item about which I am commenting
The environmental review, consultation, and other actions required by applicable Federal environmental laws for this project are being, or have been, carried-out by TxDOT pursuant to 23 U.S.C. 327 and a Memorandum of Understanding dated December 16, 2014, and executed by FHWA and TxDOT.
NAME: Mantha Heimberg Chain Beautitietin
Address Comm.
PARTIES.
Cir



Proposed Intersection Improvement
State Highway (SH) 78 (Garland Road/East Grand Avenue) at Gaston Avenue
Dallas County, Texas
CSJ: 0009-02-067
November 13, 2018

The Texas Department of Transportation is seeking your comments on the proposed project. All written comments are welcome. All written comments must be postmarked by November 28, 2018.

lease Print
KEED OUR KIDS SAFE!
THERE WAVE BOON ACCIDENTS
an own LAWN DIE TO
SPEEDING GASTON NE.
TRAFFIC
RUSH HOUN LOOKS LIKE
GASTON 13 A MIGHWAY
PROTECT CITIZENS BY
KEEPING NEIGHBORHOOD
SMOGTS SLOWON
And Auon STATE STUTE
TO SERVE THEN PURPOSI
er Texas Transportation Code, §201.811(a)(5)): check each of the following boxes that apply to you:
I am employed by TxDOT
I do business with TxDOT
I could benefit monetarily from the project or other item about which I am commenting
e environmental review, consultation, and other actions required by applicable Federal environmental laws for t

project are being, or have been, carried-out by TxDOT pursuant to 23 U.S.C. 327 and a Memorandum of

SCHNEIDE

Understanding dated December 16, 2014, and executed by FHWA and TxDOT.

NAME:

CITY:

ADDRESS:



Proposed Intersection Improvement
State Highway (SH) 78 (Garland Road/East Grand Avenue) at Gaston Avenue
Dallas County, Texas
CSJ: 0009-02-067
November 13, 2018

,
Please Print
I am so impressed with the thoroughness
of your process Kudas to your entire
team for all of your attention to the
many details!
I am stotally in support of Option 2.
Dease stay strong and keep this plan
in places 1
Keep East Dallas connected!
* A lot of folks think it is a hard left turn from
(Per Texas Transportation Code, §201.811(a)(5)): check each of the following boxes that apply to you:
I am employed by TXDOT Garland to Grand, Consider tixing your
all do business with TXDOT Two arrows to reflect that it goes
□ I could benefit monetarily from the project or other item about which I amycommenting
The environmental review, consultation, and other actions required by applicable Federal environmental laws for this project are being, or have been, carried-out by TxDOT pursuant to 23 U.S.C. 327 and a Memorandum of Understanding dated December 16, 2014, and executed by FHWA and TxDOT.
NAME: Marci Dorak
Address:



Proposed Intersection Improvement
State Highway (SH) 78 (Garland Road/East Grand Avenue) at Gaston Avenue
Dallas County, Texas
CSJ: 0009-02-067
November 13, 2018

Please Print
No on Prop 2 - Where did this come
from? and what about the close stat on
Easton is too crowded already and there
are clear options with less disruption to
the neuthbor hoods
I Wish I coald stay but misanderstood
the start time.
The community doesn't want it Use
Groud-it is built for the troffic - 450
i + 1
(Per Texas Transportation Code, §201.811(a)(5)): check each of the following boxes that apply to you:
□ I am employed by TxDOT
□ I do business with TxDOT
☐ I could benefit monetarily from the project or other item about which I am commenting
The environmental review, consultation, and other actions required by applicable Federal environmental laws for this project are being, or have been, carried-out by TxDOT pursuant to 23 U.S.C. 327 and a Memorandum of Understanding dated December 16, 2014, and executed by FHWA and TxDOT.
NAME: / iz Wally
Address:



Proposed Intersection Improvement
State Highway (SH) 78 (Garland Road/East Grand Avenue) at Gaston Avenue
Dallas County, Texas
CSJ: 0009-02-067
November 13, 2018

Please Print I am a resident of the Halywood Santa Movica
Neighborhood, We are a Dallas Conservation Overlay District, and
it is a beautiful, quaint part of Dulas. We have Exbrand running
beside our neighborhood (Highway 78) It is VERY LOUD,
whilti speeding is the Norm, with MANY 18 wheelers - right
beside our beautiful Tennison Park in also through 2
school zones (5 schools sit on or near E. Grand - Lunia, Spanish Hou
Mata Elem, Solar Prep, and Mt. Auburn ) In addition, Samuel Gran
Remeation Center runs many after school programs. We do not
need any Plan which sends MORE Traffit our way, or to have
people culting through. We are FOR Option 2). The intergection
heeds reworking - but we resent the notion that because we
are already a State highway - that our kids don't matter!
(Per Texas Transportation Code, §201.811(a)(5)): check each of the following boxes that apply to you:
□ I am employed by TxDOT
<ul> <li>□ I do business with TxDOT</li> <li>□ I could benefit monetarily from the project or other item about which I am commenting</li> </ul>
T could belief thorietarily from the project of other item about which rain commenting
The environmental review, consultation, and other actions required by applicable Federal environmental laws for this project are being, or have been, carried-out by TxDOT pursuant to 23 U.S.C. 327 and a Memorandum of Understanding dated December 16, 2014, and executed by FHWA and TxDOT.
NAME: Linda Roldes
Address



Proposed Intersection Improvement
State Highway (SH) 78 (Garland Road/East Grand Avenue) at Gaston Avenue
Dallas County, Texas
CSJ: 0009-02-067
November 13, 2018

Please Print
I'd like 10 see the addition of
a decil lone for Starbucks.
(D. T T
(Per Texas Transportation Code, §201.811(a)(5)): check each of the following boxes that apply to you:  Liam employed by TxDOT
Li I do business with TxDOT
☐ I could benefit monetarily from the project or other item about which I am commenting
The environmental review, consultation, and other actions required by applicable Federal environmental laws for this project are being, or have been, carried-out by TxDOT pursuant to 23 U.S.C. 327 and a Memorandum of Understanding dated December 16, 2014, and executed by FHWA and TxDOT.
NAME: Lynda Olymon
Address:



Proposed Intersection Improvement
State Highway (SH) 78 (Garland Road/East Grand Avenue) at Gaston Avenue
Dallas County, Texas
CSJ: 0009-02-067
November 13, 2018

The Texas Department of Transportation is seeking your comments on the proposed project. All written comments are welcome.  All written comments must be postmarked by November 28, 2018.  EVERY PESIDENT Show & Be invited to Be heard - Included Postmarked  Please Print A Strateght Alignment with Better Traffic Control Would be Better
The Change to Option 2 is better
but not quite yet what I
believe woold be a Safe Change
to the current intersection. Glad to Sex
a Circle has been dropped. The fact that
people work bike drive and use the Public
Transit System of the Bus needs a Safe solution
Some Suggestions could be a more Straight
intersection make E. Grand Remain 3 lanes the
2 turn lanes is a good Idea or perhaps one turn kne
invite all the aparthers residents to these meets (Per Texas Transportation Code, §201.811(a)(5)): check each of the following boxes that apply to you: hot just by
□ Lam employed by TxDOT
LI do business with TXDOT Residents of houses & Apartnerts & LI could benefit monetarily from the project or other item about which I am commenting Business owners need to be consulted
The environmental review, consultation, and other actions required by applicable Federal environmental laws for this project are being, or have been, carried-out by TxDOT pursuant to 23 U.S.C. 327 and a Memorandum of Understanding dated December 16, 2014, and executed by FHWA and TxDOT.
NAME: Linda T Nordeck
Apprece

CITY:



Proposed Intersection Improvement
State Highway (SH) 78 (Garland Road/East Grand Avenue) at Gaston Avenue
Dallas County, Texas
CSJ: 0009-02-067
November 13, 2018

Please Print
Option #2 is a housile and nonequitable plan. Caston is
already an uncederly sope street and option #2 would only make
cit wise. We've seen several deaths from accidents on Easter and
Innov it will only uncuase in open the well to pass. There
has to be a better spletting and one that also wen't
bundamentally change Sakewood as we sknow it.
Let's go lack to use aroung board and come up with
a saper and equitable solution ibn au sides of East Dallas.
<del>-</del>
(Per Texas Transportation Code, §201.811(a)(5)): check each of the following boxes that apply to you:
☐ I am employed by TxDOT ☐ I do business with TxDOT
☐ I could benefit monetarily from the project or other item about which I am commenting
The environmental review, consultation, and other actions required by applicable Federal environmental laws for this project are being, or have been, carried-out by TxDOT pursuant to 23 U.S.C. 327 and a Memorandum of Understanding dated December 16, 2014, and executed by FHWA and TxDOT.
NAME: Jula Stubia
Address:

Option #2 is not a solution for all of East Dallas. It's a one sided solution that is harmful to those of us on the other side of the intersection.

For those of you in favor of Option #2 claiming we're disingenuously using safety as our argument, I live on Gaston and in the 6 years we've been in our house, we've seen three people die, a car upside down in our front yard, and dozens of accidents.

For those that say, I'm conflating the problems on Gaston with the intersection. You're wrong. Intersections are built to control and maintain the flow of traffic.

For those that say, Gaston has been and always will have a lot of traffic and it needs more lights or speed control to fix the issue. Correct, but with each death I've witnessed in my yard, I've called the city to ask them how many people have to die for them to fix the problem? I was told each time that the City will not add more lights or speed bumps b/c Gaston is a major thoroughfare.

For those, including TxDot, that say more traffic will not be pushed onto Gaston. Show me an example of a similar intersection to back that data up. The truth is, you can't b/c there isn't another intersection like Option #2 in all of Dallas so TxDot saying more traffic will not pile up, isn't honest. It's a guess based on assumptions not facts. It doesn't take an expert to look at the designs to see that Option #2 will undoubtedly push more traffic onto Gaston.

For those you in favor of Option #2 and touting Mark Clayton's support as important and relevant. Mark Clayton lives on Buckner and b/c of that, isn't able to look at this objectively. His personal interests have outweighed his ability to also take his Lakewood constituents into consideration and in my opinion, needs to recuse himself from any part of the decision making b/c of his personal interests.

My husband or myself take my daughter to school at St Johns daily and we're more than willing to spend an extra 30 seconds in the car at the 3G intersection if that means those on the other side of the 3G will be safer.

Option #2 is not an equitable solution for all parties.



Proposed Intersection Improvement
State Highway (SH) 78 (Garland Road/East Grand Avenue) at Gaston Avenue
Dailas County, Texas
CSJ: 0009-02-067
November 13, 2018

Please Print
I live in the Enerald Isle neighborhood and an
in whole hearted savor of Option 2. This is by far the
pest choice as sor as trustic flow, safety + long-tern
benofit to the area. Please nove forward with Option 2.
Thank You
Las List
- rue lagues
· · · · · · · · · · · · · · · · · · ·
(Per Texas Transportation Code, §201.811(a)(5)): check each of the following boxes that apply to you:
□ 1 am employed by TxDOT
☐ I do business with TxDOT
☐ I could benefit monetarily from the project or other item about which I am commenting
The environmental review, consultation, and other actions required by applicable Federal environmental laws for this
project are being, or have been, carried-out by TxDOT pursuant to 23 U.S.C. 327 and a Memorandum of Understanding dated December 16, 2014, and executed by EHWA and TxDOT.
In Part
NAME: Lee lafert
Address:



Proposed Intersection Improvement
State Highway (SH) 78 (Garland Road/East Grand Avenue) at Gaston Avenue
Dallas County, Texas
CSJ: 0009-02-067
November 13, 2018

Please Print
PLEASE REFRAIN FROM DIRECTING MORE TRAFFIC
DNTO GASTON AVE. PLEASE KEED A STANDARD
LIGHT ON THE INTERSECTION AND DIVERT
TRAFFIC DUTO GRAND AVENUE WITH FEWER
PEOPLE AND BETTER ACCOMMODATION.
(Per Texas Transportation Code, §201.811(a)(5)): check each of the following boxes that apply to you:
☐ I am employed by TxDOT ☐ I do business with TxDOT
☐ I could benefit monetarily from the project or other item about which I am commenting
The environmental review, consultation, and other actions required by applicable Federal environmental laws for this project are being, or have been, carried-out by TxDOT pursuant to 23 U.S.C. 327 and a Memorandum of Understanding dated December 16, 2014, and executed by FHWA and TxDOT.
NAME: LEWIS
Address:



Proposed Intersection Improvement
State Highway (SH) 78 (Garland Road/East Grand Avenue) at Gaston Avenue
Dallas County, Texas
CSJ: 0009-02-067
November 13, 2018

The Texas Department of Transportation is seeking your comments on the proposed project. All written comments are welcome. All written comments must be postmarked by November 28, 2018.

Please Print
I oppose option 2 because it does not
maintain a straight alignment for Garland/Grand.
Foppose Option 2 because it will cause
over-burdening Gaston Avenue
I appose Option2 because the large radius curv
from Garland to Gazton is unsade and coroses
accidents as drivers form in and out of the local
businesses at the intersection and because
It, will divert 19-wheelers of Garland Grand an
onto Gaston Avenue Courier is NOT a truckrouse)
(Per Texas Transportation Code, §201.811(a)(5)): check each of the following boxes that apply to you:
☐ I am employed by TxDOT ☐ I do business with TxDOT
☐ I could benefit monetarily from the project or other item about which I am commenting
The environmental review, consultation, and other actions required by applicable Federal environmental laws for this project are being, or have been, carried-out by TxDOT pursuant to 23 U.S.C. 327 and a Memorandum of Understanding dated December 16, 2014, and executed by FHWA and TxDOT.
NAME: Laura Shuey

ADDRESS:

CITY:



Proposed Intersection Improvement
State Highway (SH) 78 (Garland Road/East Grand Avenue) at Gaston Avenue
Dallas County, Texas
CSJ: 0009-02-067
November 13, 2018

Please Print
It makes no sense at all to funnel most
of the traffic up Gaston, Gaston has two
lanes each direction kno turn lanes, East
Grand has 3 lanes each direction bike lanes
and turn lanes (raston is already over crowded
and dangerous as nommuters switzer around
residents attemting to turn onto their
Streets or driveways. The fact that
only notion 2 is on display tells me
that you have made up your minds
and have no interest in what the
Community saus.
(Per Texas Transportation Code, §201.811(a)(5)): check each of the following boxes that apply to you:
☐ I am employed by TxDOT
☐ I do business with TxDOT
☐ I could benefit monetarily from the project or other item about which I am commenting
The environmental review, consultation, and other actions required by applicable Federal environmental laws for this project are being, or have been, carried-out by TxDOT pursuant to 23 U.S.C. 327 and a Memorandum of Understanding dated December 16, 2014, and executed by FHWA and TxDOT.
NAME: LAURA KOPPANG
Address:



Proposed Intersection Improvement
State Highway (SH) 78 (Garland Road/East Grand Avenue) at Gaston Avenue
Dallas County, Texas
CSJ: 0009-02-067
November 13, 2018

The Texas Department of Transportation is seeking your comments on the proposed project. All written comments are welcome. All written comments must be postmarked by November 28, 2018.

Please P	rint
lve	lived in Dallas my entire life (57 pms) and have
bee	in driving through this intersection for 35 years.
Ch	e proposed option 2 is ideal for eliminating the
fr	whic brouble the option I proposal makes little
Sh	se and creates the illusion of a problem that
00	resn't exist!
	Option 2
	(5 C/O O d
er Texas	Transportation Code, §201.811(a)(5)): check each of the following boxes that apply to you:
	nployed by TxDOT
	siness with TxDOT benefit monetarily from the project or other item about which I am commenting
ne enviro	onmental review, consultation, and other actions required by applicable Federal environmental laws for th

project are being, or have been, carried-out by TxDOT pursuant to 23 U.S.C. 327 and a Memorandum of

Understanding dated December 16, 2014, and executed by FHWA and TxDOT.

NAME:

ADDRESS:



Proposed Intersection Improvement
State Highway (SH) 78 (Garland Road/East Grand Avenue) at Gaston Avenue
Dallas County, Texas
CSJ: 0009-02-067
November 13, 2018

Please Print
I oppose option 2 because it will down more traffic and
congustion onto Easton which is already over burdened
1 oppose Option 2 breage it disrupts the 50/60 daily
outo Gastran
(Per Texas Transportation Code, §201.811(a)(5)): check each of the following boxes that apply to you:
☐ I am employed by TxDOT
☐ I do business with TxDOT
I could benefit monetarily from the project or other item about which I am commenting
The environmental review, consultation, and other actions required by applicable Federal environmental laws for this project are being, or have been, carried-out by TxDOT pursuant to 23 U.S.C. 327 and a Memorandum of Understanding dated December 16, 2014, and executed by FHWA and TxDOT.
NAME: Kristin Bayd
Address:



Proposed Intersection Improvement State Highway (SH) 78 (Garland Road/East Grand Avenue) at Gaston Avenue Dallas County, Texas CSJ: 0009-02-067 November 13, 2018

The Texas Department of Transportation is seeking your comments on t All written comments must be postmarked by November 28, 2018.	the proposed project. All written comments are welcome.
Please Print 2 support Option o	2 Do not let the
else.	the benefit of everyon
	1 0 0
Per Texas Transportation Code, §201.811(a)(5)): check each of t	the following boxes that apply to you:
I am employed by TxDOT I do business with TxDOT I could benefit monetarily from the project or other item about	.,,,,
The environmental review, consultation, and other actions require project are being, or have been, carried-out by TxDOT purs. Inderstanding dated December 16, 2014, and executed by FHW	uant to 23 U.S.C. 327 and a Memorandum of

ADDRESS: CITY:



Proposed Intersection Improvement
State Highway (SH) 78 (Garland Road/East Grand Avenue) at Gaston Avenue
Dallas County, Texas
CSJ: 0009-02-067
November 13, 2018

Please Print I oppose option 2. It will divent more
TRAFFIL ON TO AN ALREADY CONGESTED ROADWAY.
GASTON AVENUE MONE TRAFFIC IN OUR NEIGHBONHOODS
18 NOT SAFER. IT WILL DIMINISH THE WALKASILITY
OF MUNEIGHBORHOOD. IT WILL DIMINISH PROPERTY
VALUES. WE HAVE APEACEFUL, BEATIFUL NEICH BONHOOD
THAT ALREADY EXPERIENCES HIGH TRAFFIC FLOW.
EAST aRAD TO I-30. EAST aRNO HAS SIX WAS
ALREADY WITH A LARGE MEDIAN, AND IS A BETTER
CHOICE.
(Ber Terre Tremes and New Code COOM Odd/s)(E)); about a set of the City of the
(Per Texas Transportation Code, §201.811(a)(5)): check each of the following boxes that apply to you: □ I am employed by TxDOT
☐ I do business with TxDOT
$\square$ I could benefit monetarily from the project or other item about which I am commenting
The environmental review, consultation, and other actions required by applicable Federal environmental laws for this project are being, or have been, carried-out by TxDOT pursuant to 23 U.S.C. 327 and a Memorandum of Understanding dated December 16, 2014, and executed by FHWA and TxDOT.
NAME: KINBERLY BOYCE
Address:



Proposed Intersection Improvement
State Highway (SH) 78 (Garland Road/East Grand Avenue) at Gaston Avenue
Dallas County, Texas
CSJ: 0009-02-067
November 13, 2018

The Texas Department of Transportation is seeking your comments on the proposed project. All written comments are welcome. All written comments must be postmarked by November 28, 2018.

Please Print I support Option 1
I do not feel that our city Council person + the
Stake holders of residents of this Aven understand
the plans
Mot Enough public messaging about the meetings to understand there were meetings to attend.
I Am also on the Board of White RICK &MLA + Gastons weeds to be more sates
(Per Texas Transportation Code, §201.811(a)(5)): check each of the following boxes that apply to you:
□ I am employed by TxDOT □ I do business with TxDOT □ I could benefit monetarily from the project or other item about which I am commenting
The environmental review, consultation, and other actions required by applicable Federal environmental laws for this project are being, or have been, carried-out by TxDOT pursuant to 23 U.S.C. 327 and a Memorandum of Understanding dated December 16, 2014, and executed by FHWA and TxDOT.
NAME: KEN Halliday
Address:

CITY:



Proposed Intersection Improvement
State Highway (SH) 78 (Garland Road/East Grand Avenue) at Gaston Avenue
Dallas County, Texas
CSJ: 0009-02-067
November 13, 2018

Please Print / / / / / / /
Looked at The layout !!
I didn't see any improvement. The problem is Gaston
and Garland Rd. Grand Ave. has very little traffic in
comparison. I drive through this intersection multiple
Homes a day so I have pretty good feel of the congestion.
Gaston is a nightmare no matter what time of day it is.
Focus should be on improving and expanding lanes off
Gaston, Grand Ave only needs one turn and one
Huraugh lane
- W. Supers were
(Per Texas Transportation Code, §201.811(a)(5)): check each of the following boxes that apply to you:
☐ I am employed by TxDOT
☐ I do business with TxDOT
☐ I could benefit monetarily from the project or other item about which I am commenting
The environmental review, consultation, and other actions required by applicable Federal environmental laws for this project are being, or have been, carried-out by TxDOT pursuant to 23 U.S.C. 327 and a Memorandum of Understanding dated December 16, 2014, and executed by FHWA and TxDOT.
onderstanding dated becember 10, 2014, and executed by FRIVA and TXDOT.
NAME: KAREN Newton
ADDRESS:
Applicos.



Proposed Intersection Improvement
State Highway (SH) 78 (Garland Road/East Grand Avenue) at Gaston Avenue
Dallas County, Texas
CSJ: 0009-02-067
November 13, 2018

The Texas Department of Transportation is seeking your comments on the proposed project. All written comments are welcome. All written comments must be postmarked by November 28, 2018.

Please Print

I support DOTING
EAST Dullas needs + his project
The state of the s
LCFRT has no facts
O .
Dotin 2 provides truffic efficiency
Intersection is very diamellar
suggest an and staring Manufick
Support for Recestrians y cy 11575
Joins am womming
7
(Per Texas Transportation Code, §201.811(a)(5)): check each of the following boxes that apply to you:
☐ I am employed by TxDOT
☐ I do business with TxDOT
☐ I could benefit monetarily from the project or other item about which I am commenting

The environmental review, consultation, and other actions required by applicable Federal environmental laws for this project are being, or have been, carried-out by TxDOT pursuant to 23 U.S.C. 327 and a Memorandum of Understanding dated December 16, 2014, and executed by FHWA and TxDOT.

NAME: KAPEN DUEL
ADDRESS:

CITY:



Proposed Intersection Improvement
State Highway (SH) 78 (Garland Road/East Grand Avenue) at Gaston Avenue
Dallas County, Texas
CSJ: 0009-02-067
November 13, 2018

The Texas Department of Transportation is seeking your comments on the proposed project. All written comments are welcome.

All written comments must be postmarked by November 28, 2018.
Please Print Please take Option 2
and run with if. this
has taken way too Long!
Thanx
(Dev Texas Texas exterior Code 6204 044/eV/EV electronic file file in the file of the file
(Per Texas Transportation Code, §201.811(a)(5)): check each of the following boxes that apply to you:  ☐ I am employed by TxDOT  ☐ I do business with TxDOT
I could benefit monetarily from the project or other item about which I am commenting
The environmental review, consultation, and other actions required by applicable Federal environmental laws for this project are being, or have been, carried-out by TxDOT pursuant to 23 U.S.C. 327 and a Memorandum of Understanding dated December 16, 2014, and executed by FHWA and TxDOT.
NAME: P CHSCY
ADDRESS:



Proposed Intersection Improvement
State Highway (SH) 78 (Garland Road/East Grand Avenue) at Gaston Avenue
Dailas County, Texas
CSJ: 0009-02-067
November 13, 2018

The Texas Department of Transportation is seeking your comments on the proposed project. All written comments are welcome. All written comments must be postmarked by November 28, 2018,

All written comn Please Print	nents must be	a Hac	November 28, 20	018.			
				*			
		,					
			_				
					<u> </u>		
(Per Texas Trans	sportation Cod	ie, §201.811(a	)(5)): check ea	ch of the follow	ing boxes that	apply to you:	
☐ I am employe	-						
☐ i do business							
☐ I could benef	it monetarily t	rom the project	or other item a	ibout which I ai	m commenting	5	
	ing, or have	been, carried-	out by TxDOT	pursuant to	23 U.S.C. 32	l environmental 7 and a Memo	
		NAME:	Solie	Butte	1		

ADDRESS:

#### TXDOT

Regarding the Highway 78 at Gaston Intersection Project

My name is Julie Bentley,

I would like to thank TXDOT and the City of Dallas for working to improve the intersection of Highway 78 at Gaston/Garland/Grand. This intersection is dangerous and does not currently have a safe way for pedestrians or cyclists to cross from Gaston to Garland/Grand. I frequently travel through this intersection and am looking forward to the construction and completion of Option 2.

I have been following the public process and meetings provided by TXDOT for the last couple of years. I understand that Option 2 was selected as part of this public process. I also understand that slight adjustments have been made to the initial plans based on public input in subsequent meetings. This information is, and has been made available to the public on the TXDOT website.

There is a small group of individuals belonging to the Lakewood Citizens for Responsible Traffic (LCFRT) who are intentionally distributing false information regarding the public process and the option chosen. These individuals are garnering support for their petition based on the false information on the LCFRT website (<a href="https://www.lcfrt.org/options/">https://www.lcfrt.org/options/</a>) and their petition at (<a href="https://www.change.org/p/mark-clayton-stop-excessive-traffic-from-being-funneled-into-lakewood-demand-a-better-design-for-3g/">https://www.change.org/p/mark-clayton-stop-excessive-traffic-from-being-funneled-into-lakewood-demand-a-better-design-for-3g/</a>). The LCFRT falsely states that Option 2 causes Danger to Gaston Avenue- Removes direct access to I-30; Gaston is a residential street and already over capacity; Redistributes traffic flow onto residential streets; and removes a full lane of capacity from Garland to Grand. The LCFRT petition states that "The primary flaw with this proposal is that it encourages the main flow of commuter and commercial truck traffic to be pushed into a highly residential area....." This is another false statement. Option 2 allows traffic to flow in the patterns that have been in place for almost a century.

Although the LCFRT is a very vocal group, they are a minority and do not speak for the majority. The members of LCFRT have actively worked to obfuscate the truth. The LCFRT group had individuals accosting people at the polling locations during early voting. These individuals were telling the voters how TXDOT did not follow the public process and Option 2 was not actually chosen. LCFRT has sent their false propaganda out to 9 neighborhoods (not adjoining Gaston, Garland, or Grand), but have blocked those of us living in the adjoining neighborhoods from posting anything that would correct the false statements. LCFRT members have gone as far as to delete entire message streams when someone posted factual statements about the process.

These individuals don't want to make the intersection safe. Their goal is to make it more difficult to use Gaston to travel from one side of the lake to the other. The LCFRT is using future traffic estimates to state that Option 2 will direct more traffic onto Gaston. This is another false statement. Traffic will increase proportionately to the population increase in Dallas. LCFRT members have stated in numerous posts on Next Door that drivers will just follow the road onto Gaston because it is easier than going Grand to Highway 30. This assertion that drivers will just follow the road (regardless of destination) is not only insulting it is ludicrous. The 2 most vocal individuals of LCFRT have been in Dallas for less than 5 years. They have no idea about traffic patterns or the history of traffic in Dallas. Gaston has never



been a quiet residential street. It was Highway 67 for almost a century. Gaston was and is the main through fare from downtown Dallas to the Lake and Garden District. The 1936 Conoco Street and Highway Map shows Gaston as Highway 67 before it was combined with Highway 30 in a bypass around Dallas.

The LCFRT group asserts that they speak for the community. They do not take into consideration the individuals who live in the 600 apartments/condos (accessed on Gaston) within 2 blocks of the 3G intersection. They don't take into consideration the businesses in the first block of the 3G intersection, or the 100+ individuals who use the YMCA on a regular basis.

Thank you for working so diligently to complete the public process and move the community's choice of Option 2 through the design phase to construction and completion. Please do not let the few who didn't bother to participate in the process, derail the process.

Julie Bentley

#### Skip to main content

Log in

- Start a petition
- o Browse
- Membership

- My petitions
- Start a petition
- Membership
- Search
- Log in or sign up

#### Log in

Don't have an account? Sign up

Log in with Facebook

or

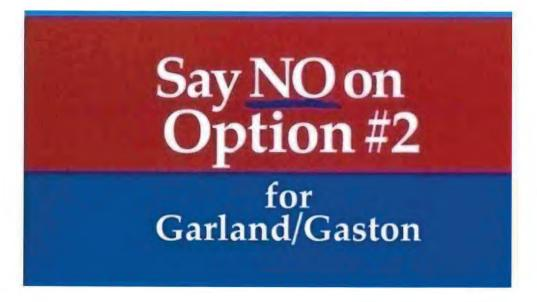
**Email** 

Password

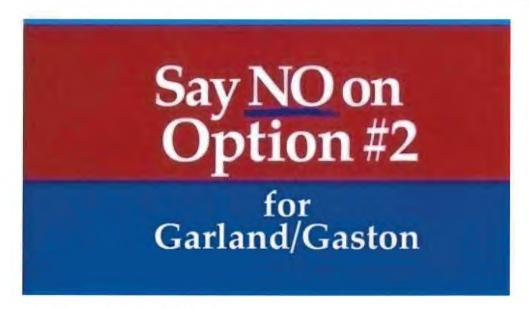
Forgot password?

Log in

By joining, or logging in via Facebook, you accept Change.org's Terms of Service and Privacy Policy.



# Stop EXCESSIVE TRAFFIC from being funneled into Lakewood. Demand a better design for "3G"!



661 have signed. Let's get to 1,000!



#### Sarah Lamb started this petition to Phillip Kingston and 9 others

The current proposed plan that was drafted by TxDOT and the City of Dallas is set to move forward in the planning phase if we do not garner enough signatures and formal comments by February 2, 2018. We need you to act now! The current proposal that is strongly favored by both the city and the state is flawed and truly affects our East Dallas neighborhood, in ways that will be felt by far more than just the residents and business owners on Gaston Avenue. Any increase in traffic on Gaston Avenue divides our neighborhood in half, discourages pedestrians from walking to our local businesses, and prevents our families from safety walking and driving through our neighborhoods.

The current proposal (provided in the link below as Image A) is being referred to as a the "Reverse T Grand Avenue intersects Gaston/Garland Proposal" and truly directs drivers to continue onto Gaston Avenue from Highway 78 (Garland Road/Grand Ave). The primary flaw with this proposal is that it encourages the main flow of commuter and commercial truck traffic to be pushed into a highly residential area (Gaston Avenue), rather than continuing on Highway 78 towards IH30. The currently proposed plan essentially requires drivers to actively "turn left" to remain on the state highway. We propose that the city and TxDOT move to redesign this intersection "To a T" (provided in the link below as Image B); where drivers have to stop at a traffic light and actively decide to turn onto Gaston Avenue from Highway 78 (Garland Road/Grand Ave). Please refer to the links provided below for images of the two plans. Please also find further, in-depth information below.

In order to affect the most change please sign this petition, AND print and mail the "Meeting Comment Form", to be post marked by February 2, 2018. (We have provided links to download either a blank or completed form or your convenience).

#### LINKS TO PLAN IMAGES AND COMMENT FORMS:

#### CLICK HERE FOR IMAGE A

#### CLICK HERE FOR IMAGE B

#### CLICK HERE FOR BLANK MEETING COMMENT FORM

#### CLICK HERE FOR COMPLETED MEETING COMMENT FORM

#### ADDITIONAL AND PERTINENT INFORMATION:

#### A BETTER WAY - MORE ABOUT OUR PROPOSED "T" INTERSECTION DESIGN SOLUTION:

As illustrated in the plan diagram (provided in the link above as **Image B**), this intersection should be designed "to a T" intersection with a straight alignment for State Highway 78 (Garland Road/East Grand Ave) and a simple right turn lane onto Gaston Ave. This "T" intersection is a variation on one of TxDOT's own previous design alternatives that we encourage them to return to for design direction. A "T" design would:

- -Straighten SH 78 to make it easily navigable for commuters driving Downtown and beyond to reach IH30 (a more appropriate thoroughfare) and discourage the use of Gaston Ave by those who simply pass through our neighborhoods for Downtown destinations at high speeds.
- -Provide traffic lights and create a right turn lane onto Gaston to allow local traffic to easily navigate the intersection and reach local residences and businesses.
- -Eliminate wide-radius turns in favor of a standard right turn lane to reduce confusion, reduce speeds, and increase predictability for all users.
- -Decrease traffic on Gaston Ave and promote safety for our residents.
- -Decrease crosswalk lengths, making them safer for pedestrians and cyclists.
- -Create a confusion-free intersection that conforms to existing Dallas Plan documents including the Thoroughfare Plan, Complete Streets, and the Garland Road Initiative.
- -Design for lower speeds at the intersection and on Gaston Ave.
- -Allow for easier entry and exit from the surrounding businesses and residences, both for cars and pedestrians.
- -Reduce paving and flooding and increase permeable surfaces for better stormwater management.
- -Allow for future traffic calming initiatives along Gaston Ave. (once the traffic is funneled our way, there is no going back).

### WHY THE CURRENT "REVERSE T GRAND AVENUE INTERSECTS GASTON/GARLAND" PLAN IS FLAWED:

The proposed intersection plan (provided in the link above as Image A) was designed with a flawed assumption – that SH 78 and Gaston Ave are equal roadways – when in reality, Gaston Ave is a residential street densely lined with homes and driveways and not designed to handle the traffic demands of a state highway. The proposed design creates a wide right turn off of Garland Road onto Gaston Avenue, essentially making a right turn the dominant or new "straight" path and funneling traffic onto Gaston Ave. Those who wish to remain on the highway towards Grand Ave. are essentially forced to make a left turn to do so. The proposed design does not consider the impacts beyond the limits of the intersection and creates the following problems for our East Dallas neighborhoods:

- -Encourages highway traffic, including commuters and large commercial trucks, through our neighborhood, increasing noise levels and decreasing the safety and navigability of our streets for our residents!
- -Drastically reduces safety for the residents of Gaston Ave. Children live on this street and are at risk every time they walk out their front doors or are driven out of their driveways. High speed traffic accidents are a regular occurrence and entering and existing driveways has become increasingly dangerous in recent years.
- -Precludes future traffic calming and pedestrian access initiatives for Gaston Ave by increasing traffic volumes to a point of no return and making it dangerous for pedestrians and drivers throughout the neighborhood to reach our local businesses and restaurants. Even if better pedestrian crossing were built, walking or biking to Whole Foods and Lakewood Shopping Center would be dangerous due to the increased traffic volume. There is still hope, but this is the first step!
- -Makes the intersection confusing for those who do not use it regularly, such as visitors to White Rock Lake and the Arboretum. By making Gaston Ave. the dominant path, over Grand Ave., we are unnecessarily increasing traffic through our neighborhood and possibly creating a situation where non-residents frequently utilize our home and business driveways to turn around and return to SH 78.

ACTION IS NEEDED NOW! Please sign this petition, AND print and mail the "Meeting Comment Form" provided through the links above, to be post marked by February 2, 2018.

#### Start a petition of your own

This petition starter stood up and took action. Will you do the same? Start a petition

Start a petition of your own

This petition starter stood up and took action. Will you do the same?

#### **Updates**

Show up TONIGHT and OPPOSE Option #2! Get your voice on record and "Say NO on Option 2"...

Show up TONIGHT and OPPOSE Option #2! Get your voice on record and "Say NO on Option 2"

#### FINAL PUBLIC HEARING:

TxDOT WILL build Option #2 if we don't show up in force tonight (November 13, 2018) at the Dallas Arboretum @ 6pm (formal presentation starts at 7 PM), Rosine Hall.

This is the FINAL public hearing, and you must get your opinion on record in order for your voice to be heard.



speak out against TxDOT's Option #2 tonight:

reporter and tell them you Oppose Option #2, and support the community preferred plan

2) Speak to an open microphone for up to 3 minutes, and tell them that you Oppose Option #2 because it re-Sarah Lamb affigus the state highway onto our overburdened Gaston Avenue. 3 hours ago

Yiewirall updates but a public hearing comment form (provided by TxDOT at the public hearing), and make sure that every adult member of your household does the same.

Reasons for signing

\*you are not limited to just one of these three methods, you can vocalize your opposition for Option #2 by



tber of your household to get their opposition to Option #2 on record. If they insider hand-delivering a signed letter including their name and address, on their

#2 are:

Cailya Silban: 10 months ago hose that wish to STAY on the Highway and continue onto I-30, to take a LEFT in There's already an excess of traffic on Gaston. To approve this plan will ruin what's left of the Lakewood walkable area. We need plans that INCLUDE walkable area not ones that discourage them!!

2) TxDOT's Option #2 REMOVES a FULL lane of traffic onto Grand. Currently there are 2 FULL lanes from Garland to Grand, and 1 shared lane. Option #2 will only provide 1 FULL lane and 1 short LEFT turn lane to Grand, leaving only 1.5 lanes to accommodate the 18,700 vehicles a day that wish to stay on the highway.

Sharse show up TONIGHT and Oppose Option #2, and force TxDOT and the City of Dallas to address our 2 biggest concerns with their flawed plan.

Tweet

Report tions or to find out how else you can get involved, please visit LCFRT.org or email us at info@lcfrt.org



t's meeting, please email info@lcfrt.org to get a copy of the public meeting form so submitted on record.

Michael Karnowski 10 months ago

A T-intersection is the only way to make Gaston Ave safe again!

• 3

Share

Tweet

Report

View all reasons for signing

Report a policy violation

#### Complete your signature

661 have signed. Let's get to 1,000!

▼.
ment on this petition

By signing, you accept Change.org's <u>Terms of Service</u> and <u>Privacy Policy</u>, and agree to receive occasional emails about campaigns on Change.org. You can unsubscribe at any time.

Sign this petition

Today: Sarah is counting on you

Sarah Lamb needs your help with "Mark Clayton: Stop EXCESSIVE TRAFFIC from being funneled into Lakewood. Demand a better design for "3G'!". Join Sarah and 660 supporters today.

Sign this petition

#### Petitions promoted by other Change.org users

Promoted by 29 supporters



Access Del Mar South Beach, Bluffs and Trails

The railroad track bisects Del Mar along 1.5 miles of sensitive coastal bluff. Del Mar... Read more

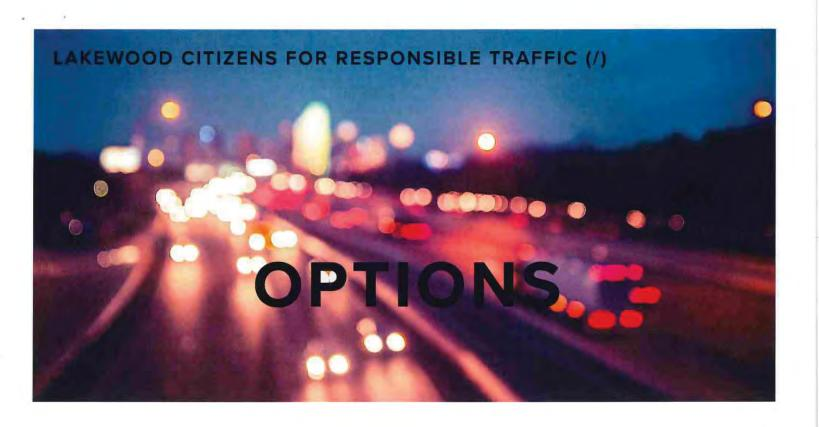


#### Save the Brooklyn Heights Promenade

The Brooklyn Daily Eagle reports, "The city's Department of Transportation (DOT)... Read more

Sign the petition


Promoted by 14 supporters



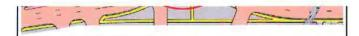
## **3G Proposed Options**

OPTION #1: YES

OPTION #2: NO







#### WHY YES

- Safer Streets- Same Garland/Grand traffic flow to I-30.
- Garland/Grand is a six lane highway and under capacity.
- Balanced traffic flow.
- Safer for pedestrians- Keeps kids and families safe.

#### WHY NO

- Danger to Gaston Avenue- Removes direct access to I-30.
- Gaston is a residential street and already over capacity.
- Redistributes traffic flow onto residential streets.
- Removes a full lane of capacity from Garland to Grand.

## LET YOUR VOICE BE HEARD. WE WANT RE-DEVELOPMENT WITH SAFE STREETS.

Option #1 is the only option.

TAKE ACTION (/TAKE-ACTION)

#### REQUEST LAWN SIGN

Help get our voices heard. Put a sign in your yard in support of Option #1.

#### DONATE

If you would like to help support Option #1, please consider a donation.

Donate  $\rightarrow$  (/donate)

#### STAY INFORMED

Keep up to date on the latest news regarding Option #1.

Subscribe → (/stay-informed)

 $Help \rightarrow (/lawn-sign)$ 

WHO WE ARE (/WHO-WE-ARE/) HOW TO HELP STAY INFORMED (/STAY-INFORMED/)

CONTACT (/CONTACT-US/)

## GASTON/GARLAND/GRAND INTERSECTION; OPTION #2

Dear TxDOT,

- There were 4 public input meetings dating back to May 2016
  - These meetings were advertised through direct mail campaigns to nearby residents, posted on social media, neighborhood association pages, and covered by the Lakewood Advocate
  - o We feel that adequate notice/coverage was provided by the various groups involved
- "Option 2" was selected by residents who took the time to go to the public input meetings beginning back in 2016
  - 70% (14 of 20) of the tables chose some version of the "Reverse-T" intersection (8 tables chose Option 2, 3 tables chose Option 4, and 3 tables chose Option 5)
  - o 25% (5 of 20) of the tables voted for Option 1
  - o "Option 1" was among the 5 options presented the first time, but was not selected
- Option 1 would increase the wait time at 3G by 3-4x over Option 2
  - This will result in people cutting down side streets and overfilling neighborhood streets that were not intended to support the level of traffic
- 70% of the morning traffic currently takes Gaston from Garland
  - TxDOT has studied Option 1 and Option 2 and does not anticipate any additional traffic being driven onto Gaston from Garland as a result of Option 2 versus Option 1

We support the decision that has been made by the public and TxDOT through the public input process, which is "Option 2".

Please do not delay this much needed enhancement to the 3G intersection any further and continue the process that was selected by local residents during the public input meetings.

Thank you,

Email to TxDOT: Lani.Marshall@txdot.gov

Mail to TxDOT: TxDOT Dallas District Office - 4777 East Highway 80, Mesquite, Texas 75150



Proposed Intersection Improvement
State Highway (SH) 78 (Garland Road/East Grand Avenue) at Gaston Avenue
Dallas County, Texas
CSJ: 0009-02-067
November 13, 2018

Please Print
I support Option 2. I would like to put my trust in the professional engineers that have deacomple the truffic studies and deemed this the most feasible plan. These engineers do this for a living and some will put forth the safest and most efficient option. Thank you
(Per Texas Transportation Code, §201.811(a)(5)): check each of the following boxes that apply to you:
<ul> <li>□ I am employed by TxDOT</li> <li>□ I do business with TxDOT</li> <li>□ I could benefit monetarily from the project or other item about which I am commenting</li> </ul>
The environmental review, consultation, and other actions required by applicable Federal environmental laws for this project are being, or have been, carried-out by TxDOT pursuant to 23 U.S.C. 327 and a Memorandum of Understanding dated December 16, 2014, and executed by FHWA and TxDOT.  NAME:  NAME:
Address:



Proposed Intersection Improvement
State Highway (SH) 78 (Garland Road/East Grand Avenue) at Gaston Avenue
Dallas County, Texas
CSJ: 0009-02-067
November 13, 2018

Please Print Jose He Collins -
Trate for option (2) Thave live of
in Forest Hills for 27 years, Iam
an avid runner at the lake.
When I have tried to ron a walk to
the YMCA It was so dangerous at,
the intersection of Garland & Gaston b/C
there is no side walk-
INE need it to be sale
Batt Coll
(Per Texas Transportation Code, §201.811(a)(5)): check each of the following boxes that apply to you:
<ul> <li>□ I am employed by TxDOT</li> <li>□ I do business with TxDOT</li> <li>□ I could benefit monetarily from the project or other item about which I am commenting</li> </ul>
The environmental review, consultation, and other actions required by applicable Federal environmental laws for this project are being, or have been, carried-out by TxDOT pursuant to 23 U.S.C. 327 and a Memorandum of Understanding dated December 16, 2014, and executed by FHWA and TxDOT.  NAME:
Address:



Proposed Intersection Improvement
State Highway (SH) 78 (Garland Road/East Grand Avenue) at Gaston Avenue
Dallas County, Texas
CSJ: 0009-02-067
November 13, 2018

The Texas Department of Transportation is seeking your comments on the proposed project. All written comments are welcome. All written comments must be postmarked by November 28, 2018.

Please Print	NONE	OF THE	REASON	S THAT	THE	BOARD	BASED
THEIR		DECISION				THERE	
STILL	3 ELFM	ENTERY 5	CHOOLS	ON FA	5. GR	WD / CH	WRCH ,
1 PUBL	ic PARK (	TEN MISTEN)	SAMI	EL GRANT	REC	CENTER	AND
AQUAT	ICS C ENTIE	R. ALL	WITHIN	WALKING	DISTANG	E FOR	RESIDENTS
OFF	OF EAST	GRAND.	OPTION .	#1 word	D. GREA	TLY INC	RIZASE
THE R	ISK AND	WATT THE	ns to	ACCESS T	HESE 9	ACILITIES.	OPTION
#2 >	DOES NOT	EFFECT	RESIDEN	TS ON C	GASTON	AS No.	WE OF
T7405E	FACTORS	COME IN	) 70 PL	AY 1077	OF G	15Tox/.	
	STICK .	TO YOUR	DECIS ION	70 6	TO WITH	TH OPTI	ON # 2
/D T T		5004 044/-VEW					
	ansportation Code byed by TxDOT	, §201.811(a)(5))	: cneck each of	the following	boxes that a	pply to you:	
	ss with TxDOT						
	efit monetarily fro	m the project or o	ther item abou	t which I am co	ommenting		
	ental review, cons	ultation, and othe		red by applical	ble Federal e	nvironmental i	laws for this

The environmental review, consultation, and other actions required by applicable Federal environmental laws for this project are being, or have been, carried-out by TxDOT pursuant to 23 U.S.C. 327 and a Memorandum of Understanding dated December 16, 2014, and executed by FHWA and TxDOT.

NAME:	JOSE	m	ROBER	
ADDRESS:				
CITY:				



Proposed Intersection Improvement
State Highway (SH) 78 (Garland Road/East Grand Avenue) at Gaston Avenue
Dallas County, Texas
CSJ: 0009-02-067
November 13, 2018

The Texas Department of Transportation is seeking your comments on the proposed project. All written comments are welcome. All written comments must be postmarked by November 28, 2018.

Plane - Print
Please Print
My concerns are remarking the encouragement of
traffic down Gaston Ave. It a study can be presented
which would prove this concern takest would satisfy
My big gest worry. It allitional traffic is brought down
Gretar it would cause to divide our neigh book and
increase cut through traffic.
<del></del>
(Per Texas Transportation Code, §201.811(a)(5)): check each of the following boxes that apply to you:
□ I am employed by TxDOT
☐ I do business with TxDOT
□ I could benefit monetarily from the project or other item about which I am commenting
The environmental review, consultation, and other actions required by applicable Federal environmental laws for this project are being, or have been, carried-out by TxDOT pursuant to 23 U.S.C. 327 and a Memorandum of Understanding dated December 16, 2014, and executed by FHWA and TxDOT.
NAME: John SZKlork:

ADDRESS:



Proposed Intersection Improvement
State Highway (SH) 78 (Garland Road/East Grand Avenue) at Gaston Avenue
Dallas County, Texas
CSJ: 0009-02-067
November 13, 2018

Please Print
believe Ontion 7 is Hu
SAFEST For East Bellus
Dedogtown / Ciclists AND
Achonosites The Operaty
tron the first Meeting has been
Jedestorum + Cilclists Firston
It Sufer for How flow Dater for Con
(Per Texas Transportation Code, §201.811(a)(5)): check each of the following boxes that apply to you:
□ I am employed by TxDOT
☐ I do business with TxDOT
☐ I could benefit monetarily from the project or other item about which I am commenting
The environmental review, consultation, and other actions required by applicable Federal environmental laws for this project are being, or have been, carried-out by TxDOT pursuant to 23 U.S.C. 327 and a Memorandum of Understanding dated December 16, 2014, and executed by FHWA and TxDOT.
NAME: John Botetuls
Address:



**Proposed Intersection Improvement** State Highway (SH) 78 (Garland Road/East Grand Avenue) at Gaston Avenue **Dallas County, Texas** CSJ: 0009-02-067 November 13, 2018

The Texas Department of Transportation is seeking your comments on the proposed project. All written comments are welcome. All written comments must be postmarked by November 28, 2018.

Please Print						
I support optio	u 1, 1	NOT OF	tion	2.	I bel	ieve that in
a way to move	traff	ic aui	cker	thru	inte	ersection.
	resul		1 100		nevea	se traffic
and traffic spee	ds o	n Ga	ston.	T Kn	ow th	e TxDox
response is that	- the	ere will	be in	o iner	Pess	to traffic
volumes I belio	ve t	hat to	o be	very	naive	· waking
travelius one direct	ion o	asips \$	£ wi	11 fine	entivi	ze young that
way and therefore	wereas	se traff	cica f	Lather	than	taking the
short term approace	h of	makin	g tv	affic	flow	egsier ou
Gaston, I recomme	and a	choosin	a ch	anges	that	direct
traffic down 78	to 3	30. 7	hat	should	l be	the long term
goal.						
(Per Texas Transportation Code, §20	)1.811(a)(	5)): check ea	ch of the f	ollowing box	es that ap	oly to you:
□ I am employed by TxDOT						
☐ I do business with TxDOT						
☐ I could benefit monetarily from the	e project o	r other item	about which	h I am com	nenting	
The environmental review, consultate project are being, or have been, Understanding dated December 16,	carried-ou	ut by TxDOT	pursuant	to 23 U.S		
	NAME:	John	and	Fiona	Tigh	le

CITY:

ADDRESS:



Proposed Intersection Improvement
State Highway (SH) 78 (Garland Road/East Grand Avenue) at Gaston Avenue
Dallas County, Texas
CSJ: 0009-02-067
November 13, 2018

Please Print	We	the Per	pple	OF Dalle	as Tx,	in ord	les to	Form
a more	Pestect	High	vay,	establish	Coads	. insule	SAF	e
driving.	Provide	For	the	Crossinn	Cite Zen	s. Promo	,	+ her
OPTION	and	Secure	an	OPTION	that	WOLKS	Cor	lool
C'INC	1. 1.0	JUNIE	7	UTTON	Mal	Will (C)	FOI	burn
314670								
		·						
_		_						
					· · · ·			
(Per Texas Tran	sportation Co	de, §201.811	.(a)(5)): che	eck each of the	e following box	es that apply	to you:	
☐ I am employe	•							
☐ I do busines: ☐ I could bene		from the proje	ct or other	item about wh	nich I am com	menting		
The environment project are be	ntal review, co eing, or have	onsultation, an been, carrie	nd other ac d-out by	tions required TxDOT pursua	by applicable int to 23 U.	Federal enviro		
Understanding	aatea Decem		-	0				
		NAME:	Jose	50	equons			
		ADDRESS:						



Proposed Intersection Improvement
State Highway (SH) 78 (Garland Road/East Grand Avenue) at Gaston Avenue
Dallas County, Texas
CSJ: 0009-02-067
November 13, 2018

Please Print OPTION 2 SEEMS TO BE AN INPROVALENT.
(Per Texas Transportation Code, §201.811(a)(5)): check each of the following boxes that apply to you:
<ul> <li>□ I am employed by TxDOT</li> <li>□ I do business with TxDOT</li> <li>□ I could benefit monetarily from the project or other item about which I am commenting</li> </ul>
The environmental review, consultation, and other actions required by applicable Federal environmental laws for this project are being, or have been, carried-out by TxDOT pursuant to 23 U.S.C. 327 and a Memorandum of Understanding dated December 16, 2014, and executed by FHWA and TxDOT.
NAME: DOTE BRUCE GOODE
Address:



Proposed Intersection Improvement
State Highway (SH) 78 (Garland Road/East Grand Avenue) at Gaston Avenue
Dallas County, Texas
CSJ: 0009-02-067
November 13, 2018

The Texas Department of Transportation is seeking your comments on the proposed project. All written comments are welcome. All written comments must be postmarked by November 28, 2018.

Please Print
THE MUSIENT OF OPTION 2 AS PROPOSED CONTINUES
A VEHICLE CENTRIC DESIGN WHILH DOES NOT
FESPOLD TO COMMUNITY & GTY PINNING GOMS
FOR SOUTER SPEEDS & HUTT- MODIN ISERS.
By REVIEW of CONSIDERATION OF A REPULED
ENDUS DIMENSION & GARRANDE RO RIGHT WEN LINE
TO GUSTON, THE ROSED MIGNIENT IS FRAGITENTED.
CROSS NAME LEWIST PENCED, AND VEHICULAR OFTIONS
FOR TRAVER ORE WIE GRAMED.
THIS PROJECT IS HER DED AND CAD FORM THOSE LY PROJECT
CONFICTIONS FOR THE NEW PHOOK
- SCOUND WHITE ROCK LANGE
(Per Texas Transportation Code, §201.811(a)(5)): check each of the following boxes that apoly to you:  ☐ I am employed by TxDOT ☐ I do business with TxDOT
☐ I could benefit monetarily from the project or other item about which I am commenting
The environmental review, consultation, and other actions required by applicable Federal environmental laws for this project are being, or have been, carried-out by TxDOT pursuant to 23 U.S.C. 327 and a Memorandum of Understanding dated December 16, 2014, and executed by FHWA and TxDOT.
NAME: JOANNA L HENPION
Appress:

CITY:



Proposed Intersection Improvement
State Highway (SH) 78 (Garland Road/East Grand Avenue) at Gaston Avenue
Dallas County, Texas
CSJ: 0009-02-067
November 13, 2018

Please Print	
LOTS OF ARGUEMENTS TO 35 MADE FOR DOTH SLDES,	
Some Good some DAD. BUT AT THE END OF THE BAY IF	
ETTHER OFTEN POSES A TUSK TO THE WELL-DEEDING, SAFETY AND	
HOALTH OF COTTAENS IN AROUND THE DEVELOPMENT, THEN A NEW	
PLAN OR A NEW YESTON IS MEEDED. IF NEW IS NOT AN OPTEUR	1
THEN THE LESSON OF TWO FUELS, MUST BE SELECTED - AND THE	_
IN THIS CISE IS OPTION #1. HORE'S WHY.	,
1) GASTON 4> ALREADY CONSIDERED ONE OF THE MOST DAY GERMAS SMEET	13
IN DALLS - BOTH FOR MOTORESTS AND PEDESTRUMS - MULTIPARE	
DEATHS IN USO SEVELLE YEARS	
2) OPTION AZ- PROPOSES TO DOVER THREE FOR FULL LINES OF TRUFFER	<u>_</u>
ONTO ITS TWO - LANES BY TANKING AND DELECT PASSAGE TO GAM	D
(Per Texas Transportation Code, §201.811(a)(5)): check each of the following boxes that apply to you:	1
DI am employed by TXDOT THE GENUS SONDER ? - MORE DANGER TO	
I I do business with TXDOT MUTANISTS, MORE DAYGER TO RESUMENTS, TO I LESS of	-12
I could benefit monetarily from the project or other item about which I am commenting	17
The environmental review, consultation, and other actions required by applicable Federal environmental laws for this project are being, or have been, carried-out by TxDOT pursuant to 23 U.S.C. 327 and a Memorandum of Understanding dated December 16, 2014, and executed by FHWA and TxDOT.	
NAME: SEARMY SOFWAR	
Address:	



Proposed Intersection Improvement
State Highway (SH) 78 (Garland Road/East Grand Avenue) at Gaston Avenue
Dallas County, Texas
CSJ: 0009-02-067
November 13, 2018

Please Print
I Support option 2 with the
Pollowing comments:
The bridge in between goody Igoody
and Cuins hus poor drainage
D) The lanes under me pedesman.
prides (hould be expanded
Will it balks up here when beaute
ave building to on factor.
(Per Texas Fransportation Code, §201.811(a)(5)): check each of the following boxes that apply to you: Well
□ I am employed by TxDOT
☐ I do business with TxDOT ☐ I could benefit monetarily from the project or other item about which I am commenting ☐ CYOSS N
The environmental review, consultation, and other actions required by applicable Federal environmental laws for this project are being, or have been, carried-out by TxDOT pursuant to 23 U.S.C. 327 and a Memorandum of Understanding dated December 16, 2014, and executed by FHWA and TxDOT.
NAME:
Address:
City:



Proposed Intersection Improvement
State Highway (SH) 78 (Garland Road/East Grand Avenue) at Gaston Avenue
Dallas County, Texas
CSJ: 0009-02-067
November 13, 2018

Please Print
I am against the current plans to re-do the intersection
as they currently stund often reserved to as option 2,
NO Trappic dispipution study has been completed and until
that has been completed by an independent. 3rd pater
firm, this must not co forward.
(Per Texas Transportation Code, §201.811(a)(5)): check each of the following boxes that apply to you:
□ I am employed by TxDOT □ I do business with TxDOT
☐ I could benefit monetarily from the project or other item about which I am commenting
The environmental review, consultation, and other actions required by applicable Federal environmental laws for this project are being, or have been, carried-out by TxDOT pursuant to 23 U.S.C. 327 and a Memorandum of Understanding dated December 16, 2014, and executed by FHWA and TxDOT.
NAME: TRANSFER FOR COMM
ADDRESS:



Proposed Intersection Improvement
State Highway (SH) 78 (Gariand Road/East Grand Avenue) at Gaston Avenue
Dallas County, Texas
CSJ: 0009-02-067
November 13, 2018

Please Print It seems to me the proposed Prop. 2 wort
aleviate the traffic issues. It would be worth
Spending roome money now to build an elevated road on Grand through to Garland Rd. Traffic
road on Grand through to Garland Rd. Traffic
would flow without interruption and greatly
reduce wait time at traffic lights Prop2 doesn't make a big enough improvement.
doesn't make a big enough improvement.
(Day Town Transportation Onds, COO4 O44(a)/E))), should need of the fall out of the second of the se
(Per Texas Transportation Code, §201.811(a)(5)): check each of the following boxes that apply to you:  ☐ I am employed by TxDOT
☐ I do business with TxDOT
□ I could benefit monetarily from the project or other item about which I am commenting
The environmental review, consultation, and other actions required by applicable Federal environmental laws for this project are being, or have been, carried-out by TxDOT pursuant to 23 U.S.C. 327 and a Memorandum of Understanding dated December 16, 2014, and executed by FHWA and TxDOT.
NAME: Jean Lamberty
Appares



Proposed Intersection Improvement
State Highway (SH) 78 (Garland Road/East Grand Avenue) at Gaston Avenue
Dallas County, Texas
CSJ: 0009-02-067
November 13, 2018

The Texas Department of Transportation is seeking your comments on the proposed project. All written comments are welcome. All written comments must be postmarked by November 28, 2018.

Please Print
THAVE DOINES GASTON AVE AM & PIN FOR 40 YRS & NEVER FREE  CHILDRED PLAYING IN FRONT YARDS. LIVE ON HAMMOND & WE HAVE  GEN TRAFFIC INCREASE FROM MONTE VISTA DOWN HAMMOND:  CHILDREN (& ADULTS) ARE ALWAYS VISITING IN OUR FRONT YARDS.
(Per Texas Transportation Code, §201.811(a)(5)): check each of the following boxes that apply to you:  ☐ I am employed by TxDOT  ☐ I do business with TxDOT  ☐ I could benefit monetarily from the project or other item about which I am commenting
The environmental review, consultation, and other actions required by applicable Federal environmental laws for this project are being, or have been, carried-out by TxDOT pursuant to 23 U.S.C. 327 and a Memorandum of Understanding dated December 16, 2014, and executed by FHWA and TxDOT.  NAME: ORD OLLID.
Address:

CITY:



Proposed Intersection Improvement
State Highway (SH) 78 (Garland Road/East Grand Avenue) at Gaston Avenue
Dallas County, Texas
CSJ: 0009-02-067
November 13, 2018

The Texas Department of Transportation is seeking your comments on the proposed project. All written comments are welcome.
All written comments must be postmarked by November 28, 2018.  Let' preserve Ord Gast ballas - not destroy of
Please Print for traffic convenience for orthering noish how has
I oppose Option 2 because it will avamutically
in crease the trashic congestion on gastan Due -
experically in coming years. Gaston is not
designated as a state highway caliber roadway-
it is a neighborhord street and should remain as
such aston already has greater than the
amount of cars perday allowance granted by
the city traffic plan. ( for its' designation as a
"Community Collector") This plan will decrease
neighborhood safety and adds to the destruction
of a precions historical area of our city. Homes in
our area are being prized for "walkapitute" - this with
be in Jeopardy if this traffic plan is executed! We are
Per Texas Transportation Code, §201.811(a)(5)): check each of the following boxes that apply to you:
I I am employed by TxDOT  I do business with TxDOT  A NEST Antra Wea with
I could benefit monetarily from the project or other item about which I am commenting
Option 2 15 a hope
The environmental review, consultation, and other actions required by applicable Federal environmental laws for this project are being, or have been, carried-out by TxDOT pursuant to 23 U.S.C. 327 and a Memorandum of
Inderstanding dated December 16, 2014, and executed by FHWA and TxDOT.
NAME: Jay Bruce
Anness.



Proposed Intersection Improvement
State Highway (SH) 78 (Garland Road/East Grand Avenue) at Gaston Avenue
Dallas County, Texas
CSJ: 0009-02-067
November 13, 2018

Please Print
OPTION 2 IS THE ONY OPTION THAT MAKES SENSE OTHER THAN "NOTHING AT AU!
I THINK WETH MODUR TWEAKS AND NOT A MAJOR PROJECT WE COULD FIX THIS
(Per Texas Transportation Code, §201.811(a)(5)); check each of the following boxes that apply to you:  ☐ I am employed by TxDOT ☐ I do business with TxDOT ☐ I could benefit monetarily from the project or other item about which I am commenting
The environmental review, consultation, and other actions required by applicable Federal environmental laws for this project are being, or have been, carried-out by TxDOT pursuant to 23 U.S.C. 327 and a Memorandum of Understanding dated December 16, 2014, and executed by FHWA and TxDOT.
NAME: JASUN SOUERS
Address:



Proposed Intersection Improvement
State Highway (SH) 78 (Garland Road/East Grand Avenue) at Gaston Avenue
Dallas County, Texas
CSJ: 0009-02-067
November 13, 2018

Please Print	Don't	do	any them	8 -	
	_				*
		_	-		
-					
				<u> </u>	
□ I am employed b □ I do business wi	by TxDOT th TxDOT		5)): check each of the f r other item about which	-	ply to you:
project are being,	, or have beer	n, carried-ou		to 23 U.S.C. 327 a	vironmental laws for this and a Memorandum of
		NAME:	James Toler		
		_			



Proposed Intersection Improvement
State Highway (SH) 78 (Garland Road/East Grand Avenue) at Gaston Avenue
Dallas County, Texas
CSJ: 0009-02-067
November 13, 2018

Please Print	opion	2 loo	k2 0K		
	IF you g	joing to	do son	nothing	
					<u> </u>
☐ I am employed I ☐ I do business w	•				_
project are being	l review, consultation, a f, or have been, carrie ted December 16, 2014	ed-out by TxDOT p	ursuant to 23 U.S	Federal environmental laws for .C. 327 and a Memorandum	this of
	Name Address		Toler		



Proposed Intersection Improvement
State Highway (SH) 78 (Garland Road/East Grand Avenue) at Gaston Avenue
Dallas County, Texas
CSJ: 0009-02-067
November 13, 2018

Please Print	
1	ooks like a Sound project for Ix Dot -
	, , ,
	In About in come to at up park or neighbolise
	But we have to do something with this ontique
	mens as an interestion
	Lets move soward
	<del></del>
•	ration Code, §201.811(a)(5)): check each of the following boxes that apply to you:
☐ I am employed by	
☐ I do business with	
LI I coula benetit mo	netarily from the project or other item about which I am commenting
project are being,	eview, consultation, and other actions required by applicable Federal environmental laws for this or have been, carried-out by TxDOT pursuant to 23 U.S.C. 327 and a Memorandum of December 16, 2014, and executed by FHWA and TxDOT.
<b>5</b>	
	NAME: DIMOS SUMTER
	ADDRESS:



Proposed Intersection Improvement
State Highway (SH) 78 (Garland Road/East Grand Avenue) at Gaston Avenue
Dallas County, Texas
CSJ: 0009-02-067
November 13, 2018

Please Print
Placed to see that due diligence was done and plenty of appropriations the given to the public to pricing their concerns. I am happy with appropriate the Thank you!
(Per Texas Transportation Code, §201.811(a)(5)): check each of the following boxes that apply to you: ☐ I am employed by TxDOT ☐ I do business with TxDOT ☐ I could benefit monetarily from the project or other item about which I am commenting  The environmental review, consultation, and other actions required by applicable Federal environmental laws for this project are being, or have been, carried-out by TxDOT pursuant to 23 U.S.C. 327 and a Memorandum of Understanding dated December 16, 2014, and executed by FHWA and TxDOT.  NAME:
Address:

From: James and Lia Frankiewicz



RE: 3G Public Hearing

Dear Sir or Madam:

We are not in favor of the proposed change to the intersection of Gaston, Garland, and Grand referred to as Option 2 .

★It appears to us that this plan will divert more traffic on to Gaston Avenue. In our opinion, Gaston is over capacity now and this change will only exacerbate the problem. Every morning for about one hour westbound traffic backs up from Richmond to Brendenwood. Every evening eastbound traffic backs up from the 3 G intersection as well.

Diverting traffic from a 6 lane divided street i.e. Grand and/or Garland to a 4 lane undivided street makes no sense to us, especially if the goal is to move a greater volume of traffic.

To those who say that Grand is residential, we would say that the half dozen homes facing Grand cannot compare with the hundreds of homes facing Gaston.

To those concerned about traffic diverting through much lower capacity neighborhood streets, we would say that there are options available to those residents that are not available to those on Gaston. Speed bumps, and additional traffic control with stop signs are two examples.

We ask that other options be considered. Options that help keep traffic moving on the roads more capable of handling them would be our preference.

Thank you for your consideration,

James and Lia Frankiewicz



Proposed Intersection Improvement
State Highway (SH) 78 (Garland Road/East Grand Avenue) at Gaston Avenue
Dallas County, Texas
CSJ: 0009-02-067
November 13, 2018

Please Print
I have lived in both Lakewood & Forest Hills. I have
confilly reviewed the proposed plans and basel on
all considerations I strongly support Option #2.
(Day Tayon Towns at the Onder COOA DAA/a/(E)); should need of the following boyen that apply to your
(Per Texas Transportation Code, §201.811(a)(5)): check each of the following boxes that apply to you:  □ I am employed by TxDOT
☐ I do business with TxDOT
☐ I could benefit monetarily from the project or other item about which I am commenting
The environmental review, consultation, and other actions required by applicable Federal environmental laws for this project are being, or have been, carried-out by TxDOT pursuant to 23 U.S.C. 327 and a Memorandum of Understanding dated December 16, 2014, and executed by FHWA and TxDOT.
NAME: ISRBEL RAMON SILVAS
Address:



Proposed Intersection Improvement
State Highway (SH) 78 (Garland Road/East Grand Avenue) at Gaston Avenue
Dallas County, Texas
CSJ: 0009-02-067
November 13, 2018

The Texas Department of Transportation is seeking your comments on the proposed project. All written comments are welcome. All written comments must be postmarked by November 28, 2018.

Please Print
oftion 2 is Potentiany Danvernous
SAFETY TAKES PROVING OVER MOVING
TRAFFIC QUICKLY THRENGY NETGIBONGOOD
OPTION I SEEMS TO BE A RELATIVELY
Borron Allno Aey
TRAFFIC NEODS TO BE MOVED TO 1-30
ADDITIONAL STEPS TO NOTICE THAFFIC
SPOODS on GASTON AND NOCOSSAM
ADDITIONAL MAFFIC LIGHTS SHOVED
Bo Carsidonon (Ex. @ PEANSON)
Consider Taxing GASTON TO one
LAND WITH CONTUN TURN LAND
Possibin A money?
(Per Texas Transportation Code, §201.811(a)(5)): check each of the following boxes that apply to you:
☐ I am employed by TxDDT
☐ I do business with TxDOT
I could benefit monetarily from the project or other item about which I am commenting
The environmental review, consultation, and other actions required by applicable Federal environmental laws for this project are being, or have been, carried-out by TxDOT pursuant to 23 U.S.C. 327 and a Memorandum of Understanding dated December 16, 2014, and executed by FHWA and TxDOT.
NAME: Inter form 1

ADDRESS:

CITY:



Proposed Intersection Improvement
State Highway (SH) 78 (Garland Road/East Grand Avenue) at Gaston Avenue
Dallas County, Texas
CSJ: 0009-02-067
November 13, 2018

Please Print
I support Option 2
<u> </u>
(Per Texas Transportation Code, §201.811(a)(5)): check each of the following boxes that apply to you:  □ I am employed by TxDOT  □ I do business with TxDOT  □ I could benefit monetarily from the project or other item about which I am commenting
The environmental review, consultation, and other actions required by applicable Federal environmental laws for this project are being, or have been, carried-out by TxDOT pursuant to 23 U.S.C. 327 and a Memorandum of Understanding dated December 16, 2014, and executed by FHWA and TxDOT.
Name: Erin Marino
Address: _



Proposed Intersection Improvement
State Highway (SH) 78 (Garland Road/East Grand Avenue) at Gaston Avenue
Dailas County, Texas
CSJ: 0009-02-067
November 13, 2018

Please Print
I support Optima
·
(Per Texas Transportation Code, §201.811(a)(5)); check each of the following boxes that apply to you:
□ I am employed by TxDOT □ I do business with TxDOT
□ I could benefit monetarily from the project or other item about which I am commenting
The environmental review, consultation, and other actions required by applicable Federal environmental laws for this project are being, or have been, carried-out by TxDOT pursuant to 23 U.S.C. 327 and a Memorandum of Understanding dated December 16, 2014, and executed by FHWA and TxDOT.
NAME: Joan Landen
Address:



Proposed Intersection Improvement
State Highway (SH) 78 (Garland Road/East Grand Avenue) at Gaston Avenue
Dallas County, Texas
CSJ: 0009-02-067
November 13, 2018

Please Print 1 Am IN Support of option 2
(Per Texas Transportation Code, §201.811(a)(5)): check each of the following boxes that apply to you: □ I am employed by TxDOT □ I do business with TxDOT
☐ I could benefit monetarily from the project or other item about which I am commenting
The environmental review, consultation, and other actions required by applicable Federal environmental laws for this project are being, or have been, carried-out by TxDOT pursuant to 23 U.S.C. 327 and a Memorandum of Understanding dated December 16, 2014, and executed by FHWA and TxDOT.
NAME: GREG STLASON
Address:



Proposed Intersection Improvement
State Highway (SH) 78 (Garland Road/East Grand Avenue) at Gaston Avenue
Dallas County, Texas
CSJ: 0009-02-067
November 13, 2018

The Texas Department of Transportation is seeking your comments on the proposed project. All written comments are welcome. All written comments must be postmarked by November 28, 2018.

Please Print Jayron Strom 2
<del></del>
(Per Texas Transportation Code, §201.811(a)(5)); check each of the following boxes that apply to you:
☐ I am employed by TxDOT
1 do business with TxDOT
$\square$ I could benefit monetarily from the project or other item about which I am commenting
The environmental review, consultation, and other actions required by applicable Federal environmental laws for this project are being, or have been, carried-out by TxDOT pursuant to 23 U.S.C. 327 and a Memorandum of Understanding dated December 16, 2014, and executed by FHWA and TxDOT.
NAME: KOSERT QUAGUA
Address:

CITY:



Proposed Intersection Improvement
State Highway (SH) 78 (Garland Road/East Grand Avenue) at Gaston Avenue
Dallas County, Texas
CSJ: 0009-02-067
November 13, 2018

Please Print
I approve option#2
er Texas Transportation Code, §201.811(a)(5)): check each of the following boxes that apply to you:
I do business with TxDOT  I could benefit monetarily from the project or other item about which I am commenting
ne environmental review, consultation, and other actions required by applicable Federal environmental laws for this roject are being, or have been, carried-out by TxDOT pursuant to 23 U.S.C. 327 and a Memorandum of Inderstanding dated December 16, 2014, and executed by FHWA and TxDOT.
NAME: John Dailey
Address:



Proposed Intersection Improvement
State Highway (SH) 78 (Garland Road/East Grand Avenue) at Gaston Avenue
Dallas County, Texas
CSJ: 0009-02-067
November 13, 2018

The Texas Department of Transportation is seeking your comments on the proposed project. All written comments are welcome. All written comments must be postmarked by November 28, 2018.

Please Print
I support Option 2
<u> </u>
·
(Per Texas Transportation Code, §201.811(a)(5)): check each of the following boxes that apply to you:
☐ I am employed by TxDOT
☐ I do business with TxDOT
☐ I could benefit monetarily from the project or other item about which I am commenting
The environmental review, consultation, and other actions required by applicable Federal environmental laws for this project are being, or have been, carried-out by TxDOT pursuant to 23 U.S.C. 327 and a Memorandum of Understanding dated December 16, 2014, and executed by FHWA and TxDOT.
NAME: DAVID KUSHEL

ADDRESS:



Proposed Intersection Improvement
State Highway (SH) 78 (Garland Road/East Grand Avenue) at Gaston Avenue
Dallas County, Texas
CSJ: 0009-02-067
November 13, 2018

Please Print
I SUPPORT OPTION #3
<del></del>
<u> </u>
· · · · · · · · · · · · · · · · · · ·
(Per Texas Transportation Code, §201.811(a)(5)): check each of the following boxes that apply to you: □ I am employed by TxDOT
☐ I do business with TxDOT
☐ I could benefit monetarily from the project or other item about which I am commenting
The environmental review, consultation, and other actions required by applicable Federal environmental laws for this project are being, or have been, carried-out by TxDOT pursuant to 23 U.S.C. 327 and a Memorandum of Understanding dated December 16, 2014, and executed by FHWA and TxDOT.
NAME: SICHAND KEEN
Address:



Proposed Intersection Improvement
State Highway (SH) 78 (Garland Road/East Grand Avenue) at Gaston Avenue
Dallas County, Texas
CSJ: 0009-02-067
November 13, 2018

Please Print
1 supposet option 2
(Per Texas Transportation Code, §201.811(a)(5)); check each of the following boxes that apply to you: ☐ 1 am employed by TxDOT ☐ I do business with TxDOT
☐ I could benefit monetarily from the project or other item about which I am commenting
The environmental review, consultation, and other actions required by applicable Federal environmental laws for this project are being, or have been, carried-out by TxDOT pursuant to 23 U.S.C. 327 and a Memorandum of Understanding dated December 16, 2014, and executed by FHWA and TxDOT.
NAME: Holland Brown
Andress:



Proposed Intersection Improvement
State Highway (SH) 78 (Garland Road/East Grand Avenue) at Gaston Avenue
Dallas County, Texas
CSJ: 0009-02-067
November 13, 2018

Please Print
HES ON TO THE TO THE PROPERTY OF THE PROPERTY
(Per Texas Transportation Code, §201.811(a)(5)): check each of the following boxes that apply to you:
<ul> <li>☐ I am employed by TxDOT</li> <li>☐ I do business with TxDOT</li> <li>☐ I could benefit monetarily from the project or other item about which I am commenting</li> </ul>
The environmental review, consultation, and other actions required by applicable Federal environmental laws for this project are being, or have been, carried-out by TxDOT pursuant to 23 U.S.C. 327 and a Memorandum of Understanding dated December 16, 2014, and executed by FHWA and TxDOT.
NAME: Charles McGee
Address:



Proposed Intersection Improvement
State Highway (SH) 78 (Garland Road/East Grand Avenue) at Gaston Avenue
Dallas County, Texas
CSJ: 0009-02-067
November 13, 2018

Please Print
I Support option 2.
·
(Per Texas Transportation Code, §201.811(a)(5)): check each of the following boxes that apply to you:
☐ I am employed by TxDOT
☐ I do business with TxDOT
☐ I could benefit monetarily from the project or other item about which I am commenting
The environmental review, consultation, and other actions required by applicable Federal environmental laws for this project are being, or have been, carried-out by TxDOT pursuant to 23 U.S.C. 327 and a Memorandum of Understanding dated December 16, 2014, and executed by FHWA and TxDOT.
NAME: Met Nay
Address:



Proposed Intersection Improvement
State Highway (SH) 78 (Garland Road/East Grand Avenue) at Gaston Avenue
Dailas County, Texas
CSJ: 0009-02-067
November 13, 2018

All Written Continents must be postmarked by November 20, 2016.
Please Print Support Option #2
<del></del>
(Per Texas Transportation Code, §201.811(a)(5)): check each of the following boxes that apply to you: □ I am employed by TxDOT □ I do business with TxDOT
☐ I could benefit monetarily from the project or other item about which I am commenting
The environmental review, consultation, and other actions required by applicable Federal environmental laws for this project are being, or have been, carried-out by TxDOT pursuant to 23 U.S.C. 327 and a Memorandum of Understanding dated December 16, 2014, and executed by FHWA and TxDOT.
NAME: Wagh Lackman
Address:



Proposed Intersection Improvement
State Highway (SH) 78 (Garland Road/East Grand Avenue) at Gaston Avenue
Dallas County, Texas
CSJ: 0009-02-067
November 13, 2018

The Texas Department of Transportation is seeking your comments on the proposed project. All written comments are welcome. All written comments must be postmarked by November 28, 2018.

Please Print
il in to lasta il Fretion on de
epposed to option 1.
· -
(Per Texas Transportation Code, §201.811(a)(5)): check each of the following boxes that apply to you:
□ I am employed by TxDOT
Li I do business with TxDOT
ப் I could benefit monetarily from the project or other item about which I am commenting
The environmental review, consultation, and other actions required by applicable Federal environmental laws for this project are being, or have been, carried-out by TxDOT pursuant to 23 U.S.C. 327 and a Memorandum of Understanding dated December 16, 2014, and executed by FHWA and TxDOT.
NAME: AT NOTO
Address:

CITY:



Proposed Intersection Improvement
State Highway (SH) 78 (Gariand Road/East Grand Avenue) at Gaston Avenue
Dallas County, Texas
CSJ: 0009-02-067
November 13, 2018

The Texas Department of Transportation is seeking your comments on the proposed project. All written comments are welcome. All written comments must be postmarked by November 28, 2018.

Please Print
FOR OPTION 2
(Per Texas Transportation Code, §201.811(a)(5)): check each of the following boxes that apply to you:
<ul> <li>□ I am employed by TxDOT</li> <li>□ I do business with TxDOT</li> <li>□ I could benefit monetarily from the project or other item about which I am commenting</li> </ul>
The environmental review, consultation, and other actions required by applicable Federal environmental laws for this

project are being, or have been, carried-out by TxDOT pursuant to 23 U.S.C. 327 and a Memorandum of Understanding dated December 16, 2014, and executed by FHWA and TxDOT.

NAME: /TRANT NALL

ADDRESS

CITY



Proposed Intersection Improvement
State Highway (SH) 78 (Garland Road/East Grand Avenue) at Gaston Avenue
Dailas County, Texas
CSJ: 0009-02-067
November 13, 2018

Please Print
I totally sport after 2 and feel
this is the best option for traffic, safety,
etc. I can a resident of Forest Hills
(Per Texas Transportation Code, §201.811(a)(5)): check each of the following boxes that apply to you:
☐ I am employed by TxDOT
<ul> <li>□ I do business with TxDOT</li> <li>□ I could benefit monetarily from the project or other item about which I am commenting</li> </ul>
The environmental review, consultation, and other actions required by applicable Federal environmental laws for this
project are being, or have been, carried-out by TxDOT pursuant to 23 U.S.C. 327 and a Memorandum of Understanding dated December 16, 2014, and executed by FHWA and TxDOT.
NAME: Kathy Wall
Address:



Proposed Intersection Improvement
State Highway (SH) 78 (Garland Road/East Grand Avenue) at Gaston Avenue
Dallas County, Texas
CSJ: 0009-02-067
November 13, 2018

Please Print	_ 1	6.	
yoted on it.	Dotson Z!	West to the mes	etros
,,,,,,,,,,,,,,,,,,,,,,,,,,,,,,,,,,,,,,,			
(Per Texas Transportation Code, §2 ☐ I am employed by TxDOT ☐ I do business with TxDOT ☐ I could benefit monetarily from t		t which Lam commenting	;
The environmental review, consulta	ation, and other actions requi n, carried-out by TxDOT pur 5, 2014, and executed by FHV	red by applicable Federal environmen suant to 23 U.S.C. 327 and a M	
A	ADDRESS		



Proposed Intersection Improvement
State Highway (SH) 78 (Garland Road/East Grand Avenue) at Gaston Avenue
Dallas County, Texas
CSJ: 0009-02-067
November 13, 2018

Please Print
I SUPPORT OPTION 2. THE PROCESS HAS BEEN
TRANSPARENT OF PEFLECTIVE OF THE PUBLIC'S
INPUT.
<u> </u>
<u> </u>
(Per Texas Transportation Code, §201.811(a)(5)): check each of the following boxes that apply to you:
□ I am employed by TxDOT □ I do business with TxDOT
☐ I could benefit monetarily from the project or other item about which I am commenting
The environmental review, consultation, and other actions required by applicable Federal environmental laws for this project are being, or have been, carried-out by TxDOT pursuant to 23 U.S.C. 327 and a Memorandum of Understanding dated December 16, 2014, and executed by FHWA and TxDOT.
NAME: 138AT CREST
Address:



Proposed Intersection Improvement
State Highway (SH) 78 (Garland Road/East Grand Avenue) at Gaston Avenue
Dallas County, Texas
CSJ: 0009-02-067
November 13, 2018

Please Print	Asa	citizen	and	residen	4 04	Lakenery
	I' 50	pport +	Fd.			
				<del></del>		
(Per Texas Transpor ☐ I am employed by ☐ I do business wit	/ TxDOT	01.811(a)(5)): ched	ck each of t	he following bo	exes that apply	to you:
☐ I could benefit m	onetarily from the	e project or other i	tem about	which I am com	nmenting	
	or have been,	carried-out by To	xDOT purs	uant to 23 U.		onmental laws for this a Memorandum of
		Name:			<u>_</u>	
	AD	DRESS:				
					STATE:	ZIP:



Proposed Intersection Improvement
State Highway (SH) 78 (Garland Road/East Grand Avenue) at Gaston Avenue
Dailas County, Texas
CSJ: 0009-02-067
November 13, 2018

The Texas Department of Transportation is seeking your comments on the proposed project. All written comments are welcome. All written comments must be postmarked by November 28, 2018.

Please Print adame citizen 3 homeowner of (Per Texas Transportation Code, §201.811(a)(5)): check each of the following boxes that apply to you: ☐ I am employed by TxDOT ☐ I do business with TxDOT ☐ I could benefit monetarily from the project or other item about which I am commenting The environmental review, consultation, and other actions required by applicable Federal environmental laws for this project are being, or have been, carried-out by TxDOT pursuant to 23 U.S.C. 327 and a Memorandum of Understanding dated December 16, 2014, and executed by FHWA and TxDOT. NAME: ADDRES

STATE:

ZIP:

CITY:



Proposed Intersection Improvement
State Highway (SH) 78 (Garland Road/East Grand Avenue) at Gaston Avenue
Dallas County, Texas
CSJ: 0009-02-067
November 13, 2018

Please Print
I support option #2
I want a safer intersection for Vehicles + Redestrians
people shouldn't buy a house on Gaston if they don't want to live on a busy street
(Per Texas Transportation Code, §201.811(a)(5)): check each of the following boxes that apply to you:  ☐ I am employed by TxDOT ☐ I do business with TxDOT ☐ I could benefit monetarily from the project or other item about which I am commenting
The environmental review, consultation, and other actions required by applicable Federal environmental laws for this project are being, or have been, carried-out by TxDOT pursuant to 23 U.S.C. 327 and a Memorandum of Understanding dated December 16, 2014, and executed by FHWA and TxDOT.
NAME: Melisse Duomosik
Address:



Proposed Intersection Improvement
State Highway (SH) 78 (Garland Road/East Grand Avenue) at Gaston Avenue
Dallas County, Texas
CSJ: 0009-02-067
November 13, 2018

Please Print
Josep & strong support option to
<u> </u>
<del>-</del>
(Per Texas Transportation Code, §201.811(a)(5)); check each of the following boxes that apply to you: □ I am employed by TxDOT
<ul> <li>I do business with TxDOT</li> <li>I could benefit monetarily from the project or other item about which I am commenting</li> </ul>
The environmental review, consultation, and other actions required by applicable Federal environmental laws for this project are being, or have been, carried-out by TxDOT pursuant to 23 U.S.C. 327 and a Memorandum of Understanding dated December 16, 2014, and executed by FHWA and TxDOT.
NAME: Charles Dowler
Address:



Proposed Intersection Improvement
State Highway (SH) 78 (Garland Road/East Grand Avenue) at Gaston Avenue
Dallas County, Texas
CSJ: 0009-02-067
November 13, 2018

Please Print
I support Option 2 because it is the best solution as
domonstrated by the work performed and evaluations made
(Per Texas Transportation Code, §201.811(a)(5)): check each of the following boxes that apply to you:
☐ I am employed by TxDOT
<ul> <li>□ I do business with TxDOT</li> <li>□ I could benefit monetarily from the project or other item about which I am commenting</li> </ul>
a reduce benefit monetarily from the project of other flem about which ram commenting
The environmental review, consultation, and other actions required by applicable Federal environmental laws for this project are being, or have been, carried-out by TxDOT pursuant to 23 U.S.C. 327 and a Memorandum of Understanding dated December 16, 2014, and executed by FHWA and TxDOT.
NAME: GORDON WATSON
Address:



Proposed Intersection improvement State Highway (SH) 78 (Garland Road/East Grand Avenue) at Gaston Avenue Dallas County, Texas CSJ: 0009-02-067 November 13, 2018

The Texas Department of Transportation is seeking your comments on the proposed project. All written comments are welcome

All written comments must be postmarked by November 28, 2018.
Please Print Support Option 2.
eventmeeting since tolle,
<del></del>
72 .
(Per Texas Transportation Code, §201.811(a)(5)): check each of the following boxes that apply to you:
□ I am employed by TxDOT □ I do business with TxDOT
☐ I could benefit monetarily from the project or other item about which I am commenting
The environmental review, consultation, and other actions required by applicable Federal environmental laws for this project are being, or have been, carried-out by TxDOT pursuant to 23 U.S.C. 327 and a Memorandum of Understanding dated December 16, 2014, and executed by FHWA and TxDOT.
NAME: (2) OVIA SANDOVA
Address



Proposed Intersection Improvement
State Highway (SH) 78 (Garland Road/East Grand Avenue) at Gaston Avenue
Dallas County, Texas
CSJ: 0009-02-067
November 13, 2018

Please Print
1 support the existing plan for Opts in 2.
<del></del>
(Per Texas Transportation Code, §201.811(a)(5)): check each of the following boxes that apply to you:
☐ I am employed by TxDOT
☐ I do business with TxDOT
☐ I could benefit monetarily from the project or other item about which I am commenting
The environmental review, consultation, and other actions required by applicable Federal environmental laws for this project are being, or have been, carried-out by TxDOT pursuant to 23 U.S.C. 327 and a Memorandum of Understanding dated December 16, 2014, and executed by FHWA and TxDOT.
NAME: Mary Sup Hayware
Apprece



Proposed Intersection Improvement
State Highway (SH) 78 (Garland Road/East Grand Avenue) at Gaston Avenue
Dailas County, Texas
CSJ: 0009-02-067
November 13, 2018

The Texas Department of Transportation is seeking your comments on the proposed project. All written comments are welcome. All written comments must be postmarked by November 28, 2018.

MOVE FOR WARD WITH ASSOCIATED MODIFICATIONS,
MOUNT FOR HARD HUTH NEW MIKE YOUNG
MOVE TOP WHAT WITH ASSOCIATION MOVIETCHTICHTS
(Per Texas Transportation Code, §201.811(a)(5)): check each of the following boxes that apply to you:
□ I am employed by TxDOT
□ I do business with TxDOT
Li I could benefit monetarily from the project or other item about which I am commenting
The environmental review, consultation, and other actions required by applicable Federal environmental laws for this project are being, or have been, carried-out by TxDOT pursuant to 23 U.S.C. 327 and a Memorandum of Understanding dated December 16, 2014, and executed by FHWA and TxDOT.
NAME: GERALD WORKALL FAT

ADDRESS:

CITY:



Proposed Intersection Improvement
State Highway (SH) 78 (Garland Road/East Grand Avenue) at Gaston Avenue
Dallas County, Texas
CSJ: 0009-02-067
November 13, 2018

The Texas Department of Transportation is seeking your comments on the proposed project. All written comments are welcome. All written comments must be postmarked by November 28, 2018.

Please Print
I AM in Support of option 2.
we wood to fix this dangerous Entergetion.
<ul> <li>(Per Texas Transportation Code, §201.811(a)(5)): check each of the following boxes that apply to you:</li> <li>□ I am employed by TxDOT</li> <li>□ I do business with TxDOT</li> <li>□ I could benefit monetarily from the project or other item about which I am commenting</li> </ul>
The environmental review, consultation, and other actions required by applicable Federal environmental laws for this project are being, or have been, carried-out by TxDOT pursuant to 23 U.S.C. 327 and a Memorandum of Understanding dated December 16, 2014, and executed by FHWA and TxDOT.
NAME: Tom Simmonds
Address:

CITY:



Proposed Intersection Improvement
State Highway (SH) 78 (Garland Road/East Grand Avenue) at Gaston Avenue
Dallas County, Texas
CSJ: 0009-02-067
November 13, 2018

Please Print I OPPOSE Option 2 primarily because of the
large radius curve from Garland to Gaston which does
nothing to slow down/calm traffic and poses a
danger to pedestrians and increases the risk of
automobile pedestrian biaycle accidents/collisions.
I also appose Gotton Z because Thave not
seen or heard of an impact assessment that
goes bound addresses issues beyond the intersect
I believe a plan that works would work would
slow/calm traffic and take pedestrian safety
into account.
/B. T.
(Per Texas Transportation Code, §201.811(a)(5)): check each of the following boxes that apply to you:
☐ I am employed by TxDOT ☐ I do business with TxDOT
☐ I could benefit monetarily from the project or other item about which I am commenting
The environmental review, consultation, and other actions required by applicable Federal environmental laws for this project are being, or have been, carried-out by TxDOT pursuant to 23 U.S.C. 327 and a Memorandum of Understanding dated December 16, 2014, and executed by FHWA and TxDOT.
NAME: HEIDI GOAD
Address:



Proposed Intersection Improvement
State Highway (SH) 78 (Garland Road/East Grand Avenue) at Gaston Avenue
Dallas County, Texas
CSJ: 0009-02-067
November 13, 2018

Please Print I live in Forest Hills, I SUPPORT DOLLON &
The traffic study data shows that option 2
provides the best management of the intersection while
produces the loss that age of the state of t
bong and most made of priorial misting
at us a major link tor East Dallas to all
things on the other side of White RockLake
Please keep Option 2. ( Northerly by
(Per Texas Transportation Code, §201.811(a)(5)): check each of the following boxes that apply to you:
□ I am employed by TxDOT
☐ I do business with TxDOT
☐ I could benefit monetarily from the project or other item about which I am commenting
The environmental review, consultation, and other actions required by applicable Federal environmental laws for this project are being, or have been, carried-out by TxDOT pursuant to 23 U.S.C. 327 and a Memorandum of Understanding dated December 16, 2014, and executed by FHWA and TxDOT.
NAME: Heather Wolf
Address



Proposed Intersection Improvement
State Highway (SH) 78 (Garland Road/East Grand Avenue) at Gaston Avenue
Dalias County, Texas
CSJ: 0009-02-067
November 13, 2018

Please Print
12m ok with option (2)
<del></del>
(Per Texas Transportation Code, §201.811(a)(5)): check each of the following boxes that apply to you:
<ul> <li>□ I am employed by TxDOT</li> <li>□ I do business with TxDOT</li> <li>□ I could benefit monetarily from the project or other item about which I am commenting</li> </ul>
The environmental review, consultation, and other actions required by applicable Federal environmental laws for this project are being, or have been, carried-out by TxDOT pursuant to 23 U.S.C. 327 and a Memorandum of Understanding dated December 16, 2014, and executed by FHWA and TxDOT.
NAME: HARVEY FMILLES
Address:



Proposed Intersection Improvement
State Highway (SH) 78 (Garland Road/East Grand Avenue) at Gaston Avenue
Dallas County, Texas
CSJ: 0009-02-067
November 13, 2018

Please Print
to public input. This process did not do that it makes me san to see our government work life this-
(Per Texas Transportation Code, §201.811(a)(5)): check each of the following boxes that apply to you: □ I am employed by TxDOT □ I do business with TxDOT □ I could benefit monetarily from the project or other item about which I am commenting
The environmental review, consultation, and other actions required by applicable Federal environmental laws for project are being, or have been, carried-out by TxDOT pursuant to 23 U.S.C. 327 and a Memorandum Understanding dated December 16, 2014, and executed by FHWA and TxDOT.
NAME: HOLVIVE to the hour of



Proposed Intersection Improvement
State Highway (SH) 78 (Garland Road/East Grand Avenue) at Gaston Avenue
Dailas County, Texas
CSJ: 0009-02-067
November 13, 2018

	Please Print
_	Station 23+50 Median Open Tram GULK TUP
	needs to be under especially for left turns
	going west on Award Mond, or going south
	lon Frit Grand Allenne.
_	Tom for Option 2
	· "-
	(Per Texas Transportation Code, §201.811(a)(5)); check each of the following boxes that apply to you:
	니 I am employed by TxDOT 니 I do business with TxDOT
	☐ I could benefit monetarily from the project or other item about which I am commenting
	The environmental review, consultation, and other actions required by applicable Federal environmental laws for this project are being, or have been, carried-out by TxDOT pursuant to 23 U.S.C. 327 and a Memorandum of Understanding dated December 16, 2014, and executed by FHWA and TxDOT.
	NAME: Harry Warren
	Address:



Proposed Intersection Improvement
State Highway (SH) 78 (Garland Road/East Grand Avenue) at Gaston Avenue
Dallas County, Texas
CSJ: 0009-02-067
November 13, 2018

The Texas Department of Transportation is seeking your comments on the proposed project. All written comments are welcome. All written comments must be postmarked by November 28, 2018.

Please Print so On option one there is big triangle. I like triangles. It he IPS traffic flow and triangle and traffic start with "tr= alliferation is also something I like. Option one is best chaice
(Per Texas Transportation Code, §201.811(a)(5)): check each of the following boxes that apply to you:  ☐ I am employed by TxDOT ☐ I do business with TxDOT ☐ I could benefit monetarily from the project or other item about which I am commenting  The environmental review, consultation, and other actions required by applicable Federal environmental laws for this project are being, or have been, carried-out by TxDOT pursuant to 23 U.S.C. 327 and a Memorandum of Understanding dated December 16, 2014, and executed by FHWA and TxDOT.
NAME: Grant Olszewski

ADDRESS:

CITY:



Proposed Intersection Improvement
State Highway (SH) 78 (Garland Road/East Grand Avenue) at Gaston Avenue
Dallas County, Texas
CSJ: 0009-02-067
November 13, 2018

Please Print Support Option 2!
It is critical to all se Fast Dallas cost/south or
the 3-G intersection to continue the connectivit
they concertly enjoy. To go with Option 2
means that traversing 3 5 becomes safer and
should diminate the truly hazardous danger
zones that currently exist. To do nothing leaves
in place mange larges that are confusing at
best lethal at worst. Option 2 provides for
enhanced safety for motorists, pedestrians and
ciplists and as a much specialed appreciated
visual improvement of what is now an orathaction
deselict intersection
(Per Texas Transportation Code, §201.811(a)(5)): check each of the following boxes that apply to you:
□ I am employed by TxDOT
☐ I do business with TxDOT
☐ I could benefit monetarily from the project or other item about which I am commenting
The environmental review, consultation, and other actions required by applicable Federal environmental laws for this project are being, or have been, carried-out by TxDOT pursuant to 23 U.S.C. 327 and a Memorandum of Understanding dated December 16, 2014, and executed by FHWA and TxDOT.
NAME: _ Gloria Tarpley
Address: _



Proposed Intersection Improvement
State Highway (SH) 78 (Garland Road/East Grand Avenue) at Gaston Avenue
Dallas County, Texas
CSJ: 0009-02-067
November 13, 2018

The Texas Department of Transportation is seeking your comments on the proposed project. All written comments are welcome. All written comments must be postmarked by November 28, 2018.

Please Print
I support often 2. IT RECOGNIZES THE
REALTY THAT THE FLOW ON GARBOND
concentrates into GASTON. Any THING ELSE
will Not CHANGE THIS REALITY IT JUST
CAUSES THE FLOW TO DIVERT TO & SVERWHELM
ALTERNATIVE RESIDENTIAL STREETS - WINSTERD, GOVISTA
of THE C' STRIETS THAT IS THULY MAYEROUS
(Per Texas Transportation Code, §201.811(a)(5)): check each of the following boxes that apply to you:  ☐ I am employed by TxDOT ☐ I do business with TxDOT ☐ I could benefit monetarily from the project or other item about which I am commenting
The environmental review, consultation, and other actions required by applicable Federal environmental laws for this project are being, or have been, carried-out by TxDOT pursuant to 23 U.S.C. 327 and a Memorandum of Understanding dated December 16, 2014, and executed by FHWA and TxDOT.
NAME: GEORGE TARPLEM
ADDRESS:

CITY:



Proposed Intersection Improvement
State Highway (SH) 78 (Gariand Road/East Grand Avenue) at Gaston Avenue
Dallas County, Texas
CSJ: 0009-02-067
November 13, 2018

The Texas Department of Transportation is seeking your comments on the proposed project. All written comments are welcome. All written comments must be postmarked by November 28, 2018.

Please Print
# 1 Tx Do T Has stueded Opton 1 ? Optim 2 and does
not anticapte any additional traffic being driven onto Caston Geon Garlacd as a result of Option 2 VS 1
onto Caston Geon Garlard as a result of Option 2 VS 1
# 2 optiais 2 los les waiting time for drules 5. 2 pecards
appared to option 1 with 30.5 Seconds and that
is what LCRFT wants. With that delay it will
such traxpic onto Louing, Lahewood Blod,
Lakeshore entire Lakewood neeglibahad
#3 option 2 has shortest crosswalls thus making
pedestrian applist navigation less dangerous
#4 Place do not delay this much needed enhancement
to the 3a Intersection any futher. allow TXDOT to continue
Per Texas Transportation Code, §201.811(a)(5)): check each of the following boxes that apply to you:
Per Texas Transportation Code, §201.811(a)(5)): check each of the following boxes that apply to you:  I am employed by TxDOT the process that was solection in your  I do business with TxDOT Constit wents during the public input meeting
☐ I could benefit monetarily from the project or other item about which I am commenting
The environmental review, consultation, and other actions required by applicable Federal environmental laws for this project are being, or have been, carried-out by TxDOT pursuant to 23 U.S.C. 327 and a Memorandum of Understanding dated December 16, 2014, and executed by FHWA and TxDOT.
NAME: FRED WEZSH

ADDRESS:

CITY:

We support the process (and subsequent result) surrounding the improvement to the Gaston/Garland/Grand ("3G") intersection in East Dallas. We believe that the public input process was fair, transparent, and that the result ("Option 2") is representative of the feedback provided by the public from those meetings. We further understand the following:

- Option 2 is half \$1 million cheaper than what the LCFRT (distracting yard sign campaign) is advocating for.
- Option 2 has the largest green space to enhance beautification of the gateway to our area whereas the LCFRT is advocating for smaller green space at 3G.
- Option 2 has the shortest crosswalks thus making pedestrian/cyclist navigation less dangerous
  while the option 1 creates "islands" in the middle of the intersection where people will be
  stranded during the 5 traffic light cycles.
- Option 2 has fewer traffic light cycles (3 compared to 5 with LCRFT's option 1), thus making it
  more efficient for automobiles AND safer for pedestrians. MORE traffic lights make it MORE
  complicated for everyone!
- Option 2 has less waiting time for drivers [3.1 seconds as opposed to 30.5 seconds with LCRFT's option 1 (8.1 seconds currently)]. Once more, with a 30.5 second delay (over 3 times more than what it is now!) that the LCFRT advocates, it will inevitably force traffic from Garland Road to start using Winsted as a reliever route. Thereby increasing traffic on Loving, White Rock Road, Lakeshore, and the entire Lakewood neighborhood near White Rock Lake.
- "Option 2" was selected by residents, businesses, and stakeholders who took the time to go to the public input meetings beginning back in 2016
- 70% (14 of 20) of the tables at the public meetings chose some version of the "Reverse-T" intersection (8 tables chose Option 2, 3 tables chose Option 4, and 3 tables chose Option 5)
- The natural flow shows that 70% of current morning traffic takes Gaston from Garland
- TxDOT has studied Option 1 and Option 2 and does not anticipate any additional traffic being driven onto Gaston from Garland as a result of Option 2 versus Option 1.

Please do not delay this much needed enhancement to the 3G intersection any further and allow TxDOT to continue the process that was selected by your constituents during the public input meetings.

Thank you	
Signed:	15000
Addres	

We support the process (and subsequent result) surrounding the improvement to the Gaston/Garland/Grand ("3G") intersection in East Dallas. We believe that the public input process was fair, transparent, and that the result ("Option 2") is representative of the feedback provided by the public from those meetings. We further understand the following:

- Option 2 is half \$1 million cheaper than what the LCFRT (distracting yard sign campaign) is advocating for.
- Option 2 has the largest green space to enhance beautification of the gateway to our area whereas the LCFRT is advocating for smaller green space at 3G.
- Option 2 has the shortest crosswalks thus making pedestrian/cyclist navigation less dangerous
  while the option 1 creates "islands" in the middle of the intersection where people will be
  stranded during the 5 traffic light cycles.
- Option 2 has fewer traffic light cycles (3 compared to 5 with LCRFT's option 1), thus making it
  more efficient for automobiles AND safer for pedestrians. MORE traffic lights make it MORE
  complicated for everyone!
- Option 2 has less waiting time for drivers [3.1 seconds as opposed to 30.5 seconds with LCRFT's option 1 (8.1 seconds currently)]. Once more, with a 30.5 second delay (over 3 times more than what it is now!) that the LCFRT advocates, it will inevitably force traffic from Garland Road to start using Winsted as a reliever route. Thereby increasing traffic on Loving, White Rock Road, Lakeshore, and the entire Lakewood neighborhood near White Rock Lake.
- "Option 2" was selected by residents, businesses, and stakeholders who took the time to go to the public input meetings beginning back in 2016
- 70% (14 of 20) of the tables at the public meetings chose some version of the "Reverse-T" intersection (8 tables chose Option 2, 3 tables chose Option 4, and 3 tables chose Option 5)
- The natural flow shows that 70% of current morning traffic takes Gaston from Garland
- TxDOT has studied Option 1 and Option 2 and does not anticipate any additional traffic being driven onto Gaston from Garland as a result of Option 2 versus Option 1.

Please do not delay this much needed enhancement to the 3G intersection any further and allow TxDOT to continue the process that was selected by your constituents during the public input meetings.

We support the process that led to the decision that was made by the pul	olic and TxDOT through the
public input process (also known as "Option 2").	
Thank you	PETER LOUDIS
Address:_	

We support the process (and subsequent result) surrounding the improvement to the Gaston/Garland/Grand ("3G") intersection in East Dallas. We believe that the public input process was fair, transparent, and that the result ("Option 2") is representative of the feedback provided by the public from those meetings. We further understand the following:

- Option 2 is half \$1 million cheaper than what the LCFRT (distracting yard sign campaign) is advocating for.
- Option 2 has the largest green space to enhance beautification of the gateway to our area whereas the LCFRT is advocating for smaller green space at 3G.
- Option 2 has the shortest crosswalks thus making pedestrian/cyclist navigation less dangerous
  while the option 1 creates "islands" in the middle of the intersection where people will be
  stranded during the 5 traffic light cycles.
- Option 2 has fewer traffic light cycles (3 compared to 5 with LCRFT's option 1), thus making it
  more efficient for automobiles AND safer for pedestrians. MORE traffic lights make it MORE
  complicated for everyone!
- Option 2 has less waiting time for drivers [3.1 seconds as opposed to 30.5 seconds with LCRFT's option 1 (8.1 seconds currently)]. Once more, with a 30.5 second delay (over 3 times more than what it is now!) that the LCFRT advocates, it will inevitably force traffic from Garland Road to start using Winsted as a reliever route. Thereby increasing traffic on Loving, White Rock Road, Lakeshore, and the entire Lakewood neighborhood near White Rock Lake.
- "Option 2" was selected by residents, businesses, and stakeholders who took the time to go to the public input meetings beginning back in 2016
- 70% (14 of 20) of the tables at the public meetings chose some version of the "Reverse-T" intersection (8 tables chose Option 2, 3 tables chose Option 4, and 3 tables chose Option 5)
- The natural flow shows that 70% of current morning traffic takes Gaston from Garland
- TxDOT has studied Option 1 and Option 2 and does not anticipate any additional traffic being driven onto Gaston from Garland as a result of Option 2 versus Option 1.

Please do not delay this much needed enhancement to the 3G intersection any further and allow TxDOT to continue the process that was selected by your constituents during the public input meetings.

Thank you	
Signed: Kary Hayn	
Address: 4	

We support the process (and subsequent result) surrounding the improvement to the Gaston/Garland/Grand ("3G") intersection in East Dallas. We believe that the public input process was fair, transparent, and that the result "Option 2" is representative of the feedback provided by the public from those meetings. We further understand the following:

- Option 2 has the largest green space to enhance beautification of the gateway to our area whereas the LCFRT is advocating for smaller green space at 3G.
- Option 2 has the shortest crosswalks thus making pedestrian/cyclist navigation less dangerous
  while the option 1 creates "islands" in the middle of the intersection where people will be
  stranded during the 5 traffic light cycles.
- Option 2 has fewer traffic light cycles (3 compared to 5 with LCRFT's option 1), thus making it
  more efficient for automobiles AND safer for pedestrians. MORE traffic lights make it MORE
  complicated for everyone!
- Option 2 has less waiting time for drivers [5.3 seconds as opposed to 30.5 seconds with LCRFT's option 1 (8.1 seconds currently)]. Once more, with a 30.5 second delay (over 3 times more than what it is now!) that the LCFRT advocates, it will inevitably force traffic from Garland Road to start using Winsted as a reliever route. Thereby increasing traffic on Loving, White Rock Road, Lakeshore, and the entire Lakewood neighborhood near White Rock Lake.
- Option 2 is ½ million dollars cheaper than what the LCFRT (distracting yard sign campaign) is advocating.
- Option 2 was selected by residents, businesses, and stakeholders who took the time to go to the public input meetings beginning back in 2016
- 70% (14 of 20) of the tables at the public meetings chose some version of the "Reverse-T" intersection (8 tables chose Option 2, 3 tables chose Option 4, and 3 tables chose Option 5)
- The natural flow shows that 70% of current morning traffic takes Gaston from Garland
- TxDOT has studied Option 1 and Option 2 and does not anticipate any additional traffic being driven onto Gaston from Garland as a result of Option 2 versus Option 1.

Please do not delay this much needed enhancement to the 3G intersection any further and allow TxDOT to continue the process that was selected by your constituents during the public input meetings.

We support the process that led to the decision that was made by the public and TxDOT through the public input process (also known as "Option 2").

Signéd: Deservent de Spenk tonight.

We support the process (and subsequent result) surrounding the improvement to the Gaston/Garland/Grand ("3G") intersection in East Dallas. We believe that the public input process was fair, transparent, and that the result "Option 2" is representative of the feedback provided by the public from those meetings. We further understand the following:

- Option 2 has the largest green space to enhance beautification of the gateway to our area whereas the LCFRT is advocating for smaller green space at 3G.
- Option 2 has the shortest crosswalks thus making pedestrian/cyclist navigation less dangerous
  while the option 1 creates "islands" in the middle of the intersection where people will be
  stranded during the 5 traffic light cycles.
- Option 2 has fewer traffic light cycles (3 compared to 5 with LCRFT's option 1), thus making it
  more efficient for automobiles AND safer for pedestrians. MORE traffic lights make it MORE
  complicated for everyone!
- Option 2 has less waiting time for drivers [5.3 seconds as opposed to 30.5 seconds with LCRFT's option 1 (8.1 seconds currently)]. Once more, with a 30.5 second delay (over 3 times more than what it is now!) that the LCFRT advocates, it will inevitably force traffic from Garland Road to start using Winsted as a reliever route. Thereby increasing traffic on Loving, White Rock Road, Lakeshore, and the entire Lakewood neighborhood near White Rock Lake.
- Option 2 is ½ million dollars cheaper than what the LCFRT (distracting yard sign campaign) is advocating.
- Option 2 was selected by residents, businesses, and stakeholders who took the time to go to the public input meetings beginning back in 2016
- 70% (14 of 20) of the tables at the public meetings chose some version of the "Reverse-T" intersection (8 tables chose Option 2, 3 tables chose Option 4, and 3 tables chose Option 5)
- The natural flow shows that 70% of current morning traffic takes Gaston from Garland
- TxDOT has studied Option 1 and Option 2 and does not anticipate any additional traffic being driven onto Gaston from Garland as a result of Option 2 versus Option 1.

Please do not delay this much needed enhancement to the 3G intersection any further and allow TxDOT to continue the process that was selected by your constituents during the public input meetings.

Thank you	
Signed: Noball Barro	<u> </u>
Addre	

We support the process (and subsequent result) surrounding the improvement to the Gaston/Garland/Grand ("3G") intersection in East Dallas. We believe that the public input process was fair, transparent, and that the result "Option 2" is representative of the feedback provided by the public from those meetings. We further understand the following:

- Option 2 has the largest green space to enhance beautification of the gateway to our area whereas the LCFRT is advocating for smaller green space at 3G.
- Option 2 has the shortest crosswalks thus making pedestrian/cyclist navigation less dangerous
  while the option 1 creates "islands" in the middle of the intersection where people will be
  stranded during the 5 traffic light cycles.
- Option 2 has fewer traffic light cycles (3 compared to 5 with LCRFT's option 1), thus making it
  more efficient for automobiles AND safer for pedestrians. MORE traffic lights make it MORE
  complicated for everyone!
- Option 2 has less waiting time for drivers [5.3 seconds as opposed to 30.5 seconds with LCRFT's option 1 (8.1 seconds currently)]. Once more, with a 30.5 second delay (over 3 times more than what it is now!) that the LCFRT advocates, it will inevitably force traffic from Garland Road to start using Winsted as a reliever route. Thereby increasing traffic on Loving, White Rock Road, Lakeshore, and the entire Lakewood neighborhood near White Rock Lake.
- Option 2 is ½ million dollars cheaper than what the LCFRT (distracting yard sign campaign) is advocating.
- Option 2 was selected by residents, businesses, and stakeholders who took the time to go to the public input meetings beginning back in 2016
- 70% (14 of 20) of the tables at the public meetings chose some version of the "Reverse-T" intersection (8 tables chose Option 2, 3 tables chose Option 4, and 3 tables chose Option 5)
- The natural flow shows that 70% of current morning traffic takes Gaston from Garland
- TxDOT has studied Option 1 and Option 2 and does not anticipate any additional traffic being driven onto Gaston from Garland as a result of Option 2 versus Option 1.

Please do not delay this much needed enhancement to the 3G intersection any further and allow TxDOT to continue the process that was selected by your constituents during the public input meetings.

Thank you	
Signed:	a
Address	

We support the process (and subsequent result) surrounding the improvement to the Gaston/Garland/Grand ("3G") intersection in East Dallas. We believe that the public input process was fair, transparent, and that the result "Option 2" is representative of the feedback provided by the public from those meetings. We further understand the following:

- Option 2 has the largest green space to enhance beautification of the gateway to our area whereas the LCFRT is advocating for smaller green space at 3G.
- Option 2 has the shortest crosswalks thus making pedestrian/cyclist navigation less dangerous
  while the option 1 creates "islands" in the middle of the intersection where people will be
  stranded during the 5 traffic light cycles.
- Option 2 has fewer traffic light cycles (3 compared to 5 with LCRFT's option 1), thus making it
  more efficient for automobiles AND safer for pedestrians. MORE traffic lights make it MORE
  complicated for everyone!
- Option 2 has less waiting time for drivers [5.3 seconds as opposed to 30.5 seconds with LCRFT's option 1 (8.1 seconds currently)]. Once more, with a 30.5 second delay (over 3 times more than what it is now!) that the LCFRT advocates, it will inevitably force traffic from Garland Road to start using Winsted as a reliever route. Thereby increasing traffic on Loving, White Rock Road, Lakeshore, and the entire Lakewood neighborhood near White Rock Lake.
- Option 2 is % million dollars cheaper than what the LCFRT (distracting yard sign campaign) is advocating.
- Option 2 was selected by residents, businesses, and stakeholders who took the time to go to the public input meetings beginning back in 2016
- 70% (14 of 20) of the tables at the public meetings chose some version of the "Reverse-T" intersection (8 tables chose Option 2, 3 tables chose Option 4, and 3 tables chose Option 5)
- The natural flow shows that 70% of current morning traffic takes Gaston from Garland
- TxDOT has studied Option 1 and Option 2 and does not anticipate any additional traffic being driven onto Gaston from Garland as a result of Option 2 versus Option 1.

Please do not delay this much needed enhancement to the 3G intersection any further and allow TxDOT to continue the process that was selected by your constituents during the public input meetings.

Thank you	
Signed: Rometh	
Addres	

We support the process (and subsequent result) surrounding the improvement to the Gaston/Garland/Grand ("3G") intersection in East Dalias. We believe that the public input process was fair, transparent, and that the result "Option 2" is representative of the feedback provided by the public from those meetings. We further understand the following:

- Option 2 has the largest green space to enhance beautification of the gateway to our area whereas the LCFRT is advocating for smaller green space at 3G.
- Option 2 has the shortest crosswalks thus making pedestrian/cyclist navigation less dangerous
  while the option 1 creates "islands" in the middle of the intersection where people will be
  stranded during the 5 traffic light cycles.
- Option 2 has fewer traffic light cycles (3 compared to 5 with LCRFT's option 1), thus making it
  more efficient for automobiles AND safer for pedestrians. MORE traffic lights make it MORE
  complicated for everyone!
- Option 2 has less waiting time for drivers [5.3 seconds as opposed to 30.5 seconds with LCRFT's option 1 (8.1 seconds currently)]. Once more, with a 30.5 second delay (over 3 times more than what it is now!) that the LCFRT advocates, it will inevitably force traffic from Garland Road to start using Winsted as a reliever route. Thereby increasing traffic on Loving, White Rock Road, Lakeshore, and the entire Lakewood neighborhood near White Rock Lake.
- Option 2 is ½ million dollars cheaper than what the LCFRT (distracting yard sign campaign) is advocating.
- Option 2 was selected by residents, businesses, and stakeholders who took the time to go to the public input meetings beginning back in 2016
- 70% (14 of 20) of the tables at the public meetings chose some version of the "Reverse-T" intersection (8 tables chose Option 2, 3 tables chose Option 4, and 3 tables chose Option 5)
- The natural flow shows that 70% of current morning traffic takes Gaston from Garland
- TxDOT has studied Option 1 and Option 2 and does not anticipate any additional traffic being driven onto Gaston from Garland as a result of Option 2 versus Option 1.

Please do not delay this much needed enhancement to the 3G intersection any further and allow TxDOT to continue the process that was selected by your constituents during the public input meetings.

Thank you	
Signed: Signed:	d
Address:	

We support the process (and subsequent result) surrounding the improvement to the Gaston/Garland/Grand ("3G") intersection in East Dallas. We believe that the public input process was fair, transparent, and that the result "Option 2" is representative of the feedback provided by the public from those meetings. We further understand the following:

- Option 2 has the largest green space to enhance beautification of the gateway to our area whereas the LCFRT is advocating for smaller green space at 3G.
- Option 2 has the shortest crosswalks thus making pedestrian/cyclist navigation less dangerous
  while the option 1 creates "islands" in the middle of the intersection where people will be
  stranded during the 5 traffic light cycles.
- Option 2 has fewer traffic light cycles (3 compared to 5 with LCRFT's option 1), thus making it more efficient for automobiles AND safer for pedestrians. MORE traffic lights make it MORE complicated for everyone!
- Option 2 has less waiting time for drivers [5.3 seconds as opposed to 30.5 seconds with LCRFT's option 1 (8.1 seconds currently)]. Once more, with a 30.5 second delay (over 3 times more than what it is now!) that the LCFRT advocates, it will inevitably force traffic from Garland Road to start using Winsted as a reliever route. Thereby increasing traffic on Loving, White Rock Road, Lakeshore, and the entire Lakewood neighborhood near White Rock Lake.
- Option 2 is ½ million dollars cheaper than what the LCFRT (distracting yard sign campaign) is advocating.
- Option 2 was selected by residents, businesses, and stakeholders who took the time to go to the
  public input meetings beginning back in 2016
- 70% (14 of 20) of the tables at the public meetings chose some version of the "Reverse-T"
  intersection (8 tables chose Option 2, 3 tables chose Option 4, and 3 tables chose Option 5)
- The natural flow shows that 70% of current morning traffic takes Gaston from Garland
- TxDOT has studied Option 1 and Option 2 and does not anticipate any additional traffic being driven onto Gaston from Garland as a result of Option 2 versus Option 1.

Please do not delay this much needed enhancement to the 3G intersection any further and allow TxDOT to continue the process that was selected by your constituents during the public input meetings.

We support the process that led to the decision that was made by the public and TxDOT through the public input process (also known as "Option 2").

Signed: Denne Signed: Address:

We support the process (and subsequent result) surrounding the improvement to the Gaston/Garland/Grand ("3G") intersection in East Dallas. We believe that the public input process was fair, transparent, and that the result "Option 2" is representative of the feedback provided by the public from those meetings. We further understand the following:

- Option 2 has the largest green space to enhance beautification of the gateway to our area whereas the LCFRT is advocating for smaller green space at 3G.
- Option 2 has the shortest crosswalks thus making pedestrian/cyclist navigation less dangerous
  while the option 1 creates "islands" in the middle of the intersection where people will be
  stranded during the 5 traffic light cycles.
- Option 2 has fewer traffic light cycles (3 compared to 5 with LCRFT's option 1), thus making it more efficient for automobiles AND safer for pedestrians. MORE traffic lights make it MORE complicated for everyone!
- Option 2 has less waiting time for drivers [5.3 seconds as opposed to 30.5 seconds with LCRFT's option 1 (8.1 seconds currently)]. Once more, with a 30.5 second delay (over 3 times more than what it is now!) that the LCFRT advocates, it will inevitably force traffic from Garland Road to start using Winsted as a reliever route. Thereby increasing traffic on Loving, White Rock Road, Lakeshore, and the entire Lakewood neighborhood near White Rock Lake.
- Option 2 is ¼ million dollars cheaper than what the LCFRT (distracting yard sign campaign) is advocating.
- Option 2 was selected by residents, businesses, and stakeholders who took the time to go to the
  public input meetings beginning back in 2016
- 70% (14 of 20) of the tables at the public meetings chose some version of the "Reverse-T" intersection (8 tables chose Option 2, 3 tables chose Option 4, and 3 tables chose Option 5)
- The natural flow shows that 70% of current morning traffic takes Gaston from Garland
- TxDOT has studied Option 1 and Option 2 and does not anticipate any additional traffic being driven onto Gaston from Garland as a result of Option 2 versus Option 1.

Please do not delay this much needed enhancement to the 3G intersection any further and allow TxDOT to continue the process that was selected by your constituents during the public input meetings.

We support the process that led to the decision that was made by the public and TxDOT through the

public input process (also known as "Option 2").	
Thank you () () () ()	
signed:	

Address

We support the process (and subsequent result) surrounding the improvement to the Gaston/Garland/Grand ("3G") intersection in East Dallas. We believe that the public input process was fair, transparent, and that the result "Option 2" is representative of the feedback provided by the public from those meetings. We further understand the following:

- Option 2 has the largest green space to enhance beautification of the gateway to our area whereas the LCFRT is advocating for smaller green space at 3G.
- Option 2 has the shortest crosswalks thus making pedestrian/cyclist navigation less dangerous
  while the option 1 creates "islands" in the middle of the intersection where people will be
  stranded during the 5 traffic light cycles.
- Option 2 has fewer traffic light cycles (3 compared to 5 with LCRFT's option 1), thus making it
  more efficient for automobiles AND safer for pedestrians. MORE traffic lights make it MORE
  complicated for everyone!
- Option 2 has less waiting time for drivers [5.3 seconds as opposed to 30.5 seconds with LCRFT's option 1 (8.1 seconds currently)]. Once more, with a 30.5 second delay (over 3 times more than what it is now!) that the LCFRT advocates, it will inevitably force traffic from Garland Road to start using Winsted as a reliever route. Thereby increasing traffic on Loving, White Rock Road, Lakeshore, and the entire Lakewood neighborhood near White Rock Lake.
- Option 2 is ½ million dollars cheaper than what the LCFRT (distracting yard sign campaign) is advocating.
- Option 2 was selected by residents, businesses, and stakeholders who took the time to go to the
  public input meetings beginning back in 2016
- 70% (14 of 20) of the tables at the public meetings chose some version of the "Reverse-T" intersection (8 tables chose Option 2, 3 tables chose Option 4, and 3 tables chose Option 5)
- The natural flow shows that 70% of current morning traffic takes Gaston from Garland
- TxDOT has studied Option 1 and Option 2 and does not anticipate any additional traffic being driven onto Gaston from Garland as a result of Option 2 versus Option 1.

Please do not delay this much needed enhancement to the 3G intersection any further and allow TxDOT to continue the process that was selected by your constituents during the public input meetings.

Thank you	
Signed Signed	
Addre	

We support the process (and subsequent result) surrounding the improvement to the Gaston/Garland/Grand ("36") intersection in East Dallas. We believe that the public input process was fair, transparent, and that the result "Option 2" is representative of the feedback provided by the public from those meetings. We further understand the following:

- Option 2 has the largest green space to enhance beautification of the gateway to our area whereas the LCFRT is advocating for smaller green space at 3G.
- Option 2 has the shortest crosswalks thus making pedestrian/cyclist navigation less dangerous
  while the option 1 creates "islands" in the middle of the intersection where people will be
  stranded during the 5 traffic light cycles.
- Option 2 has fewer traffic light cycles (3 compared to 5 with LCRFT's option 1), thus making it
  more efficient for automobiles AND safer for pedestrians. MORE traffic lights make it MORE
  complicated for everyone!
- Option 2 has less waiting time for drivers [5.3 seconds as opposed to 30.5 seconds with LCRFT's option 1 (8.1 seconds currently)]. Once more, with a 30.5 second delay (over 3 times more than what it is now!) that the LCFRT advocates, it will inevitably force traffic from Garland Road to start using Winsted as a reliever route. Thereby increasing traffic on Loving, White Rock Road, Lakeshore, and the entire Lakewood neighborhood near White Rock Lake.
- Option 2 is ½ million dollars cheaper than what the LCFRT (distracting yard sign campaign) is advocating.
- Option 2 was selected by residents, businesses, and stakeholders who took the time to go to the
  public input meetings beginning back in 2016
- 70% (14 of 20) of the tables at the public meetings chose some version of the "Reverse-T" intersection (8 tables chose Option 2, 3 tables chose Option 4, and 3 tables chose Option 5)
- The natural flow shows that 70% of current morning traffic takes Gaston from Garland
- TxDOT has studied Option 1 and Option 2 and does not anticipate any additional traffic being
  driven onto Gaston from Garland as a result of Option 2 versus Option 1.

Please do not delay this much needed enhancement to the 3G intersection any further and allow TxDOT to continue the process that was selected by your constituents during the public input meetings.

We support the process that led to the decision that was made by the public and TxDOT through the

<u>public input process (also known as "Option 2").</u>
Thank you
Signed: NAMAMAN III
Address

We support the process (and subsequent result) surrounding the improvement to the Gaston/Garland/Grand ("3G") intersection in East Dallas. We believe that the public input process was fair, transparent, and that the result "Option 2" is representative of the feedback provided by the public from those meetings. We further understand the following:

- Option 2 has the largest green space to enhance beautification of the gateway to our area whereas the LCFRT is advocating for smaller green space at 3G.
- Option 2 has the shortest crosswalks thus making pedestrian/cyclist navigation less dangerous
  while the option 1 creates "islands" in the middle of the intersection where people will be
  stranded during the 5 traffic light cycles.
- Option 2 has fewer traffic light cycles (3 compared to 5 with LCRFT's option 1), thus making it more efficient for automobiles AND safer for pedestrians. MORE traffic lights make it MORE complicated for everyone!
- Option 2 has less waiting time for drivers [5.3 seconds as opposed to 30.5 seconds with LCRFT's option 1 (8.1 seconds currently)]. Once more, with a 30.5 second delay (over 3 times more than what it is now!) that the LCFRT advocates, it will inevitably force traffic from Garland Road to start using Winsted as a reliever route. Thereby increasing traffic on Loving, White Rock Road, Lakeshore, and the entire Lakewood neighborhood near White Rock Lake.
- Option 2 is ½ million dollars cheaper than what the LCFRT (distracting yard sign campaign) is advocating.
- Option 2 was selected by residents, businesses, and stakeholders who took the time to go to the
  public input meetings beginning back in 2016
- 70% (14 of 20) of the tables at the public meetings chose some version of the "Reverse-T" intersection (8 tables chose Option 2, 3 tables chose Option 4, and 3 tables chose Option 5)
- The natural flow shows that 70% of current morning traffic takes Gaston from Garland
- TxDOT has studied Option 1 and Option 2 and does not anticipate any additional traffic being driven onto Gaston from Garland as a result of Option 2 versus Option 1.

Please do not delay this much needed enhancement to the 3G intersection any further and allow TxDOT to continue the process that was selected by your constituents during the public input meetings.

Thank you
Signed: Earnest D. Cox
Address

We support the process (and subsequent result) surrounding the improvement to the Gaston/Garland/Grand ("3G") intersection in East Dallas. We believe that the public input process was fair, transparent, and that the result "Option 2" is representative of the feedback provided by the public from those meetings. We further understand the following:

- Option 2 has the largest green space to enhance beautification of the gateway to our area whereas the LCFRT is advocating for smaller green space at 3G.
- Option 2 has the shortest crosswalks thus making pedestrian/cyclist navigation less dangerous
  while the option 1 creates "islands" in the middle of the intersection where people will be
  stranded during the 5 traffic light cycles.
- Option 2 has fewer traffic light cycles (3 compared to 5 with LCRFT's option 1), thus making it
  more efficient for automobiles AND safer for pedestrians. MORE traffic lights make it MORE
  complicated for everyone!
- Option 2 has less waiting time for drivers [5.3 seconds as opposed to 30.5 seconds with LCRFT's option 1 (8.1 seconds currently)]. Once more, with a 30.5 second delay (over 3 times more than what it is now!) that the LCFRT advocates, it will inevitably force traffic from Garland Road to start using Winsted as a reliever route. Thereby increasing traffic on Loving, White Rock Road, Lakeshore, and the entire Lakewood neighborhood near White Rock Lake.
- Option 2 is ½ million dollars cheaper than what the LCFRT (distracting yard sign campaign) is advocating.
- Option 2 was selected by residents, businesses, and stakeholders who took the time to go to the
  public input meetings beginning back in 2016
- 70% (14 of 20) of the tables at the public meetings chose some version of the "Reverse-T" intersection (8 tables chose Option 2, 3 tables chose Option 4, and 3 tables chose Option 5)
- The natural flow shows that 70% of current morning traffic takes Gaston from Garland
- TxDOT has studied Option 1 and Option 2 and does not anticipate any additional traffic being driven onto Gaston from Garland as a result of Option 2 versus Option 1.

Please do not delay this much needed enhancement to the 3G intersection any further and allow TxDOT to continue the process that was selected by your constituents during the public input meetings.

Thank you	
signed: Darbarc M. Malloy	/
Address	

We support the process (and subsequent result) surrounding the improvement to the Gaston/Garland/Grand ("3G") intersection in East Dallas. We believe that the public input process was fair, transparent, and that the result "Option 2" is representative of the feedback provided by the public from those meetings. We further understand the following:

- Option 2 has the largest green space to enhance beautification of the gateway to our area whereas the LCFRT is advocating for smaller green space at 3G.
- Option 2 has the shortest crosswalks thus making pedestrian/cyclist navigation less dangerous
  while the option 1 creates "islands" in the middle of the intersection where people will be
  stranded during the 5 traffic light cycles.
- Option 2 has fewer traffic light cycles (3 compared to 5 with LCRFT's option 1), thus making it
  more efficient for automobiles AND safer for pedestrians. MORE traffic lights make it MORE
  complicated for everyone!
- Option 2 has less waiting time for drivers [5.3 seconds as opposed to 30.5 seconds with LCRFT's option 1 (8.1 seconds currently)]. Once more, with a 30.5 second delay (over 3 times more than what it is now!) that the LCFRT advocates, it will inevitably force traffic from Garland Road to start using Winsted as a reliever route. Thereby increasing traffic on Loving, White Rock Road, Lakeshore, and the entire Lakewood neighborhood near White Rock Lake.
- Option 2 is X million dollars cheaper than what the LCFRT (distracting yard sign campaign) is advocating.
- Option 2 was selected by residents, businesses, and stakeholders who took the time to go to the
  public input meetings beginning back in 2016
- 70% (14 of 20) of the tables at the public meetings chose some version of the "Reverse-T" intersection (8 tables chose Option 2, 3 tables chose Option 4, and 3 tables chose Option 5)
- The natural flow shows that 70% of current morning traffic takes Gaston from Garland
- TxDOT has studied Option 1 and Option 2 and does not anticipate any additional traffic being driven onto Gaston from Garland as a result of Option 2 versus Option 1.

Please do not delay this much needed enhancement to the 3G intersection any further and allow TxDOT to continue the process that was selected by your constituents during the public input meetings.

Thank you	
Signed:	
Address:_	

We support the process (and subsequent result) surrounding the improvement to the Gaston/Garland/Grand ("3G") intersection in East Dallas. We believe that the public input process was fair, transparent, and that the result "Option 2" is representative of the feedback provided by the public from those meetings. We further understand the following:

- Option 2 has the largest green space to enhance beautification of the gateway to our area whereas the LCFRT is advocating for smaller green space at 3G.
- Option 2 has the shortest crosswalks thus making pedestrian/cyclist navigation less dangerous
  while the option 1 creates "islands" in the middle of the intersection where people will be
  stranded during the 5 traffic light cycles.
- Option 2 has fewer traffic light cycles (3 compared to 5 with LCRFT's option 1), thus making it
  more efficient for automobiles AND safer for pedestrians. MORE traffic lights make it MORE
  complicated for everyone!
- Option 2 has less waiting time for drivers [5.3 seconds as opposed to 30.5 seconds with LCRFT's option 1 (8.1 seconds currently)]. Once more, with a 30.5 second delay (over 3 times more than what it is now!) that the LCFRT advocates, it will inevitably force traffic from Garland Road to start using Winsted as a reliever route. Thereby increasing traffic on Loving, White Rock Road, Lakeshore, and the entire Lakewood neighborhood near White Rock Lake.
- Option 2 is ½ million dollars cheaper than what the LCFRT (distracting yard sign campaign) is advocating.
- Option 2 was selected by residents, businesses, and stakeholders who took the time to go to the public input meetings beginning back in 2016
- 70% (14 of 20) of the tables at the public meetings chose some version of the "Reverse-T" intersection (8 tables chose Option 2, 3 tables chose Option 4, and 3 tables chose Option 5)
- The natural flow shows that 70% of current morning traffic takes Gaston from Garland
- TxDOT has studied Option 1 and Option 2 and does not anticipate any additional traffic being driven onto Gaston from Garland as a result of Option 2 versus Option 1.

Please do not delay this much needed enhancement to the 3G intersection any further and allow TxDOT to continue the process that was selected by your constituents during the public input meetings.

Thank you
Signed: Tell 10
Address

We support the process (and subsequent result) surrounding the improvement to the Gaston/Garland/Grand ("3G") intersection in East Dallas. We believe that the public input process was fair, transparent, and that the result "Option 2" is representative of the feedback provided by the public from those meetings. We further understand the following:

- Option 2 has the largest green space to enhance beautification of the gateway to our area whereas the LCFRT is advocating for smaller green space at 3G.
- Option 2 has the shortest crosswalks thus making pedestrian/cyclist navigation less dangerous
  while the option 1 creates "islands" in the middle of the intersection where people will be
  stranded during the 5 traffic light cycles.
- Option 2 has fewer traffic light cycles (3 compared to 5 with LCRFT's option 1), thus making it
  more efficient for automobiles AND safer for pedestrians. MORE traffic lights make it MORE
  complicated for everyone!
- Option 2 has less waiting time for drivers [5.3 seconds as opposed to 30.5 seconds with LCRFT's option 1 (8.1 seconds currently)]. Once more, with a 30.5 second delay (over 3 times more than what it is now!) that the LCFRT advocates, it will inevitably force traffic from Garland Road to start using Winsted as a reliever route. Thereby increasing traffic on Loving, White Rock Road, Lakeshore, and the entire Lakewood neighborhood near White Rock Lake.
- Option 2 is ½ million dollars cheaper than what the LCFRT (distracting yard sign campaign) is advocating.
- Option 2 was selected by residents, businesses, and stakeholders who took the time to go to the public input meetings beginning back in 2016
- 70% (14 of 20) of the tables at the public meetings chose some version of the "Reverse-T" intersection (8 tables chose Option 2, 3 tables chose Option 4, and 3 tables chose Option 5)
- The natural flow shows that 70% of current morning traffic takes Gaston from Garland
- TxDOT has studied Option 1 and Option 2 and does not anticipate any additional traffic being driven onto Gaston from Garland as a result of Option 2 versus Option 1.

Please do not delay this much needed enhancement to the 3G intersection any further and allow TxDOT to continue the process that was selected by your constituents during the public input meetings.

Signed: M () Address:	Signed: MODELL	
Address:	Signed: MONDO	•
	Address:	

We support the process (and subsequent result) surrounding the improvement to the Gaston/Garland/Grand ("3G") intersection in East Dallas. We believe that the public input process was fair, transparent, and that the result "Option 2" is representative of the feedback provided by the public from those meetings. We further understand the following:

- Option 2 has the largest green space to enhance beautification of the gateway to our area whereas the LCFRT is advocating for smaller green space at 3G.
- Option 2 has the shortest crosswalks thus making pedestrian/cyclist navigation less dangerous
  while the option 1 creates "islands" in the middle of the intersection where people will be
  stranded during the 5 traffic light cycles.
- Option 2 has fewer traffic light cycles (3 compared to 5 with LCRFT's option 1), thus making it
  more efficient for automobiles AND safer for pedestrians. MORE traffic lights make it MORE
  complicated for everyone!
- Option 2 has less waiting time for drivers [5.3 seconds as opposed to 30.5 seconds with LCRFT's option 1 (8.1 seconds currently)]. Once more, with a 30.5 second delay (over 3 times more than what it is now!) that the LCFRT advocates, it will inevitably force traffic from Garland Road to start using Winsted as a reliever route. Thereby increasing traffic on Loving, White Rock Road, Lakeshore, and the entire Lakewood neighborhood near White Rock Lake.
- Option 2 is ½ million dollars cheaper than what the LCFRT (distracting yard sign campaign) is advocating.
- Option 2 was selected by residents, businesses, and stakeholders who took the time to go to the public input meetings beginning back in 2016
- 70% (14 of 20) of the tables at the public meetings chose some version of the "Reverse-T" intersection (8 tables chose Option 2, 3 tables chose Option 4, and 3 tables chose Option 5)
- The natural flow shows that 70% of current morning traffic takes Gaston from Garland
- TxDOT has studied Option 1 and Option 2 and does not anticipate any additional traffic being driven onto Gaston from Garland as a result of Option 2 versus Option 1.

Please do not delay this much needed enhancement to the 3G intersection any further and allow TxDOT to continue the process that was selected by your constituents during the public input meetings.

We support the process that led to the decision that was made by the public and TxDOT through the

public input process (also known as Option 2 ).	
Thank you	
Signed:	_
Address:_	

muhita innut messas falsa known as "Ontion 2"

We support the process (and subsequent result) surrounding the improvement to the Gaston/Garland/Grand ("3G") intersection in East Dallas. We believe that the public input process was fair, transparent, and that the result "Option 2" is representative of the feedback provided by the public from those meetings. We further understand the following:

- Option 2 has the largest green space to enhance beautification of the gateway to our area whereas the LCFRT is advocating for smaller green space at 3G.
- Option 2 has the shortest crosswalks thus making pedestrian/cyclist navigation less dangerous
  while the option 1 creates "islands" in the middle of the intersection where people will be
  stranded during the 5 traffic light cycles.
- Option 2 has fewer traffic light cycles (3 compared to 5 with LCRFT's option 1), thus making it
  more efficient for automobiles AND safer for pedestrians. MORE traffic lights make it MORE
  complicated for everyone!
- Option 2 has less waiting time for drivers [5.3 seconds as opposed to 30.5 seconds with LCRFT's option 1 (8.1 seconds currently)]. Once more, with a 30.5 second delay (over 3 times more than what it is now!) that the LCFRT advocates, it will inevitably force traffic from Garland Road to start using Winsted as a reliever route. Thereby increasing traffic on Loving, White Rock Road, Lakeshore, and the entire Lakewood neighborhood near White Rock Lake.
- Option 2 is ½ million dollars cheaper than what the LCFRT (distracting yard sign campaign) is advocating.
- Option 2 was selected by residents, businesses, and stakeholders who took the time to go to the
  public input meetings beginning back in 2016
- 70% (14 of 20) of the tables at the public meetings chose some version of the "Reverse-T" intersection (8 tables chose Option 2, 3 tables chose Option 4, and 3 tables chose Option 5)
- The natural flow shows that 70% of current morning traffic takes Gaston from Garland
- TxDOT has studied Option 1 and Option 2 and does not anticipate any additional traffic being driven onto Gaston from Garland as a result of Option 2 versus Option 1.

Please do not delay this much needed enhancement to the 3G intersection any further and allow TxDOT to continue the process that was selected by your constituents during the public input meetings.

We support the process that led to the decision that was made by the public and TxDOT through the public input process (also known as "Option 2").

Thank you	
Signed: A Keelonocapp	
Address:	

Thombuson

We support the process (and subsequent result) surrounding the improvement to the Gaston/Garland/Grand ("3G") intersection in East Dallas. We believe that the public input process was fair, transparent, and that the result "Option 2" is representative of the feedback provided by the public from those meetings. We further understand the following:

- Option 2 has the largest green space to enhance beautification of the gateway to our area whereas the LCFRT is advocating for smaller green space at 3G.
- Option 2 has the shortest crosswalks thus making pedestrian/cyclist navigation less dangerous
  while the option 1 creates "islands" in the middle of the intersection where people will be
  stranded during the 5 traffic light cycles.
- Option 2 has fewer traffic light cycles (3 compared to 5 with LCRFT's option 1), thus making it
  more efficient for automobiles AND safer for pedestrians. MORE traffic lights make it MORE
  complicated for everyone!
- Option 2 has less waiting time for drivers [5.3 seconds as opposed to 30.5 seconds with LCRFT's option 1 (8.1 seconds currently)]. Once more, with a 30.5 second delay (over 3 times more than what it is now!) that the LCFRT advocates, it will inevitably force traffic from Garland Road to start using Winsted as a reliever route. Thereby increasing traffic on Loving, White Rock Road, Lakeshore, and the entire Lakewood neighborhood near White Rock Lake.
- Option 2 is ½ million dollars cheaper than what the LCFRT (distracting yard sign campaign) is advocating.
- Option 2 was selected by residents, businesses, and stakeholders who took the time to go to the public input meetings beginning back in 2016
- 70% (14 of 20) of the tables at the public meetings chose some version of the "Reverse-T" intersection (8 tables chose Option 2, 3 tables chose Option 4, and 3 tables chose Option 5)
- The natural flow shows that 70% of current morning traffic takes Gaston from Garland
- TxDOT has studied Option 1 and Option 2 and does not anticipate any additional traffic being driven onto Gaston from Gariand as a result of Option 2 versus Option 1.

Please do not delay this much needed enhancement to the 3G intersection any further and allow TxDOT to continue the process that was selected by your constituents during the public input meetings.

Thank you		
Signed:	Chana	
Address:	Camentara	
Addi 633		<del></del>

We support the process (and subsequent result) surrounding the improvement to the Gaston/Garland/Grand ("3G") intersection in East Dalias. We believe that the public input process was fair, transparent, and that the result "Option 2" is representative of the feedback provided by the public from those meetings. We further understand the following:

- Option 2 has the largest green space to enhance beautification of the gateway to our area whereas the LCFRT is advocating for smaller green space at 3G.
- Option 2 has the shortest crosswalks thus making pedestrian/cyclist navigation less dangerous
  while the option 1 creates "islands" in the middle of the intersection where people will be
  stranded during the 5 traffic light cycles.
- Option 2 has fewer traffic light cycles (3 compared to 5 with LCRFT's option 1), thus making it
  more efficient for automobiles AND safer for pedestrians. MORE traffic lights make it MORE
  complicated for everyone!
- Option 2 has less waiting time for drivers [5.3 seconds as opposed to 30.5 seconds with LCRFT's option 1 (8.1 seconds currently)]. Once more, with a 30.5 second delay (over 3 times more than what it is now!) that the LCFRT advocates, it will inevitably force traffic from Garland Road to start using Winsted as a reliever route. Thereby increasing traffic on Loving, White Rock Road, Lakeshore, and the entire Lakewood neighborhood near White Rock Lake.
- Option 2 is ½ million dollars cheaper than what the LCFRT (distracting yard sign campaign) is advocating.
- Option 2 was selected by residents, businesses, and stakeholders who took the time to go to the public input meetings beginning back in 2016
- 70% (14 of 20) of the tables at the public meetings chose some version of the "Reverse-T" intersection (8 tables chose Option 2, 3 tables chose Option 4, and 3 tables chose Option 5)
- The natural flow shows that 70% of current morning traffic takes Gaston from Garland
- TxDOT has studied Option 1 and Option 2 and does not anticipate any additional traffic being
  driven onto Gaston from Garland as a result of Option 2 versus Option 1.

Please do not delay this much needed enhancement to the 3G intersection any further and allow TxDOT to continue the process that was selected by your constituents during the public input meetings.

We support the process that led to the decision that was made by the public and TxDOT through the

public input process (also known as "Option 2").	
Thank you	
Signed:	_
Address:	

We support the process (and subsequent result) surrounding the improvement to the Gaston/Garland/Grand ("3G") intersection in East Dallas. We believe that the public input process was fair, transparent, and that the result "Option 2" is representative of the feedback provided by the public from those meetings. We further understand the following:

- Option 2 has the largest green space to enhance beautification of the gateway to our area whereas the LCFRT is advocating for smaller green space at 3G.
- Option 2 has the shortest crosswalks thus making pedestrian/cyclist navigation less dangerous
  while the option 1 creates "islands" in the middle of the intersection where people will be
  stranded during the 5 traffic light cycles.
- Option 2 has fewer traffic light cycles (3 compared to 5 with LCRFT's option 1), thus making it
  more efficient for automobiles AND safer for pedestrians. MORE traffic lights make it MORE
  complicated for everyone!
- Option 2 has less waiting time for drivers [5.3 seconds as opposed to 30.5 seconds with LCRFT's option 1 (8.1 seconds currently)]. Once more, with a 30.5 second delay (over 3 times more than what it is now!) that the LCFRT advocates, it will inevitably force traffic from Garland Road to start using Winsted as a reliever route. Thereby increasing traffic on Loving, White Rock Road, Lakeshore, and the entire Lakewood neighborhood near White Rock Lake.
- Option 2 is ½ million dollars cheaper than what the LCFRT (distracting yard sign campaign) is advocating.
- Option 2 was selected by residents, businesses, and stakeholders who took the time to go to the public input meetings beginning back in 2016
- 70% (14 of 20) of the tables at the public meetings chose some version of the "Reverse-T" intersection (8 tables chose Option 2, 3 tables chose Option 4, and 3 tables chose Option 5)
- The natural flow shows that 70% of current morning traffic takes Gaston from Garland
- TxDOT has studied Option 1 and Option 2 and does not anticipate any additional traffic being driven onto Gaston from Garland as a result of Option 2 versus Option 1.

Please do not delay this much needed enhancement to the 3G intersection any further and allow TxDOT to continue the process that was selected by your constituents during the public input meetings.

Thank you	
Signed:	
Addre	

We support the process (and subsequent result) surrounding the improvement to the Gaston/Garland/Grand ("3G") intersection in East Dallas. We believe that the public input process was fair, transparent, and that the result "Option 2" is representative of the feedback provided by the public from those meetings. We further understand the following:

- Option 2 has the largest green space to enhance beautification of the gateway to our area whereas the LCFRT is advocating for smaller green space at 3G.
- Option 2 has the shortest crosswalks thus making pedestrian/cyclist navigation less dangerous
  while the option 1 creates "islands" in the middle of the intersection where people will be
  stranded during the 5 traffic light cycles.
- Option 2 has fewer traffic light cycles (3 compared to 5 with LCRFT's option 1), thus making it
  more efficient for automobiles AND safer for pedestrians. MORE traffic lights make it MORE
  complicated for everyone!
- Option 2 has less waiting time for drivers [5.3 seconds as opposed to 30.5 seconds with LCRFT's option 1 (8.1 seconds currently)]. Once more, with a 30.5 second delay (over 3 times more than what it is now!) that the LCFRT advocates, it will inevitably force traffic from Garland Road to start using Winsted as a reliever route. Thereby increasing traffic on Loving, White Rock Road, Lakeshore, and the entire Lakewood neighborhood near White Rock Lake.
- Option 2 is % million dollars cheaper than what the LCFRT (distracting yard sign campaign) is advocating.
- Option 2 was selected by residents, businesses, and stakeholders who took the time to go to the public input meetings beginning back in 2016
- 70% (14 of 20) of the tables at the public meetings chose some version of the "Reverse-T" intersection (8 tables chose Option 2, 3 tables chose Option 4, and 3 tables chose Option 5)
- The natural flow shows that 70% of current morning traffic takes Gaston from Garland
- TxDOT has studied Option 1 and Option 2 and does not anticipate any additional traffic being driven onto Gaston from Garland as a result of Option 2 versus Option 1.

Please do not delay this much needed enhancement to the 3G intersection any further and allow TxDOT to continue the process that was selected by your constituents during the public input meetings.

We support the process that led to the decision that was made by the public and TxDOT through the public input process (also known as "Option 2").

Signed:

We support the process (and subsequent result) surrounding the improvement to the Gaston/Garland/Grand ("3G") intersection in East Dallas. We believe that the public input process was fair, transparent, and that the result "Option 2" is representative of the feedback provided by the public from those meetings. We further understand the following:

- Option 2 has the largest green space to enhance beautification of the gateway to our area whereas the LCFRT is advocating for smaller green space at 3G.
- Option 2 has the shortest crosswalks thus making pedestrian/cyclist navigation less dangerous
  while the option 1 creates "islands" in the middle of the intersection where people will be
  stranded during the 5 traffic light cycles.
- Option 2 has fewer traffic light cycles (3 compared to 5 with LCRFT's option 1), thus making it
  more efficient for automobiles AND safer for pedestrians. MORE traffic lights make it MORE
  complicated for everyone!
- Option 2 has less waiting time for drivers (5.3 seconds as opposed to 30.5 seconds with LCRFT's option 1 (8.1 seconds currently)]. Once more, with a 30.5 second delay (over 3 times more than what it is now!) that the LCFRT advocates, it will inevitably force traffic from Garland Road to start using Winsted as a reliever route. Thereby increasing traffic on Loving, White Rock Road, Lakeshore, and the entire Lakewood neighborhood near White Rock Lake.
- Option 2 is ½ million dollars cheaper than what the LCFRT (distracting yard sign campaign) is advocating.
- Option 2 was selected by residents, businesses, and stakeholders who took the time to go to the public input meetings beginning back in 2016
- 70% (14 of 20) of the tables at the public meetings chose some version of the "Reverse-T" intersection (8 tables chose Option 2, 3 tables chose Option 4, and 3 tables chose Option 5)
- The natural flow shows that 70% of current morning traffic takes Gaston from Garland
- TxDOT has studied Option 1 and Option 2 and does not anticipate any additional traffic being driven onto Gaston from Garland as a result of Option 2 versus Option 1.

Please do not delay this much needed enhancement to the 3G intersection any further and allow TxDOT to continue the process that was selected by your constituents during the public input meetings.

Thank y		
Signed:	SENDON	
Addres		

We support the process (and subsequent result) surrounding the improvement to the Gaston/Garland/Grand ("3G") intersection in East Dallas. We believe that the public input process was fair, transparent, and that the result "Option 2" is representative of the feedback provided by the public from those meetings. We further understand the following:

- Option 2 has the largest green space to enhance beautification of the gateway to our area whereas the LCFRT is advocating for smaller green space at 3G.
- Option 2 has the shortest crosswalks thus making pedestrian/cyclist navigation less dangerous
  while the option 1 creates "islands" in the middle of the intersection where people will be
  stranded during the 5 traffic light cycles.
- Option 2 has fewer traffic light cycles (3 compared to 5 with LCRFT's option 1), thus making it
  more efficient for automobiles AND safer for pedestrians. MORE traffic lights make it MORE
  complicated for everyone!
- Option 2 has less waiting time for drivers [5.3 seconds as opposed to 30.5 seconds with LCRFT's option 1 (8.1 seconds currently)]. Once more, with a 30.5 second delay (over 3 times more than what it is now!) that the LCFRT advocates, it will inevitably force traffic from Garland Road to start using Winsted as a reliever route. Thereby increasing traffic on Loving, White Rock Road, Lakeshore, and the entire Lakewood neighborhood near White Rock Lake.
- Option 2 is ½ million dollars cheaper than what the LCFRT (distracting yard sign campaign) is advocating.
- Option 2 was selected by residents, businesses, and stakeholders who took the time to go to the public input meetings beginning back in 2016
- 70% (14 of 20) of the tables at the public meetings chose some version of the "Reverse-T" intersection (8 tables chose Option 2, 3 tables chose Option 4, and 3 tables chose Option 5)
- The natural flow shows that 70% of current morning traffic takes Gaston from Garland
- TxDOT has studied Option 1 and Option 2 and does not anticipate any additional traffic being driven onto Gaston from Garland as a result of Option 2 versus Option 1.

Please do not delay this much needed enhancement to the 3G intersection any further and allow TxDOT to continue the process that was selected by your constituents during the public input meetings.

Thankyou	, 1-	- A		
Signed:	da / U	annier To	upler.	
Address				

We support the process (and subsequent result) surrounding the improvement to the Gaston/Garland/Grand ("3G") intersection in East Dallas. We believe that the public input process was fair, transparent, and that the result "Option 2" is representative of the feedback provided by the public from those meetings. We further understand the following:

- Option 2 has the largest green space to enhance beautification of the gateway to our area whereas the LCFRT is advocating for smaller green space at 3G.
- Option 2 has the shortest crosswalks thus making pedestrian/cyclist navigation less dangerous
  while the option 1 creates "islands" in the middle of the intersection where people will be
  stranded during the 5 traffic light cycles.
- Option 2 has fewer traffic light cycles (3 compared to 5 with LCRFT's option 1), thus making it
  more efficient for automobiles AND safer for pedestrians. MORE traffic lights make it MORE
  complicated for everyone!
- Option 2 has less waiting time for drivers [5.3 seconds as opposed to 30.5 seconds with LCRFT's option 1 (8.1 seconds currently)]. Once more, with a 30.5 second delay (over 3 times more than what it is now!) that the LCFRT advocates, it will inevitably force traffic from Garland Road to start using Winsted as a reliever route. Thereby increasing traffic on Loving, White Rock Road, Lakeshore, and the entire Lakewood neighborhood near White Rock Lake.
- Option 2 is ½ million dollars cheaper than what the LCFRT (distracting yard sign campaign) is advocating.
- Option 2 was selected by residents, businesses, and stakeholders who took the time to go to the
  public input meetings beginning back in 2016
- 70% (14 of 20) of the tables at the public meetings chose some version of the "Reverse-T"
  intersection (8 tables chose Option 2, 3 tables chose Option 4, and 3 tables chose Option 5)
- The natural flow shows that 70% of current morning traffic takes Gaston from Garland
- TxDOT has studied Option 1 and Option 2 and does not anticipate any additional traffic being driven onto Gaston from Garland as a result of Option 2 versus Option 1.

Please do not delay this much needed enhancement to the 3G intersection any further and allow TxDOT to continue the process that was selected by your constituents during the public input meetings.

Thank you	101	
Signed:	144	
Address:		

We support the process (and subsequent result) surrounding the improvement to the Gaston/Garland/Grand ("3G") intersection in East Dallas. We believe that the public input process was fair, transparent, and that the result "Option 2" is representative of the feedback provided by the public from those meetings. We further understand the following:

- Option 2 has the largest green space to enhance beautification of the gateway to our area whereas the LCFRT is advocating for smaller green space at 3G.
- Option 2 has the shortest crosswalks thus making pedestrian/cyclist navigation less dangerous
  while the option 1 creates "islands" in the middle of the intersection where people will be
  stranded during the 5 traffic light cycles.
- Option 2 has fewer traffic light cycles (3 compared to 5 with LCRFT's option 1), thus making it
  more efficient for automobiles AND safer for pedestrians. MORE traffic lights make it MORE
  complicated for everyone!
- Option 2 has less waiting time for drivers [5.3 seconds as opposed to 30.5 seconds with LCRFT's option 1 (8.1 seconds currently)]. Once more, with a 30.5 second delay (over 3 times more than what it is now!) that the LCFRT advocates, it will inevitably force traffic from Garland Road to start using Winsted as a reliever route. Thereby increasing traffic on Loving, White Rock Road, Lakeshore, and the entire Lakewood neighborhood near White Rock Lake.
- Option 2 is ½ million dollars cheaper than what the LCFRT (distracting yard sign campaign) is advocating.
- Option 2 was selected by residents, businesses, and stakeholders who took the time to go to the public input meetings beginning back in 2016
- 70% (14 of 20) of the tables at the public meetings chose some version of the "Reverse-T" intersection (8 tables chose Option 2, 3 tables chose Option 4, and 3 tables chose Option 5)
- The natural flow shows that 70% of current morning traffic takes Gaston from Garland
- TxDOT has studied Option 1 and Option 2 and does not anticipate any additional traffic being driven onto Gaston from Garland as a result of Option 2 versus Option 1.

Please do not delay this much needed enhancement to the 3G intersection any further and allow TxDOT to continue the process that was selected by your constituents during the public input meetings.

Thank you	Adam Jochelson
Signed: WW.	Maam Socressan
Address	

We support the process (and subsequent result) surrounding the improvement to the Gaston/Garland/Grand ("3G") intersection in East Dallas. We believe that the public input process was fair, transparent, and that the result "Option 2" is representative of the feedback provided by the public from those meetings. We further understand the following:

- Option 2 has the largest green space to enhance beautification of the gateway to our area whereas the LCFRT is advocating for smaller green space at 3G.
- Option 2 has the shortest crosswalks thus making pedestrian/cyclist navigation less dangerous
  while the option 1 creates "islands" in the middle of the intersection where people will be
  stranded during the 5 traffic light cycles.
- Option 2 has fewer traffic light cycles (3 compared to 5 with LCRFT's option 1), thus making it
  more efficient for automobiles AND safer for pedestrians. MORE traffic lights make it MORE
  complicated for everyone!
- Option 2 has less waiting time for drivers [5.3 seconds as opposed to 30.5 seconds with LCRFT's option 1 (8.1 seconds currently)]. Once more, with a 30.5 second delay (over 3 times more than what it is now!) that the LCFRT advocates, it will inevitably force traffic from Garland Road to start using Winsted as a reliever route. Thereby increasing traffic on Loving, White Rock Road, Lakeshore, and the entire Lakewood neighborhood near White Rock Lake.
- Option 2 is ½ million dollars cheaper than what the LCFRT (distracting yard sign campaign) is advocating.
- Option 2 was selected by residents, businesses, and stakeholders who took the time to go to the public input meetings beginning back in 2016
- 70% (14 of 20) of the tables at the public meetings chose some version of the "Reverse-T" intersection (8 tables chose Option 2, 3 tables chose Option 4, and 3 tables chose Option 5)
- The natural flow shows that 70% of current morning traffic takes Gaston from Garland
- TxDOT has studied Option 1 and Option 2 and does not anticipate any additional traffic being driven onto Gaston from Garland as a result of Option 2 versus Option 1.

Please do not delay this much needed enhancement to the 3G intersection any further and allow TxDOT to continue the process that was selected by your constituents during the public input meetings.

Thank you		
Signed: TRedWelsh	0	
Addres		

We support the process (and subsequent result) surrounding the improvement to the Gaston/Garland/Grand ("3G") intersection in East Dallas. We believe that the public input process was fair, transparent, and that the result "Option 2" is representative of the feedback provided by the public from those meetings. We further understand the following:

- Option 2 has the largest green space to enhance beautification of the gateway to our area whereas the LCFRT is advocating for smaller green space at 3G.
- Option 2 has the shortest crosswalks thus making pedestrian/cyclist navigation less dangerous
  while the option 1 creates "islands" in the middle of the intersection where people will be
  stranded during the 5 traffic light cycles.
- Option 2 has fewer traffic light cycles (3 compared to 5 with LCRFT's option 1), thus making it
  more efficient for automobiles AND safer for pedestrians. MORE traffic lights make it MORE
  complicated for everyone!
- Option 2 has less waiting time for drivers [5.3 seconds as opposed to 30.5 seconds with LCRFT's option 1 (8.1 seconds currently)]. Once more, with a 30.5 second delay (over 3 times more than what it is now!) that the LCFRT advocates, it will inevitably force traffic from Garland Road to start using Winsted as a reliever route. Thereby increasing traffic on Loving, White Rock Road, Lakeshore, and the entire Lakewood neighborhood near White Rock Lake.
- Option 2 is ½ million dollars cheaper than what the LCFRT (distracting yard sign campaign) is advocating.
- Option 2 was selected by residents, businesses, and stakeholders who took the time to go to the public input meetings beginning back in 2016
- 70% (14 of 20) of the tables at the public meetings chose some version of the "Reverse-T" intersection (8 tables chose Option 2, 3 tables chose Option 4, and 3 tables chose Option 5)
- The natural flow shows that 70% of current morning traffic takes Gaston from Garland
- TxDOT has studied Option 1 and Option 2 and does not anticipate any additional traffic being driven onto Gaston from Garland as a result of Option 2 versus Option 1.

Please do not delay this much needed enhancement to the 3G intersection any further and allow TxDOT to continue the process that was selected by your constituents during the public input meetings.

Thank you	
5igned: January 1990	20210
Addres	

We support the process (and subsequent result) surrounding the improvement to the Gaston/Garland/Grand ("3G") intersection in East Dallas. We believe that the public input process was fair, transparent, and that the result ("Option 2") is representative of the feedback provided by the public from those meetings. We further understand the following:

- Option 2 is half \$1 million cheaper than what the LCFRT (distracting yard sign campaign) is advocating for.
- Option 2 has the largest green space to enhance beautification of the gateway to our area whereas the LCFRT is advocating for smaller green space at 3G.
- Option 2 has the shortest crosswalks thus making pedestrian/cyclist navigation less dangerous
  while the option 1 creates "islands" in the middle of the intersection where people will be
  stranded during the 5 traffic light cycles.
- Option 2 has fewer traffic light cycles (3 compared to 5 with LCRFT's option 1), thus making it
  more efficient for automobiles AND safer for pedestrians. MORE traffic lights make it MORE
  complicated for everyone!
- Option 2 has less waiting time for drivers [3.1 seconds as opposed to 30.5 seconds with LCRFT's option 1 (8.1 seconds currently)]. Once more, with a 30.5 second delay (over 3 times more than what it is now!) that the LCFRT advocates, it will inevitably force traffic from Garland Road to start using Winsted as a reliever route. Thereby increasing traffic on Loving, White Rock Road, Lakeshore, and the entire Lakewood neighborhood near White Rock Lake.
- "Option 2" was selected by residents, businesses, and stakeholders who took the time to go to the public input meetings beginning back in 2016
- 70% (14 of 20) of the tables at the public meetings chose some version of the "Reverse-T" intersection (8 tables chose Option 2, 3 tables chose Option 4, and 3 tables chose Option 5)
- The natural flow shows that 70% of current morning traffic takes Gaston from Garland
- TxDOT has studied Option 1 and Option 2 and does not anticipate any additional traffic being driven onto Gaston from Garland as a result of Option 2 versus Option 1.

Please do not delay this much needed enhancement to the 3G intersection any further and allow TxDOT to continue the process that was selected by your constituents during the public input meetings.

Thankyou	
Signed And Avec	
Address:	

We support the process (and subsequent result) surrounding the improvement to the Gaston/Garland/Grand ("3G") intersection in East Dallas. We believe that the public input process was fair, transparent, and that the result ("Option 2") is representative of the feedback provided by the public from those meetings. We further understand the following:

- Option 2 is half \$1 million cheaper than what the LCFRT (distracting yard sign campaign) is advocating for.
- Option 2 has the largest green space to enhance beautification of the gateway to our area whereas the LCFRT is advocating for smaller green space at 3G.
- Option 2 has the shortest crosswalks thus making pedestrian/cyclist navigation less dangerous
  while the option 1 creates "islands" in the middle of the intersection where people will be
  stranded during the 5 traffic light cycles.
- Option 2 has fewer traffic light cycles (3 compared to 5 with ECRFT's option 1), thus making it
  more efficient for automobiles AND safer for pedestrians. MORE traffic lights make it MORE
  complicated for everyone!
- Option 2 has less waiting time for drivers [3.1 seconds as opposed to 30.5 seconds with LCRFT's option 1 (8.1 seconds currently)]. Once more, with a 30.5 second delay (over 3 times more than what it is now!) that the LCFRT advocates, it will inevitably force traffic from Garland Road to start using Winsted as a reliever route. Thereby increasing traffic on Loving, White Rock Road, Lakeshore, and the entire Lakewood neighborhood near White Rock Lake.
- "Option 2" was selected by residents, businesses, and stakeholders who took the time to go to the public input meetings beginning back in 2016
- 70% (14 of 20) of the tables at the public meetings chose some version of the "Reverse-T" intersection (8 tables chose Option 2, 3 tables chose Option 4, and 3 tables chose Option 5)
- The natural flow shows that 70% of current morning traffic takes Gaston from Garland
- TxDOT has studied Option 1 and Option 2 and does not anticipate any additional traffic being driven onto Gaston from Garland as a result of Option 2 versus Option 1.

Please do not delay this much needed enhancement to the 3G intersection any further and allow TxDOT to continue the process that was selected by your constituents during the public input meetings.

Thank you Signed Seven This NAS	
Addres	

We support the process (and subsequent result) surrounding the improvement to the Gaston/Garland/Grand ("3G") intersection in East Dallas. We believe that the public input process was fair, transparent, and that the result ("Option 2") is representative of the feedback provided by the public from those meetings. We further understand the following:

- Option 2 is half \$1 million cheaper than what the LCFRT (distracting yard sign campaign) is advocating for.
- Option 2 has the largest green space to enhance beautification of the gateway to our area whereas the LCFRT is advocating for smaller green space at 3G.
- Option 2 has the shortest crosswalks thus making pedestrian/cyclist navigation less dangerous
  while the option 1 creates "islands" in the middle of the intersection where people will be
  stranded during the 5 traffic light cycles.
- Option 2 has fewer traffic light cycles (3 compared to 5 with LCRFT's option 1), thus making it
  more efficient for automobiles AND safer for pedestrians. MORE traffic lights make it MORE
  complicated for everyone!
- Option 2 has less waiting time for drivers [3.1 seconds as opposed to 30.5 seconds with LCRFT's option 1 (8.1 seconds currently)]. Once more, with a 30.5 second delay (over 3 times more than what it is now!) that the LCFRT advocates, it will inevitably force traffic from Garland Road to start using Winsted as a reliever route. Thereby increasing traffic on Loving, White Rock Road, Lakeshore, and the entire Lakewood neighborhood near White Rock Lake.
- "Option 2" was selected by residents, businesses, and stakeholders who took the time to go to the public input meetings beginning back in 2016
- 70% (14 of 20) of the tables at the public meetings chose some version of the "Reverse-T" intersection (8 tables chose Option 2, 3 tables chose Option 4, and 3 tables chose Option 5)
- The natural flow shows that 70% of current morning traffic takes Gaston from Garland
- TxDOT has studied Option 1 and Option 2 and does not anticipate any additional traffic being driven onto Gaston from Garland as a result of Option 2 versus Option 1.

Please do not delay this much needed enhancement to the 3G intersection any further and allow TxDOT to continue the process that was selected by your constituents during the public input meetings.

Thank you	
Signed:	
Address:	

We support the process (and subsequent result) surrounding the improvement to the Gaston/Garland/Grand ("3G") intersection in East Dallas. We believe that the public input process was fair, transparent, and that the result "Option 2" is representative of the feedback provided by the public from those meetings. We further understand the following:

- Option 2 has the largest green space to enhance beautification of the gateway to our area whereas the LCFRT is advocating for smaller green space at 3G.
- Option 2 has the shortest crosswalks thus making pedestrian/cyclist navigation less dangerous
  while the option 1 creates "islands" in the middle of the intersection where people will be
  stranded during the 5 traffic light cycles.
- Option 2 has fewer traffic light cycles (3 compared to 5 with LCRFT's option 1), thus making it
  more efficient for automobiles AND safer for pedestrians. MORE traffic lights make it MORE
  complicated for everyone!
- Option 2 has less waiting time for drivers (5.3 seconds as opposed to 30.5 seconds with LCRFT's option 1 (8.1 seconds currently)]. Once more, with a 30.5 second delay (over 3 times more than what it is now!) that the LCFRT advocates, it will inevitably force traffic from Garland Road to start using Winsted as a reliever route. Thereby increasing traffic on Loving, White Rock Road, Lakeshore, and the entire Lakewood neighborhood near White Rock Lake.
- Option 2 is ½ million dollars cheaper than what the LCFRT (distracting yard sign campaign) is advocating.
- Option 2 was selected by residents, businesses, and stakeholders who took the time to go to the
  public input meetings beginning back in 2016
- 70% (14 of 20) of the tables at the public meetings chose some version of the "Reverse-T" intersection (8 tables chose Option 2, 3 tables chose Option 4, and 3 tables chose Option 5)
- The natural flow shows that 70% of current morning traffic takes Gaston from Garland
- TxDOT has studied Option 1 and Option 2 and does not anticipate any additional traffic being driven onto Gaston from Garland as a result of Option 2 versus Option 1.

Please do not delay this much needed enhancement to the 3G intersection any further and allow TxDOT to continue the process that was selected by your constituents during the public input meetings.

Thank you	RIA		
Signed: 2 M	D0//U1)		
d			
Address:			
Addiess		-	

We support the process (and subsequent result) surrounding the improvement to the Gaston/Garland/Grand ("3G") intersection in East Dallas. We believe that the public input process was fair, transparent, and that the result "Option 2" is representative of the feedback provided by the public from those meetings. We further understand the following:

- Option 2 has the largest green space to enhance beautification of the gateway to our area whereas the LCFRT is advocating for smaller green space at 3G.
- Option 2 has the shortest crosswalks thus making pedestrian/cyclist navigation less dangerous while the option 1 creates "islands" in the middle of the intersection where people will be stranded during the 5 traffic light cycles.
- Option 2 has fewer traffic light cycles (3 compared to 5 with LCRFT's option 1), thus making it
  more efficient for automobiles AND safer for pedestrians. MORE traffic lights make it MORE
  complicated for everyone!
- Option 2 has less waiting time for drivers (5.3 seconds as opposed to 30.5 seconds with LCRFT's option 1 (8.1 seconds currently)]. Once more, with a 30.5 second delay (over 3 times more than what it is now!) that the LCFRT advocates, it will inevitably force traffic from Garland Road to start using Winsted as a reliever route. Thereby increasing traffic on Loving, White Rock Road, Lakeshore, and the entire Lakewood neighborhood near White Rock Lake.
- Option 2 is ½ million dollars cheaper than what the LCFRT (distracting yard sign campaign) is advocating.
- Option 2 was selected by residents, businesses, and stakeholders who took the time to go to the public input meetings beginning back in 2016
- 70% (14 of 20) of the tables at the public meetings chose some version of the "Reverse-T" intersection (8 tables chose Option 2, 3 tables chose Option 4, and 3 tables chose Option 5)
- The natural flow shows that 70% of current morning traffic takes Gaston from Garland
- TxDOT has studied Option 1 and Option 2 and does not anticipate any additional traffic being driven onto Gaston from Garland as a result of Option 2 versus Option 1.

Please do not delay this much needed enhancement to the 3G intersection any further and allow TxDOT to continue the process that was selected by your constituents during the public input meetings.

Thank you	
Signed: My Agne	-
Address:	

We support the process (and subsequent result) surrounding the improvement to the Gaston/Garland/Grand ("3G") intersection in East Dallas. We believe that the public input process was fair, transparent, and that the result "Option 2" is representative of the feedback provided by the public from those meetings. We further understand the following:

- Option 2 has the largest green space to enhance beautification of the gateway to our area whereas the LCFRT is advocating for smaller green space at 3G.
- Option 2 has the shortest crosswalks thus making pedestrian/cyclist navigation less dangerous
  while the option 1 creates "islands" in the middle of the intersection where people will be
  stranded during the 5 traffic light cycles.
- Option 2 has fewer traffic light cycles (3 compared to 5 with LCRFT's option 1), thus making it
  more efficient for automobiles AND safer for pedestrians. MORE traffic lights make it MORE
  complicated for everyone!
- Option 2 has less waiting time for drivers [5.3 seconds as opposed to 30.5 seconds with LCRFT's option 1 (8.1 seconds currently)]. Once more, with a 30.5 second delay (over 3 times more than what it is now!) that the LCFRT advocates, it will inevitably force traffic from Garland Road to start using Winsted as a reliever route. Thereby increasing traffic on Loving, White Rock Road, Lakeshore, and the entire Lakewood neighborhood near White Rock Lake.
- Option 2 is ½ million dollars cheaper than what the LCFRT (distracting yard sign campaign) is advocating.
- Option 2 was selected by residents, businesses, and stakeholders who took the time to go to the public input meetings beginning back in 2016
- 70% (14 of 20) of the tables at the public meetings chose some version of the "Reverse-T" intersection (8 tables chose Option 2, 3 tables chose Option 4, and 3 tables chose Option 5)
- The natural flow shows that 70% of current morning traffic takes Gaston from Garland
- TxDOT has studied Option 1 and Option 2 and does not anticipate any additional traffic being driven onto Gaston from Garland as a result of Option 2 versus Option 1.

Please do not delay this much needed enhancement to the 3G intersection any further and allow TxDOT to continue the process that was selected by your constituents during the public input meetings.

Thank you n	
Signed: Stomanic Poras	
- Comment of the comm	
Address:_	

We support the process (and subsequent result) surrounding the improvement to the Gaston/Garland/Grand ("3G") intersection in East Dallas. We believe that the public input process was fair, transparent, and that the result "Option 2" is representative of the feedback provided by the public from those meetings. We further understand the following:

- Option 2 has the largest green space to enhance beautification of the gateway to our area whereas the LCFRT is advocating for smaller green space at 3G.
- Option 2 has the shortest crosswalks thus making pedestrian/cyclist navigation less dangerous
  while the option 1 creates "islands" in the middle of the intersection where people will be
  stranded during the 5 traffic light cycles.
- Option 2 has fewer traffic light cycles (3 compared to 5 with LCRFT's option 1), thus making it
  more efficient for automobiles AND safer for pedestrians. MORE traffic lights make it MORE
  complicated for everyone!
- Option 2 has less waiting time for drivers [5.3 seconds as opposed to 30.5 seconds with ECRFT's option 1 (8.1 seconds currently)]. Once more, with a 30.5 second delay (over 3 times more than what it is now!) that the ECFRT advocates, it will inevitably force traffic from Garland Road to start using Winsted as a reliever route. Thereby increasing traffic on Loving, White Rock Road, Lakeshore, and the entire Lakewood neighborhood near White Rock Lake.
- Option 2 is ½ million dollars cheaper than what the LCFRT (distracting yard sign campaign) is advocating.
- Option 2 was selected by residents, businesses, and stakeholders who took the time to go to the public input meetings beginning back in 2016
- 70% (14 of 20) of the tables at the public meetings chose some version of the "Reverse-T" intersection (8 tables chose Option 2, 3 tables chose Option 4, and 3 tables chose Option 5)
- The natural flow shows that 70% of current morning traffic takes Gaston from Garland
- TxDOT has studied Option 1 and Option 2 and does not anticipate any additional traffic being driven onto Gaston from Garland as a result of Option 2 versus Option 1.

Please do not delay this much needed enhancement to the 3G intersection any further and allow TxDOT to continue the process that was selected by your constituents during the public input meetings.

Thank you	
Signed: Signed . La sur	
Address:	

We support the process (and subsequent result) surrounding the improvement to the Gaston/Garland/Grand ("3G") intersection in East Dallas. We believe that the public input process was fair, transparent, and that the result "Option 2" is representative of the feedback provided by the public from those meetings. We further understand the following:

- Option 2 has the largest green space to enhance beautification of the gateway to our area whereas the LCFRT is advocating for smaller green space at 3G.
- Option 2 has the shortest crosswalks thus making pedestrian/cyclist navigation less dangerous
  while the option 1 creates "islands" in the middle of the intersection where people will be
  stranded during the 5 traffic light cycles.
- Option 2 has fewer traffic light cycles (3 compared to 5 with LCRFT's option 1), thus making it
  more efficient for automobiles AND safer for pedestrians. MORE traffic lights make it MORE
  complicated for everyone!
- Option 2 has less waiting time for drivers [5.3 seconds as opposed to 30.5 seconds with LCRFT's option 1 (8.1 seconds currently)]. Once more, with a 30.5 second delay (over 3 times more than what it is now!) that the LCFRT advocates, it will inevitably force traffic from Garland Road to start using Winsted as a reliever route. Thereby increasing traffic on Loving, White Rock Road, Lakeshore, and the entire Lakewood neighborhood near White Rock Lake.
- Option 2 is ½ million dollars cheaper than what the LCFRT (distracting yard sign campaign) is advocating.
- Option 2 was selected by residents, businesses, and stakeholders who took the time to go to the public input meetings beginning back in 2016
- 70% (14 of 20) of the tables at the public meetings chose some version of the "Reverse-T" intersection (8 tables chose Option 2, 3 tables chose Option 4, and 3 tables chose Option 5)
- The natural flow shows that 70% of current morning traffic takes Gaston from Garland
- TxDOT has studied Option 1 and Option 2 and does not anticipate any additional traffic being driven onto Gaston from Garland as a result of Option 2 versus Option 1.

Please do not delay this much needed enhancement to the 3G intersection any further and allow TxDOT to continue the process that was selected by your constituents during the public input meetings.

We support the process that led to the decision that was made by the public and TxDOT through the public input process (also known as "Option 2").

Signed: Address:

We support the process (and subsequent result) surrounding the improvement to the Gaston/Garland/Grand ("3G") intersection in East Dallas. We believe that the public input process was fair, transparent, and that the result "Option 2" is representative of the feedback provided by the public from those meetings. We further understand the following:

- Option 2 has the largest green space to enhance beautification of the gateway to our area whereas the LCFRT is advocating for smaller green space at 3G.
- Option 2 has the shortest crosswalks thus making pedestrian/cyclist navigation less dangerous
  while the option 1 creates "islands" in the middle of the intersection where people will be
  stranded during the 5 traffic light cycles.
- Option 2 has fewer traffic light cycles (3 compared to 5 with LCRFT's option 1), thus making it
  more efficient for automobiles AND safer for pedestrians. MORE traffic lights make it MORE
  complicated for everyone!
- Option 2 has less waiting time for drivers [5.3 seconds as opposed to 30.5 seconds with LCRFT's option 1 (8.1 seconds currently)]. Once more, with a 30.5 second delay (over 3 times more than what it is now!) that the LCFRT advocates, it will inevitably force traffic from Garland Road to start using Winsted as a reliever route. Thereby increasing traffic on Loving, White Rock Road, Lakeshore, and the entire Lakewood neighborhood near White Rock Lake.
- Option 2 is ½ million dollars cheaper than what the LCFRT (distracting yard sign campaign) is advocating.
- Option 2 was selected by residents, businesses, and stakeholders who took the time to go to the public input meetings beginning back in 2016
- 70% (14 of 20) of the tables at the public meetings chose some version of the "Reverse-T" intersection (8 tables chose Option 2, 3 tables chose Option 4, and 3 tables chose Option 5)
- The natural flow shows that 70% of current morning traffic takes Gaston from Garland
- TxDOT has studied Option 1 and Option 2 and does not anticipate any additional traffic being driven onto Gaston from Garland as a result of Option 2 versus Option 1.

Please do not delay this much needed enhancement to the 3G intersection any further and allow TxDOT to continue the process that was selected by your constituents during the public input meetings.

We support the process that led to the decision that was made by the public and TxDOT through the public input process (also known as "Option 2").

Thank you
Signed:
Address:

We support the process (and subsequent result) surrounding the improvement to the Gaston/Garland/Grand ("3G") intersection in East Dallas. We believe that the public input process was fair, transparent, and that the result "Option 2" is representative of the feedback provided by the public from those meetings. We further understand the following:

- Option 2 has the largest green space to enhance beautification of the gateway to our area whereas the LCFRT is advocating for smaller green space at 3G.
- Option 2 has the shortest crosswalks thus making pedestrian/cyclist navigation less dangerous
  while the option 1 creates "islands" in the middle of the intersection where people will be
  stranded during the 5 traffic light cycles.
- Option 2 has fewer traffic light cycles (3 compared to 5 with LCRFT's option 1), thus making it
  more efficient for automobiles AND safer for pedestrians. MORE traffic lights make it MORE
  complicated for everyone!
- Option 2 has less waiting time for drivers [5.3 seconds as opposed to 30.5 seconds with LCRFT's option 1 (8.1 seconds currently)]. Once more, with a 30.5 second delay (over 3 times more than what it is now!) that the LCFRT advocates, it will inevitably force traffic from Garland Road to start using Winsted as a reliever route. Thereby increasing traffic on Loving, White Rock Road, Lakeshore, and the entire Lakewood neighborhood near White Rock Lake.
- Option 2 is ½ million dollars cheaper than what the LCFRT (distracting yard sign campaign) is advocating.
- Option 2 was selected by residents, businesses, and stakeholders who took the time to go to the
  public input meetings beginning back in 2016
- 70% (14 of 20) of the tables at the public meetings chose some version of the "Reverse-T" intersection (8 tables chose Option 2, 3 tables chose Option 4, and 3 tables chose Option 5)
- The natural flow shows that 70% of current morning traffic takes Gaston from Garland
- TxDOT has studied Option 1 and Option 2 and does not anticipate any additional traffic being
  driven onto Gaston from Garland as a result of Option 2 versus Option 1.

Please do not delay this much needed enhancement to the 3G intersection any further and allow TxDOT to continue the process that was selected by your constituents during the public input meetings.

Thank you		
Signed:	alut	
Address:		

We support the process (and subsequent result) surrounding the improvement to the Gaston/Garland/Grand ("3G") intersection in East Dallas. We believe that the public input process was fair, transparent, and that the result "Option 2" is representative of the feedback provided by the public from those meetings. We further understand the following:

- Option 2 has the largest green space to enhance beautification of the gateway to our area whereas the LCFRT is advocating for smaller green space at 3G.
- Option 2 has the shortest crosswalks thus making pedestrian/cyclist navigation less dangerous while the option 1 creates "islands" in the middle of the intersection where people will be stranded during the 5 traffic light cycles.
- Option 2 has fewer traffic light cycles (3 compared to 5 with LCRFT's option 1), thus making it
  more efficient for automobiles AND safer for pedestrians. MORE traffic lights make it MORE
  complicated for everyone!
- Option 2 has less waiting time for drivers [5.3 seconds as opposed to 30.5 seconds with LCRFT's option 1 (8.1 seconds currently)]. Once more, with a 30.5 second delay (over 3 times more than what it is now!) that the LCFRT advocates, it will inevitably force traffic from Garland Road to start using Winsted as a reliever route. Thereby increasing traffic on Loving, White Rock Road, Lakeshore, and the entire Lakewood neighborhood near White Rock Lake.
- Option 2 is ½ million dollars cheaper than what the LCFRT (distracting yard sign campaign) is advocating.
- Option 2 was selected by residents, businesses, and stakeholders who took the time to go to the public input meetings beginning back in 2016
- 70% (14 of 20) of the tables at the public meetings chose some version of the "Reverse-T" intersection (8 tables chose Option 2, 3 tables chose Option 4, and 3 tables chose Option 5)
- The natural flow shows that 70% of current morning traffic takes Gaston from Garland
- TxDOT has studied Option 1 and Option 2 and does not anticipate any additional traffic being driven onto Gaston from Garland as a result of Option 2 versus Option 1.

Please do not delay this much needed enhancement to the 3G intersection any further and allow TxDOT to continue the process that was selected by your constituents during the public input meetings.

Thank you	
Signed: Dans Me	
Addres	
Addres	

We support the process (and subsequent result) surrounding the improvement to the Gaston/Garland/Grand ("3G") intersection in East Dallas. We believe that the public input process was fair, transparent, and that the result "Option 2" is representative of the feedback provided by the public from those meetings. We further understand the following:

- Option 2 has the largest green space to enhance beautification of the gateway to our area whereas the LCFRT is advocating for smaller green space at 3G.
- Option 2 has the shortest crosswalks thus making pedestrian/cyclist navigation less dangerous while the option 1 creates "islands" in the middle of the intersection where people will be stranded during the 5 traffic light cycles.
- Option 2 has fewer traffic light cycles (3 compared to 5 with LCRFT's option 1), thus making it
  more efficient for automobiles AND safer for pedestrians. MORE traffic lights make it MORE
  complicated for everyone!
- Option 2 has less waiting time for drivers [5.3 seconds as opposed to 30.5 seconds with LCRFT's option 1 (8.1 seconds currently)]. Once more, with a 30.5 second delay (over 3 times more than what it is now!) that the LCFRT advocates, it will inevitably force traffic from Garland Road to start using Winsted as a reliever route. Thereby increasing traffic on Loving, White Rock Road, Lakeshore, and the entire Lakewood neighborhood near White Rock Lake.
- Option 2 is ½ million dollars cheaper than what the LCFRT (distracting yard sign campaign) is advocating.
- Option 2 was selected by residents, businesses, and stakeholders who took the time to go to the public input meetings beginning back in 2016
- 70% (14 of 20) of the tables at the public meetings chose some version of the "Reverse-T" intersection (8 tables chose Option 2, 3 tables chose Option 4, and 3 tables chose Option 5)
- The natural flow shows that 70% of current morning traffic takes Gaston from Garland
- TxDOT has studied Option 1 and Option 2 and does not anticipate any additional traffic being driven onto Gaston from Garland as a result of Option 2 versus Option 1.

Please do not delay this much needed enhancement to the 3G intersection any further and allow TxDOT to continue the process that was selected by your constituents during the public input meetings.

<u>We support the process that led to the decision that was made by the public and TxDOT throug</u>	<u>th the</u>
public input process (also known as"Option 2").	
Fhank you a	
Thank you T	
Signed: Christial/Min m	
Address:	

We support the process (and subsequent result) surrounding the improvement to the Gaston/Garland/Grand ("3G") intersection in East Dallas. We believe that the public input process was fair, transparent, and that the result "Option 2" is representative of the feedback provided by the public from those meetings. We further understand the following:

- Option 2 has the largest green space to enhance beautification of the gateway to our area whereas the LCFRT is advocating for smaller green space at 3G.
- Option 2 has the shortest crosswalks thus making pedestrian/cyclist navigation less dangerous
  while the option 1 creates "islands" in the middle of the intersection where people will be
  stranded during the 5 traffic light cycles.
- Option 2 has fewer traffic light cycles (3 compared to 5 with LCRFT's option 1), thus making it
  more efficient for automobiles AND safer for pedestrians. MORE traffic lights make it MORE
  complicated for everyone!
- Option 2 has less waiting time for drivers [5.3 seconds as opposed to 30.5 seconds with LCRFT's option 1 (8.1 seconds currently)]. Once more, with a 30.5 second delay (over 3 times more than what it is now!) that the LCFRT advocates, it will inevitably force traffic from Garland Road to start using Winsted as a reliever route. Thereby increasing traffic on Loving, White Rock Road, Lakeshore, and the entire Lakewood neighborhood near White Rock Lake.
- Option 2 is % million dollars cheaper than what the LCFRT (distracting yard sign campaign) is advocating.
- Option 2 was selected by residents, businesses, and stakeholders who took the time to go to the public input meetings beginning back in 2016
- 70% (14 of 20) of the tables at the public meetings chose some version of the "Reverse-T" intersection (8 tables chose Option 2, 3 tables chose Option 4, and 3 tables chose Option 5)
- The natural flow shows that 70% of current morning traffic takes Gaston from Garland
- TxDOT has studied Option 1 and Option 2 and does not anticipate any additional traffic being driven onto Gaston from Garland as a result of Option 2 versus Option 1.

Please do not delay this much needed enhancement to the 3G intersection any further and allow TxDOT to continue the process that was selected by your constituents during the public input meetings.

Thank you		
Signed:	R111	
Address:		

We support the process (and subsequent result) surrounding the improvement to the Gaston/Garland/Grand ("3G") intersection in East Dallas. We believe that the public input process was fair, transparent, and that the result "Option 2" is representative of the feedback provided by the public from those meetings. We further understand the following:

- Option 2 has the largest green space to enhance beautification of the gateway to our area whereas the LCFRT is advocating for smaller green space at 3G.
- Option 2 has the shortest crosswalks thus making pedestrian/cyclist navigation less dangerous while the option 1 creates "islands" in the middle of the intersection where people will be stranded during the 5 traffic light cycles.
- Option 2 has fewer traffic light cycles (3 compared to 5 with LCRFT's option 1), thus making it
  more efficient for automobiles AND safer for pedestrians. MORE traffic lights make it MORE
  complicated for everyone!
- Option 2 has less waiting time for drivers [5.3 seconds as opposed to 30.5 seconds with LCRFT's option 1 (8.1 seconds currently)]. Once more, with a 30.5 second delay (over 3 times more than what it is now!) that the LCFRT advocates, it will inevitably force traffic from Garland Road to start using Winsted as a reliever route. Thereby increasing traffic on Loving, White Rock Road, Lakeshore, and the entire Lakewood neighborhood near White Rock Lake.
- Option 2 is ½ million dollars cheaper than what the LCFRT (distracting yard sign campaign) is advocating.
- Option 2 was selected by residents, businesses, and stakeholders who took the time to go to the public input meetings beginning back in 2016
- 70% (14 of 20) of the tables at the public meetings chose some version of the "Reverse-T" intersection (8 tables chose Option 2, 3 tables chose Option 4, and 3 tables chose Option 5)
- The natural flow shows that 70% of current morning traffic takes Gaston from Garland
- TxDOT has studied Option 1 and Option 2 and does not anticipate any additional traffic being driven onto Gaston from Garland as a result of Option 2 versus Option 1.

Please do not delay this much needed enhancement to the 3G intersection any further and allow TxDOT to continue the process that was selected by your constituents during the public input meetings.

Thank you	
Signed: Neldui Vane Zamb	
Address:	

We support the process (and subsequent result) surrounding the improvement to the Gaston/Garland/Grand ("3G") intersection in East Dallas. We believe that the public input process was fair, transparent, and that the result "Option 2" is representative of the feedback provided by the public from those meetings. We further understand the following:

- Option 2 has the largest green space to enhance beautification of the gateway to our area whereas the LCFRT is advocating for smaller green space at 3G.
- Option 2 has the shortest crosswalks thus making pedestrian/cyclist navigation less dangerous
  while the option 1 creates "islands" in the middle of the intersection where people will be
  stranded during the 5 traffic light cycles.
- Option 2 has fewer traffic light cycles (3 compared to 5 with LCRFT's option 1), thus making it
  more efficient for automobiles AND safer for pedestrians. MORE traffic lights make it MORE
  complicated for everyone!
- Option 2 has less waiting time for drivers [5.3 seconds as opposed to 30.5 seconds with LCRFT's option 1 (8.1 seconds currently)]. Once more, with a 30.5 second delay (over 3 times more than what it is now!) that the LCFRT advocates, it will inevitably force traffic from Garland Road to start using Winsted as a reliever route. Thereby increasing traffic on Loving, White Rock Road, Lakeshore, and the entire Lakewood neighborhood near White Rock Lake.
- Option 2 is ½ million dollars cheaper than what the LCFRT (distracting yard sign campaign) is advocating.
- Option 2 was selected by residents, businesses, and stakeholders who took the time to go to the public input meetings beginning back in 2016
- 70% (14 of 20) of the tables at the public meetings chose some version of the "Reverse-T" intersection (8 tables chose Option 2, 3 tables chose Option 4, and 3 tables chose Option 5)
- The natural flow shows that 70% of current morning traffic takes Gaston from Garland
- TxDOT has studied Option 1 and Option 2 and does not anticipate any additional traffic being driven onto Gaston from Garland as a result of Option 2 versus Option 1.

Please do not delay this much needed enhancement to the 3G intersection any further and allow TxDOT to continue the process that was selected by your constituents during the public input meetings.

We support the process that led to the decision that was made by the public and TxDOT through the public input process (also known as "Option 2").

I Hallk You	
Signed:	Barn
Address:	

Thankwau

We support the process (and subsequent result) surrounding the improvement to the Gaston/Garland/Grand ("3G") intersection in East Dallas. We believe that the public input process was fair, transparent, and that the result "Option 2" is representative of the feedback provided by the public from those meetings. We further understand the following:

- Option 2 has the largest green space to enhance beautification of the gateway to our area whereas the LCFRT is advocating for smaller green space at 3G.
- Option 2 has the shortest crosswalks thus making pedestrian/cyclist navigation less dangerous
  while the option 1 creates "islands" in the middle of the intersection where people will be
  stranded during the 5 traffic light cycles.
- Option 2 has fewer traffic light cycles (3 compared to 5 with LCRET's option 1), thus making it
  more efficient for automobiles AND safer for pedestrians. MORE traffic lights make it MORE
  complicated for everyone!
- Option 2 has less waiting time for drivers [5.3 seconds as opposed to 30.5 seconds with LCRFT's option 1 (8.1 seconds currently)]. Once more, with a 30.5 second delay (over 3 times more than what it is now!) that the LCFRT advocates, it will inevitably force traffic from Garland Road to start using Winsted as a reliever route. Thereby increasing traffic on Loving, White Rock Road, Lakeshore, and the entire Lakewood neighborhood near White Rock Lake.
- Option 2 is 32 million dollars cheaper than what the LCFRT (distracting yard sign campaign) is advocating.
- Option 2 was selected by residents, businesses, and stakeholders who took the time to go to the public input meetings beginning back in 2016
- 70% (14 of 20) of the tables at the public meetings chose some version of the "Reverse-T" intersection (8 tables chose Option 2, 3 tables chose Option 4, and 3 tables chose Option 5)
- The natural flow shows that 70% of current morning traffic takes Gaston from Garland
- TxDOT has studied Option 1 and Option 2 and does not anticipate any additional traffic being driven onto Gaston from Garland as a result of Option 2 versus Option 1.

Please do not delay this much needed enhancement to the 3G intersection any further and allow TxDOT to continue the process that was selected by your constituents during the public input meetings.

3

We support the process that led to the decision that was made by the public and TxDOT through the public input process (also known as "Option 2").

Thank you	ä		194R. RESIDENT
Signed	G. CHAPLES KOBDISH	TH 1	OF LANGUED)
Address:			

PLEASE GET THIS DONE AS PROPOSED. THANK YOU FOR ALL YOU DO.

We support the process (and subsequent result) surrounding the improvement to the Gaston/Garland/Grand ("3G") intersection in East Dallas. We believe that the public input process was fair, transparent, and that the result "Option 2" is representative of the feedback provided by the public from those meetings. We further understand the following:

- Option 2 has the largest green space to enhance beautification of the gateway to our area whereas the LCFRT is advocating for smaller green space at 3G.
- Option 2 has the shortest crosswalks thus making pedestrian/cyclist navigation less dangerous
  while the option 1 creates "islands" in the middle of the intersection where people will be
  stranded during the 5 traffic light cycles.
- Option 2 has fewer traffic light cycles (3 compared to 5 with LCRFT's option 1), thus making it
  more efficient for automobiles AND safer for pedestrians. MORE traffic lights make it MORE
  complicated for everyone!
- Option 2 has less waiting time for drivers [5,3 seconds as opposed to 30.5 seconds with LCRFT's option 1 (8.1 seconds currently)]. Once more, with a 30.5 second delay (over 3 times more than what it is now!) that the LCFRT advocates, it will inevitably force traffic from Garland Road to start using Winsted as a reliever route. Thereby increasing traffic on Loving, White Rock Road, Lakeshore, and the entire Lakewood neighborhood near White Rock Lake.
- Option 2 is % million dollars cheaper than what the LCFRT (distracting yard sign campaign) is advocating.
- Option 2 was selected by residents, businesses, and stakeholders who took the time to go to the public input meetings beginning back in 2016
- 70% (14 of 20) of the tables at the public meetings chose some version of the "Reverse-T" intersection (8 tables chose Option 2, 3 tables chose Option 4, and 3 tables chose Option 5)
- The natural flow shows that 70% of current morning traffic takes Gaston from Garland
- TxDOT has studied Option 1 and Option 2 and does not anticipate any additional traffic being driven onto Gaston from Garland as a result of Option 2 versus Option 1.

Please do not delay this much needed enhancement to the 3G intersection any further and allow TxDOT to continue the process that was selected by your constituents during the public input meetings.

Signed: Stuckels Like	
Signed: Washington Deck	ı
Address	

We support the process (and subsequent result) surrounding the improvement to the Gaston/Garland/Grand ("3G") intersection in East Dallas. We believe that the public input process was fair, transparent, and that the result "Option 2" is representative of the feedback provided by the public from those meetings. We further understand the following:

- Option 2 has the largest green space to enhance beautification of the gateway to our area whereas the LCFRT is advocating for smaller green space at 3G.
- Option 2 has the shortest crosswalks thus making pedestrian/cyclist navigation less dangerous
  while the option 1 creates "islands" in the middle of the intersection where people will be
  stranded during the 5 traffic light cycles.
- Option 2 has fewer traffic light cycles (3 compared to 5 with LCRFT's option 1), thus making it more efficient for automobiles AND safer for pedestrians. MORE traffic lights make it MORE complicated for everyone!
- Option 2 has less waiting time for drivers [5.3 seconds as opposed to 30.5 seconds with LCRFT's option 1 (8.1 seconds currently)]. Once more, with a 30.5 second delay (over 3 times more than what it is now!) that the LCFRT advocates, it will inevitably force traffic from Garland Road to start using Winsted as a reliever route. Thereby increasing traffic on Loving, White Rock Road, Lakeshore, and the entire Lakewood neighborhood near White Rock Lake.
- Option 2 is ½ million dollars cheaper than what the LCFRT (distracting yard sign campaign) is advocating.
- Option 2 was selected by residents, businesses, and stakeholders who took the time to go to the public input meetings beginning back in 2016
- 70% (14 of 20) of the tables at the public meetings chose some version of the "Reverse-T" intersection (8 tables chose Option 2, 3 tables chose Option 4, and 3 tables chose Option 5)
- The natural flow shows that 70% of current morning traffic takes Gaston from Garland
- TxDOT has studied Option 1 and Option 2 and does not anticipate any additional traffic being driven onto Gaston from Garland as a result of Option 2 versus Option 1.

Please do not delay this much needed enhancement to the 3G intersection any further and allow TxDOT to continue the process that was selected by your constituents during the public input meetings.

We support the process that led to the decision that was made by the public and TxDOT through the public input process (also known as "Option 2").

Thank you		
Signed Gimme Worldish	)	
Addres		

I have my learner's permit and am learning to drive. My powents won't even take me through that finersection be cause it's

We support the process (and subsequent result) surrounding the improvement to the Gaston/Garland/Grand ("36") intersection in East Dallas. We believe that the public input process was fair, transparent, and that the result "Option 2" is representative of the feedback provided by the public from those meetings. We further understand the following:

- Option 2 has the largest green space to enhance beautification of the gateway to our area whereas the LCFRT is advocating for smaller green space at 3G.
- Option 2 has the shortest crosswalks thus making pedestrian/cyclist navigation less dangerous
  while the option 1 creates "islands" in the middle of the intersection where people will be
  stranded during the 5 traffic light cycles.
- Option 2 has fewer traffic light cycles (3 compared to 5 with LCRFT's option 1), thus making it more efficient for automobiles AND safer for pedestrians. MORE traffic lights make it MORE complicated for everyone!
- Option 2 has less waiting time for drivers [5:3 seconds as opposed to 30.5 seconds with LCRFT's option 1 (8.1 seconds currently)]. Once more, with a 30.5 second delay (over 3 times more than what it is now!) that the LCFRT advocates, it will inevitably force traffic from Garland Road to start using Winsted as a reliever route. Thereby increasing traffic on Loving, White Rock Road, Lakeshore, and the entire Lakewood neighborhood near White Rock Lake.
- Option 2 is ½ million dollars cheaper than what the LCFRT (distracting yard sign campaign) is advocating:
- Option 2 was selected by residents, businesses, and stakeholders who took the time to go to the public input meetings beginning back in 2016
- 70% (14 of 20) of the tables at the public meetings chose some version of the "Reverse-T" intersection (8 tables chose Option 2, 3 tables chose Option 4, and 3 tables chose Option 5)
- The natural flow shows that 70% of current morning traffic takes Gaston from Garland
- TxDOT has studied Option 1 and Option 2 and does not anticipate any additional traffic being deliver onto Gaston from Garland as a result of Option 2 versus Option 1.

Please do not delay this much needed enhancement to the 3G intersection any further and allow TxDOT to continue the process that was selected by your constituents during the public input meetings.

Thank you		
Signed: George . Tildel IF		
i e e e e e e e e e e e e e e e e e e e		1
Address:	 ,	

We support the process (and subsequent result) surrounding the improvement to the Gaston/Garland/Grand ("3G") intersection in East Dallas. We believe that the public input process was fair, transparent, and that the result ("Option 2") is representative of the feedback provided by the public from those meetings. We further understand the following:

- Option 2 is half \$1 million cheaper than what the LCFRT (distracting yard sign campaign) is advocating for.
- Option 2 has the largest green space to enhance beautification of the gateway to our area whereas the LCFRT is advocating for smaller green space at 3G.
- Option 2 has the shortest crosswalks thus making pedestrian/cyclist navigation less dangerous
  while the option 1 creates "islands" in the middle of the intersection where people will be
  stranded during the 5 traffic light cycles.
- Option 2 has fewer traffic light cycles (3 compared to 5 with LCRFT's option 1), thus making it
  more efficient for automobiles AND safer for pedestrians. MORE traffic lights make it MORE
  complicated for everyone!
- Option 2 has less waiting time for drivers [3.1 seconds as opposed to 30.5 seconds with LCRFT's option 1 (8.1 seconds currently)]. Once more, with a 30.5 second delay (over 3 times more than what it is now!) that the LCFRT advocates, it will inevitably force traffic from Garland Road to start using Winsted as a reliever route. Thereby increasing traffic on Loving, White Rock Road, Lakeshore, and the entire Lakewood neighborhood near White Rock Lake.
- "Option 2" was selected by residents, businesses, and stakeholders who took the time to go to the public input meetings beginning back in 2016
- 70% (14 of 20) of the tables at the public meetings chose some version of the "Reverse-T" intersection (8 tables chose Option 2, 3 tables chose Option 4, and 3 tables chose Option 5)
- The natural flow shows that 70% of current morning traffic takes Gaston from Garland
- TxDOT has studied Option 1 and Option 2 and does not anticipate any additional traffic being driven onto Gaston from Garland as a result of Option 2 versus Option 1.

Please do not delay this much needed enhancement to the 3G intersection any further and allow TxDOT to continue the process that was selected by your constituents during the public input meetings.

Thank you	
Signed:	
Address:_	

We support the process (and subsequent result) surrounding the improvement to the Gaston/Garland/Grand ("3G") intersection in East Dallas. We believe that the public input process was fair, transparent, and that the result ("Option 2") is representative of the feedback provided by the public from those meetings. We further understand the following:

- Option 2 is half \$1 million cheaper than what the LCFRT (distracting yard sign campaign) is advocating for.
- Option 2 has the largest green space to enhance beautification of the gateway to our area whereas the LCFRT is advocating for smaller green space at 3G.
- Option 2 has the shortest crosswalks thus making pedestrian/cyclist navigation less dangerous
  while the option 1 creates "islands" in the middle of the intersection where people will be
  stranded during the 5 traffic light cycles.
- Option 2 has fewer traffic light cycles (3 compared to 5 with LCRFT's option 1), thus making it
  more efficient for automobiles AND safer for pedestrians. MQRE traffic lights make it MQRE
  complicated for everyone!
- Option 2 has less waiting time for drivers [3.1 seconds as opposed to 30.5 seconds with LCRFT's option 1 (8.1 seconds currently)]. Once more, with a 30.5 second delay (over 3 times more than what it is now!) that the LCFRT advocates, it will inevitably force traffic from Garland Road to start using Winsted as a reliever route. Thereby increasing traffic on Loving, White Rock Road, Lakeshore, and the entire Lakewood neighborhood near White Rock Lake.
- "Option 2" was selected by residents, businesses, and stakeholders who took the time to go to the public input meetings beginning back in 2016
- 70% (14 of 20) of the tables at the public meetings chose some version of the "Reverse-T" intersection (8 tables chose Option 2, 3 tables chose Option 4, and 3 tables chose Option 5)
- The natural flow shows that 70% of current morning traffic takes Gaston from Garland
- TxDOT has studied Option 1 and Option 2 and does not anticipate any additional traffic being driven onto Gaston from Garland as a result of Option 2 versus Option 1.

Please do not delay this much needed enhancement to the 3G intersection any further and allow TxDOT to continue the process that was selected by your constituents during the public input meetings.

Thank you	*A 1 M			
Signed: Mulau	Martine	/	_	
Address:_				
				<del>- 1</del>

We support the process (and subsequent result) surrounding the improvement to the Gaston/Garland/Grand ("3G") intersection in East Dallas. We believe that the public input process was fair, transparent, and that the result ("Option 2") is representative of the feedback provided by the public from those meetings. We further understand the following:

- Option 2 is half \$1 million cheaper than what the LCFRT (distracting yard sign campaign) is advocating for.
- Option 2 has the largest green space to enhance beautification of the gateway to our area whereas the LCFRT is advocating for smaller green space at 3G.
- Option 2 has the shortest crosswalks thus making pedestrian/cyclist navigation less dangerous while the option 1 creates "islands" in the middle of the intersection where people will be stranded during the 5 traffic light cycles.
- Option 2 has fewer traffic light cycles (3 compared to 5 with LCRFT's option 1), thus making it
  more efficient for automobiles AND safer for pedestrians. MORE traffic lights make it MORE
  complicated for everyone!
- Option 2 has less waiting time for drivers [3.1 seconds as opposed to 30.5 seconds with LCRFT's option 1 (8.1 seconds currently)]. Once more, with a 30.5 second delay (over 3 times more than what it is now!) that the LCFRT advocates, it will inevitably force traffic from Garland Road to start using Winsted as a reliever route. Thereby increasing traffic on Loving, White Rock Road, Lakeshore, and the entire Lakewood neighborhood near White Rock Lake.
- "Option 2" was selected by residents, businesses, and stakeholders who took the time to go to the public input meetings beginning back in 2016
- 70% (14 of 20) of the tables at the public meetings chose some version of the "Reverse-T" intersection (8 tables chose Option 2, 3 tables chose Option 4, and 3 tables chose Option 5)
- The natural flow shows that 70% of current morning traffic takes Gaston from Garland
- TxDOT has studied Option 1 and Option 2 and does not anticipate any additional traffic being driven onto Gaston from Garland as a result of Option 2 versus Option 1.

Please do not delay this much needed enhancement to the 3G intersection any further and allow TxDOT to continue the process that was selected by your constituents during the public input meetings.

Thank you	
Signed:	
Address:	

We support the process (and subsequent result) surrounding the improvement to the Gaston/Garland/Grand ["3G") intersection in East Dallas. We believe that the public input process was fair, transparent, and that the result ("Option 2") is representative of the feedback provided by the public from those meetings. We further understand the following:

- Option 2 is half \$1 million cheaper than what the LCFRT (distracting yard sign campaign) is advocating for.
- Option 2 has the largest green space to enhance beautification of the gateway to our area whereas the LCFRT is advocating for smaller green space at 3G.
- Option 2 has the shortest crosswalks thus making pedestrian/cyclist navigation less dangerous
  while the option 1 creates "islands" in the middle of the intersection where people will be
  stranded during the 5 traffic light cycles.
- Option 2 has fewer traffic light cycles (3 compared to 5 with LCRFT's option 1), thus making it
  more efficient for automobiles AND safer for pedestrians. MORE traffic lights make it MORE
  complicated for everyone!
- Option 2 has less waiting time for drivers [3.1 seconds as opposed to 30.5 seconds with LCRFT's option 1 (8.1 seconds currently)]. Once more, with a 30.5 second delay (over 3 times more than what it is now!) that the LCFRT advocates, it will inevitably force traffic from Garland Road to start using Winsted as a reliever route. Thereby increasing traffic on Loving, White Rock Road, Lakeshore, and the entire Lakewood neighborhood near White Rock Lake.
- "Option 2" was selected by residents, businesses, and stakeholders who took the time to go to the public input meetings beginning back in 2016
- 70% (14 of 20) of the tables at the public meetings chose some version of the "Reverse-T" intersection (8 tables chose Option 2, 3 tables chose Option 4, and 3 tables chose Option 5)
- The natural flow shows that 70% of current morning traffic takes Gaston from Garland
- TxDOT has studied Option 1 and Option 2 and does not anticipate any additional traffic being driven onto Gaston from Garland as a result of Option 2 versus Option 1.

Please do not delay this much needed enhancement to the 3G intersection any further and allow TxDOT to continue the process that was selected by your constituents during the public input meetings.

Thank you	
Signed: <u>Pubel</u> M. Sarri	
Addres	·

We support the process (and subsequent result) surrounding the improvement to the Gaston/Garland/Grand ("3G") intersection in East Dallas. We believe that the public input process was fair, transparent, and that the result ("Option 2") is representative of the feedback provided by the public from those meetings. We further understand the following:

- Option 2 is half \$1 million cheaper than what the LCFRT (distracting yard sign campaign) is advocating for.
- Option 2 has the largest green space to enhance beautification of the gateway to our area whereas the LCFRT is advocating for smaller green space at 3G.
- Option 2 has the shortest crosswalks thus making pedestrian/cyclist navigation less dangerous
  while the option 1 creates "islands" in the middle of the intersection where people will be
  stranded during the 5 traffic light cycles.
- Option 2 has fewer traffic light cycles (3 compared to 5 with LCRFT's option 1), thus making it
  more efficient for automobiles AND safer for pedestrians. MORE traffic lights make it MORE
  complicated for everyone!
- Option 2 has less waiting time for drivers [3.1 seconds as opposed to 30.5 seconds with LCRFT's option 1 (8.1 seconds currently)]. Once more, with a 30.5 second delay (over 3 times more than what it is now!) that the LCFRT advocates, it will inevitably force traffic from Garland Road to start using Winsted as a reliever route. Thereby increasing traffic on Loving, White Rock Road, Lakeshore, and the entire Lakewood neighborhood near White Rock Lake.
- "Option 2" was selected by residents, businesses, and stakeholders who took the time to go to the public input meetings beginning back in 2016
- 70% (14 of 20) of the tables at the public meetings chose some version of the "Reverse-T" intersection (8 tables chose Option 2, 3 tables chose Option 4, and 3 tables chose Option 5)
- The natural flow shows that 70% of current morning traffic takes Gaston from Garland
- TxDOT has studied Option 1 and Option 2 and does not anticipate any additional traffic being driven onto Gaston from Garland as a result of Option 2 versus Option 1.

Please do not delay this much needed enhancement to the 3G intersection any further and allow TxDOT to continue the process that was selected by your constituents during the public input meetings.

Thank you	
Signed:	 <b>-</b> -
Address:	
71001000	·

We support the process (and subsequent result) surrounding the improvement to the Gaston/Garland/Grand ("3G") intersection in East Dallas. We believe that the public input process was fair, transparent, and that the result "Option 2" is representative of the feedback provided by the public from those meetings. We further understand the following:

- Option 2 has the largest green space to enhance beautification of the gateway to our area whereas the LCFRT is advocating for smaller green space at 3G.
- Option 2 has the shortest crosswalks thus making pedestrian/cyclist navigation less dangerous
  while the option 1 creates "islands" in the middle of the intersection where people will be
  stranded during the 5 traffic light cycles.
- Option 2 has fewer traffic light cycles (3 compared to 5 with LCRFT's option 1), thus making it
  more efficient for automobiles AND safer for pedestrians. MORE traffic lights make it MORE
  complicated for everyone!
- Option 2 has less waiting time for drivers [5.3 seconds as opposed to 30.5 seconds with LCRFT's option 1 (8.1 seconds currently)]. Once more, with a 30.5 second delay (over 3 times more than what it is now!) that the LCFRT advocates, it will inevitably force traffic from Garland Road to start using Winsted as a reliever route. Thereby increasing traffic on Loving, White Rock Road, Lakeshore, and the entire Lakewood neighborhood near White Rock Lake.
- Option 2 is ½ million dollars cheaper than what the LCFRT (distracting yard sign campaign) is advocating.
- Option 2 was selected by residents, businesses, and stakeholders who took the time to go to the public input meetings beginning back in 2016
- 70% (14 of 20) of the tables at the public meetings chose some version of the "Reverse-T" intersection (8 tables chose Option 2, 3 tables chose Option 4, and 3 tables chose Option 5)
- The natural flow shows that 70% of current morning traffic takes Gaston from Garland
- TxDOT has studied Option 1 and Option 2 and does not anticipate any additional traffic being driven onto Gaston from Garland as a result of Option 2 versus Option 1.

Please do not delay this much needed enhancement to the 3G intersection any further and allow TxDOT to continue the process that was selected by your constituents during the public input meetings.

Thank you	
Signed: On he of me	
Address:	
TOWN I WOOD TOWN	

We support the process (and subsequent result) surrounding the improvement to the Gaston/Garland/Grand ("3G") intersection in East Dallas. We believe that the public input process was fair, transparent, and that the result ("Option 2") is representative of the feedback provided by the public from those meetings. We further understand the following:

- Option 2 is half \$1 million cheaper than what the LCFRT (distracting yard sign campaign) is advocating for.
- Option 2 has the largest green space to enhance beautification of the gateway to our area whereas the LCFRT is advocating for smaller green space at 3G.
- Option 2 has the shortest crosswalks thus making pedestrian/cyclist navigation less dangerous
  while the option 1 creates "islands" in the middle of the intersection where people will be
  stranded during the 5 traffic light cycles.
- Option 2 has fewer traffic light cycles (3 compared to 5 with LCRFT's option 1), thus making it more efficient for automobiles AND safer for pedestrians. MORE traffic lights make it MORE complicated for everyone!
- Option 2 has less waiting time for drivers [3.1 seconds as opposed to 30.5 seconds with LCRFT's option 1 (8.1 seconds currently)]. Once more, with a 30.5 second delay (over 3 times more than what it is now!) that the LCFRT advocates, it will inevitably force traffic from Garland Road to start using Winsted as a reliever route. Thereby increasing traffic on Loving, White Rock Road, Lakeshore, and the entire Lakewood neighborhood near White Rock Lake.
- "Option 2" was selected by residents, businesses, and stakeholders who took the time to go to the public input meetings beginning back in 2016
- 70% (14 of 20) of the tables at the public meetings chose some version of the "Reverse-T" intersection (8 tables chose Option 2, 3 tables chose Option 4, and 3 tables chose Option 5)
- The natural flow shows that 70% of current morning traffic takes Gaston from Garland
- TxDOT has studied Option 1 and Option 2 and does not anticipate any additional traffic being driven onto Gaston from Garland as a result of Option 2 versus Option 1.

Please do not delay this much needed enhancement to the 3G intersection any further and allow TxDOT to continue the process that was selected by your constituents during the public input meetings.

Thank you	
Signed:	
Address:	

We support the process (and subsequent result) surrounding the improvement to the Gaston/Garland/Grand ("3G") intersection in East Dallas. We believe that the public input process was fair, transparent, and that the result "Option 2" is representative of the feedback provided by the public from those meetings. We further understand the following:

- Option 2 has the largest green space to enhance beautification of the gateway to our area whereas the LCFRT is advocating for smaller green space at 3G.
- Option 2 has the shortest crosswalks thus making pedestrian/cyclist navigation less dangerous
  while the option 1 creates "islands" in the middle of the intersection where people will be
  stranded during the 5 traffic light cycles.
- Option 2 has fewer traffic light cycles (3 compared to 5 with LCRFT's option 1), thus making it
  more efficient for automobiles AND safer for pedestrians. MORE traffic lights make it MORE
  complicated for everyone!
- Option 2 has less waiting time for drivers [5.3 seconds as opposed to 30.5 seconds with LCRFT's option 1 (8.1 seconds currently)). Once more, with a 30.5 second delay (over 3 times more than what it is now!) that the LCFRT advocates, it will inevitably force traffic from Garland Road to start using Winsted as a reliever route. Thereby increasing traffic on Loving, White Rock Road, Lakeshore, and the entire Lakewood neighborhood near White Rock Lake.
- Option 2 is ½ million dollars cheaper than what the LCFRT (distracting yard sign campaign) is advocating.
- Option 2 was selected by residents, businesses, and stakeholders who took the time to go to the
  public input meetings beginning back in 2016
- 70% (14 of 20) of the tables at the public meetings chose some version of the "Reverse-T" intersection (8 tables chose Option 2, 3 tables chose Option 4, and 3 tables chose Option 5)
- The natural flow shows that 70% of current morning traffic takes Gaston from Garland
- TxDOT has studied Option 1 and Option 2 and does not anticipate any additional traffic being driven onto Gaston from Garland as a result of Option 2 versus Option 1.

Please do not delay this much needed enhancement to the 3G intersection any further and allow TxDOT to continue the process that was selected by your constituents during the public input meetings.

Thank you	M CAL	
Signed: CONTAGO	Worder all	
Address:		 _,

We support the process (and subsequent result) surrounding the improvement to the Gaston/Garland/Grand ("3G") intersection in East Dallas. We believe that the public input process was fair, transparent, and that the result "Option 2" is representative of the feedback provided by the public from those meetings. We further understand the following:

- Option 2 has the largest green space to enhance beautification of the gateway to our area whereas the LCFRT is advocating for smaller green space at 3G.
- Option 2 has the shortest crosswalks thus making pedestrian/cyclist navigation less dangerous
  while the option 1 creates "islands" in the middle of the intersection where people will be
  stranded during the 5 traffic light cycles.
- Option 2 has fewer traffic light cycles (3 compared to 5 with LCRFT's option 1), thus making it
  more efficient for automobiles AND safer for pedestrians. MORE traffic lights make it MORE
  complicated for everyone!
- Option 2 has less waiting time for drivers [5.3 seconds as opposed to 30.5 seconds with LCRFT's option 1 (8.1 seconds currently)]. Once more, with a 30.5 second delay (over 3 times more than what it is now!) that the LCFRT advocates, it will inevitably force traffic from Garland Road to start using Winsted as a reliever route. Thereby increasing traffic on Loving, White Rock Road, Lakeshore, and the entire Lakewood neighborhood near White Rock Lake.
- Option 2 is ½ million dollars cheaper than what the LCFRT (distracting yard sign campaign) is advocating.
- Option 2 was selected by residents, businesses, and stakeholders who took the time to go to the public input meetings beginning back in 2016
- 70% (14 of 20) of the tables at the public meetings chose some version of the "Reverse-T" intersection (8 tables chose Option 2, 3 tables chose Option 4, and 3 tables chose Option 5)
- The natural flow shows that 70% of current morning traffic takes Gaston from Garland
- TxDOT has studied Option 1 and Option 2 and does not anticipate any additional traffic being driven onto Gaston from Garland as a result of Option 2 versus Option 1.

Please do not delay this much needed enhancement to the 3G intersection any further and allow TxDOT to continue the process that was selected by your constituents during the public input meetings.

Thank you	
Signed: Delia Clayton	
Address:	

We support the process (and subsequent result) surrounding the improvement to the Gaston/Garland/Grand ("3G") intersection in East Dallas. We believe that the public input process was fair, transparent, and that the result ("Option 2") is representative of the feedback provided by the public from those meetings. We further understand the following:

- Option 2 is half \$1 million cheaper than what the LCFRT (distracting yard sign campaign) is advocating for.
- Option 2 has the largest green space to enhance beautification of the gateway to our area whereas the LCFRT is advocating for smaller green space at 3G.
- Option 2 has the shortest crosswalks thus making pedestrian/cyclist navigation less dangerous
  while the option 1 creates "islands" in the middle of the intersection where people will be
  stranded during the 5 traffic light cycles.
- Option 2 has fewer traffic light cycles (3 compared to 5 with LCRFT's option 1), thus making it
  more efficient for automobiles AND safer for pedestrians. MORE traffic lights make it MORE
  complicated for everyone!
- Option 2 has less waiting time for drivers [3.1 seconds as opposed to 30.5 seconds with LCRFT's option 1 (8.1 seconds currently)]. Once more, with a 30.5 second delay (over 3 times more than what it is now!) that the LCFRT advocates, it will inevitably force traffic from Garland Road to start using Winsted as a reliever route. Thereby increasing traffic on Loving, White Rock Road, Lakeshore, and the entire Lakewood neighborhood near White Rock Lake.
- "Option 2" was selected by residents, businesses, and stakeholders who took the time to go to the public input meetings beginning back in 2016
- 70% (14 of 20) of the tables at the public meetings chose some version of the "Reverse-T" intersection (8 tables chose Option 2, 3 tables chose Option 4, and 3 tables chose Option 5)
- The natural flow shows that 70% of current morning traffic takes Gaston from Garland
- TxDOT has studied Option 1 and Option 2 and does not anticipate any additional traffic being driven onto Gaston from Garland as a result of Option 2 versus Option 1.

Please do not delay this much needed enhancement to the 3G intersection any further and allow TxDOT to continue the process that was selected by your constituents during the public input meetings.

Thank you Amy Steckhein	
Signed: / hu / h	ı
Address:_	

We support the process (and subsequent result) surrounding the improvement to the Gaston/Garland/Grand ("3G") intersection in East Dallas. We believe that the public input process was fair, transparent, and that the result "Option 2" is representative of the feedback provided by the public from those meetings. We further understand the following:

- Option 2 has the largest green space to enhance beautification of the gateway to our area whereas the LCFRT is advocating for smaller green space at 3G.
- Option 2 has the shortest crosswalks thus making pedestrian/cyclist navigation less dangerous
  while the option 1 creates "islands" in the middle of the intersection where people will be
  stranded during the 5 traffic light cycles.
- Option 2 has fewer traffic light cycles (3 compared to 5 with LCRFT's option 1), thus making it
  more efficient for automobiles AND safer for pedestrians. MORE traffic lights make it MORE
  complicated for everyone!
- Option 2 has less waiting time for drivers [5.3 seconds as opposed to 30.5 seconds with LCRFT's option 1 (8.1 seconds currently)]. Once more, with a 30.5 second delay (over 3 times more than what it is now!) that the LCFRT advocates, it will inevitably force traffic from Garland Road to start using Winsted as a reliever route. Thereby increasing traffic on Loving, White Rock Road. Lakeshore, and the entire Lakewood neighborhood near White Rock Lake.
- Option 2 is ½ million dollars cheaper than what the LCFRT (distracting yard sign campaign) is advocating.
- Option 2 was selected by residents, businesses, and stakeholders who took the time to go to the
  public input meetings beginning back in 2016
- 70% (14 of 20) of the tables at the public meetings chose some version of the "Reverse-T" intersection (8 tables chose Option 2, 3 tables chose Option 4, and 3 tables chose Option 5)
- The natural flow shows that 70% of current morning traffic takes Gaston from Garland
- TxDOT has studied Option 1 and Option 2 and does not anticipate any additional traffic being driven onto Gaston from Garland as a result of Option 2 versus Option 1.

Please do not delay this much needed enhancement to the 3G intersection any further and allow TxDOT to continue the process that was selected by your constituents during the public input meetings.

We support the process that led to the decision that was made by the public and TxDOT through th
public input process (also known as "Option 2").
Thank you
Signed: Mu Mu
Address:

We support the process (and subsequent result) surrounding the improvement to the Gaston/Garland/Grand ("3G") intersection in East Dallas. We believe that the public input process was fair, transparent, and that the result "Option 2" is representative of the feedback provided by the public from those meetings. We further understand the following:

- Option 2 has the largest green space to enhance beautification of the gateway to our area whereas the LCFRT is advocating for smaller green space at 3G.
- Option 2 has the shortest crosswalks thus making pedestrian/cyclist navigation less dangerous
  while the option 1 creates "islands" in the middle of the intersection where people will be
  stranded during the 5 traffic light cycles.
- Option 2 has fewer traffic light cycles (3 compared to 5 with LCRFT's option 1), thus making it
  more efficient for automobiles AND safer for pedestrians. MORE traffic lights make it MORE
  complicated for everyone!
- Option 2 has less waiting time for drivers [5.3 seconds as opposed to 30.5 seconds with LCRFT's option 1 (8.1 seconds currently)]. Once more, with a 30.5 second delay (over 3 times more than what it is now!) that the LCFRT advocates, it will inevitably force traffic from Garland Road to start using Winsted as a reliever route. Thereby increasing traffic on Loving, White Rock Road Lakeshore, and the entire Lakewood neighborhood near White Rock Lake.
- Option 2 is ½ million dollars cheaper than what the LCFRT (distracting yard sign campaign) is advocating.
- Option 2 was selected by residents, businesses, and stakeholders who took the time to go to the public input meetings beginning back in 2016
- 70% (14 of 20) of the tables at the public meetings chose some version of the "Reverse-T" intersection (8 tables chose Option 2, 3 tables chose Option 4, and 3 tables chose Option 5)
- The natural flow shows that 70% of current morning traffic takes Gaston from Garland
- TxDOT has studied Option 1 and Option 2 and does not anticipate any additional traffic being driven onto Gaston from Garland as a result of Option 2 versus Option 1.

Please do not delay this much needed enhancement to the 3G intersection any further and allow TxDOT to continue the process that was selected by your constituents during the public input meetings.

Thank yo	ou o	7	
Signed:_	Kene	Garrera	
Address:			

We support the process (and subsequent result) surrounding the improvement to the Gaston/Garland/Grand ("3G") intersection in East Dallas. We believe that the public input process was fair, transparent, and that the result "Option 2" is representative of the feedback provided by the public from those meetings. We further understand the following:

- Option 2 has the largest green space to enhance beautification of the gateway to our area whereas the LCFRT is advocating for smaller green space at 3G.
- Option 2 has the shortest crosswalks thus making pedestrian/cyclist navigation less dangerous
  while the option 1 creates "islands" in the middle of the intersection where people will be
  stranded during the 5 traffic light cycles.
- Option 2 has fewer traffic light cycles (3 compared to 5 with LCRFT's option 1), thus making it
  more efficient for automobiles AND safer for pedestrians. MORE traffic lights make it MORE
  complicated for everyone!
- Option 2 has less waiting time for drivers [5.3 seconds as opposed to 30.5 seconds with LCRFT's option 1 (8.1 seconds currently)]. Once more, with a 30.5 second delay (over 3 times more than what it is now!) that the LCFRT advocates, it will inevitably force traffic from Garland Road to start using Winsted as a reliever route. Thereby increasing traffic on Loving, White Rock Road. Lakeshore, and the entire Lakewood neighborhood near White Rock Lake.
- Option 2 is ½ million dollars cheaper than what the LCFRT (distracting yard sign campaign) is advocating.
- Option 2 was selected by residents, businesses, and stakeholders who took the time to go to the public input meetings beginning back in 2016
- 70% (14 of 20) of the tables at the public meetings chose some version of the "Reverse-T" intersection (8 tables chose Option 2, 3 tables chose Option 4, and 3 tables chose Option 5)
- The natural flow shows that 70% of current morning traffic takes Gaston from Garland
- TxDOT has studied Option 1 and Option 2 and does not anticipate any additional traffic being driven onto Gaston from Garland as a result of Option 2 versus Option 1.

Please do not delay this much needed enhancement to the 3G intersection any further and allow TxDOT to continue the process that was selected by your constituents during the public input meetings.

Thank y	ou Cray Streets	0		
Signed:	The		_	
Address				

We support the process (and subsequent result) surrounding the improvement to the Gaston/Garland/Grand ("3G") intersection in East Dallas. We believe that the public input process was fair, transparent, and that the result "Option 2" is representative of the feedback provided by the public from those meetings. We further understand the following:

- Option 2 has the largest green space to enhance beautification of the gateway to our area whereas the LCFRT is advocating for smaller green space at 3G.
- Option 2 has the shortest crosswalks thus making pedestrian/cyclist navigation less dangerous
  while the option 1 creates "islands" in the middle of the intersection where people will be
  stranded during the 5 traffic light cycles.
- Option 2 has fewer traffic light cycles (3 compared to 5 with LCRFT's option 1), thus making it
  more efficient for automobiles AND safer for pedestrians. MORE traffic lights make it MORE
  complicated for everyone!
- Option 2 has less waiting time for drivers [5.3 seconds as opposed to 30.5 seconds with LCRFT's option 1 (8.1 seconds currently)]. Once more, with a 30.5 second delay (over 3 times more than what it is now!) that the LCFRT advocates, it will inevitably force traffic from Garland Road to start using Winsted as a reliever route. Thereby increasing traffic on Loving, White Rock Road, Lakeshore, and the entire Lakewood neighborhood near White Rock Lake.
- Option 2 is ½ million dollars cheaper than what the LCFRT (distracting yard sign campaign) is advocating.
- Option 2 was selected by residents, businesses, and stakeholders who took the time to go to the public input meetings beginning back in 2016
- 70% (14 of 20) of the tables at the public meetings chose some version of the "Reverse-T" intersection (8 tables chose Option 2, 3 tables chose Option 4, and 3 tables chose Option 5)
- The natural flow shows that 70% of current morning traffic takes Gaston from Garland
- TxDOT has studied Option 1 and Option 2 and does not anticipate any additional traffic being driven onto Gaston from Garland as a result of Option 2 versus Option 1.

Please do not delay this much needed enhancement to the 3G intersection any further and allow TxDOT to continue the process that was selected by your constituents during the public input meetings.

We support the process that led to the decision that was made by the public and TxDOT through the

public input process (also known as "Option 2").
Signed: Sulla Hayley
Address:

We support the process (and subsequent result) surrounding the improvement to the Gaston/Garland/Grand ("3G") intersection in East Dallas. We believe that the public input process was fair, transparent, and that the result "Option 2" is representative of the feedback provided by the public from those meetings. We further understand the following:

- Option 2 has the largest green space to enhance beautification of the gateway to our area whereas the LCFRT is advocating for smaller green space at 3G.
- Option 2 has the shortest crosswalks thus making pedestrian/cyclist navigation less dangerous while the option 1 creates "islands" in the middle of the intersection where people will be stranded during the 5 traffic light cycles.
- Option 2 has fewer traffic light cycles (3 compared to 5 with LCRFT's option 1), thus making it
  more efficient for automobiles AND safer for pedestrians. MORE traffic lights make it MORE
  complicated for everyone!
- Option 2 has less waiting time for drivers [5.3 seconds as opposed to 30.5 seconds with LCRFT's option 1 (8.1 seconds currently)]. Once more, with a 30.5 second delay (over 3 times more than what it is now!) that the LCFRT advocates, it will inevitably force traffic from Garland Road to start using Winsted as a reliever route. Thereby increasing traffic on Loving, White Rock Road, Lakeshore, and the entire Lakewood neighborhood near White Rock Lake.
- Option 2 is ½ million dollars cheaper than what the LCFRT (distracting yard sign campaign) is advocating.
- Option 2 was selected by residents, businesses, and stakeholders who took the time to go to the
  public input meetings beginning back in 2016
- 70% (14 of 20) of the tables at the public meetings chose some version of the "Reverse-T" intersection (8 tables chose Option 2, 3 tables chose Option 4, and 3 tables chose Option 5)
- The natural flow shows that 70% of current morning traffic takes Gaston from Garland
- TxDOT has studied Option 1 and Option 2 and does not anticipate any additional traffic being driven onto Gaston from Garland as a result of Option 2 versus Option 1.

Please do not delay this much needed enhancement to the 3G intersection any further and allow TxDOT to continue the process that was selected by your constituents during the public input meetings.

Thank yo	Chuth I Rebush	
Signed:	Mutal & Rebush	
Address:		

We support the process (and subsequent result) surrounding the improvement to the Gaston/Garland/Grand ("3G") intersection in East Dallas. We believe that the public input process was fair, transparent, and that the result ("Option 2") is representative of the feedback provided by the public from those meetings. We further understand the following:

- Option 2 is half \$1 million cheaper than what the LCFRT (distracting yard sign campaign) is advocating for.
- Option 2 has the largest green space to enhance beautification of the gateway to our area whereas the LCFRT is advocating for smaller green space at 3G.
- Option 2 has the shortest crosswalks thus making pedestrian/cyclist navigation less dangerous while the option 1 creates "islands" in the middle of the intersection where people will be stranded during the 5 traffic light cycles.
- Option 2 has fewer traffic light cycles (3 compared to 5 with LCRFT's option 1), thus making it
  more efficient for automobiles AND safer for pedestrians. MORE traffic lights make it MORE
  complicated for everyone!
- Option 2 has less waiting time for drivers [3.1 seconds as opposed to 30.5 seconds with LCRFT's option 1 (8.1 seconds currently)]. Once more, with a 30.5 second delay (over 3 times more than what it is now!) that the LCFRT advocates, it will inevitably force traffic from Garland Road to start using Winsted as a reliever route. Thereby increasing traffic on Loving, White Rock Road, Lakeshore, and the entire Lakewood neighborhood near White Rock Lake.
- "Option 2" was selected by residents, businesses, and stakeholders who took the time to go to the public input meetings beginning back in 2016
- 70% (14 of 20) of the tables at the public meetings chose some version of the "Reverse-T" intersection (8 tables chose Option 2, 3 tables chose Option 4, and 3 tables chose Option 5)
- The natural flow shows that 70% of current morning traffic takes Gaston from Garland
- TxDOT has studied Option 1 and Option 2 and does not anticipate any additional traffic being driven onto Gaston from Garland as a result of Option 2 versus Option 1.

Please do not delay this much needed enhancement to the 3G intersection any further and allow TxDOT to continue the process that was selected by your constituents during the public input meetings.

Thank you	
Signed: Kaur (22 Ml)	
Address:	

We support the process (and subsequent result) surrounding the improvement to the Gaston/Garland/Grand ["3G") intersection in East Dallas. We believe that the public input process was fair, transparent, and that the result ("Option 2") is representative of the feedback provided by the public from those meetings. We further understand the following:

- Option 2 is half \$1 million cheaper than what the LCFRT (distracting yard sign campaign) is advocating for.
- Option 2 has the largest green space to enhance beautification of the gateway to our area whereas the LCFRT is advocating for smaller green space at 3G.
- Option 2 has the shortest crosswalks thus making pedestrian/cyclist navigation less dangerous while the option 1 creates "islands" in the middle of the intersection where people will be stranded during the 5 traffic light cycles.
- Option 2 has fewer traffic light cycles (3 compared to 5 with ECRFT's option 1), thus making it
  more efficient for automobiles AND safer for pedestrians. MORE traffic lights make it MORE
  complicated for everyone!
- Option 2 has less waiting time for drivers [3.1 seconds as opposed to 30.5 seconds with LCRFT's option 1 (8.1 seconds currently)]. Once more, with a 30.5 second delay (over 3 times more than what it is now!) that the LCFRT advocates, it will inevitably force traffic from Garland Road to start using Winsted as a reliever route. Thereby increasing traffic on Loving, White Rock Road, Lakeshore, and the entire Lakewood neighborhood near White Rock Lake.
- "Option 2" was selected by residents, businesses, and stakeholders who took the time to go to the public input meetings beginning back in 2016
- 70% (14 of 20) of the tables at the public meetings chose some version of the "Reverse-T" intersection (8 tables chose Option 2, 3 tables chose Option 4, and 3 tables chose Option 5)
- The natural flow shows that 70% of current morning traffic takes Gaston from Garland
- TxDOT has studied Option 1 and Option 2 and does not anticipate any additional traffic being driven onto Gaston from Garland as a result of Option 2 versus Option 1.

**Please do not delay this much needed enhancement to the 3G intersection any further and allow TxDOT to continue the process that was selected by your constituents during the public input meetings.** 

Thank you	
Signed:	
Address:	

We support the process (and subsequent result) surrounding the improvement to the Gaston/Garland/Grand ("3G") intersection in East Dallas. We believe that the public input process was fair, transparent, and that the result "Option 2" is representative of the feedback provided by the public from those meetings. We further understand the following:

- Option 2 has the largest green space to enhance beautification of the gateway to our area whereas the LCFRT is advocating for smaller green space at 3G.
- Option 2 has the shortest crosswalks thus making pedestrian/cyclist navigation less dangerous while the option 1 creates "islands" in the middle of the intersection where people will be stranded during the 5 traffic light cycles.
- Option 2 has fewer traffic light cycles (3 compared to 5 with LCRFT's option 1), thus making it
  more efficient for automobiles AND safer for pedestrians. MORE traffic lights make it MORE
  complicated for everyone!
- Option 2 has less waiting time for drivers [5.3 seconds as opposed to 30.5 seconds with LCRFT's option 1 (8.1 seconds currently)]. Once more, with a 30.5 second delay (over 3 times more than what it is now!) that the LCFRT advocates, it will inevitably force traffic from Garland Road to start using Winsted as a reliever route. Thereby increasing traffic on Loving, White Rock Road, Lakeshore, and the entire Lakewood neighborhood near White Rock Lake.
- Option 2 is ¼ million dollars cheaper than what the LCFRT (distracting yard sign campaign) is advocating.
- Option 2 was selected by residents, businesses, and stakeholders who took the time to go to the public input meetings beginning back in 2016
- 70% (14 of 20) of the tables at the public meetings chose some version of the "Reverse-T" intersection (8 tables chose Option 2, 3 tables chose Option 4, and 3 tables chose Option 5)
- . The natural flow shows that 70% of current morning traffic takes Gaston from Garland
- TxDOT has studied Option 1 and Option 2 and does not anticipate any additional traffic being driven onto Gaston from Garland as a result of Option 2 versus Option 1.

Please do not delay this much needed enhancement to the 3G intersection any further and allow TxDOT to continue the process that was selected by your constituents during the public input meetings.

We support the process that led to the decision that was made by the public and TxDOT through the public input process (also known as "Option 2").

Signed: Man M. Tethn.
Address:

We support the process (and subsequent result) surrounding the improvement to the Gaston/Garland/Grand ("3G") intersection in East Dallas. We believe that the public input process was fair, transparent, and that the result "Option 2" is representative of the feedback provided by the public from those meetings. We further understand the following:

- Option 2 has the largest green space to enhance beautification of the gateway to our area whereas the LCFRT is advocating for smaller green space at 3G.
- Option 2 has the shortest crosswalks thus making pedestrian/cyclist navigation less dangerous while the option 1 creates "islands" in the middle of the intersection where people will be stranded during the 5 traffic light cycles.
- Option 2 has fewer traffic light cycles (3 compared to 5 with LCRFT's option 1), thus making it
  more efficient for automobiles AND safer for pedestrians. MORE traffic lights make it MORE
  complicated for everyone!
- Option 2 has less waiting time for drivers [5.3 seconds as opposed to 30.5 seconds with LCRFT's option 1 (8.1 seconds currently)]. Once more, with a 30.5 second delay (over 3 times more than what it is now!) that the LCFRT advocates, it will inevitably force traffic from Garland Road to start using Winsted as a reliever route. Thereby increasing traffic on Loving, White Rock Road, Lakeshore, and the entire Lakewood neighborhood near White Rock Lake.
- Option 2 is ½ million dollars cheaper than what the LCFRT (distracting yard sign campaign) is advocating.
- Option 2 was selected by residents, businesses, and stakeholders who took the time to go to the public input meetings beginning back in 2016
- 70% (14 of 20) of the tables at the public meetings chose some version of the "Reverse-T" intersection (8 tables chose Option 2, 3 tables chose Option 4, and 3 tables chose Option 5)
- The natural flow shows that 70% of current morning traffic takes Gaston from Garland
- TxDOT has studied Option 1 and Option 2 and does not anticipate any additional traffic being driven onto Gaston from Garland as a result of Option 2 versus Option 1.

Please do not delay this much needed enhancement to the 3G intersection any further and allow TxDOT to continue the process that was selected by your constituents during the public input meetings.

We support the process that led to the decision that was made by the public and TxDOT through the public input process (also known as "Option 2").

Thank you

Address:

We support the process (and subsequent result) surrounding the improvement to the Gaston/Garland/Grand ("3G") intersection in East Dallas. We believe that the public input process was fair, transparent, and that the result ("Option 2") is representative of the feedback provided by the public from those meetings. We further understand the following:

- Option 2 is half \$1 million cheaper than what the LCFRT (distracting yard sign campaign) is advocating for.
- Option 2 has the largest green space to enhance beautification of the gateway to our area whereas the LCFRT is advocating for smaller green space at 3G.
- Option 2 has the shortest crosswalks thus making pedestrian/cyclist navigation less dangerous
  while the option 1 creates "islands" in the middle of the intersection where people will be
  stranded during the 5 traffic light cycles.
- Option 2 has fewer traffic light cycles (3 compared to 5 with LCRFT's option 1), thus making it
  more efficient for automobiles AND safer for pedestrians. MORE traffic lights make it MORE
  complicated for everyone!
- Option 2 has less waiting time for drivers [3.1 seconds as opposed to 30.5 seconds with LCRFT's option 1 (8.1 seconds currently)]. Once more, with a 30.5 second delay (over 3 times more than what it is now!) that the LCFRT advocates, it will inevitably force traffic from Garland Road to start using Winsted as a reliever route. Thereby increasing traffic on Loving, White Rock Road, Lakeshore, and the entire Lakewood neighborhood near White Rock Lake.
- "Option 2" was selected by residents, businesses, and stakeholders who took the time to go to the public input meetings beginning back in 2016
- 70% (14 of 20) of the tables at the public meetings chose some version of the "Reverse-T" intersection (8 tables chose Option 2, 3 tables chose Option 4, and 3 tables chose Option 5)
- The natural flow shows that 70% of current morning traffic takes Gaston from Garland
- TxDOT has studied Option 1 and Option 2 and does not anticipate any additional traffic being driven onto Gaston from Garland as a result of Option 2 versus Option 1.

Please do not delay this much needed enhancement to the 3G intersection any further and allow TxDOT to continue the process that was selected by your constituents during the public input meetings.

Thank you	
Signed: 1 Signed	
Address	

We support the process (and subsequent result) surrounding the improvement to the Gaston/Garland/Grand ("3G") intersection in East Dallas. We believe that the public input process was fair, transparent, and that the result ("Option 2") is representative of the feedback provided by the public from those meetings. We further understand the following:

- Option 2 is half \$1 million cheaper than what the LCFRT (distracting yard sign campaign) is advocating for.
- Option 2 has the largest green space to enhance beautification of the gateway to our area whereas the LCFRT is advocating for smaller green space at 3G.
- Option 2 has the shortest crosswalks thus making pedestrian/cyclist navigation less dangerous while the option 1 creates "islands" in the middle of the intersection where people will be stranded during the 5 traffic light cycles.
- Option 2 has fewer traffic light cycles (3 compared to 5 with LCRFT's option 1), thus making it
  more efficient for automobiles AND safer for pedestrians. MORE traffic lights make it MORE
  complicated for everyone!
- Option 2 has less waiting time for drivers {3.1 seconds as opposed to 30.5 seconds with LCRFT's option 1 (8.1 seconds currently)]. Once more, with a 30.5 second delay (over 3 times more than what it is now!) that the LCFRT advocates, it will inevitably force traffic from Garland Road to start using Winsted as a reliever route. Thereby increasing traffic on Loving, White Rock Road, Lakeshore, and the entire Lakewood neighborhood near White Rock Lake.
- "Option 2" was selected by residents, businesses, and stakeholders who took the time to go to the public input meetings beginning back in 2016
- 70% (14 of 20) of the tables at the public meetings chose some version of the "Reverse-T" intersection (8 tables chose Option 2, 3 tables chose Option 4, and 3 tables chose Option 5)
- The natural flow shows that 70% of current morning traffic takes Gaston from Garland
- TxDOT has studied Option 1 and Option 2 and does not anticipate any additional traffic being driven onto Gaston from Garland as a result of Option 2 versus Option 1.

Please do not delay this much needed enhancement to the 3G intersection any further and allow TxDOT to continue the process that was selected by your constituents during the public input meetings.

Thank you Signed:			
Signed: All Dario	Perez		
Address:			

We support the process (and subsequent result) surrounding the improvement to the Gaston/Garland/Grand ("3G") intersection in East Dallas. We believe that the public input process was fair, transparent, and that the result ("Option 2") is representative of the feedback provided by the public from those meetings. We further understand the following:

- Option 2 is half \$1 million cheaper than what the LCFRT (distracting yard sign campaign) is advocating for.
- Option 2 has the largest green space to enhance beautification of the gateway to our area whereas the LCFRT is advocating for smaller green space at 3G.
- Option 2 has the shortest crosswalks thus making pedestrian/cyclist navigation less dangerous
  while the option 1 creates "islands" in the middle of the intersection where people will be
  stranded during the 5 traffic light cycles.
- Option 2 has fewer traffic light cycles (3 compared to 5 with LCRFT's option 1), thus making it
  more efficient for automobiles AND safer for pedestrians. MORE traffic lights make it MORE
  complicated for everyone!
- Option 2 has less waiting time for drivers [3.1 seconds as opposed to 30.5 seconds with LCRFT's option 1 (8.1 seconds currently)]. Once more, with a 30.5 second delay (over 3 times more than what it is now!) that the LCFRT advocates, it will inevitably force traffic from Garland Road to start using Winsted as a reliever route. Thereby increasing traffic on Loving, White Rock Road, Lakeshore, and the entire Lakewood neighborhood near White Rock Lake.
- "Option 2" was selected by residents, businesses, and stakeholders who took the time to go to the public input meetings beginning back in 2016
- 70% (14 of 20) of the tables at the public meetings chose some version of the "Reverse-T" intersection (8 tables chose Option 2, 3 tables chose Option 4, and 3 tables chose Option 5)
- The natural flow shows that 70% of current morning traffic takes Gaston from Garland
- TxDOT has studied Option 1 and Option 2 and does not anticipate any additional traffic being driven onto Gaston from Garland as a result of Option 2 versus Option 1.

Please do not delay this much needed enhancement to the 3G intersection any further and allow TxDOT to continue the process that was selected by your constituents during the public input meetings.

Thank you	Α .		
Signed: Virtoc	Curry		
Address:			
_			

We support the process (and subsequent result) surrounding the improvement to the Gaston/Garland/Grand ("3G") intersection in East Dallas. We believe that the public input process was fair, transparent, and that the result ("Option 2") is representative of the feedback provided by the public from those meetings. We further understand the following:

- Option 2 is half \$1 million cheaper than what the LCFRT (distracting yard sign campaign) is advocating for.
- Option 2 has the largest green space to enhance beautification of the gateway to our area whereas the LCFRT is advocating for smaller green space at 3G.
- Option 2 has the shortest crosswalks thus making pedestrian/cyclist navigation less dangerous
  while the option 1 creates "islands" in the middle of the intersection where people will be
  stranded during the 5 traffic light cycles.
- Option 2 has fewer traffic light cycles (3 compared to 5 with LCRFT's option 1), thus making it
  more efficient for automobiles AND safer for pedestrians. MORE traffic lights make it MORE
  complicated for everyone!
- Option 2 has less waiting time for drivers [3.1 seconds as opposed to 30.5 seconds with LCRFT's option 1 (8.1 seconds currently)]. Once more, with a 30.5 second delay (over 3 times more than what it is now!) that the LCFRT advocates, it will inevitably force traffic from Garland Road to start using Winsted as a reliever route. Thereby increasing traffic on Loving, White Rock Road, Lakeshore, and the entire Lakewood neighborhood near White Rock Lake.
- "Option 2" was selected by residents, businesses, and stakeholders who took the time to go to the public input meetings beginning back in 2016
- 70% (14 of 20) of the tables at the public meetings chose some version of the "Reverse-T" intersection (8 tables chose Option 2, 3 tables chose Option 4, and 3 tables chose Option 5)
- The natural flow shows that 70% of current morning traffic takes Gaston from Garland
- TxDOT has studied Option 1 and Option 2 and does not anticipate any additional traffic being driven onto Gaston from Garland as a result of Option 2 versus Option 1.

Please do not delay this much needed enhancement to the 3G intersection any further and allow TxDOT to continue the process that was selected by your constituents during the public input meetings.

Thank you	
Signed: Xam W XaaX	
Address	

We support the process (and subsequent result) surrounding the improvement to the Gaston/Garland/Grand ("3G") intersection in East Dallas. We believe that the public input process was fair, transparent, and that the result ("Option 2") is representative of the feedback provided by the public from those meetings. We further understand the following:

- Option 2 is half \$1 million cheaper than what the LCFRT (distracting yard sign campaign) is advocating for.
- Option 2 has the largest green space to enhance beautification of the gateway to our area whereas the LCFRT is advocating for smaller green space at 3G.
- Option 2 has the shortest crosswalks thus making pedestrian/cyclist navigation less dangerous
  while the option 1 creates "islands" in the middle of the intersection where people will be
  stranded during the 5 traffic light cycles.
- Option 2 has fewer traffic light cycles (3 compared to 5 with LCRFT's option 1), thus making it
  more efficient for automobiles AND safer for pedestrians. MORE traffic lights make it MORE
  complicated for everyone!
- Option 2 has less waiting time for drivers [3.1 seconds as opposed to 30.5 seconds with LCRFT's option 1 (8.1 seconds currently)]. Once more, with a 30.5 second delay (over 3 times more than what it is now!) that the LCFRT advocates, it will inevitably force traffic from Garland Road to start using Winsted as a reliever route. Thereby increasing traffic on Loving, White Rock Road, Lakeshore, and the entire Lakewood neighborhood near White Rock Lake.
- "Option 2" was selected by residents, businesses, and stakeholders who took the time to go to the public input meetings beginning back in 2016
- 70% (14 of 20) of the tables at the public meetings chose some version of the "Reverse-T" intersection (8 tables chose Option 2, 3 tables chose Option 4, and 3 tables chose Option 5)
- The natural flow shows that 70% of current morning traffic takes Gaston from Garland
- TxDOT has studied Option 1 and Option 2 and does not anticipate any additional traffic being driven onto Gaston from Garland as a result of Option 2 versus Option 1.

Please do not delay this much needed enhancement to the 3G intersection any further and allow TxDOT to continue the process that was selected by your constituents during the public input meetings.

Thank you		
Signed:	Lingb	
Address:_		

We support the process (and subsequent result) surrounding the improvement to the Gaston/Garland/Grand ["3G") intersection in East Dallas. We believe that the public input process was fair, transparent, and that the result ("Option 2") is representative of the feedback provided by the public from those meetings. We further understand the following:

- Option 2 is half \$1 million cheaper than what the LCFRT (distracting yard sign campaign) is advocating for.
- Option 2 has the largest green space to enhance beautification of the gateway to our area whereas the LCFRT is advocating for smaller green space at 3G.
- Option 2 has the shortest crosswalks thus making pedestrian/cyclist navigation less dangerous
  while the option 1 creates "islands" in the middle of the intersection where people will be
  stranded during the 5 traffic light cycles.
- Option 2 has fewer traffic light cycles {3 compared to 5 with LCRFT's option 1}, thus making it
  more efficient for automobiles AND safer for pedestrians. MORE traffic lights make it MORE
  complicated for everyone!
- Option 2 has less waiting time for drivers [3.1 seconds as opposed to 30.5 seconds with LCRFT's option 1 (8.1 seconds currently)]. Once more, with a 30.5 second delay (over 3 times more than what it is now!) that the LCFRT advocates, it will inevitably force traffic from Garland Road to start using Winsted as a reliever route. Thereby increasing traffic on Loving, White Rock Road, Lakeshore, and the entire Lakewood neighborhood near White Rock Lake.
- "Option 2" was selected by residents, businesses, and stakeholders who took the time to go to the public input meetings beginning back in 2016
- 70% (14 of 20) of the tables at the public meetings chose some version of the "Reverse-T" intersection (8 tables chose Option 2, 3 tables chose Option 4, and 3 tables chose Option 5)
- The natural flow shows that 70% of current morning traffic takes Gastor from Garland
- TxDOT has studied Option 1 and Option 2 and does not anticipate any additional traffic being driven onto Gaston from Garland as a result of Option 2 versus Option 1.

Please do not delay this much needed enhancement to the 3G intersection any further and allow TxDOT to continue the process that was selected by your constituents during the public input meetings.

Thank you	
Signed:	·
Address:	Zip;

We support the process (and subsequent result) surrounding the improvement to the Gaston/Garland/Grand ("3G") intersection in East Dailas. We believe that the public input process was fair, transparent, and that the result "Option 2" is representative of the feedback provided by the public from those meetings. We further understand the following:

- Option 2 has the largest green space to enhance beautification of the gateway to our area whereas the LCFRT is advocating for smaller green space at 3G.
- Option 2 has the shortest crosswalks thus making pedestrian/cyclist navigation less dangerous while the option 1 creates "islands" in the middle of the intersection where people will be stranded during the 5 traffic light cycles.
- Option 2 has fewer traffic light cycles (3 compared to 5 with LCRFT's option 1), thus making it
  more efficient for automobiles AND safer for pedestrians. MORE traffic lights make it MORE
  complicated for everyone!
- Option 2 has less waiting time for drivers [5.3 seconds as opposed to 30.5 seconds with LCRFT's option 1 (8.1 seconds currently)]. Once more, with a 30.5 second delay (over 3 times more than what it is now!) that the LCFRT advocates, it will inevitably force traffic from Garland Road to start using Winsted as a reliever route. Thereby increasing traffic on Loving, White Rock Road, Lakeshore, and the entire Lakewood neighborhood near White Rock Lake.
- Option 2 is  $\mathcal{Y}_t$  million dollars cheaper than what the LCFRT (distracting yard sign campaign) is advocating.
- Option 2 was selected by residents, businesses, and stakeholders who took the time to go to the public input meetings beginning back in 2016
- 70% (14 of 20) of the tables at the public meetings chose some version of the "Reverse-T" intersection (8 tables chose Option 2, 3 tables chose Option 4, and 3 tables chose Option 5)
- The natural flow shows that 70% of current morning traffic takes Gaston from Garland
- TxDOT has studied Option 1 and Option 2 and does not anticipate any additional traffic being driven onto Gaston from Garland as a result of Option 2 versus Option 1.

Please do not delay this much needed enhancement to the 3G intersection any further and allow TxDOT to continue the process that was selected by your constituents during the public input meetings.

We support the process that led to the decision that was made by the public and TxDOT through the public input process (also known as "Option 2").

Thank you		.1	1			
Signed:	Th	Main	Th			
Address:						
				_	75	

1 1

We support the process (and subsequent result) surrounding the improvement to the Gaston/Garland/Grand ("3G") intersection in East Dallas. We believe that the public input process was fair, transparent, and that the result "Option 2" is representative of the feedback provided by the public from those meetings. We further understand the following:

- Option 2 has the largest green space to enhance beautification of the gateway to our area whereas the LCFRT is advocating for smaller green space at 3G.
- Option 2 has the shortest crosswalks thus making pedestrian/cyclist navigation less dangerous
  while the option 1 creates "islands" in the middle of the intersection where people will be
  stranded during the 5 traffic light cycles.
- Option 2 has fewer traffic light cycles (3 compared to 5 with LCRFT's option 1), thus making it
  more efficient for automobiles AND safer for pedestrians. MORE traffic lights make it MORE
  complicated for everyone!
- Option 2 has less waiting time for drivers [5.3 seconds as opposed to 30.5 seconds with LCRFT's option 1 (8.1 seconds currently)]. Once more, with a 30.5 second delay (over 3 times more than what it is now!) that the LCFRT advocates, it will inevitably force traffic from Garland Road to start using Winsted as a reliever route. Thereby increasing traffic on Loving, White Rock Road, Lakeshore, and the entire Lakewood neighborhood near White Rock Lake.
- Option 2 is ½ million dollars cheaper than what the LCFRT (distracting yard sign campaign) is advocating.
- Option 2 was selected by residents, businesses, and stakeholders who took the time to go to the public input meetings beginning back in 2016
- 70% (14 of 20) of the tables at the public meetings chose some version of the "Reverse-T" intersection (8 tables chose Option 2, 3 tables chose Option 4, and 3 tables chose Option 5)
- The natural flow shows that 70% of current morning traffic takes Gaston from Garland
- TxDOT has studied Option 1 and Option 2 and does not anticipate any additional traffic being driven onto Gaston from Garland as a result of Option 2 versus Option 1.

Please do not delay this much needed enhancement to the 3G intersection any further and allow TxDOT to continue the process that was selected by your constituents during the public input meetings.

Thank you	0 10		
Signed: (MUM)	Kowler)		
Address			
, ladi es.			

We support the process (and subsequent result) surrounding the improvement to the Gaston/Garland/Grand ("3G") intersection in East Dallas. We believe that the public input process was fair, transparent, and that the result "Option 2" is representative of the feedback provided by the public from those meetings. We further understand the following:

- Option 2 has the largest green space to enhance beautification of the gateway to our area whereas the LCFRT is advocating for smaller green space at 3G.
- Option 2 has the shortest crosswalks thus making pedestrian/cyclist navigation less dangerous
  while the option 1 creates "islands" in the middle of the intersection where people will be
  stranded during the 5 traffic light cycles.
- Option 2 has fewer traffic light cycles (3 compared to 5 with LCRFT's option 1), thus making it
  more efficient for automobiles AND safer for pedestrians. MORE traffic lights make it MORE
  complicated for everyone!.
- Option 2 has less waiting time for drivers [5.3 seconds as opposed to 30.5 seconds with LCRFT's option 1 (8.1 seconds currently)]. Once more, with a 30.5 second delay (over 3 times more than what it is now!) that the LCFRT advocates, it will inevitably force traffic from Garland Road to start using Winsted as a reliever route. Thereby increasing traffic on Loving, White Rock Road, Lakeshore, and the entire Lakewood neighborhood near White Rock Lake.
- Option 2 is ½ million dollars cheaper than what the LCFRT (distracting yard sign campaign) is advocating.
- Option 2 was selected by residents, businesses, and stakeholders who took the time to go to the public input meetings beginning back in 2016
- 70% (14 of 20) of the tables at the public meetings chose some version of the "Reverse-T" intersection (8 tables chose Option 2, 3 tables chose Option 4, and 3 tables chose Option 5)
- The natural flow shows that 70% of current morning traffic takes Gaston from Garland
- TxDOT has studied Option 1 and Option 2 and does not anticipate any additional traffic being driven onto Gaston from Garland as a result of Option 2 versus Option 1.

Please do not delay this much needed enhancement to the 3G intersection any further and allow TxDOT to continue the process that was selected by your constituents during the public input meetings.

We support the process that led to the de public input process (also known as "Option	on 2").	
Thank you Will Mark	- Ferguson pa	Shritiative
Signed: UMU WATER		
Address	Zip:	-
	Physical Address	*

Dear TxDOT,

My name is \_\_\_\_\_\_ and I am a local resident impacted by the decisions made relating to the Gaston/Garland/Grand intersection. I am writing you today to let you know my opinion on the proposed changes at the Garland/Gaston/Grand ("3G") intersection. We would like to inform you of our support of the process (and subsequent result) surrounding the improvement to the 3G intersection. We believe that the public input process was fair, transparent, and that the result ("Option 2") is representative of the feedback provided by the public from those meetings. We further understand the following:

#### There were 4 public input meetings dating back to May 2016

- These meetings were advertised through direct mail campaigns to nearby residents, posted on social media, neighborhood association pages, and covered by the Lakewood Advocate
- We feel that adequate notice/coverage was provided by the various groups involved
- "Option 2" was selected by residents who took the time to go to the public input meetings beginning back in 2016
  - o 70% (14 of 20) of the tables chose some version of the "Reverse-T" intersection (8 tables chose Option 2, 3 tables chose Option 4, and 3 tables chose Option 5)
  - 25% (5 of 20) of the tables voted for Option 1
  - "Option 1" was among the 5 options presented the first time, but was not selected

#### Option 1 would increase the wait time at 3G by 3-4x over Option 2

- This will result in people cutting down side streets and overfilling neighborhood streets that were not intended to support the level of traffic
- 70% of the morning traffic currently takes Gaston from Garland
  - TxDOT has studied Option 1 and Option 2 and does not anticipate any additional traffic being driven onto Gaston from Garland as a result of Option 2 versus Option 1

### We support the decision that has been made by the public and TxDOT through the public input process, which is "Option 2".

Please do not delay this much needed enhancement to the 3G intersection any further and continue the process that was selected by local residents during the public input meetings.

Thank you,

Email to TxDOT: Lani.Marshall@txdot.gov

Dear TxDOT,

My name is <u>Jolio Bentled</u> and I am a local resident impacted by the decisions made relating to the Gaston/Garland/Grand intersection. I am writing you today to let you know my opinion on the proposed changes at the Garland/Gaston/Grand ("3G") intersection. We would like to inform you of our support of the process (and subsequent result) surrounding the improvement to the 3G intersection. We believe that the public input process was fair, transparent, and that the result ("Option 2") is representative of the feedback provided by the public from those meetings. We further understand the following:

- There were 4 public input meetings dating back to May 2016
  - These meetings were advertised through direct mail campaigns to nearby residents, posted on social media, neighborhood association pages, and covered by the Lakewood Advocate
  - We feel that adequate notice/caverage was provided by the various groups involved
- "Option 2" was selected by residents who took the time to go to the public input meetings beginning back in 2016
  - o 70% (14 of 20) of the tables chose some version of the "Reverse-T" intersection (8 tables chose Option 2, 3 tables chose Option 4, and 3 tables chose Option 5)
  - 25% (5 of 20) of the tables voted for Option 1
  - "Option 1" was among the 5 options presented the first time, but was not selected
- Option 1 would increase the wait time at 3G by 3-4x over Option 2
  - This will result in people cutting down side streets and overfilling neighborhood streets that were not intended to support the level of traffic
- 70% of the morning traffic currently takes Gaston from Garland
  - TxDOT has studied Option 1 and Option 2 and does not anticipate any additional traffic being driven onto Gaston from Garland as a result of Option 2 versus Option 1

We support the decision that has been made by the public and TxDOT through the public input process, which is "Option 2".

Please do not delay this much needed enhancement to the 3G intersection any further and continue the process that was selected by local residents during the public input meetings.

Thank you,

Email to TxDOT: Lani.Marshall@txdot.gov

Dear TxDOT,

My name is <u>Douglas</u> <u>E Bentley</u> and I am a local resident impacted by the decisions made relating to the Gaston/Garland/Grand intersection. I am writing you today to let you know my opinion on the proposed changes at the Garland/Gaston/Grand ("3G") intersection. We would like to inform you of our support of the process (and subsequent result) surrounding the improvement to the 3G intersection. We believe that the public input process was fair, transparent, and that the result ("Option 2") is representative of the feedback provided by the public from those meetings. We further understand the following:

- There were 4 public input meetings dating back to May 2016
  - These meetings were odvertised through direct mail campaigns to nearby residents, posted on social media, neighborhood association pages, and covered by the Lakewood Advocate
  - We feel that adequote notice/coverage was provided by the various groups involved
- "Option 2" was selected by residents who took the time to go to the public input meetings beginning back in 2016
  - 70% (14 of 20) of the tables chose some version of the "Reverse-T" intersection (8 tables chose Option 2, 3 tables chose Option 4, and 3 tables chose Option 5)
  - 25% (5 of 20) of the tables voted for Option 1
  - "Option 1" was among the 5 options presented the first time, but was not selected
- Option 1 would increase the wait time at 3G by 3-4x over Option 2
  - This will result in people cutting down side streets and averfilling neighborhood streets that were not intended to support the level of traffic
- 70% of the morning traffic currently takes Gaston from Garland
  - TxDOT has studied Option 1 and Option 2 and does not anticipate any additional traffic being driven onto Goston from Garlond as a result of Option 2 versus Option 1

We support the decision that has been made by the public and TxDOT through the public input process, which is "Option 2".

Please do not delay this much needed enhancement to the 3G intersection any further and continue the process that was selected by local residents during the public input meetings.

Thank you,

Email to TxDOT: Lani.Marshall@txdot.gov

Mail to TxDOT: TxDOT Dallas District Office - 4777 Fact Highway 80, Mesquite Toyas 75150

Douglas Bentley

new E. Both II

Dear TxDOT,

My name is \_\_\_\_\_\_\_ and I am a local resident impacted by the decisions made relating to the Gaston/Garland/Grand intersection. I am writing you today to let you know my opinion on the proposed changes at the Garland/Gaston/Grand ("3G") intersection. We would like to inform you of our support of the process (and subsequent result) surrounding the improvement to the 3G intersection. We believe that the public input process was fair, transparent, and that the result ("Option 2") is representative of the feedback provided by the public from those meetings. We further understand the following:

#### • There were 4 public input meetings dating back to May 2016

- These meetings were advertised through direct mail campaigns to nearby residents, posted on social media, neighborhood association pages, and covered by the Lakewood Advocate
- We feel that adequate notice/coverage was provided by the various groups involved

#### "Option 2" was selected by residents who took the time to go to the public input meetings beginning back in 2016

- o 70% (14 of 20) of the tables chose some version of the "Reverse-T" Intersection (8 tables chose Option 2, 3 tables chose Option 4, and 3 tables chose Option 5)
- o 25% (5 of 20) of the tables voted for Option 1
- "Option 1" was among the 5 options presented the first time, but was not selected

#### Option 1 would increase the wait time at 3G by 3-4x over Option 2

 This will result in people cutting down side streets and overfilling neighborhood streets that were not intended to support the level of traffic

#### 70% of the morning traffic currently takes Gaston from Garland

 TxDOT has studied Option 1 and Option 2 and does not anticipate any additional traffic being driven onto Gaston from Garland as a result of Option 2 versus Option 1

### We support the decision that has been made by the public and TxDOT through the public input process, which is "Option 2".

Please do not delay this much needed enhancement to the 3G intersection any further and continue the process that was selected by local residents during the public input meetings.

Thank you,

Email to TxDOT: Lani.Marshall@txdot.gov



Dear TxDOT,

My name is \_\_\_\_\_\_and I am a local resident impacted by the decisions made relating to the Gaston/Garland/Grand intersection. I am writing you today to let you know my opinion on the proposed changes at the Garland/Gaston/Grand ("3G") intersection. We would like to inform you of our support of the process (and subsequent result) surrounding the improvement to the 3G intersection. We believe that the public input process was fair, transparent, and that the result ("Option 2") is representative of the feedback provided by the public from those meetings. We further understand the following:

#### There were 4 public input meetings dating back to May 2016

- These meetings were advertised through direct mail campaigns to nearby residents, posted on social media, neighborhood association pages, and covered by the Lakewood Advocate
- We feel that adequate notice/coverage was provided by the various groups involved

#### "Option 2" was selected by residents who took the time to go to the public input meetings beginning back in 2016

- o 70% (14 of 20) of the tables chose some version of the "Reverse-T" intersection (8 tables chose Option 2, 3 tables chose Option 4, and 3 tables chose Option 5)
- o 25% (5 of 20) of the tables voted for Option 1
- o "Option 1" was among the 5 options presented the first time, but was not selected

#### Option 1 would increase the wait time at 3G by 3-4x over Option 2

 This will result in people cutting down side streets and overfilling neighborhood streets that were not intended to support the level af traffic

#### 70% of the morning traffic currently takes Gaston from Garland

 TxDOT has studied Option 1 and Option 2 and does not anticipate any additional traffic being driven onto Gaston from Garland as a result of Option 2 versus Option 1

### We support the decision that has been made by the public and TxDOT through the public input process, which is "Option 2".

Please do not delay this much needed enhancement to the 3G intersection any further and continue the process that was selected by local residents during the public input meetings.

Thank you,

Email to TxDOT: Lani.Marshall@txdot.gov

Dear TxDOT,

My name is \_\_\_\_\_\_ and | am a local resident impacted by the decisions made relating to the Gaston/Garland/Grand intersection. I am writing you today to let you know my opinion on the proposed changes at the Garland/Gaston/Grand ("3G") intersection. We would like to inform you of our support of the process (and subsequent result) surrounding the improvement to the 3G intersection. We believe that the public input process was fair, transparent, and that the result ("Option 2") is representative of the feedback provided by the public from those meetings. We further understand the following:

#### There were 4 public input meetings dating back to May 2016

- These meetings were advertised through direct mail campaigns to nearby residents, posted on social media, neighborhood association pages, and covered by the Lakewood Advocate
- We feel that adequate notice/coverage was provided by the various groups involved

### • "Option 2" was selected by residents who took the time to go to the public input meetings beginning back in 2016

- 70% (14 of 20) of the tables chose some version of the "Reverse-T" intersection (8 tables chose Option 2, 3 tables chose Option 4, and 3 tables chose Option 5)
- o 25% (5 of 20) of the tables voted for Option 1
- "Option 1" was among the 5 options presented the first time, but was not selected

#### Option 1 would increase the wait time at 3G by 3-4x over Option 2

 This will result in people cutting down side streets and overfilling neighborhood streets that were not intended to support the level of traffic

#### • 70% of the morning traffic currently takes Gaston from Garland

 TxDOT has studied Option 1 and Option 2 and does not anticipate any additional traffic being driven onto Gaston from Garland as a result of Option 2 versus Option 1

### We support the decision that has been made by the public and TxDOT through the public input process, which is "Option 2".

Please do not delay this much needed enhancement to the 3G intersection any further and continue the process that was selected by local residents during the public input meetings.

Thank you,

Email to TxDOT: Lani.Marshall@txdot.gov

Dear TxDOT,

My name is <u>Joshka Gerfelds</u> and I am a local resident impacted by the decisions made relating to the Gaston/Garland/Grand intersection. I am writing you today to let you know my opinion on the proposed changes at the Garland/Gaston/Grand ("3G") intersection. We would like to inform you of our support of the process (and subsequent result) surrounding the improvement to the 3G intersection. We believe that the public input process was fair, transparent, and that the result ("Option 2") is representative of the feedback provided by the public from those meetings. We further understand the following:

#### There were 4 public input meetings dating back to May 2016

- These meetings were advertised through direct mail compaigns to nearby residents, posted on social media, neighborhoad association pages, and covered by the Lakewood Advocate
- We feel that adequate notice/coverage was provided by the various groups involved

#### "Option 2" was selected by residents who took the time to go to the public input meetings beginning back in 2016

- 70% (14 of 20) of the tables chose some version of the "Reverse-T" intersection (8 tables chose Option 2, 3 tables chase Option 4, and 3 tables chose Option 5)
- o 25% (5 of 20) of the tables voted far Option 1
- "Option 1" was among the 5 options presented the first time, but was not selected

#### Option 1 would increase the wait time at 3G by 3-4x over Option 2

 This will result in people cutting down side streets and overfilling neighborhood streets that were not intended to support the level of traffic

#### 70% of the morning traffic currently takes Gaston from Garland

 TxDOT has studied Option 1 and Option 2 and does not onticipate ony additional traffic being driven onto Gaston from Garland as a result of Option 2 versus Option 1

### We support the decision that has been made by the public and TxDOT through the public input process, which is "Option 2".

Please do not delay this much needed enhancement to the 3G intersection any further and continue the process that was selected by local residents during the public input meetings.

Thank you,

Email to TxDOT: Lani.Marshall@txdot.gov

Dear TxDOT,

My name is <u>DEMISE</u> <u>DAVIS</u> and I am a local resident impacted by the decisions made relating to the Gaston/Garland/Grand intersection. I am writing you today to let you know my opinion on the proposed changes at the Garland/Gaston/Grand ("3G") intersection. We would like to inform you of our support of the process (and subsequent result) surrounding the improvement to the 3G intersection. We believe that the public input process was fair, transparent, and that the result ("Option 2") is representative of the feedback provided by the public from those meetings. We further understand the following:

#### There were 4 public input meetings dating back to May 2016

- These meetings were advertised through direct mail campaigns to nearby residents, posted on social media, neighborhood association pages, and covered by the Lakewood Advocate
- We feel that adequate notice/coverage was provided by the various groups involved

### • "Option 2" was selected by residents who took the time to go to the public input meetings beginning back in 2016

- o 70% (14 of 20) of the tables chose some version of the "Reverse-T" intersection (8 tables chose Option 2, 3 tables chose Option 4, and 3 tables chose Option 5)
- o 25% (5 of 20) of the tables voted for Option 1
- "Option 1" was among the 5 options presented the first time, but was not selected

#### Option 1 would increase the wait time at 3G by 3-4x over Option 2

 This will result in people cutting down side streets and overfilling neighborhood streets that were not intended to support the level of traffic

#### 70% of the morning traffic currently takes Gaston from Garland

 TxDOT has studied Option 1 and Option 2 and does not anticipate any additional traffic being driven onto Gaston from Garland as a result of Option 2 versus Option 1

### We support the decision that has been made by the public and TxDOT through the public input process, which is "Option 2".

Please do not delay this much needed enhancement to the 3G intersection any further and continue the process that was selected by local residents during the public input meetings.

Thank you,

Email to TxDOT: Lani.Marshall@txdot.gov

Dear	TxDOT,
DCu.	1,0001,

My name is \_\_\_\_\_\_\_ and I am a local resident impacted by the decisions made relating to the Gaston/Garland/Grand intersection. I am writing you today to let you know my opinion on the proposed changes at the Garland/Gaston/Grand ("3G") intersection. We would like to inform you of our support of the process (and subsequent result) surrounding the improvement to the 3G intersection. We believe that the public input process was fair, transparent, and that the result ("Option 2") is representative of the feedback provided by the public from those meetings. We further understand the following:

#### There were 4 public input meetings dating back to May 2016

- o These meetings were advertised through direct mail campaigns to nearby residents, posted on social media, neighborhood association pages, and covered by the Lakewood Advocate
- We feel that adequate notice/coverage was provided by the various groups involved

### • "Option 2" was selected by residents who took the time to go to the public input meetings beginning back in 2016

- o 70% (14 of 20) of the tables chose some version of the "Reverse-T" intersection (8 tables chose Option 2, 3 tables chose Option 4, and 3 tables chose Option 5)
- o 25% (5 of 20) of the tables voted for Option 1
- o "Option 1" was among the 5 options presented the first time, but was not selected

#### Option 1 would increase the wait time at 3G by 3-4x over Option 2

 This will result in people cutting down side streets and overfilling neighborhood streets that were not intended to support the level of traffic

#### 70% of the morning traffic currently takes Gaston from Garland

 TxDOT has studied Option 1 and Option 2 and does not anticipate any additional traffic being driven onto Gaston from Garland as a result of Option 2 versus Option 1

### We support the decision that has been made by the public and TxDOT through the public input process, which is "Option 2".

Please do not delay this much needed enhancement to the 3G intersection any further and continue the process that was selected by local residents during the public input meetings.

Thank you,

Email to TxDOT: Lani.Marshall@txdot.gov

Dear TxDOT,

My name is \_\_\_\_\_\_\_\_ and I am a local resident impacted by the decisions made relating to the Gaston/Garland/Grand intersection. I am writing you today to let you know my opinion on the proposed changes at the Garland/Gaston/Grand ("3G") intersection. We would like to inform you of our support of the process (and subsequent result) surrounding the improvement to the 3G intersection. We believe that the public input process was fair, transparent, and that the result ("Option 2") is representative of the feedback provided by the public from those meetings. We further understand the following:

#### • There were 4 public input meetings dating back to May 2016

- These meetings were advertised through direct mail campaigns to nearby residents, posted on social media, neighborhood association pages, and covered by the Lakewood Advocate
- We feel that adequate notice/coverage was provided by the various groups involved

### • "Option 2" was selected by residents who took the time to go to the public input meetings beginning back in 2016

- o 70% (14 of 20) of the tables chose some version of the "Reverse-T" intersection (8 tables chose Option 2, 3 tables chose Option 4, and 3 tables chose Option 5)
- o 25% (5 of 20) of the tables voted for Option 1
- o "Option 1" was among the 5 options presented the first time, but was not selected

#### Option 1 would increase the wait time at 3G by 3-4x over Option 2

 This will result in people cutting down side streets and overfilling neighborhood streets that were not intended to support the level of traffic

#### 70% of the morning traffic currently takes Gaston from Garland

 TxDOT has studied Option 1 and Option 2 and does not anticipate any additional traffic being driven onto Gaston from Garland as a result of Option 2 versus Option 1

### We support the decision that has been made by the public and TxDOT through the public input process, which is "Option 2".

Please do not delay this much needed enhancement to the 3G intersection any further and continue the process that was selected by local residents during the public input meetings.

Thank you,

Email to TxDOT: Lani.Marshall@txdot.gov

Dear TxDOT.

My name is \_\_\_\_\_\_\_ and I am a local resident impacted by the decisions made relating to the Gaston/Garland/Grand intersection. I am writing you today to let you know my opinion on the proposed changes at the Garland/Gaston/Grand ("3G") intersection. We would like to inform you of our support of the process (and subsequent result) surrounding the improvement to the 3G intersection. We believe that the public input process was fair, transparent, and that the result ("Option 2") is representative of the feedback provided by the public from those meetings. We further understand the following:

# • There were 4 public input meetings dating back to May 2016

- o These meetings were advertised through direct mail campaigns to nearby residents, posted on social media, neighborhood association pages, and covered by the Lakewood Advocate
- o We feel that adequate notice/coverage was provided by the various groups involved

# • "Option 2" was selected by residents who took the time to go to the public input meetings beginning back in 2016

- o 70% (14 of 20) of the tables chose some version of the "Reverse-T" intersection (8 tables chose Option 2, 3 tables chose Option 4, and 3 tables chose Option 5)
- o 25% (5 of 20) of the tables voted for Option 1
- o "Option 1" was among the 5 options presented the first time, but was not selected

# Option 1 would increase the wait time at 3G by 3-4x over Option 2

o This will result in people cutting down side streets and overfilling neighborhood streets that were not intended to support the level of traffic

# 70% of the morning traffic currently takes Gaston from Garland

 TxDOT has studied Option 1 and Option 2 and does not anticipate any additional traffic being driven onto Gaston from Garland as a result of Option 2 versus Option 1

# We support the decision that has been made by the public and TxDOT through the public input process, which is "Option 2".

Please do not delay this much needed enhancement to the 3G intersection any further and continue the process that was selected by local residents during the public input meetings.

Thank you,

Email to TxDOT: Lani.Marshall@txdot.gov

Dear TxDOT,

My name is \_\_\_\_\_\_ and I am a local resident impacted by the decisions made relating to the Gaston/Garland/Grand intersection. I am writing you today to let you know my opinion on the proposed changes at the Garland/Gaston/Grand ("3G") intersection. We would like to inform you of our support of the process (and subsequent result) surrounding the improvement to the 3G intersection. We believe that the public input process was fair, transparent, and that the result ("Option 2") is representative of the feedback provided by the public from those meetings. We further understand the following:

#### • There were 4 public input meetings dating back to May 2016

- These meetings were advertised through direct mail campaigns to nearby residents, posted on social media, neighborhood association pages, and covered by the Lakewood Advocate
- We feel that adequate notice/coverage was provided by the various groups involved

# • "Option 2" was selected by residents who took the time to go to the public input meetings beginning back in 2016

- o 70% (14 of 20) of the tables chose some version of the "Reverse-T" intersection (8 tables chose Option 2, 3 tables chose Option 4, and 3 tables chose Option 5)
- o 25% (5 of 20) of the tables voted for Option 1
- "Option 1" was among the 5 options presented the first time, but was not selected

#### Option 1 would increase the wait time at 3G by 3-4x over Option 2

 This will result in people cutting down side streets and overfilling neighborhood streets that were not intended to support the level of traffic

# 70% of the morning traffic currently takes Gaston from Garland

o TxDOT has studied Option 1 and Option 2 and does not anticipate any additional traffic being driven onto Gaston from Garland as a result of Option 2 versus Option 1

# We support the decision that has been made by the public and TxDOT through the public input process, which is "Option 2".

Please do not delay this much needed enhancement to the 3G intersection any further and continue the process that was selected by local residents during the public input meetings.

Thank you.

Email to TxDOT: Lani.Marshall@txdot.gov

ya K. Robles

Dear TxDOT,

My name is \_\_\_\_\_ and I am a local resident impacted by the decisions made relating to the Gaston/Garland/Grand intersection. I am writing you today to let you know my opinion on the proposed changes at the Garland/Gaston/Grand ("3G") intersection. We would like to inform you of our support of the process (and subsequent result) surrounding the improvement to the 3G intersection. We believe that the public input process was fair, transparent, and that the result ("Option 2") is representative of the feedback provided by the public from those meetings. We further understand the following:

- There were 4 public input meetings dating back to May 2016
  - These meetings were advertised through direct mail campaigns to nearby residents, pasted on social media, neighborhood association pages, and covered by the Lakewood Advocate
  - We feel that adequate notice/coverage was provided by the various groups involved
- "Option 2" was selected by residents who took the time to go to the public input meetings beginning back in 2016
  - 70% (14 of 20) of the tables chose some version of the "Reverse-T" intersection (8 tables chose Option 2, 3 tables chose Option 4, and 3 tables chose Option 5)
  - o 25% (5 of 20) of the tables voted for Option 1
  - "Option 1" was among the 5 options presented the first time, but was not selected
- Option 1 would increase the wait time at 3G by 3-4x over Option 2
  - This will result in people cutting down side streets and overfilling neighborhood streets that were not intended to support the level of traffic
- 70% of the morning traffic currently takes Gaston from Garland
  - TxDOT has studied Option 1 and Option 2 and does not anticipate any additional traffic being driven onto Gaston from Gorland as a result of Option 2 versus Option 1

We support the decision that has been made by the public and TxDOT through the public input process, which is "Option 2".

Please do not delay this much needed enhancement to the 3G intersection any further and continue the process that was selected by local residents during the public input meetings.

Thank you,

Email to TxDOT: Lani.Marshall@txdot.gov

Dear TxDOT,

My name is Shannon Montgomery and I am a local resident at 2022 Crest Ridge Drive, Dallas, Texas 75228 and am impacted by the decisions made relating to the Gaston/Garland/Grand intersection. I am writing you today to let you know my opinion on the proposed changes at the Garland/Gaston/Grand ("3G") intersection. We would like to inform you of our support of the process (and subsequent result) surrounding the improvement to the 3G intersection. We believe that the public input process was fair, transparent, and that the result ("Option 2") is representative of the feedback provided by the public from those meetings. We further understand the following:

- There were 4 public input meetings dating back to May 2016
  - o These meetings were advertised through direct mail campaigns to nearby residents, posted on social media, neighborhood association pages, and covered by the Lakewood Advocate
  - We feel that adequate notice/coverage was provided by the various groups involved
- "Option 2" was selected by residents who took the time to go to the public input meetings beginning back in 2016
  - o 70% (14 of 20) of the tables chose some version of the "Reverse-T" intersection (8 tables chose Option 2, 3 tables chose Option 4, and 3 tables chose Option 5)
  - o 25% (5 of 20) of the tables voted for Option 1
  - o "Option 1" was among the 5 options presented the first time, but was not selected
- Option 1 would increase the wait time at 3G by 3-4x over Option 2
  - This will result in people cutting down side streets and overfilling neighborhood streets that were not intended to support the level of traffic
- 70% of the morning traffic currently takes Gaston from Garland
  - TxDOT has studied Option 1 and Option 2 and does not anticipate any additional traffic being driven onto Gaston from Garland as a result of Option 2 versus Option 1

We support the decision that has been made by the public and TxDOT through the public input process, which is "Option 2".

Please do not delay this much needed enhancement to the 3G intersection any further and continue the process that was selected by local residents during the public input meetings.

Thank you,

marmon wontgomery

Email to TxDOT: Lani.Marshall@txdot.gov

Mail to TxDOT: TxDOT Dallas District Office - 4777 East Highway 80, Mesquite, Texas 75150

M. Mout

Dear TxDOT,

My name is Ken Montgomery and I am a local resident at 2022 Crest Ridge Drive, Dallas, Texas 75228 and am impacted by the decisions made relating to the Gaston/Garland/Grand intersection. I am writing you today to let you know my opinion on the proposed changes at the Garland/Gaston/Grand ("3G") intersection. We would like to inform you of our support of the process (and subsequent result) surrounding the improvement to the 3G intersection. We believe that the public input process was fair, transparent, and that the result ("Option 2") is representative of the feedback provided by the public from those meetings. We further understand the following:

- There were 4 public input meetings dating back to May 2016
  - These meetings were advertised through direct mail campaigns to nearby residents, posted on social media, neighborhood association pages, and covered by the Lakewood Advocate
  - We feel that adequate notice/coverage was provided by the various groups involved
- "Option 2" was selected by residents who took the time to go to the public input meetings beginning back in 2016
  - 70% (14 of 20) of the tables chose some version of the "Reverse-T" intersection (8 tables chose Option 2, 3 tables chose Option 4, and 3 tables chose Option 5)
  - o 25% (5 of 20) of the tables voted for Option 1
  - o "Option 1" was among the 5 options presented the first time, but was not selected
- Option 1 would increase the wait time at 3G by 3-4x over Option 2
  - This will result in people cutting down side streets and overfilling neighborhood streets that were not intended to support the level of traffic
- 70% of the morning traffic currently takes Gaston from Garland
  - o TxDOT has studied Option 1 and Option 2 and does not anticipate any additional traffic being driven onto Gaston from Garland as a result of Option 2 versus Option 1

We support the decision that has been made by the public and TxDOT through the public input process, which is "Option 2".

Please do not delay this much needed enhancement to the 3G intersection any further and continue the process that was selected by local residents during the public input meetings.

Thank you,

Ken Montgomery

Email to TxDOT: Lani.Marshall@txdot.gov

# GARLAND/GASTON/GRAND ("3G") INTERSECTION Support of TxDot Preffered Option 2

#### Dear < ELECTED OFFICIAL'S NAME>,

We support the process (and subsequent result) surrounding the improvement to the Gaston/Garland/Grand ("3G") intersection in East Dallas. We believe that the public input process was fair, transparent, and that the result ("Option 2") is representative of the feedback provided by the public from those meetings. We further understand the following:

- There were 4 public input meetings dating back to May 2016
  - These meetings were advertised through direct mail campaigns to nearby residents, posted on social media, neighborhood association pages, and covered by the Lakewood Advocate
  - We feel that adequate notice/coverage was provided by the various groups involved
- "Option 2" was selected by residents, businesses, and stakeholders who took the time to go to the public input meetings beginning back in 2016
  - 70% (14 of 20) of the tables chose some version of the "Reverse-T" intersection (8 tables chose Option 2, 3 tables chose Option 4, and 3 tables chose Option 5)
  - o 25% (5 of 20) of the tables voted for Option 1
  - o "Option 1" was among the 5 options presented the first time, but was not selected
- Option 1 would increase the wait time at 3G by 3-4x over Option 2
  - This will result in people cutting down side streets and overfilling neighborhood streets that were not intended to support the level of traffic
- · 70% of the morning traffic currently takes Gaston from Garland
  - TxDOT has studied Option 1 and Option 2 and does not anticipate any additional traffic being driven onto Gaston from Garland as a result of Option 2 versus Option 1

We support the process that led to the decision that was made by the public and TxDOT with the "Preferred Option," also known as "Option 2".

Please do not delay this much needed enhancement to the 3G intersection any further and allow TxDOT to continue the process that was selected by your constituents during the public input meetings.

tare (Alger Park-Ash Creek)

Thank you.

The individuals and organizations referenced on the following page.



Proposed Intersection Improvement
State Highway (SH) 78 (Garland Road/East Grand Avenue) at Gaston Avenue

Dallas County, Texas

CSJ: 0009-02-067

November 13, 2018

The Texas Department of Transportation is seeking your comments on the proposed project. All written comments are welcome. All written comments must be postmarked by November 28, 2018.

All written comments must be positivitied by november 20, 2015.
Please Print I drive the San Rafel-Garland Road-Gaston
rout several times on each week day and two
times on Sundays, I firmly believe that the
Option 2 Reverse T is the Safest, most effective,
and best solution for improving this intersection.
(Per Texas Transportation Code, §201.811(a)(5)): check each of the following boxes that apply to you:
☐ I am employed by TxDOT
<ul><li>☐ I do business with TxDOT</li><li>☐ I could benefit monetarily from the project or other item about which I am commenting</li></ul>
The environmental review, consultation, and other actions required by applicable Federal environmental laws for this project are being, or have been, carried-out by TxDOT pursuant to 23 U.S.C. 327 and a Memorandum of Understanding dated December 16, 2014, and executed by FHWA and TxDOT.
NAME: Don Banks

ADDRESS:



Proposed Intersection Improvement
State Highway (SH) 78 (Garland Road/East Grand Avenue) at Gaston Avenue
Dallas County, Texas
CSJ: 0009-02-067
November 13, 2018

Please Print
traffic moving at a similar pace to
pedestrian safety, bikeability, and the ighborhow
Jesthetics.
(Par Tayon Transportation Code, SCO1, S11(a)/E)), about again of the fallowing hoves that apply to your
<ul> <li>(Per Texas Transportation Code, §201.811(a)(5)): check each of the following boxes that apply to you:</li> <li>□ I am employed by TxDOT</li> <li>□ I do business with TxDOT</li> <li>□ I could benefit monetarily from the project or other item about which I am commenting</li> </ul>
The environmental review, consultation, and other actions required by applicable Federal environmental laws for this project are being, or have been, carried-out by TxDOT pursuant to 23 U.S.C. 327 and a Memorandum of Understanding dated December 16, 2014, and executed by FHWA and TxDOT.
NAME: Dee Anna Hancher,
Address:



Proposed Intersection Improvement
State Highway (SH) 78 (Gariand Road/East Grand Avenue) at Gaston Avenue
Dallas County, Texas
CSJ: 0009-02-067
November 13, 2018

Please Print
I AM A RESIDENT OF FOREST HILLS AND HAVE BEEN
SINCE 1995. I HAVE LOOKIED DOLUTOWN THE ENTIRE
TIME, AND STILL DO. I USE GARGED & GASTON
TO COMMUTE DERY DAY. WHILE I SUADRIED
THE ROUNDABOUT, I WIRT STAND WHY IT
WAS NOT CHOSEN. I SUPPORT OPTION #Z.
I THANK THE DATA SURPORTS IT ALSO. OPPONGETS
ALE FEAR MONDERING AND TXDOT SHOULD NOT
CAVE IN TO IT. PLEASE PROCED WITH
OPTION # Z.
(Per Texas Transportation Code, §201.811(a)(5)): check each of the following boxes that apply to you:  ☐ I am employed by TxDOT ☐ I do business with TxDOT ☐ I could benefit monetarily from the project or other item about which I am commenting
The environmental review, consultation, and other actions required by applicable Federal environmental laws for this project are being, or have been, carried-out by TxDOT pursuant to 23 U.S.C. 327 and a Memorandum of Understanding dated December 16, 2014, and executed by FHWA and TxDOT.
NAME: DAVIO L. DWANSON
Address:



Proposed Intersection Improvement
State Highway (SH) 78 (Garland Road/East Grand Avenue) at Gaston Avenue
Dallas County, Texas
CSJ: 0009-02-067
November 13, 2018

Please Print Acd
Pecel for SBUX
on perion #2
<del></del>
·
<del> </del>
(Per Texas Transportation Code, §201.811(a)(5)): check each of the following boxes that apply to you:
□ I am employed by TxDOT □ I do business with TxDOT
☐ I could benefit monetarily from the project or other item about which I am commenting
The environmental review, consultation, and other actions required by applicable Federal environmental laws for this project are being, or have been, carried-out by TxDOT pursuant to 23 U.S.C. 327 and a Memorandum of Understanding dated December 16, 2014, and executed by FHWA and TxDOT.
NAME: DAN ORTMAN
Address:



Proposed Intersection Improvement
State Highway (SH) 78 (Garland Road/East Grand Avenue) at Gaston Avenue
Dallas County, Texas
CSJ: 0009-02-067
November 13, 2018

Please Print
F support Option 2. The intersection should
reflect the actual traffic flow in The ver
and support The need of the communities
cost of the lake
(Per Texas Transportation Code, §201.811(a)(5)): check each of the following boxes that apply to you:
☐ I am employed by TxDOT
<ul> <li>□ I do business with TxDOT</li> <li>□ I could benefit monetarily from the project or other item about which I am commenting</li> </ul>
The environmental review, consultation, and other actions required by applicable Federal environmental laws for this project are being, or have been, carried-out by TxDOT pursuant to 23 U.S.C. 327 and a Memorandum of Understanding dated December 16, 2014, and executed by FHWA and TxDOT.
NAME: Crais Cox
Address:



Proposed Intersection Improvement
State Highway (SH) 78 (Garland Road/East Grand Avenue) at Gaston Avenue
Dallas County, Texas
CSJ: 0009-02-067
November 13, 2018

Please Print
I oppose option 2: It will direct top much traffic
I oppose option 2: It will direct top much traffic onto Guston. This is a residential street. Garband is
not residentials connects to I-30.
(Per Texas Transportation Code, §201.811(a)(5)): check each of the following boxes that apply to you:
□ I am employed by TxDOT
<ul> <li>I do business with TxDOT</li> <li>I could benefit monetarily from the project or other item about which I am commenting</li> </ul>
The environmental review, consultation, and other actions required by applicable Federal environmental laws for this project are being, or have been, carried-out by TxDOT pursuant to 23 U.S.C. 327 and a Memorandum of Understanding dated December 16, 2014, and executed by FHWA and TxDOT.
NAME: Con Bruce
Address:



Proposed Intersection Improvement
State Highway (SH) 78 (Gariand Road/East Grand Avenue) at Gaston Avenue
Dallas County, Texas
CSJ: 0009-02-067
November 13, 2018

The Texas Department of Transportation is seeking your comments on the proposed project. All written comments are welcome. All written comments must be postmarked by November 28, 2018.

· · · · · · · · · · · · · · · · · · ·
Please Print My neighborhood needs to be scape
I am disabled and live on Gaston. There
are too many cars going, fast.
I'm here to help with Peoples.
i am rightful Woman, make it right
and i was \$ live dalas i have to
do right thing
(Per Texas Transportation Code, §201.811(a)(5)): check each of the following boxes that apply to you:
☐ I am employed by TxDOT
☐ I do business with TxDOT
☐ I could benefit monetarily from the project or other item about which I am commenting
The environmental review, consultation, and other actions required by applicable Federal environmental laws for this project are being, or have been, carried-out by TxDOT pursuant to 23 U.S.C. 327 and a Memorandum of Understanding dated December 16, 2014, and executed by FHWA and TxDOT.
NAME: CONSTAINCE LEMAS

ADDRESS:



Proposed Intersection Improvement
State Highway (SH) 78 (Garland Road/East Grand Avenue) at Gaston Avenue
Dallas County, Texas
CSJ: 0009-02-067
November 13, 2018

The Texas Department of Transportation is seeking your comments on the proposed project. All written comments are welcome. All written comments must be postmarked by November 28, 2018.

Please Print (Per Texas Transportation Code, §201.811(a)(5)): check each of the following boxes that apply to you: ☐ I am employed by TxDOT ☐ I do business with TxDQT ill could benefit monetarily from the project or other item about which I am commenting The environmental review, consultation, and other actions required by applicable Federal environmental laws for this project are being, or have been, carried-out by TxDOT pursuant to 23 U.S.C. 327 and a Memorandum of Understanding dated December 16, 2014, and executed by FHWA and TxDOT. inoli NAME: ADDRESS:



Proposed Intersection Improvement
State Highway (SH) 78 (Garland Road/East Grand Avenue) at Gaston Avenue
Dallas County, Texas
CSJ: 0009-02-067
November 13, 2018

Please Print
In favor of proceeding w/ Prop2 (Remont)
as approved by unanioners public forum.
also;
Q we Au B Pay toxes
2) This is a demogracy
3 Special intents should be confined
to hobbies, not Public readways
Q Homes on treeat side of the lake Descre equal t
for access to traverse to Lakewood (and through it)
with minimum fuss & time.
(5) The Businesses in Jakensod & Parts east Cook lawn, Dep Elline
(Per Texas Transportation Code, §201.811(a)(5)): check each of the following boxes that apply to you:
☐ I am employed by TxDOT ☐ I do business with TxDOT
☐ I could benefit monetarily from the project or other item about which I am commenting
The environmental review, consultation, and other actions required by applicable Federal environmental laws for this project are being, or have been, carried-out by TxDOT pursuant to 23 U.S.C. 327 and a Memorandum of Understanding dated December 16, 2014, and executed by FHWA and TxDOT.
NAME: Christine A Unruh
ADDRESS:



Proposed Intersection Improvement
State Highway (SH) 78 (Garland Road/East Grand Avenue) at Gaston Avenue
Dalias County, Texas
CSJ: 0009-02-067
November 13, 2018

······································
Please Print I oppose option #2. H would
burden my neighborhood with traffic.
H is NOT prefferred by the community
H does a not maintain a straight
path of a texas highway and re-contr
a highway on to Garland Road, a
residential street. Tust leave it
as it is
(Per Texas Transportation Code, §201.811(a)(5)): check each of the following boxes that apply to you: □ I am employed by TxDOT
□ I do business with TxDOT
$\square$ ) could benefit monetarily from the project or other item about which I am commenting
The environmental review, consultation, and other actions required by applicable Federal environmental laws for this project are being, or have been, carried-out by TxDOT pursuant to 23 U.S.C. 327 and a Memorandum of Understanding dated December 16, 2014, and executed by FHWA and TxDOT.
NAME: Chris Shafer
Address:



Proposed Intersection Improvement
State Highway (SH) 78 (Garland Road/East Grand Avenue) at Gaston Avenue
Dallas County, Texas
CSJ: 0009-02-067
November 13, 2018

Please Print
The 3G Intersection must move forward with its
Option 2. Various tweats may be made to the current
design but the ken traffic flow elements must
remain Taking into consideration of all of the community
the greatest positive impact can come from
inplementing this design
Thank you for all of your work of analysis thus far
it would be impossible to acrive at this sedesign
while including everagnes feed back.
(Per Texas Transportation Code, §201.811(a)(5)): check each of the following boxes that apply to you:  ☐ I am employed by TxDOT
☐ I do business with TxDOT
☐ I could benefit monetarily from the project or other item about which I am commenting
The environmental review, consultation, and other actions required by applicable Federal environmental laws for this project are being, or have been, carried-out by TxDOT pursuant to 23 U.S.C. 327 and a Memorandum of Understanding dated December 16, 2014, and executed by FHWA and TxDOT.
NAME: / UCIS McCaulan
Address:



Proposed Intersection Improvement
State Highway (SH) 78 (Garland Road/East Grand Avenue) at Gaston Avenue
Dallas County, Texas
CSJ: 0009-02-067
November 13, 2018

The Texas Department of Transportation is seeking your comments on the proposed project. All written comments are welcome. All written comments must be postmarked by November 28, 2018.

Please Print
FULLY SUPPORT THE DESIGN
THE IT WOULD BE HELPAR TO ADD
A PEDESTRIAN SIGNAL AT THE
RIGHT TURN LANG
I would like to hove been able to talk to
the applicable City of Dallas augmests
that will be proped on the tratic commo
I suggest extending the left torn lanes
on 5. bound Gotand by morning the support
on the massiva birton + litting The bridge dightly
(Per Texas Transportation Code, §201.811(a)(5)): check each of the following boxes that apply to you:
☐ I am employed by TxDOT
☐ I do business with TxD0T
☐ I could benefit monetarily from the project or other item about which I am commenting
The environmental review, consultation, and other actions required by applicable Federal environmental laws for this project are being, or have been, carried-out by TxDOT pursuant to 23 U.S.C. 327 and a Memorandum of Understanding dated December 16, 2014, and executed by FHWA and TxDOT.
NAME: CHRIS HOYWORD

ADDRESS:



Proposed Intersection Improvement
State Highway (SH) 78 (Garland Road/East Grand Avenue) at Gaston Avenue
Dallas County, Texas
CSJ: 0009-02-067
November 13, 2018

The Texas Department of Transportation is seeking your comments on the proposed project. All written comments are welcome. All written comments must be postmarked by November 28, 2018.

Please Print	0	71		
W 04	pore aption ?	Z Seeaux	it well .	-11
mennet	well suggest	our lintor	rie Mig Woodher	(3
41 60	it Dollers	The tradic	· reals to	
COUR	Mie to leon	Au 54780.	This confeels	
with.	the modored.	narrowin	& aluant Colu	ele
y used	moreone tra	Spic coude	flor ou Ahrans	
Rich	moud 4 ones	e nighter	wood sheets	
ne 80	at Applear.	1		
	e passe			
		***		
			• • • • • • • • • • • • • • • • • • • •	
-		-		
	rtation Code, §201.811(a)(5	)): check each of the follow	ving boxes that apply to you:	
□ I am employed b □ I do business wit				
	in 1xb01 nonetarily from the project or	other item about which I a	am commenting	
project are being,		t by TxDOT pursuant to	plicable Federal environmental laws for 23 U.S.C. 327 and a Memorandum DOT.	
	Address:	/1 //	7.11	



Proposed Intersection Improvement
State Highway (SH) 78 (Garland Road/East Grand Avenue) at Gaston Avenue
Dallas County, Texas
CSJ: 0009-02-067
November 13, 2018

The Texas Department of Transportation is seeking your comments on the proposed project. All written comments are welcome. All written comments must be postmarked by November 28, 2018.

Please Print
It would be micoif traffic from
South to North dul not have to Stop.
Sure of will cause lots of backuptratte
(Per Texas Transportation Code, §201.811(a)(5)); check each of the following boxes that apply to you:
<ul> <li>□ I am employed by TxDOT</li> <li>□ I do business with TxDOT</li> <li>□ I could benefit monetarily from the project or other item about which I am commenting</li> </ul>
The environmental review, consultation, and other actions required by applicable Federal environmental laws for this project are being, or have been, carried-out by TxDOT pursuant to 23 U.S.C. 327 and a Memorandum of Understanding dated December 16, 2014, and executed by FHWA and TxDOT.
Address:
ABURESS:

STATE: \_\_\_\_ ZIP: \_\_\_\_



Proposed Intersection Improvement
State Highway (SH) 78 (Garland Road/East Grand Avenue) at Gaston Avenue
Dallas County, Texas
CSJ: 0009-02-067
November 13, 2018

The Texas Department of Transportation is seeking your comments on the proposed project. All written comments are welcome. All written comments must be postmarked by November 28, 2018.

Please Print
Thing #1 concern is heavy traffic on GASTON. I just want to make some whatever 1's done DECREASES traffic from on GASTON, It's a Neighborhood threat! Thank you
(Per Texas Transportation Code, §201.811(a)(5)); check each of the following boxes that apply to you:  I am employed by TxDOT  I do business with TxDOT
□ I could benefit monetarily from the project or other item about which I am commenting  The environmental review, consultation, and other actions required by applicable Federal environmental laws for this project are being, or have been, carried-out by TxDOT pursuant to 23 U.S.C. 327 and a Memorandum of Understanding dated December 16, 2014, and executed by FHWA and TxDOT.  NAME:

ADDRESS:



Proposed Intersection Improvement
State Highway (SH) 78 (Garland Road/East Grand Avenue) at Gaston Avenue
Dallas County, Texas
CSJ: 0009-02-067
November 13, 2018

The Texas Department of Transportation is seeking your comments on the proposed project. All written comments are welcome.  All written comments must be postmarked by November 28, 2018.
Trafficis already too congested on Gaston
Please Print Tought to come to this into it took me 6 mis to get out
· Option 2 puts more traffic & conjustion onto Gaston which is one
already at may capacity a major consideration in which to
Adot seems to avoid in all public material.
· What Adot comores is the imminent issue of the cot & De
having to widen Gaston and more step lights onto a street
that is 80% of homes, Grand Ave already has 6 lanes &
necessary traffic lights where Gaston does not Grand isk
a Street us residential capacity-
- Holot must do an ingach shed that negressent the
neighborhood VS. one that represents a small subset of
impacted businesses!
· A more engaged process must occur or an option that
represents the entire neighborhood!
(Per Texas Transportation Code, §201.811(a)(5)): check each of the following boxes that apply to you:
☐ I am employed by TxDOT
☐ I do business with TxDOT
☐ I could benefit monetarily from the project or other item about which I am commenting
The environmental review, consultation, and other actions required by applicable Federal environmental laws for this project are being, or have been, carried-out by TxDOT pursuant to 23 U.S.C. 327 and a Memorandum of Understanding dated December 16, 2014, and executed by FHWA and TxDOT.
NAME: Casey wilcax

ADDRESS:



Proposed Intersection Improvement
State Highway (SH) 78 (Garland Road/East Grand Avenue) at Gaston Avenue
Dallas County, Texas
CSJ: 0009-02-067
November 13, 2018

The Texas Department of Transportation is seeking your comments on the proposed project. All written comments are welcome. All written comments must be postmarked by November 28, 2018.

Please Print
Anything that slows traffic going south on garlang
road & continuing on baster with create other problems
as drivers work for more efficient ways to proceed.
Winstead will increase significantly diverting
drivers into Lakewood.
Same is true trambing east on baston, heading
north(ish) on Garland Backups funnel dijuers
through lake wood.
Houstly the convent set up works well enough
for me. I only object to unnecessary deleux cross of
of Caston.
(Per Texas Transportation Code, §201.811(a)(5)): check each of the following boxes that apply to you:
☐ I am employed by TxDOT
☐ I do business with TxDOT
I could benefit monetarily from the project or other item about which I am commenting
The environmental review, consultation, and other actions required by applicable Federal environmental laws for this project are being, or have been, carried-out by TxDOT pursuant to 23 U.S.C. 327 and a Memorandum of Understanding dated December 16, 2014, and executed by FHWA and TxDOT.
NAME: Card Payre

ADDRESS:



Proposed Intersection Improvement
State Highway (SH) 78 (Garland Road/East Grand Avenue) at Gaston Avenue
Dallas County, Texas
CSJ: 0009-02-067
November 13, 2018

written comments indst be postinarked by november 26, 2016.
Please Print   hope been to govern meetings on this design and reportiek
TX DOT for providing a fair, therewer, open and consider
- merc Ment lichered to public comments to responded to the
Please Print   have been to sured meetings on this design and appreciate  THOOT for providing a fair, thorough, open and complete  process that listened to public comments & responded to the  1950KS in place and the goals of the public, efficiency of safety.
The proposed aptern #2 is GREAT, please more forward as fist as pressible!
as first as presible!
Thank you to the TXDOT of consultant fear for angulary efforts!
orgain affects!
,
Per Texas Transportation Code, §201.811(a)(5)): check each of the following boxes that apply to you:
□ I am employed by TxDOT
☐ I do business with TxDOT
□ I could benefit monetarily from the project or other item about which I am commenting
The environmental review, consultation, and other actions required by applicable Federal environmental laws for this project are being, or have been, carried-out by TxDOT pursuant to 23 U.S.C. 327 and a Memorandum of Understanding dated December 16, 2014, and executed by FHWA and TxDOT.
NAME: Carl M. Malalm
Address:



Proposed Intersection Improvement
State Highway (SH) 78 (Garland Road/East Grand Avenue) at Gaston Avenue
Dallas County, Texas
CSJ: 0009-02-067
November 13, 2018

The Texas Department of Transportation is seeking your comments on the proposed project. All written comments are welcome. All written comments must be postmarked by November 28, 2018.

Please Print
The proposed aption seems to handle all traffic
flow & gesthetic concerns My concern is
with the life of the completed project once
construction is complete. The dual-lane
left tude turn from S.B. Garland to Grand
perhaps gives too much greatly to Dallas
motorists. Will the dashed turn lane
mateers (that guide drivers) be maintained
or a regular basis so the reflectivity of
the paint will remain fresh. This is particular
in portant for inclement weather situations
The end!
(Per Texas Transportation Code, §201.811(a)(5)): check each of the following boxes that apply to you:
☐ I am employed by TxDOT
☐ I do business with TxDOT
☐ I could benefit monetarily from the project or other item about which I am commenting
a result belief the healthy from the project of stills, from about Willow Fall Commenting
The environmental review, consultation, and other actions required by applicable Federal environmental laws for this project are being, or have been, carried-out by TxDOT pursuant to 23 U.S.C. 327 and a Memorandum of Understanding dated December 16, 2014, and executed by FHWA and TxDOT.
NAME: Bryan C. Hanchey

ADDRESS

CITY



Proposed Intersection Improvement
State Highway (SH) 78 (Garland Road/East Grand Avenue) at Gaston Avenue
Dallas County, Texas
CSJ: 0009-02-067
November 13, 2018

The Texas Department of Transportation is seeking your comments on the proposed project. All written comments are welcome. All written comments must be postmarked by November 28, 2018.

ò	SIDEWALKS NEED to BE MOVED AWAY FLOOM
	CUMB to MAKE INTENSECTION & SAFE/WALKABLE
V	STAWALKS SHONLD WE CONTINUOUS FLEVER ACKLOSS
	AU DRIVENAYS
6	consider removing on at LEAST MOVING STOEWAL
	AWAY FROM MOADWAY AT "GREEN" BUMP-OUT
•	THIS IS A GATEWAY OPPORTUNITY W/ LAWDSCAME
	ENHANGEMENT POTENTIAL THAT SHOULD NOT BE
	MISSED
Per Tex	as Transportation Code, §201.811(a)(5)): check each of the following boxes that apply to you:
	employed by TxDOT
	ousiness with TxDOT Id benefit monetarily from the project or other item about which I am commenting
project	rironmental review, consultation, and other actions required by applicable Federal environmental laws for this are being, or have been, carried-out by TxDOT pursuant to 23 U.S.C. 327 and a Memorandum of tanding dated December 16, 2014, and executed by FHWA and TxDOT.
	NAME:
	ADDRESS



Proposed Intersection Improvement
State Highway (SH) 78 (Garland Road/East Grand Avenue) at Gaston Avenue
Dallas County, Texas
CSJ: 0009-02-067
November 13, 2018

Please Print
I think option 2 is best aption - Sat in a meeting a year on more ago looking at multiple options.  If the bake nood concerns are that there will be in creased traffic on winsted then that a sheald be addressed with other traffic control options - stoplights/signs, speed brampse
(Per Texas Transportation Code, §201.811(a)(5)): check each of the following boxes that apply to you:  ☐ I am employed by TxDOT  ☐ I do business with TxDOT  ☐ I could benefit monetarily from the project or other item about which I am commenting
The environmental review, consultation, and other actions required by applicable Federal environmental laws for this project are being, or have been, carried-out by TxDOT pursuant to 23 U.S.C. 327 and a Memorandum of Understanding dated December 16, 2014, and executed by FHWA and TxDOT.
NAME: Bruce Smith
Address:



Proposed Intersection Improvement
State Highway (SH) 78 (Garland Road/East Grand Avenue) at Gaston Avenue
Dallas County, Texas
CSJ: 0009-02-067
November 13, 2018

The Texas Department of Transportation is seeking your comments on the proposed project. All written comments are welcome. All written comments must be postmarked by November 28, 2018.

Think the north bound fraffic from Grand Ave to Gustan Ave should remain as it is pow without a traffic light. If the issue is pedestrian traffic the part a emolight with that is only activated by a pedastrian pushing the walk button.

Otherwise I support Option ?.

(Per Texas Transportation Code, §201.811(a)(5)): check each of the following boxes that apply to you:

I I am employed by TXDOT

I do business with TXDOT

I could benefit monetarily from the project or other item about which I am commenting

The environmental review, consultation, and other actions required by applicable Federal environmental laws for this project are being, or have been, carried-out by TxDOT pursuant to 23 U.S.C. 327 and a Memorandum of Understanding dated December 16, 2014, and executed by FHWA and TxDOT.

NAME:	Bruce	Hale		
ADDRESS:				
CITY:	_			



Proposed Intersection Improvement
State Highway (SH) 78 (Garland Road/East Grand Avenue) at Gaston Avenue
Dallas County, Texas
CSJ: 0009-02-067
November 13, 2018

The Texas Department of Transportation is seeking your comments on the proposed project. All written comments are welcome. All written comments must be postmarked by November 28, 2018.

Please Print
I SUPPORT "EPHONO 2" FOR THE PROPOSED INTERSECTION IMPROVEMENT
OF THE GARLHUD/ EAST GIRATO D / 6175 TO IN TERSET TOD. IT IS CURRENTLY A CHOKE
POINT AND THIS BRITION SHOWN IMPROVE CONGET FOR AND DELTHE THERE.
I'M AM NOT BE PERFECT BUT IT IS A REMSON MELL /TRATION AL APPRO ACH
TO IMPROVING CONDITIONS, IF THERE IS A WAY PLEAVE THE
"STRATGIAT THROUGH" LAWS ON EGRANS TO GARLAND ROAD, I ATTOK
THAT WOULD BE AN IMPROVEMENT
(Per Texas Transportation Code, §201.811(a)(5)): check each of the following boxes that apply to you:
☐ I am employed by TxDOT
☐ I do business with TxDOT ☐ I could benefit monetarily from the project or other item about which I am commenting
The environmental review, consultation, and other actions required by applicable Federal environmental laws for this

project are being, or have been, carried-out by TxDOT pursuant to 23 U.S.C. 327 and a Memorandum of

NAME: BRUCE BORRETT

Understanding dated December 16, 2014, and executed by FHWA and TxDOT.

ADDRESS:



Proposed Intersection Improvement
State Highway (SH) 78 (Garland Road/East Grand Avenue) at Gaston Avenue
Dallas County, Texas
CSJ: 0009-02-067
November 13, 2018

The Texas Department of Transportation is seeking your comments on the proposed project. All written comments are welcome. All written comments must be postmarked by November 28, 2018.

Isopport Option 2 and encourage THOT to follow flooring with this plan. I have afterded all but one of these meetings, and from the belginning understood that the purpose was too improve traffic and suferly of the "30" intersection.

Thenkly, I am offended that some believe that I would drive a different route simply because the option was there. I drive the route best for my destination! From the Chremont Addition neighbor head I will always drive Gusten to the strand to my instructional to the strand to my instructional to the strange to the strange to the strange to the "3" intersection being safer when I do.

(Per Texas Transportation Code, \$201.811(a)(5)): check each of the following boxes that apply to you:

[I am employed by TXDOT]

[I do business with TXDOT]

The environmental review, consultation, and other actions required by applicable Federal environmental laws for this project are being, or have been, carried-out by TxDOT pursuant to 23 U.S.C. 327 and a Memorandum of

Understanding dated December 16, 2014, and executed by FHWA and TxDOT.

ADDRESS:



Proposed Intersection Improvement
State Highway (SH) 78 (Garland Road/East Grand Avenue) at Gaston Avenue
Dallas County, Texas
CSJ: 0009-02-067
November 13, 2018

Please Print I appress Oction 2 for these reasons:
1) Diverts more + raffic outo Graston Ave & it already over-by
4 It will cause cut through trothe through my neighbor hood
3) The large padents curve is unsafe because & course
accounts as down two in + out of businesses, It also
keeps driver's at a high rate of speed A "T" intersection
would slow the troffic down.
4) Prevent walk indit in our neighborhood
to surrounding bassines - YMCA, whole Foods
Likewood shopping center,
We need to slow soeds bown not encourage
speeding by funnaling traffic from Granland of no
(Per Texas Transportation Code, §201.811(a)(5)): check each of the following boxes that apply to you:
(Per Texas Transportation Code, §201.811(a)(5)): check each of the following boxes that apply to you:  ☐ I am employed by TxDOT
☐ I do business with TxDOT
I could benefit monetarily from the project or other item about which I am commenting
The environmental review, consultation, and other actions required by applicable Federal environmental laws for this project are being, or have been, carried-out by TxDOT pursuant to 23 U.S.C. 327 and a Memorandum of Understanding dated December 16, 2014, and executed by FHWA and TxDOT.
NAME: Barbara Koegl
Address:

* 110 need to be con higuse the Bridge to
Alow FOR 2 LAWES 90 GARIAND 2 LAWS
COLLOW FOR CO. Texas
to GASTON. Proto Option 2.
PUBLIC HEARING COMMENT FORM
Proposed Intersection Improvement State Highway (SH) 78 (Garland Road/East Grand Avenue) at Gaston Avenue  Dallas County, Texas CSJ: 0009-02-067 November 13, 2018
The Texas Department of Transportation is seeking your comments on the proposed project. All written comments are welcome.  All written comments must be postmarked by November 28, 2018.
Please Print BARBARA COHEN, EAST DAMAS RESIDENCE
23GRS. I LIVE OFF ABRAMS. EAST DALLAS HAS
BEEN TORN APART By the INFlux of Vehicles AN OUR
Neighborhoods. GARIANDRO. Pumps GARS MOVING At
high speeds As they NAGIVATE towards Down town
thru our Neighborhood, DASS 3 schools whehad
PASS CHILDREN DING INFRONT OUR HOMES ARECIOSE to
ROAD. WE do NOT HAVE LARGE YARDS AS BULLERS.
DIEASE, KEED OUR NEIGHBORHOOD SAFE
Choose ont. 1 KEED GARLAND ROAD A
then FARE to 30 ANDKEED DUR Meighborhoods
SAFE I CAN NOTGINGERSTAND WHY ANYONE
(Per Texas Transportation Code, §201.811(a)(5)): check each of the following boxes that apply to you:
☐ I am employed by TxDOT ☐ I do business with TxDOT
☐ I could benefit monetarily from the project or other item about which I am commenting to Doub N TOW N
The environmental review, consultation, and other actions required by applicable Federal environmental laws for this project are being, or have been, carried-out by TxDOT pursuant to 23 U.S.C. 327 and a Memorandum of Understanding dated December 16, 2014, and executed by FHWA and TxDOT.
DIEASE, don't NAME: JARBARA (15 hear
SACRIFICE OUR ADDRESS:
NEighborhood.



Proposed Intersection Improvement
State Highway (SH) 78 (Garland Road/East Grand Avenue) at Gaston Avenue
Dallas County, Texas
CSJ: 0009-02-067
November 13, 2018

The Texas Department of Transportation is seeking your comments on the proposed project. All written comments are welcome.
All written comments must be postmarked by November 28, 2018.  Hills I fully Support option 2. As a resident of Forest
Please Print and a mether and driver (of a minimum 400 hrs per
School year) of a techage son il disive south
on garland Rd every worning between 7:30am and
8:00 am and allow 45 mins to an how to get my son
to school in North Dallas taking gaston West to
Skillman Rd. As a mother I am also concerned
about childrens' safety and Therefore Stick to
main roads and avoid cutting Through ineighbor-
hoods if possible. As it is I notice whenever a
delay exists on these westbound Gaston in The
merning due to garbage trucks or Road walk,
cars rapidly divert through Lake wood to Make
their way Nerth. Adding more lights would add
to frustration and much more times 3h borhood voutes.  (Per Texas Transportation Code, §201.811(a)(5)): check each of the following boxes that apply to you: Safety
(Per Texas Transportation Code, §201.811(a)(5)): check each of the following boxes that apply to you:
I am employed by TxDOT The highway 30 option would worsen
I do business with TXDOT is not reasonable for the tilso, I have been
I could benefit monetarily from the project or other item about which I am commenting Seen kids trying to cress gaston Rd
The environmental review, consultation, and other actions required by applicable Federal environmental laws for this project are being, or have been, carried-out by TxDOT pursuant to 23 U.S.C. 327 and a Memorandum of Understanding dated December 16, 2014, and executed by FHWA and TxDOT.
· NAME: annelise Pedersen

ADDRESS:



Proposed Intersection Improvement
State Highway (SH) 78 (Garland Road/East Grand Avenue) at Gaston Avenue
Dallas County, Texas
CSJ: 0009-02-067
November 13, 2018

Please Print
I support option a wholeheartedly
Thank you to TxDOT for the time and effort to improve this critical intersection.
(Per Texas Transportation Code, §201.811(a)(5)): check each of the following boxes that apply to you:  ☐ I am employed by TxDOT
☐ I do business with TxDOT ☐ I could benefit monetarily from the project or other item about which I am commenting
The environmental review, consultation, and other actions required by applicable Federal environmental laws for this project are being, or have been, carried-out by TxDOT pursuant to 23 U.S.C. 327 and a Memorandum of Understanding dated December 16, 2014, and executed by FHWA and TxDOT.
NAME: Anita + Greg Childress
Address:



Proposed Intersection Improvement
State Highway (SH) 78 (Garland Road/East Grand Avenue) at Gaston Avenue
Dallas County, Texas
CSJ: 0009-02-067
November 13, 2018

The Texas Department of Transportation is seeking your comments on the proposed project. All written comments are welcome. All written comments must be postmarked by November 28, 2018.

Please Print We are excited about the opcoming improvements to the
Garland / Gaston/ Grand intersection, We live nearby and witness
daily the dangerous noss that it is currently. The redesign
will improve the safety of the intersection for redestrians
cyclists, and vilicles. We appreciate the thoughtful
process that has taken into account many opportunities
for public input and support the play for Option 2.
Thank you.
(Per Texas Transportation Code, §201.811(a)(5)): check each of the following boxes that apply to you:
☐ I am employed by TxDOT
☐ I do business with TxDOT
☐ I could benefit monetarily from the project or other item about which I am commenting
The environmental review, consultation, and other actions required by applicable Federal environmental laws for this project are being, or have been, carried-out by TxDOT pursuant to 23 U.S.C. 327 and a Memorandum of Understanding dated December 16, 2014, and executed by FHWA and TxDOT.
NAME: Angie Clarke

ADDRESS



Proposed Intersection Improvement
State Highway (SH) 78 (Garland Road/East Grand Avenue) at Gaston Avenue
Dallas County, Texas
CSJ: 0009-02-067
November 13, 2018

The Texas Department of Transportation is seeking your comments on the proposed project. All written comments are welcome. All written comments must be postmarked by November 28, 2018.

Please Print I've lived on Gaston Avenue (
tarting when I was 3 years old. I leavised to drive while living
on Gaston - and let me tell you learning to
pull out of a driveway on a 4-lane thoroughfore
when you are 16 years old is not fun. However
we know that when we moved in I am now 32 year
old and live in Lake Highlands and often visit
my parents who still live on 5516 Gaston and
so I know from living on both sides that option # 2
which would by default feed nove traffic outo Gaston.
is NOT the option that should be chosen, listen to the
people who live there. Listen to the the people who will be
impacted- (also, now nork downtown so I take I-30 on a VERY
vigulor basis-
(Per Texas Transportation Code, §201.811(a)(5)): check each of the following boxes that apply to you:
☐ I am employed by TxDOT
☐ I do business with TxDOT
☐ I could benefit monetarily from the project or other item about which I am commenting
The environmental review, consultation, and other actions required by applicable Federal environmental laws for this project are being, or have been, carried-out by TxDOT pursuant to 23 U.S.C. 327 and a Memorandum of Understanding dated December 16, 2014, and executed by FHWA and TxDOT.
NAME: Amounder Thurman
ADDRESS:



#### **PUBLIC HEARING COMMENT FORM**

Proposed Intersection Improvement
State Highway (SH) 78 (Garland Road/East Grand Avenue) at Gaston Avenue
Dallas County, Texas
CSJ: 0009-02-067
November 13, 2018

The Texas Department of Transportation is seeking your comments on the proposed project. All written comments are welcome. All written comments must be postmarked by November 28, 2018.

Please Print
The support applian Z. I live in the Forest Hills  neighborhood and my children attend Lake hill peop School, so  I utilize this intersection at least 4 times per day. It  the intersection is restricted I will utilize neighborhood  streets not mogny for a commute.
(Per Texas Transportation Code, §201.811(a)(5)): check each of the following boxes that apply to you:  ☐ I am employed by TxDOT ☐ I do business with TxDOT ☐ I could benefit monetarily from the project or other item about which I am commenting
The environmental review, consultation, and other actions required by applicable Federal environmental laws for this project are being, or have been, carried-out by TxDOT pursuant to 23 U.S.C. 327 and a Memorandum of Understanding dated December 16, 2014, and executed by FHWA and TxDOT.  NAME: Manual M. Johnson
Address:



#### PUBLIC HEARING COMMENT FORM

Proposed Intersection Improvement
State Highway (SH) 78 (Garland Road/East Grand Avenue) at Gaston Avenue
Dallas County, Texas
CSJ: 0009-02-067
November 13, 2018

The Texas Department of Transportation is seeking your comments on the proposed project. All written comments are welcome.

All written comments must be postmarked by November 28, 2018.

Please Print / oppose Option 2!! Option 2 is NOT the tre community
preferred plan. Option 1 is the true community preferred
preferred plan. Option 1 is the true community preferred plan. I request that TX.Dot reconsider Option!
- Place See attached Petition with 665 signatures
Opposing option 2!
-1 also ask that TxDOT hold an additional Poblic
hearing so that those that were torked away from
the November 13 2018 hearing, may have a voice and
be able to participate in this public process. The
Final public hearing was NOT accessible to ALL
Who made a genuino effort to attend.
(Per Texas Transportation Code, §201.811(a)(5)): check each of the following boxes that apply to you:
☐ I am employed by TxDOT
☐ I do business with TxDOT
☐ I could benefit monetarily from the project or other item about which I am commenting
The environmental review, consultation, and other actions required by applicable Federal environmental laws for this project are being, or have been, carried-out by TxDOT pursuant to 23 U.S.C. 327 and a Memorandum of Understanding dated December 16, 2014, and executed by FHWA and TxDOT.

ADDRESS:



#### **PUBLIC HEARING COMMENT FORM**

Proposed Intersection Improvement
State Highway (SH) 78 (Garland Road/East Grand Avenue) at Gaston Avenue
Dallas County, Texas
CSJ: 0009-02-067
November 13, 2018

The Texas Department of Transportation is seeking your comments on the proposed project. All written comments are welcome. All written comments must be postmarked by November 28, 2018.

Please Print
I oppose TXDOT's current Option 2 design
because it disrupts the current balance of traffic
between faston: Grand. Specifically I oppose
the current plan because:
I oppose Option Z because it re-aligns farland Road!
Gaston Ave which disrupts a vital linkage to I.30 which
Further disconnects East Dullas and South Dallas. Garland Road
is a vital route for local commuters and commercial trucks which
must be maintained. For the 7 years I juddin the 75238 zipcode
I only used the farland to Grand Route to I-30. It makes
the most sense. Disrupting East Dallas Historic neighborhoods
makes no sense and won't be an easier commute for travelers
(Per Texas Transportation Code, §201.811(a)(5)): check each of the following boxes that apply to you:
☐ I am employed by TxDOT
☐ I do business with TxDOT ☐ I could benefit monetarily from the project or other item about which I am commenting
The environmental review, consultation, and other actions required by applicable Federal environmental laws for this project are being, or have been, carried-out by TxDOT pursuant to 23 U.S.C. 327 and a Memorandum of Understanding dated December 16, 2014, and executed by FHWA and TxDOT.
NAME: Lydia Wright Wight
ADDRESS:
CITY:

From: Lani Marshall <Lani.Marshall@txdot.gov>
Sent: Friday, November 09, 2018 7:32 PM

To:

**Cc:** Christine Polito; Michelle Raglon

Subject:RE: 3G - Letter of SupportAttachments:3G\_Letter\_of\_Support.pdf

Ms. McFarland,

Thank you for taking the time and providing us with your comment. Please note that it will be included in the official project documentation.

Sincerely,

Lani Marshall



Lani Marshall, P.E., LEED AP Project Delivery Office/Schematics Development Supervisor (214)319-6585 (Direct)

From: Elizabeth McFarland

Sent: Friday, November 09, 2018 11:59 AM

To: Lani Marshall

Subject: 3G - Letter of Support

This email originated from outside of the organization. Do not click links or open attachments unless you recognize the sender and know the content is safe.

Ms. Marshall.

I would like to offer my support to the Option 2 scheme for the 3G intersection in Dallas. Please see the attached form. I am a resident in the east Dallas area and drive that direction everyday taking my child to daycare. I also shop at the Tom Thumb and Whole foods, am a member of the YMCA on Gaston and frequent many of the establishments in the area. I do not agree with modifying the intersection that would create issues with people traveling to the other side of the lake, such as Option 1 would have.

Thank you for your time.

Regards,

#### **Elizabeth McFarland**

Associate II | Project Management

## **GDA** Architects, LLC

Dear TxDOT,

My name is \*\*Life McGarland/Grand I am a local resident impacted by the decisions made relating to the Gaston/Garland/Grand intersection. I am writing you today to let you know my opinion on the proposed changes at the Garland/Gaston/Grand ("3G") intersection. We would like to inform you of our support of the process (and subsequent result) surrounding the improvement to the 3G intersection. We believe that the public input process was fair, transparent, and that the result ("Option 2") is representative of the feedback provided by the public from those meetings. We further understand the following:

- There were 4 public input meetings dating back to May 2016
  - These meetings were advertised through direct mail campaigns to nearby residents, posted on social media, neighbarhood association pages, and covered by the Lakewood Advocate
  - We feel that adequate notice/coverage was provided by the various groups involved
- "Option 2" was selected by residents who took the time to go to the public input meetings beginning back in 2016
  - o 70% (14 of 20) of the tables chose some version of the "Reverse-T" intersection (8 tables chose Option 2, 3 tables chose Option 4, and 3 tables chose Option 5)
  - 25% (5 of 20) of the tables voted for Option 1
  - "Option 1" was among the 5 options presented the first time, but was not selected
- Option 1 would increase the wait time at 3G by 3-4x over Option 2
  - This will result in people cutting down side streets and overfilling neighborhood streets that were not intended to support the level of traffic
- 70% of the morning traffic currently takes Gaston from Garland
  - TxDOT has studied Option 1 and Option 2 and does not onticipate any additional traffic being driven onto Gaston from Garland as a result of Option 2 versus Option 1

We support the decision that has been made by the public and TxDOT through the public input process, which is "Option 2".

Please do not delay this much needed enhancement to the 3G intersection any further and continue the process that was selected by local residents during the public input meetings.

THANK YOU.

Thank you,

Email to TxDOT: tani.Marshall@txdot.gov | DRIVE GARTON/GARWANI) to TAKE MY CHILD TO Mail to TxDOT: TxDOT Dallas District Office - 4777 East Highway 80, Mesquite, Texas 75150 DAY CARSE TYPE!

From: Lani Marshall <Lani.Marshall@txdot.gov>
Sent: Friday, November 02, 2018 4:32 PM

**To:** Christine Polito

**Subject:** FW: Letter of Support for Option 2 at Garland/Gaston/Grand Intersection **Attachments:** Letter of Support for Option 2 at Garland Gaston Grand Intersection.pdf

Follow Up Flag: Follow up Flag Status: Flagged

FYI.

From: Erin Marino

Sent: Friday, November 02, 2018 2:53 PM

To: Lani Marshall

Subject: Letter of Support for Option 2 at Garland/Gaston/Grand Intersection

This email originated from outside of the organization. Do not click links or open attachments unless you recognize the sender and know the content is safe.

Hi Lani,

Please find attached my letter of support for Option 2 at Garland/Gaston/Grand Intersection.

Best,

Erin Marino

Dear TxDOT,

My name is Erin Marino and I am writing you today to let you know my opinion on the proposed changes at the Garland/Gaston/Grand ("3G") intersection. We would like to inform you of our support of the process (and subsequent result) surrounding the improvement to the 3G intersection. We believe that the public input process was fair, transparent, and that the result ("Option 2") is representative of the feedback provided by the public from those meetings. We further understand the following:

#### There were 4 public input meetings dating back to May 2016

- These meetings were advertised through direct mail campaigns to nearby residents, posted on social media, neighborhood association pages, and covered by the Lakewood Advocate
- We feel that adequate notice/coverage was provided by the various groups involved

## "Option 2" was selected by residents who took the time to go to the public input meetings beginning back in 2016

- o 70% (14 of 20) of the tables chose some version of the "Reverse-T" intersection (8 tables chose Option 2, 3 tables chose Option 4, and 3 tables chose Option 5)
- o 25% (5 of 20) of the tables voted for Option 1
- o "Option 1" was among the 5 options presented the first time, but was not selected

#### Option 1 would increase the wait time at 3G by 3-4x over Option 2

o This will result in people cutting down side streets and overfilling neighborhood streets that were not intended to support the level of traffic

#### 70% of the morning traffic currently takes Gaston from Garland

 TxDOT has studied Option 1 and Option 2 and does not anticipate any additional traffic being driven onto Gaston from Garland as a result of Option 2 versus Option 1

# We support the decision that has been made by the public and TxDOT through the public input process, which is "Option 2".

Please do not delay this much needed enhancement to the 3G intersection any further and continue the process that was selected by local residents during the public input meetings.

Thank you,

Email to TxDOT: Lani.Marshall@txdot.gov

Eu Marino

Mail to TxDOT: TxDOT Dallas District Office - 4777 East Highway 80, Mesquite, Texas 75150

From: Lani Marshall <Lani.Marshall@txdot.gov>
Sent: Friday, November 09, 2018 6:11 PM

To: Anita Alessandra

Cc: Christine Polito; Michelle Raglon
Subject: RE: 3G Option 2 Support Letter

**Attachments:** 3G Option 2 Support Letter (G. Childress).pdf

Ms. Alessandra,

Thank you for taking the time and providing us with your comment. Please note that it will be included in the official project documentation.

Sincerely,

Lani Marshall



Lani Marshall, P.E., LEED AP Project Delivery Office/Schematics Development Supervisor (214)319-6585 (Direct)

From: Anita Alessandra

Sent: Thursday, November 08, 2018 11:30 AM

To: Lani Marshall

Subject: 3G Option 2 Support Letter

This email originated from outside of the organization. Do not click links or open attachments unless you recognize the sender and know the content is safe.

Good morning,

Please accept this as a letter of support for the preferred Option 2 redesign of the Gaston/Garland/Grand intersection near my home.

Thank you,

**Greg Childress** 

Dear TxDOT,

My name is And I am a local resident impacted by the decisions made relating to the Gaston/Garland/Grand intersection. I am writing you today to let you know my opinion on the proposed changes at the Garland/Gaston/Grand ("3G") intersection. We would like to inform you of our support of the process (and subsequent result) surrounding the improvement to the 3G intersection. We believe that the public input process was fair, transparent, and that the result ("Option 2") is representative of the feedback provided by the public from those meetings. We further understand the following:

#### There were 4 public input meetings dating back to May 2016

- These meetings were advertised through direct mail campaigns to nearby residents, posted on social media, neighborhood association pages, and covered by the Lakewood Advocate
- We feel that adequate notice/coverage was provided by the various groups involved

### "Option 2" was selected by residents who took the time to go to the public input meetings beginning back in 2016

- 70% (14 of 20) of the tables chose some version of the "Reverse-T" intersection (8 tables chose Option 2, 3 tables chose Option 4, and 3 tables chose Option 5)
- o 25% (5 of 20) of the tables voted for Option 1
- "Option 1" was among the 5 options presented the first time, but was not selected

#### Option 1 would increase the wait time at 3G by 3-4x over Option 2

 This will result in people cutting down side streets and overfilling neighborhood streets that were not intended to support the level of traffic

#### 70% of the morning traffic currently takes Gaston from Garland

 TxDOT has studied Option 1 and Option 2 and does not anticipate any additional traffic being driven onto Gaston from Garland as a result of Option 2 versus Option 1

# We support the decision that has been made by the public and TxDOT through the public input process, which is "Option 2".

Please do not delay this much needed enhancement to the 3G intersection any further and continue the process that was selected by local residents during the public input meetings.

Thank you,

Email to TxDOT: Lani.Marshall@txdot.gov

Mail to TxDOT: TxDOT Dallas District Office - 4777 East Highway 80, Mesquite, Texas 75150

From: Lani Marshall <Lani.Marshall@txdot.gov>
Sent: Friday, November 09, 2018 6:13 PM

To: Heather Wolf

**Cc:** Michelle Raglon; Christine Polito

**Subject:** RE: 3G\_Letter\_of\_Support\_(Individual).docx - Word

**Attachments:** 3G\_Letter\_of\_Support\_(Individual).docx

Ms. Wolf,

Thank you for taking the time and providing us with your comment. Please note that it will be included in the official project documentation.

Sincerely,

Lani Marshall



Lani Marshall, P.E., LEED AP Project Delivery Office/Schematics Development Supervisor (214)319-6585 (Direct)

From: Heather Wolf

Sent: Thursday, November 08, 2018 11:08 AM

To: Lani Marshall

Subject: 3G\_Letter\_of\_Support\_(Individual).docx - Word

This email originated from outside of the organization. Do not click links or open attachments unless you recognize the sender and know the content is safe.

Sent from my Verizon, Samsung Galaxy smartphone

From: Lani Marshall <Lani.Marshall@txdot.gov>
Sent: Friday, November 09, 2018 6:14 PM

**To:** Jane Ojeda

Cc:Christine Polito; Michelle RaglonSubject:RE: Gaston Ave. Dallas Option 2Attachments:Option 2 feedback to TxDot.pdf

Ms. Ojeda,

Thank you for taking the time and providing us with your comment. Please note that it will be included in the official project documentation.

Sincerely,

Lani Marshall



Lani Marshall, P.E., LEED AP Project Delivery Office/Schematics Development Supervisor (214)319-6585 (Direct)

From: Jane Ojeda

Sent: Thursday, November 08, 2018 11:01 AM

To: Lani Marshall

Subject: Gaston Ave. Dallas Option 2

This email originated from outside of the organization. Do not click links or open attachments unless you recognize the sender and know the content is safe.

Hello Ms. Marshall,

Attached please find my letter supporting Option 2 for the referenced intersection. I drive through this intersection twice daily and am very opposed to increasing wait times to turn.

Thank you,

Jane Ojeda

Dear IxDOI,
My name isJane Ojeda and   am a local resident impacted by the decisions made
relating to the Gaston/Garland/Grand intersection. I am writing you today to let you know my opinion
on the proposed changes at the Garland/Gaston/Grand ("3G") intersection. We would like to inform
you of our support of the process (and subsequent result) surrounding the improvement to the 3G
intersection. We believe that the public input process was fair, transparent, and that the result ("Option
2") is representative of the feedback provided by the public from those meetings. We further
understand the following:

- There were 4 public input meetings dating back to May 2016
  - . These meetings were advertised through direct mail campaigns to nearby residents, posted on social media, neighborhood association pages, and covered by the Lakewood Advocate

    We feel that adequate notice/coverage was provided by the various groups involved
- "Option 2" was selected by residents who took the time to go to the public input
  - 70% (14 of 20) of the tables chase some version of the "Reverse-T" intersection (8 tables chose Option 2, 3 tables chose Option 4, and 3 tables chase Option 5)
  - 25% (5 of 20) of the tables voted for Option 1

meetings beginning back in 2016

- Option 1" was among the 5 aptions presented the first time, but was not selected
- Option 1 would increase the wait time at 3G by 3-4x over Option 2
  - . This will result in people cutting down side streets and overfilling neighborhood streets that were not intended to support the level of traffic
- 70% of the morning traffic currently tokes Gaston fram Garland
  - TxDOT has studied Option 1 and Option 2 and does not anticipate any additional traffic being driven onto Gaston from Garland as a result of Option 2 versus Option 1

We support the decision that has been made by the public and TxDOT through the public input process, which is "Option 2".

Please do not delay this much needed enhancement to the 3G intersection any further and continue the process that was selected by local residents during the public input meetings.

Thank you,

Jane W Oyela Nov. 8,2018 Vice President Forest Hills Neighborhood Assn. Email to TxDOT: Lani.Marshall@txdot.gov

Mail to TxDOT: TxDOT Dallas District Office - 4777 East Highway 80, Mesquite, Texas 75150

From: Lani Marshall < Lani.Marshall@txdot.gov>
Sent: Friday, November 09, 2018 7:04 PM

**To:** Jason Pumpelly

**Cc:** Christine Polito; Michelle Raglon

**Subject:** RE: Support for Option #2 Gaston/Garland/Grand

**Attachments:** 0237\_001.pdf

Mr. Pumpelly,

Thank you for taking the time and providing us with your comment. Please note that it will be included in the official project documentation.

Sincerely,

Lani Marshall



Lani Marshall, P.E., LEED AP Project Delivery Office/Schematics Development Supervisor (214)319-6585 (Direct)

From: Jason Pumpelly

Sent: Friday, November 09, 2018 12:51 PM

To: Lani Marshall

Subject: Support for Option #2 Gaston/Garland/Grand

This email originated from outside of the organization. Do not click links or open attachments unless you recognize the sender and know the content is safe.

Hi Lani-

Attached are letters in support of Option 2. Thank you!

We live in the Forest Hills neighborhood.

Jason

Jason Pumpelly

Dear TxDOT,

My name is ASON TUMPELLY and I am a local resident impacted by the decisions made relating to the Gaston/Garland/Grand intersection. I am writing you today to let you know my opinion on the proposed changes at the Garland/Gaston/Grand ("36") intersection. We would like to inform you of our support of the process (and subsequent result) surrounding the improvement to the 3G intersection. We believe that the public input process was fair, transparent, and that the result ("Option 2") is representative of the feedback provided by the public from those meetings. We further understand the following:

### There were 4 public input meetings dating back to May 2016

- These meetings were advertised through direct mail campaigns to nearby residents, posted on social media, neighborhoad association pages, and covered by the Lakewood Advocate
- We feel that adequate notice/coverage was provided by the various groups involved

### "Option 2" was selected by residents who took the time to go to the public input meetings beginning back in 2016

- o 70% (14 of 20) of the tables chose some version of the "Reverse-T" intersection (8 tables chose Option 2, 3 tables chose Option 4, and 3 tables chose Option 5)
- o 25% (5 of 20) of the tables voted for Option 1
- "Option 1" was among the 5 options presented the first time, but was not selected

#### Option 1 would increase the wait time at 3G by 3-4x over Option 2

 This will result in people cutting down side streets and overfilling neighborhood streets that were not intended to support the level of traffic

#### 70% of the morning traffic currently takes Gaston from Garland

 TxDOT has studied Option 1 and Option 2 and does not anticipate any additional traffic being driven onto Gaston from Garland as a result of Option 2 versus Option 1

# We support the decision that has been made by the public and TxDOT through the public input process, which is "Option 2".

Please do not delay this much needed enhancement to the 3G intersection any further and continue the process that was selected by local residents during the public input meetings.

Thank you,

Email to TxDOT: Lani.Marshall@txdot.gov

Mail to TxDOT: TxDOT Dallas District Office - 4777 East Highway 80, Mesquite, Texas 75150

Dear TxDOT.

My name is <u>JILL TUMPELLY</u> and I am a local resident impacted by the decisions made relating to the Gaston/Garland/Grand intersection. I am writing you today to let you know my opinion on the proposed changes at the Garland/Gaston/Grand ("36") intersection. We would like to inform you of our support of the process (and subsequent result) surrounding the improvement to the 3G intersection. We believe that the public input process was fair, transparent, and that the result ("Option 2") is representative of the feedback provided by the public from those meetings. We further understand the following:

#### There were 4 public input meetings dating back to May 2016

- These meetings were advertised through direct mail campaigns to nearby residents, posted on social media, neighborhood association pages, and covered by the Lakewood Advocate
- We feel that adequate notice/coverage was provided by the various groups involved

### "Option 2" was selected by residents who took the time to go to the public input meetings beginning back in 2016

- 70% (14 of 20) of the tables chose same version of the "Reverse-T" intersection (8 tables chose Option 2, 3 tables chose Option 4, and 3 tables chose Option 5)
- 25% (5 of 20) of the tables voted for Option 1
- "Option 1" was among the 5 options presented the first time, but was not selected

#### Option 1 would increase the wait time at 3G by 3-4x over Option 2

 This will result in people cutting down side streets and overfilling neighborhood streets that were not intended to support the level of traffic

#### 70% of the morning troffic currently takes Gaston from Garland

 TxDOT has studied Option 1 and Option 2 and daes not anticipate any additional traffic being driven onto Gaston from Garland as a result of Option 2 versus Option 1

# We support the decision that has been made by the public and TxDOT through the public input process, which is "Option 2".

Please do not delay this much needed enhancement to the 3G intersection any further and continue the process that was selected by local residents during the public input meetings.

Thank you,

Email to TxDOT: Lani.Marshall@txdot.gov

Mail to TxDOT: TxDOT Dallas District Office - 4777 East Highway 80, Mesquite, Texas 75150

**From:** Jennifer Hensley < jennifer@anemotiondesign.com>

Sent: Saturday, November 10, 2018 8:20 AM

To: Lani Marshall

**Cc:** Christine Polito; Michelle Raglon

**Subject:** Re: Support Option 2 for 3G intersection

This email originated from outside of the organization. Do not click links or open attachments unless you recognize the sender and know the content is safe.

Thank you!

On 11/9/18, 8:31 PM, "Lani Marshall" < Lani.Marshall@txdot.gov > wrote:

Ms. Hensley,

Thank you for taking the time and providing us with your comment. Please note that it will be included in the official project documentation.

Sincerely,

Lani Marshall



Lani Marshall, P.E., LEED AP Project Delivery Office/Schematics Development Supervisor (214)319-6585 (Direct)

From: Jennifer Hensley

Sent: Friday, November 09, 2018 12:23 PM

To: Lani Marshall

Subject: Support Option 2 for 3G intersection

This email originated from outside of the organization. Do not click links or open attachments unless you recognize the sender and know the content is safe.

Dear TxDOT,

My name is Jennifer Hensley and I am a local resident impacted by the decisions made relating to the Gaston/Garland/Grand intersection. I am writing you today to let you know my opinion

on the proposed changes at the Garland/Gaston/Grand ("3G") intersection. We would like to inform you of our support of the process (and subsequent result) surrounding the improvement to the 3G intersection. We believe that the public input process was fair, transparent, and that the result ("Option 2") is representative of the feedback provided by the public from those meetings. We further understand the following:

- There were 4 public input meetings dating back to May 2016
- o These meetings were advertised through direct mail campaigns to nearby residents, posted on social media, neighborhood association pages, and covered by the Lakewood Advocate
- o We feel that adequate notice/coverage was provided by the various groups involved
- "Option 2" was selected by residents who took the time to go to the public input meetings beginning back in 2016
- o 70% (14 of 20) of the tables chose some version of the "Reverse-T" intersection (8 tables chose Option 2, 3 tables chose Option 4, and 3 tables chose Option 5)
- o 25% (5 of 20) of the tables voted for Option 1
- o "Option 1" was among the 5 options presented the first time, but was not selected
- Option 1 would increase the wait time at 3G by 3-4x over Option 2
- o This will result in people cutting down side streets and overfilling neighborhood streets that were not intended to support the level of traffic
- 70% of the morning traffic currently takes Gaston from Garland
- o TxDOT has studied Option 1 and Option 2 and does not anticipate any additional traffic being driven onto Gaston from Garland as a result of Option 2 versus Option 1

  We support the decision that has been made by the public and TxDOT through the public input process, which is "Option 2".

Please do not delay this much needed enhancement to the 3G intersection any further and continue the process that was selected by local residents during the public input meetings.

Thank you, Jennifer Hensley

Sent from my iPhone

<a href="https://www.txdot.gov/inside-txdot/media-center/featured.html">https://www.txdot.gov/inside-txdot/media-center/featured.html</a>

From: Joshua Geyer

Sent: Tuesday, November 06, 2018 11:33 AM

To: Michelle Neeley

**Subject:** FW: Gaston Garland Grand Intersection

Follow Up Flag: Follow up Flag Status: Flagged

Michelle,

Could you please place this comment in the Public Hearing comments?

Thanks, Josh

**From:** Christine Polito [mailto:Christine.Polito@txdot.gov]

**Sent:** Monday, November 05, 2018 5:43 PM **To:** Joshua Geyer < jgeyer@cpyi.com>

Subject: FW: Gaston Garland Grand Intersection

Please include this comment in the public hearing documentation.

From: Lani Marshall

**Sent:** Monday, November 05, 2018 5:42 PM **To:** Jennifer Hoesterey; Michelle Raglon

Cc: Christine Polito; Dan Perge

Subject: RE: Gaston Garland Grand Intersection

Good evening Ms. Hoesterey,

Please note that we have received your comment and will include this in our project file.

Sincerely,

Lani Marshall



Lani Marshall, P.E., LEED AP Project Delivery Office/Schematics 4777 U.S. Highway 80 Mesquite, Texas 75150-6643 (214)319-6585 (Direct) From: Jennifer Hoesterey

Sent: Monday, November 05, 2018 1:51 PM

To: Lani Marshall; Michelle Raglon

Subject: Gaston Garland Grand Intersection

This email originated from outside of the organization. Do not click links or open attachments unless you recognize the sender and know the content is safe.

Dear TxDOT,

My name is Jennifer Hoesterey and I am a local resident impacted by the decisions made relating to the Gaston/Garland/Grand intersection. I am writing you today to let you know my opinion on the proposed changes at the Garland/Gaston/Grand ("3G") intersection. We would like to inform you of our support of the process (and subsequent result) surrounding the improvement to the 3G intersection. We believe that the public input process was fair, transparent, and that the result ("Option 2") is representative of the feedback provided by the public from those meetings. We further understand the following:

There were 4 public input meetings dating back to May 2016

- o These meetings were advertised through direct mail campaigns to nearby residents, posted on social media, neighborhood association pages, and covered by the Lakewood Advocate
- o We feel that adequate notice/coverage was provided by the various groups involved

"Option 2" was selected by residents who took the time to go to the public input meetings beginning back in 2016

- o 70% (14 of 20) of the tables chose some version of the "Reverse-T" intersection (8 tables chose Option 2, 3 tables chose Option 4, and 3 tables chose Option 5)
- o 25% (5 of 20) of the tables voted for Option 1
- o "Option 1" was among the 5 options presented the first time, but was not selected

Option 1 would increase the wait time at 3G by 3-4x over Option 2

o This will result in people cutting down side streets and overfilling neighborhood streets that were not intended to support the level of traffic

70% of the morning traffic currently takes Gaston from Garland

o TxDOT has studied Option 1 and Option 2 and does not anticipate any additional traffic being driven onto Gaston from Garland as a result of Option 2 versus Option 1

We support the decision that has been made by the public and TxDOT through the public input process, which is "Option 2".

Please do not delay this much needed enhancement to the 3G intersection any further and continue the process that was selected by local residents during the public input meetings.

Thank you,

Jennifer Hoesterey

From: Lani Marshall < Lani.Marshall@txdot.gov>
Sent: Monday, November 12, 2018 11:07 AM

**To:** Jenny Capritta

**Cc:** Christine Polito; Michelle Raglon

**Subject:** RE: I support Option 2

Ms. Capritta,

Thank you for taking the time and providing us with your comment. Please note that it will be included in the official project documentation.

Sincerely,

Lani Marshall



Lani Marshall, P.E., LEED AP Project Delivery Office/Schematics Development Supervisor (214)319-6585 (Direct)

From: Jenny Capritta

Sent: Monday, November 12, 2018 8:05 AM

To: Lani Marshall

Subject: I support Option 2

This email originated from outside of the organization. Do not click links or open attachments unless you recognize the sender and know the content is safe.

### **Jenny Capritta**

**RE/MAX** DFW Associates

Certified Preservation Dallas Historic Home Specialist, Certified Luxury Home Marketing Specialist, Seniors Real Estate Specialist, RE/MAX Hall of Fame







From: Joan Layden

Sent: Thursday, November 08, 2018 8:41 AM

To: Lani Marshall

**Subject:** Gaston/Garland intersection

This email originated from outside of the organization. Do not click links or open attachments unless you recognize the sender and know the content is safe.

My name is Joan Layden and I live at option for traffic flow and has been extensively studied, presented to the affected residents and supported.

Thank You

Joan Layden

From: Lani Marshall <Lani.Marshall@txdot.gov>
Sent: Friday, November 09, 2018 2:21 PM

To: Joan ROSE

**Cc:** Christine Polito; Michelle Raglon

**Subject:** RE: Letter in favor of Option #2, Garland/Gaston/Grand intersection

**Attachments:** 3G\_Letter\_of\_Support\_(Individual).docx

Ms. Rose,

Thank you for taking the time and providing us with your comment. Please note that it will be included in the official project documentation.

Sincerely,

Lani Marshall



Lani Marshall, P.E., LEED AP Project Delivery Office/Schematics Development Supervisor (214)319-6585 (Direct)

From: Joan ROSE

Sent: Thursday, November 08, 2018 4:55 PM

To: Lani Marshall

Subject: Letter in favor of Option #2, Garland/Gaston/Grand intersection

This email originated from outside of the organization. Do not click links or open attachments unless you recognize the sender and know the content is safe.

Please see the attached letter. Thank you for your time.

Joan Rose

Dear TxDOT,

My name is Joan Rose and I am a local resident impacted by the decisions made relating to the Gaston/Garland/Grand intersection. I am writing you today to let you know my opinion on the proposed changes at the Garland/Gaston/Grand ("3G") intersection. We would like to inform you of our support of the process (and subsequent result) surrounding the improvement to the 3G intersection. We believe that the public input process was fair, transparent, and that the result ("Option 2") is representative of the feedback provided by the public from those meetings. We further understand the following:

#### There were 4 public input meetings dating back to May 2016

- o These meetings were advertised through direct mail campaigns to nearby residents, posted on social media, neighborhood association pages, and covered by the Lakewood Advocate
- We feel that adequate notice/coverage was provided by the various groups involved

# • "Option 2" was selected by residents who took the time to go to the public input meetings beginning back in 2016

- o 70% (14 of 20) of the tables chose some version of the "Reverse-T" intersection (8 tables chose Option 2, 3 tables chose Option 4, and 3 tables chose Option 5)
- o 25% (5 of 20) of the tables voted for Option 1
- o "Option 1" was among the 5 options presented the first time, but was not selected

#### Option 1 would increase the wait time at 3G by 3-4x over Option 2

 This will result in people cutting down side streets and overfilling neighborhood streets that were not intended to support the level of traffic

#### • 70% of the morning traffic currently takes Gaston from Garland

 TxDOT has studied Option 1 and Option 2 and does not anticipate any additional traffic being driven onto Gaston from Garland as a result of Option 2 versus Option 1

# We support the decision that has been made by the public and TxDOT through the public input process, which is "Option 2".

Please do not delay this much needed enhancement to the 3G intersection any further and continue the process that was selected by local residents during the public input meetings.

-				
V	ın	ce	rΔ	١١/
J				ıv.

Joan Rose

Email to TxDOT: Lani.Marshall@txdot.gov

Mail to TxDOT: TxDOT Dallas District Office - 4777 East Highway 80, Mesquite, Texas 75150

From: Lani Marshall < Lani.Marshall@txdot.gov>
Sent: Friday, November 09, 2018 2:09 PM

**To:** Prof. Joe Norton

**Cc:** Michelle Raglon; Christine Polito

Subject:RE: Garland Rd/ Grand/Gaston- Option 2Attachments:3G\_Letter\_of\_Support\_(Individual).docx

Professor. & Mrs. Norton,

Thank you for taking the time and providing us with your comment. Please note that it will be included in the official project documentation.

Sincerely,

Lani Marshall



Lani Marshall, P.E., LEED AP Project Delivery Office/Schematics Development Supervisor (214)319-6585 (Direct)

From: Prof. Joe Norton

Sent: Thursday, November 08, 2018 9:29 PM

To: Lani Marshall

Subject: Garland Rd/ Grand/Gaston- Option 2

This email originated from outside of the organization. Do not click links or open attachments unless you recognize the sender and know the content is safe.

Please see my attached support of Option 2. Thank you, Joe Norton


#### **Prof.Joe Norton**

LLB (Hons, Edinb.); Diplome (Hague); SJD (Mich.), DPhil.(Oxon), LLD(London), LLD(hc)(Stockh.), LLD(hc)(Edinb.) James L Walsh Distinguished Faculty Fellow and Professor of Financial Institutions Law (SMU);

formerly Sir John Lubbock Professor of Banking Law (London) (1993-2004); Honorary Professor of CCLS (Queen Mary-London);

Nomura Distinguished Visiting Professor of Law in Financial Systems, Harvard Law School (spring 2006);

Vice Chancellor's Distinguished Visiting Professor of Law, Hong Kong University (1999-2001); and Distinguished Visiting Professor, Peking University Faculty of Law(present)



Dear TxDOT,

My name is Prof. Joseph J Norton of as such, my wife and I are local residents impacted by the decisions made relating to the Gaston/Garland/Grand intersection. I am writing you today to let you know my opinion on the proposed changes at the Garland/Gaston/Grand ("3G") intersection. We would like to inform you of our support of the process (and subsequent result) surrounding the improvement to the 3G intersection. We believe that the public input process was fair, transparent, and that the result ("Option 2") is representative of the feedback provided by the public from those meetings. We further understand the following:

#### • There were 4 public input meetings dating back to May 2016

- o These meetings were advertised through direct mail campaigns to nearby residents, posted on social media, neighborhood association pages, and covered by the Lakewood Advocate
- o We feel that adequate notice/coverage was provided by the various groups involved

### "Option 2" was selected by residents who took the time to go to the public input meetings beginning back in 2016

- o 70% (14 of 20) of the tables chose some version of the "Reverse-T" intersection (8 tables chose Option 2, 3 tables chose Option 4, and 3 tables chose Option 5)
- o 25% (5 of 20) of the tables voted for Option 1
- "Option 1" was among the 5 options presented the first time, but was not selected

#### Option 1 would increase the wait time at 3G by 3-4x over Option 2

• This will result in people cutting down side streets and overfilling neighborhood streets that were not intended to support the level of traffic

#### 70% of the morning traffic currently takes Gaston from Garland

 TxDOT has studied Option 1 and Option 2 and does not anticipate any additional traffic being driven onto Gaston from Garland as a result of Option 2 versus Option 1

# We support the decision that has been made by the public and TxDOT through the public input process, which is "Option 2".

Please do not delay this much needed enhancement to the 3G intersection any further and continue the process that was selected by local residents during the public input meetings.

Thank you,

\_\_\_\_\_

Email to TxDOT: <u>Lani.Marshall@txdot.gov</u>

Mail to TxDOT: TxDOT Dallas District Office - 4777 East Highway 80, Mesquite, Texas 75150

From: Lani Marshall < Lani.Marshall@txdot.gov>
Sent: Thursday, October 11, 2018 11:07 AM
To: Christine Polito; Michelle Raglon

**Subject:** FW: CSJ: 0009-02-067 SH 78 at Gaston Intersection Improvement Project Public Hearing

**Attachments:** image001.jpg; image001.jpg

#### FYI.

From: john botefuhr

Sent: Thursday, October 11, 2018 10:59 AM

To: Lani Marshall

Subject: Re: CSJ: 0009-02-067 SH 78 at Gaston Intersection Improvement Project Public Hearing

This email originated from outside of the organization. Do not click links or open attachments unless you recognize the sender and know the content is safe.

Thank you for the information. I plan on attending and supporting the preferred option 2.



On Thu, Oct 11, 2018 at 10:11 AM Lani Marshall < Lani. Marshall@txdot.gov > wrote:

Thank you for your interest in the State Highway (SH) 78 (Garland Road/East Grand Avenue) at Gaston Avenue Intersection Improvements in Dallas County, Texas.

The Texas Department of Transportation (TxDOT) invites you to join us at the upcoming public hearing.

Tuesday, November 13, 2018

at the Dallas Arboretum - Rosine Hall

8525 Garland Road

Dallas, TX 75218.

Open House: 6:00 p.m. – 7:00 p.m.

Formal Hearing: beginning at 7:00 p.m.

Please see attached public hearing notice and venue map for more information.
Sincerely,
×
Lani Marshall, P.E., LEED AP
Project Delivery Office/Schematics Development Supervisor
4777 U.S. Highway 80
Mesquite, Texas 75150-6643
(214)319-6585 (Direct)
A Texas Department of Transportation (TxDOT) message
#EndTheStreakTX

With every good wish,

John Botefuhr

Adjust Chiropractic Ph: 214.922.8844

From: Michelle Raglon < Michelle.Raglon@txdot.gov>

Sent: Friday, November 02, 2018 12:53 PM

**To:** john botefuhr

**Subject:** RE: 3G

Follow Up Flag: Follow up Flag Status: Flagged

Hello John, hope all is well; perhaps citizens have 'identified' people to speak, however, the forms will be available at the meeting that night and I will more than likely be the one to collect them.

I look forward to meeting you and seeing you at the meeting.

Hopefully, I have already provided you the 'flow' of the hearing:

- informal one-on-one from 6-7 p.m.
- formal presentation at 7 p.m.
- 20 minute recess for questions
- comments from the microphone (3 min limit)
- adjourn

Written, verbal comments will become part of the official public hearing record. TxDOT will not attempt to respond to the questions from the microphone.

Hope this is useful.

Best, Michelle

Michelle Raglon Public Information Officer PIO Team Lead TxDOT Dallas District 214-320-4483 214-717-3347

www.txdot.gov www.keepitmovingdallas.com @TxDOTDallas

----Original Message-----

From: john botefuhr

Sent: Friday, November 02, 2018 12:42 PM

To: Michelle Raglon

Subject: 3G

This email originated from outside of the organization. Do not click links or open attachments unless you recognize the sender and know the content is safe.

Hi Michelle,

I spoke at the Lakewood neighborhood association meeting Tuesday regarding 3G. People who are against option two, LCRFT, mentioned that they had already signed up to speak for the November 13 meeting at the Arboretum. Is that possible? Is there a web sight or link that we can register prior to the meeting? Thank you,

John Botefuhr

Dictated but not proofread. Typos subject to autoCorrect errors.

From: Sent: To: Subject:	Michelle Raglon <michelle.raglon@txdot.gov> Friday, November 02, 2018 5:05 PM john botefuhr RE: 3G</michelle.raglon@txdot.gov>
Follow Up Flag: Flag Status:	Follow up Flagged
John, There will be no 'protest a	reas' at this civil meeting. Hopefully, there will be no congregating but more 'engaging.'
Thanks.	
Michelle Raglon Public Information Officer PIO Team Lead TxDOT Dallas District 214-320-4483 214-717-3347  www.txdot.gov www.keepitmovingdallas.com @TxDOTDallas	
From: john botefuhr Sent: Friday, November 02, 201 To: Michelle Raglon Subject: Re: 3G	8 4:45 PM
This email originated from outside cknow the content is safe.	of the organization. Do not click links or open attachments unless you recognize the sender and
be a 'protest area' or an are Thanks for the info.	ou as well! Also, although a minority, the LCRFT is quite vocal. Will there ea outside the meeting for people for/against Option to to congregate?
Sender notified by <u>Mailtrack</u>	
On Fri, Nov 2, 2018 at 12:53	PM Michelle Raglon < <u>Michelle.Raglon@txdot.gov</u> > wrote:

Hello John, hope all is well; perhaps citizens have 'identified' people to speak, however, the forms will be available at the meeting that night and I will more than likely be the one to collect them.

I look forward to meeting you and seeing you at the meeting.

Hopefully, I have already provided you the 'flow' of the hearing:

- informal one-on-one from 6-7 p.m.
- formal presentation at 7 p.m.
- 20 minute recess for questions
- comments from the microphone (3 min limit)
- adjourn

Written, verbal comments will become part of the official public hearing record. TxDOT will not attempt to respond to the questions from the microphone.

Hope this is useful.

Best, Michelle

Michelle Raglon Public Information Officer PIO Team Lead TxDOT Dallas District 214-320-4483 214-717-3347

www.txdot.gov www.keepitmovingdallas.com @TxDOTDallas

----Original Message----

From: john botefuhr

Sent: Friday, November 02, 2018 12:42 PM

To: Michelle Raglon

Subject: 3G

This email originated from outside of the organization. Do not click links or open attachments unless you recognize the sender and know the content is safe.

Hi Michelle,

I spoke at the Lakewood neighborhood association meeting Tuesday regarding 3G. People who are against option two, LCRFT, mentioned that they had already signed up to speak for the November 13 meeting at the Arboretum. Is that possible? Is there a web sight or link that we can register prior to the meeting? Thank you,

John Botefuhr

Dictated but not proofread. Typos subject to autoCorrect errors.

From: Lani Marshall <Lani.Marshall@txdot.gov>
Sent: Friday, November 09, 2018 2:08 PM

To: John Saxon

**Cc:** Christine Polito; Michelle Raglon

**Subject:** RE: Garland/Grand/Gaston Option 2- Letter of support

**Attachments:** 3G\_Letter\_of\_Support\_(Individual).pdf

Mr. Saxon,

Thank you for taking the time and providing us with your comment. Please note that it will be included in the official project documentation.

Sincerely,

Lani Marshall



Lani Marshall, P.E., LEED AP Project Delivery Office/Schematics Development Supervisor (214)319-6585 (Direct)

From: John Saxon

Sent: Thursday, November 08, 2018 10:59 PM

To: Lani Marshall

Subject: Garland/Grand/Gaston Option 2- Letter of support

This email originated from outside of the organization. Do not click links or open attachments unless you recognize the sender and know the content is safe.

Dear TxDOT,

My name is John Saxon and I am a local resident impacted by the decisions made relating to the Gaston/Garland/Grand intersection. I am writing you today to let you know my opinion on the proposed changes at the Garland/Gaston/Grand ("3G") intersection. We would like to inform you of our support of the process (and subsequent result) surrounding the improvement to the 3G intersection. We believe that the public input process was fair, transparent, and that the result ("Option 2") is representative of the feedback provided by the public from those meetings. We further understand the following:

- There were 4 public input meetings dating back to May 2016
  - These meetings were advertised through direct mail campaigns to nearby residents, posted on social media, neighborhood association pages, and covered by the Lakewood Advocate
  - We feel that adequate notice/coverage was provided by the various groups involved
- "Option 2" was selected by residents who took the time to go to the public input meetings beginning back in 2016

- 70% (14 of 20) of the tables chose some version of the "Reverse-T" intersection (8 tables chose Option 2, 3 tables chose Option 4, and 3 tables chose Option 5)
- 25% (5 of 20) of the tables voted for Option 1
- "Option 1" was among the 5 options presented the first time, but was not selected
- Option 1 would increase the wait time at 3G by 3-4x over Option 2
  - This will result in people cutting down side streets and overfilling neighborhood streets that were not intended to support the level of traffic
- 70% of the morning traffic currently takes Gaston from Garland
  - TxDOT has studied Option 1 and Option 2 and does not anticipate any additional traffic being driven onto Gaston from Garland as a result of Option 2 versus Option 1

We support the decision that has been made by the public and TxDOT through the public input process, which is "Option 2".

Please do not delay this much needed enhancement to the 3G intersection any further and continue the process that was selected by local residents during the public input meetings.

Thank you,

John S. Saxon

Dear TxDOT,

My name is John Saxon and I am a local resident impacted by the decisions made relating to the Gaston/Garland/Grand intersection. I am writing you today to let you know my opinion on the proposed changes at the Garland/Gaston/Grand ("3G") intersection. We would like to inform you of our support of the process (and subsequent result) surrounding the improvement to the 3G intersection. We believe that the public input process was fair, transparent, and that the result ("Option 2") is representative of the feedback provided by the public from those meetings. We further understand the following:

- There were 4 public input meetings dating back to May 2016
  - These meetings were advertised through direct mail campaigns to nearby residents, posted on social media, neighborhood association pages, and covered by the Lakewood Advocate
  - We feel that adequate notice/coverage was provided by the various groups involved
- "Option 2" was selected by residents who took the time to go to the public input meetings beginning back in 2016
  - o 70% (14 of 20) of the tables chose some version of the "Reverse-T" intersection (8 tables chose Option 2, 3 tables chose Option 4, and 3 tables chose Option 5)
  - o 25% (5 of 20) of the tables voted for Option 1
  - "Option 1" was among the 5 options presented the first time, but was not selected
- \* Option 1 would increase the wait time at 3G by 3-4x over Option 2
  - This will result in people cutting down side streets and overfilling neighborhood streets that were not intended to support the level of traffic
- \* 70% of the morning traffic currently takes Gaston from Garland
  - TxDOT has studied Option 1 and Option 2 and does not anticipate any additional traffic being driven onto Gaston from Garland as a result of Option 2 versus Option 1

We support the decision that has been made by the public and TxDOT through the public input process, which is "Option 2".

Please do not delay this much needed enhancement to the 3G intersection any further and continue the process that was selected by local residents during the public input meetings.

Thank you,

John S. Saxon

Email to TxDOT: <u>Lani.Marshall@txdot.gov</u>

Mail to TxDOT: TxDOT Dallas District Office - 4777 East Highway 80, Mesquite, Texas 75150

From: Lani Marshall <Lani.Marshall@txdot.gov>
Sent: Friday, November 09, 2018 5:32 PM

To: Jonathan Wood

**Cc:** Michelle Raglon; Christine Polito

**Subject:** RE: GASTON/GARLAND/GRAND INTERSECTION; SUPPORT OF OPTION #2

**Attachments:** 3G\_Letter\_of\_Support\_(Wood).pdf

Mr. Wood,

Thank you for taking the time and providing us with your comment. Please note that it will be included in the official project documentation.

Sincerely,

Lani Marshall



Lani Marshall, P.E., LEED AP Project Delivery Office/Schematics Development Supervisor (214)319-6585 (Direct)

From: Jonathan Wood

Sent: Thursday, November 08, 2018 4:46 PM

To: Lani Marshall

Subject: GASTON/GARLAND/GRAND INTERSECTION; SUPPORT OF OPTION #2

This email originated from outside of the organization. Do not click links or open attachments unless you recognize the sender and know the content is safe.

Good afternoon Lani.

I wanted to express my support of Option 2 for the 3G intersection in Dallas.

Attached is a letter of support for Option 2.

Regards,

Jonathan Wood

Dear TxDOT,

My name is Jonathan Wood and I am a local resident impacted by the decisions made relating to the Gaston/Garland/Grand intersection. I am writing you today to let you know my opinion on the proposed changes at the Garland/Gaston/Grand ("3G") intersection. We would like to inform you of our support of the process (and subsequent result) surrounding the improvement to the 3G intersection. We believe that the public input process was fair, transparent, and that the result ("Option 2") is representative of the feedback provided by the public from those meetings. We further understand the following:

- There were 4 public input meetings dating back to May 2016
  - o These meetings were advertised through direct mail campaigns to nearby residents, posted on social media, neighborhood association pages, and covered by the Lakewood Advocate
  - We feel that adequate notice/coverage was provided by the various groups involved
- "Option 2" was selected by residents who took the time to go to the public input meetings beginning back in 2016
  - o 70% (14 of 20) of the tables chose some version of the "Reverse-T" intersection (8 tables chose Option 2, 3 tables chose Option 4, and 3 tables chose Option 5)
  - o 25% (5 of 20) of the tables voted for Option 1
  - o "Option 1" was among the 5 options presented the first time, but was not selected
- Option 1 would increase the wait time at 3G by 3-4x over Option 2
  - This will result in people cutting down side streets and overfilling neighborhood streets that were not intended to support the level of traffic
- 70% of the morning traffic currently takes Gaston from Garland
  - TxDOT has studied Option 1 and Option 2 and does not anticipate any additional traffic being driven onto Gaston from Garland as a result of Option 2 versus Option 1

We support the decision that has been made by the public and TxDOT through the public input process, which is "Option 2".

Please do not delay this much needed enhancement to the 3G intersection any further and continue the process that was selected by local residents during the public input meetings.

Thank you,

Jonathan Wood

Email to TxDOT: Lani.Marshall@txdot.gov

From: Lani Marshall <Lani.Marshall@txdot.gov>
Sent: Friday, November 09, 2018 2:20 PM

To: Jo Reno

**Cc:** Christine Polito; Michelle Raglon

**Subject:** RE: I support Options 2

**Attachments:** 3G\_Letter\_of\_Support\_(Individual).docx

Ms. Reno,

Thank you for taking the time and providing us with your comment. Please note that it will be included in the official project documentation.

Sincerely,

Lani Marshall



Lani Marshall, P.E., LEED AP Project Delivery Office/Schematics Development Supervisor (214)319-6585 (Direct)

From: Jo Reno

Sent: Thursday, November 08, 2018 5:07 PM

To: Lani Marshall

Subject: I support Options 2

This email originated from outside of the organization. Do not click links or open attachments unless you recognize the sender and know the content is safe.

My name is Jo Ann Reno

I live at

I support Option 2 and attaching the form letter. My Husband, Barry Reno, supports this option also.

I disapprove of the antics of the Yard Sign People.

Thank you.

Dear TxDOT,
My name is and I am a local resident impacted by the decisions made relating to the Gaston/Garland/Grand intersection. I am writing you today to let you know my opinion on the proposed changes at the Garland/Gaston/Grand ("3G") intersection. We would like to inform you of ou support of the process (and subsequent result) surrounding the improvement to the 3G intersection. We believe that the public input process was fair, transparent, and that the result ("Option 2") is representative of the feedback provided by the public from those meetings. We further understand the following:
There were 4 public input meetings dating back to May 2016
<ul> <li>These meetings were advertised through direct mail campaigns to nearby residents, posted on social media, neighborhood association pages, and covered by the Lakewood Advocate</li> </ul>
<ul> <li>We feel that adequate notice/coverage was provided by the various groups involved</li> </ul>
<ul> <li>"Option 2" was selected by residents who took the time to go to the public input meetings beginning back in 2016</li> </ul>
<ul> <li>70% (14 of 20) of the tables chose some version of the "Reverse-T" intersection (8 tables chose Option 2, 3 tables chose Option 4, and 3 tables chose Option 5)</li> </ul>
o 25% (5 of 20) of the tables voted for Option 1
<ul> <li>"Option 1" was among the 5 options presented the first time, but was not selected</li> </ul>
Option 1 would increase the wait time at 3G by 3-4x over Option 2
<ul> <li>This will result in people cutting down side streets and overfilling neighborhood streets that were not intended to support the level of traffic</li> </ul>
70% of the morning traffic currently takes Gaston from Garland
<ul> <li>TxDOT has studied Option 1 and Option 2 and does not anticipate any additional traffic being driven onto Gaston from Garland as a result of Option 2 versus Option 1</li> </ul>
We support the decision that has been made by the public and TxDOT through the public input process, which is "Option 2".
Please do not delay this much needed enhancement to the 3G intersection any further and continue the process that was selected by local residents during the public input meetings.
Thank you,

Email to TxDOT: Lani.Marshall@txdot.gov

#### **Christine Polito**

From: Michelle Raglon

Sent: Monday, November 12, 2018 1:36 PM

**To:** J. Richard Gallagher

Cc:Lani Marshall; Christine PolitoSubject:Re: 3-GOption 1 is the ONLY 1!

Follow Up Flag: Follow up Flag Status: Follow up

Yes, we followed the rules for public engagement and went beyond requirements with public involvement.

The presentation will be online after the meeting. Also, view <u>www.keepitmovingdallas.com</u> for project information.

Feel free to contact me.

I'll be in office after 2 today.

I sincerely believe this has been an open and thorough process.

Sent from my iPhone

On Nov 12, 2018, at 1:08 PM, J. Richard Gallagher

wrote:

This email originated from outside of the organization. Do not click links or open attachments unless you recognize the sender and know the content is safe.

Thanks very much Michelle. As you can tell this is a critical issue to my family and myself.

Thus, the repeated emails.

I had planned to attend the Arboretum meeting (and am encouraging my neighbors to do so). However, I have been assigned by the Dallas Bar Association to head up an event at the same time tomorrow. I can't say 'no'.

My neighbors are under the belief (as am I) that TxDOT did <u>not</u> request input from the residents whose property values, quality of life, and safety are being dramatically damaged. Speaking for myself & others, we receive any prior notice -- just a "done deal".

It's a straightforward question: <u>did TxDOT make its decision without prior notification or consultation with the affected residents?</u>

Perhaps you or one of the above-named members of your team can answer "Yes" or "No" before the meeting. Otherwise we will conclude that the answer can only be "No".

# J. Richard Gallagher



The information in this email is confidential and/or legally privileged. It is intended only for the use of the individual or entity named on this email. If you are not the intended recipient, you are hereby notified that any use, disclosure, copying, distributing or the taking of any action in reliance on the contents of this information is strictly prohibited!

In a message dated 11/12/2018 11:47:36 AM Central Standard Time, Michelle.Raglon@TxDOT.gov writes:

Mr. Gallagher, as with your other emails, I will forward your comments to the project team. Also, the history of the project will be detailed at the public hearing tomorrow night. I hope you are able to attend starting at 6 p.m. at the Arboretum, Rosine Hall.

Regards, Michelle

#### Michelle Raglon

**Public Information Officer** 

PIO Team Lead

**TxDOT Dallas District** 

214-320-4483

214-717-3347

www.txdot.gov

www.keepitmovingdallas.com

@TxDOTDallas

From: J. Richard Gallagher [

Sent: Monday, November 12, 2018 11:38 AM

To: Michelle Ragion

Subject: 3-G Option 1 is the ONLY 1!

This email originated from outside of the organization. Do not click links or open attachments unless you recognize the sender and know the content is safe.

I am a Junius Heights Resident and I oppose Option #2 as the 3G intersection re-development plan. Option #2 will direct additional commuter traffic into our neighborhood, causing cut through traffic on our streets and endangering the safety of our families.

Garland and Grand are State Highways. The is only one purpose for State Highways: TRAFFIC. Don't destroy residential neighborhoods.

I understand that txdot made its decision without consulting with the affected residents. Tell me that isn't true!

Thank you

#### J. Richard Gallagher Attorney at Law

From: Julia Woods

Sent: Saturday, November 10, 2018 10:21 AM

To: Lani Marshall

**Cc:** Christine Polito; Michelle Raglon **Subject:** Support Option 2 for 3G intersection

This email originated from outside of the organization. Do not click links or open attachments unless you recognize the sender and know the content is safe.

#### Dear TxDOT,

I am a local resident impacted by the decisions made relating to the Gaston/Garland/Grand intersection ("3G"). I am writing you today to let you know my opinion on the proposed changes at the 3G intersection. I believe that the prior public input process was fair and transparent, and that the result ("Option 2") is representative of the feedback provided by the public from those meetings.

I understand that there has been opposition to this decision, but I believe the overwhelming majority of residents impacted by the 3G intersection design have already spoken and expressed their support for Option 2. Please do not delay this much needed enhancement to the 3G intersection any further, and please continue the process that was selected by local residents during the public input meetings.

Thank you, Julia Woods

From: Lani Marshall <Lani.Marshall@txdot.gov>
Sent: Thursday, November 08, 2018 5:46 PM

To: Karen Bruning

Cc:Michelle Raglon; Christine PolitoSubject:RE: SUPPORT FOR OPTION #2Attachments:OPTION #2 SUPPORT.PDF

Ms. Bruning,

Please note that we have received your comment and we will include it in our project documentation.

I look forward seeing you at the public hearing.

Sincerely,

Lani Marshall



Lani Marshall, P.E., LEED AP Project Delivery Office/Schematics Development Supervisor 4777 U.S. Highway 80 Mesquite, Texas 75150-6643 (214)319-6585 (Direct)

From: Karen Bruning

Sent: Wednesday, November 07, 2018 9:38 PM

To: Lani Marshall

Subject: SUPPORT FOR OPTION #2

This email originated from outside of the organization. Do not click links or open attachments unless you recognize the sender and know the content is safe.

HI LANI, I HAVE ATTACHED MY SUPPORT LETTER. THANKS, KAREN BRUNING

Karen Bruning KLHB DESIGN INC

Dear TxDOT,

My name is Karen Bruning and I am a local resident impacted by the decisions made relating to the Gaston/Garland/Grand intersection. If am writing you today to let you know my opinion on the proposed changes at the Garland/Gaston/Grand ("3G") intersection. We would like to inform you of our support of the process (and subsequent result) surrounding the improvement to the 3G intersection. We believe that the public input process was fair, transparent, and that the result ("Option 2") is representative of the feedback provided by the public from those meetings. We further understand the following:

#### There were 4 public input meetings dating back to May 2016

- These meetings were advertised through direct mail campaigns to nearby residents, posted on social media, neighborhood association pages, and covered by the Lakewood Advocate
- We feel that adequate notice/caverage was provided by the various groups invalved

#### "Option 2" was selected by residents who took the time to go to the public input meetings beginning back in 2016

- 70% (14 of 20) of the tables chose some version of the "Reverse-T" intersection (8 tables chose Option 2, 3 tables chose Option 4, and 3 tables chose Option 5)
- o 25% (5 of 20) of the tables voted for Option 1
- "Option 1" was among the 5 options presented the first time, but was not selected

#### Option 1 would increase the wait time at 3G by 3-4x over Option 2

 This will result in people cutting down side streets and overfilling neighborhood streets that were not intended to support the level of traffic

#### 70% of the morning traffic currently takes Gaston from Garland

 TxDOT has studied Option 1 and Option 2 and does not anticipate any additional troffic being driven anta Gaston from Garland as a result of Option 2 versus Option 1

# We support the decision that has been made by the public and TxDOT through the public input pracess, which is "Option 2".

Please do not delay this much needed enhancement to the 3G intersection any further and continue the process that was selected by local residents during the public input meetings.

Thank you.

Email to TxDOT: Lani.Marshall@txdot.gov

Karin Bruning

From: Lani Marshall <Lani.Marshall@txdot.gov>
Sent: Thursday, November 08, 2018 2:52 PM

**To:** Mull, Katherine

Cc:Christine Polito; Michelle RaglonSubject:RE: 3G letter of support for Option 2Attachments:3G\_Letter\_of\_Support\_(Kat Mull).docx

Mr. & Mrs. Mull,

Thank you for your comment on the SH 78 intersection improvement project. Your comment will be included in our official project documentation.

I look forward meeting you at the public hearing next week.

Sincerely,

Lani



Lani Marshall, P.E., LEED AP Project Delivery Office/Schematics Development Supervisor 4777 U.S. Highway 80 Mesquite, Texas 75150-6643 (214)319-6585 (Direct)

From: Mull, Katherine

Sent: Thursday, November 08, 2018 2:22 PM

To: Lani Marshall

Subject: 3G letter of support for Option 2

This email originated from outside of the organization. Do not click links or open attachments unless you recognize the sender and know the content is safe.

Hi there! Attached please find a letter of support for Option 2. My husband and I both use Garland to Gaston to get to work each day as well as doctors' appointments at Baylor. Please do not adopt Option 1. It will dramatically increase our commute time, which, in turn will increase residential traffic in areas not intended to handle it and decrease property values on our side of the lake. I understand that the Option 1 proponents are quite vocal but they represent a very small minority of folks impacted by this decision. We appreciate your consideration on this important issue!

Best regards,

Kat	NΛ	ыl	Ī
Kаı	IVI	ш	ı

**CONFIDENTIALITY NOTICE:** The information in this email may be confidential and/or privileged. This email is intended to be reviewed by only the individual or organization named above. If you are not the intended recipient or an authorized representative of the intended recipient, you are hereby notified that any review, dissemination or copying of this email and its attachments, if any, or the information contained herein is prohibited. If you have received this email in error, please immediately notify the sender by return email and delete this email from your system.

Thank You.

Dear TxDOT,

My name is Katherine Mull and I am a local resident impacted by the decisions made relating to the Gaston/Garland/Grand intersection. I am writing you today to let you know my opinion on the proposed changes at the Garland/Gaston/Grand ("3G") intersection. We would like to inform you of our support of the process (and subsequent result) surrounding the improvement to the 3G intersection. We believe that the public input process was fair, transparent, and that the result ("Option 2") is representative of the feedback provided by the public from those meetings. We further understand the following:

#### • There were 4 public input meetings dating back to May 2016

- o These meetings were advertised through direct mail campaigns to nearby residents, posted on social media, neighborhood association pages, and covered by the Lakewood Advocate
- We feel that adequate notice/coverage was provided by the various groups involved

# • "Option 2" was selected by residents who took the time to go to the public input meetings beginning back in 2016

- o 70% (14 of 20) of the tables chose some version of the "Reverse-T" intersection (8 tables chose Option 2, 3 tables chose Option 4, and 3 tables chose Option 5)
- o 25% (5 of 20) of the tables voted for Option 1
- o "Option 1" was among the 5 options presented the first time, but was not selected

#### Option 1 would increase the wait time at 3G by 3-4x over Option 2

• This will result in people cutting down side streets and overfilling neighborhood streets that were not intended to support the level of traffic

#### • 70% of the morning traffic currently takes Gaston from Garland

 TxDOT has studied Option 1 and Option 2 and does not anticipate any additional traffic being driven onto Gaston from Garland as a result of Option 2 versus Option 1

# We support the decision that has been made by the public and TxDOT through the public input process, which is "Option 2".

Please do not delay this much needed enhancement to the 3G intersection any further and continue the process that was selected by local residents during the public input meetings.

Thank you,	
/s/ Katherine Mull	

Email to TxDOT: Lani.Marshall@txdot.gov

From: Lani Marshall <Lani.Marshall@txdot.gov>
Sent: Friday, November 09, 2018 6:06 PM

**To:** Katie Anderson

**Cc:** Christine Polito; Michelle Raglon **Subject:** RE: Letter regarding 3G intersection

**Attachments:** 3G Intersection - Support for Option #2.docx

Ms. Anderson,

Thank you for taking the time and providing us with your comment. Please note that it will be included in the official project documentation.

Sincerely,

Lani Marshall



Lani Marshall, P.E., LEED AP Project Delivery Office/Schematics Development Supervisor (214)319-6585 (Direct)

From: Katie Anderson

Sent: Thursday, November 08, 2018 12:24 PM

To: Lani Marshall

Subject: Letter regarding 3G intersection

This email originated from outside of the organization. Do not click links or open attachments unless you recognize the sender and know the content is safe.

Please see my attached letter. I hope that TxDOT will move forward with the plan that has been in progress for literally years. I have attended most of the meetings and believe Option #2 is the best offered. I know the folks on Gaston think they are going to have increased traffic, but that is not supported by any evidence, traffic counts, etc. From Highland on the Creek, where I live (by White Rock Spillway), I use Gaston to get most places I am going. That will be true regardless of the intersection except that if it is not fixed I will use Winsted and wind through Lakewood, which surely cannot be what our state leaders intend or believe to be safe or best for residents. Thank you, Katie

Dear TxDOT,

My name is Katie Anderson, and I am a local resident impacted by the decisions made relating to the Gaston/Garland/Grand intersection. I am writing you today to let you know my opinion on the proposed changes at the Garland/Gaston/Grand ("3G") intersection. We would like to inform you of our support of the process (and subsequent result) surrounding the improvement to the 3G intersection. We believe that the public input process was fair, transparent, and that the result ("Option 2") is representative of the feedback provided by the public from those meetings, *most of which I personally attended*. We further understand the following:

#### There were 4 public input meetings dating back to May 2016

- o These meetings were advertised through direct mail campaigns to nearby residents, posted on social media, neighborhood association pages, and covered by the Lakewood Advocate
- o We feel that adequate notice/coverage was provided by the various groups involved
- I attended most of these meetings

#### "Option 2" was selected by residents who took the time to go to the public input meetings beginning back in 2016

- o 70% (14 of 20) of the tables chose some version of the "Reverse-T" intersection (8 tables chose Option 2, 3 tables chose Option 4, and 3 tables chose Option 5)
- o 25% (5 of 20) of the tables voted for Option 1
- "Option 1" was among the 5 options presented the first time, but was not selected

#### Option 1 would increase the wait time at 3G by 3-4x over Option 2

 This will result in people cutting down side streets and overfilling neighborhood streets that were not intended to support the level of traffic

#### 70% of the morning traffic currently takes Gaston from Garland

 TxDOT has studied Option 1 and Option 2 and does not anticipate any additional traffic being driven onto Gaston from Garland as a result of Option 2 versus Option 1

# We support the decision that has been made by the public and TxDOT through the public input process, which is "Option 2".

Please do not delay this much needed enhancement to the 3G intersection any further and continue the process that was selected by local residents during the public input meetings.

Thank you,		
Katie Anderson,		
Ratie Allueison,		

From: Lani Marshall <Lani.Marshall@txdot.gov>
Sent: Friday, November 09, 2018 2:22 PM

To: Keri McCall

**Cc:** Christine Polito; Michelle Raglon **Subject:** RE: Letter of support for 3G Option 2

Ms. McCall,

Thank you for taking the time and providing us with your comment. Please note that it will be included in the official project documentation.

Sincerely,

Lani Marshall



Lani Marshall, P.E., LEED AP Project Delivery Office/Schematics Development Supervisor (214)319-6585 (Direct)

From: Keri McCall

Sent: Thursday, November 08, 2018 4:48 PM

To: Lani Marshall

Subject: Letter of support for 3G Option 2

This email originated from outside of the organization. Do not click links or open attachments unless you recognize the sender and know the content is safe.

# )/GRAND INTERSECTION; OPTION #2

"Option 2") is representative of the feedback provided by r support of the process (and subsequent result) surrounding section. We believe that the public input process was fair, and I am a local resident impacted by the decisions and/Grand intersection. I am writing you today to let you changes at the Garland/Gaston/Grand ("3G") intersection. 'e further understand the following:

# t meetings dating back to May 2016

ocial media, neighborhood association pages, and covered advertised through direct mail campaigns to nearby

notice/coverage was provided by the various groups

From: Lani Marshall <Lani.Marshall@txdot.gov>

**Sent:** Friday, November 09, 2018 2:18 PM

**To:** Kris Chelette

Cc:Christine Polito; Michelle RaglonSubject:RE: 3G Letter of Support OPTION 2!!!!!!Attachments:3G\_Letter\_of\_Support\_(Individual).pdf

#### Mr.Chelette,

Thank you for taking the time and providing us with your comment. Please note that it will be included in the official project documentation.

Sincerely,

Lani Marshall



Lani Marshall, P.E., LEED AP Project Delivery Office/Schematics Development Supervisor (214)319-6585 (Direct)

From: Kris Chelette (via Google Docs)

Sent: Thursday, November 08, 2018 5:22 PM

To: Lani Marshall

Subject: 3G Letter of Support OPTION 2!!!!!!

This email originated from outside of the organization. Do not click links or open attachments unless you recognize the sender and know the content is safe.

Kris Chelette has attached the following document:



#### 3G\_Letter\_of\_Support\_(Individual)

Please do not let the voices of a few overwhelm the many. Option 2 is the better option for relieving traffic congestion at Garland/Gaston/Grand. Option 1 will do nothing to decrease the flow of traffic onto Gaston. People will continue to take that route, just as they are now. The only difference will be how long people have to wait to get onto Gaston from Garland. We have the opportunity to fix this intersection. Please do not mess it up by choosing an inferior option to appease a handful of people.

Sincerely, Kristopher D Chelette Dear TxDOT,

My name is Kristopher D Chelette and I am a local resident impacted by the decisions made relating to the Gaston/Garland/Grand intersection. I am writing you today to let you know my opinion on the proposed changes at the Garland/Gaston/Grand ("3G") intersection. We would like to inform you of our support of the process (and subsequent result) surrounding the improvement to the 3G intersection. We believe that the public input process was fair, transparent, and that the result ("Option 2") is representative of the feedback provided by the public from those meetings. We further understand the following:

#### • There were 4 public input meetings dating back to May 2016

- These meetings were advertised through direct mail campaigns to nearby residents, posted on social media, neighborhood association pages, and covered by the Lakewood Advocate
- We feel that adequate notice/coverage was provided by the various groups involved

# • "Option 2" was selected by residents who took the time to go to the public input meetings beginning back in 2016

- o 70% (14 of 20) of the tables chose some version of the "Reverse-T" intersection (8 tables chose Option 2, 3 tables chose Option 4, and 3 tables chose Option 5)
- o 25% (5 of 20) of the tables voted for Option 1
- o "Option 1" was among the 5 options presented the first time, but was not selected

#### Option 1 would increase the wait time at 3G by 3-4x over Option 2

o This will result in people cutting down side streets and overfilling neighborhood streets that were not intended to support the level of traffic

#### • 70% of the morning traffic currently takes Gaston from Garland

 TxDOT has studied Option 1 and Option 2 and does not anticipate any additional traffic being driven onto Gaston from Garland as a result of Option 2 versus Option 1

# We support the decision that has been made by the public and TxDOT through the public input process, which is "Option 2".

Please do not delay this much needed enhancement to the 3G intersection any further and continue the process that was selected by local residents during the public input meetings.

Thank you,	
Kristopher D Chelette	

Email to TxDOT: Lani.Marshall@txdot.gov

From: Lani Marshall <Lani.Marshall@txdot.gov>
Sent: Friday, November 09, 2018 6:10 PM

**To:** Elizabeth Lamberson

Cc:Michelle Raglon; Christine PolitoSubject:RE: letter in support of option 2Attachments:letter in support of option 2

Ms. Lamberson,

Thank you for taking the time and providing us with your comment. Please note that it will be included in the official project documentation.

Sincerely,

Lani Marshall

Lani Marshall, P.E., LEED AP Project Delivery Office/Schematics Development Supervisor (214)319-6585 (Direct)

----Original Message-----

From: Elizabeth Lamberson

Sent: Thursday, November 08, 2018 11:56 AM

To: Lani Marshall

Subject: letter in support of option 2

This email originated from outside of the organization. Do not click links or open attachments unless you recognize the sender and know the content is safe.

Dear TxDOT,

My name is \_Liz Lamberson and I am a local resident impacted by the decisions made relating to the Gaston/Garland/Grand intersection. I am writing you today to let you know my opinion on the proposed changes at the Garland/Gaston/Grand ("3G") intersection. We would like to inform you of our support of the process (and subsequent result) surrounding the improvement to the 3G intersection. We believe that the public input process was fair, transparent, and that the result ("Option 2") is representative of the feedback provided by the public from those meetings. We further understand the following:

#### • There were 4 public input meetings dating back to May 2016

- o These meetings were advertised through direct mail campaigns to nearby residents, posted on social media, neighborhood association pages, and covered by the Lakewood Advocate
- o We feel that adequate notice/coverage was provided by the various groups involved

# • "Option 2" was selected by residents who took the time to go to the public input meetings beginning back in 2016

- o 70% (14 of 20) of the tables chose some version of the "Reverse-T" intersection (8 tables chose Option 2, 3 tables chose Option 4, and 3 tables chose Option 5)
- o 25% (5 of 20) of the tables voted for Option 1
- "Option 1" was among the 5 options presented the first time, but was not selected

#### Option 1 would increase the wait time at 3G by 3-4x over Option 2

o This will result in people cutting down side streets and overfilling neighborhood streets that were not intended to support the level of traffic

#### 70% of the morning traffic currently takes Gaston from Garland

 TxDOT has studied Option 1 and Option 2 and does not anticipate any additional traffic being driven onto Gaston from Garland as a result of Option 2 versus Option 1

# We support the decision that has been made by the public and TxDOT through the public input process, which is "Option 2".

Please do not delay this much needed enhancement to the 3G intersection any further and continue the process that was selected by local residents during the public input meetings.

Thank you,

Email to TxDOT: Lani.Marshall@txdot.gov

dam\_

From: Lynda Christian

Sent: Friday, November 09, 2018 6:07 PM

To: Lani Marshall

**Cc:** Michelle Raglon; Christine Polito

**Subject:** Re: Support of Option 2

This email originated from outside of the organization. Do not click links or open attachments unless you recognize the sender and know the content is safe.

Great. Thx for the reply as wasn't sure if you'd be able to open the letters.

Sent from my iPhone

On Nov 9, 2018, at 5:53 PM, Lani Marshall < Lani. Marshall@txdot.gov > wrote:

Mr. & Mrs. Christian,

Thank you for taking the time and providing us with your comment. Please note that it will be included in the official project documentation.

Sincerely,

Lani Marshall

<image001.jpg>
Lani Marshall, P.E., LEED AP
Project Delivery Office/Schematics Development Supervisor
(214)319-6585 (Direct)

From: lynda christian

Sent: Thursday, November 08, 2018 1:19 PM

To: Lani Marshall

Subject: Support of Option 2

This email originated from outside of the organization. Do not click links or open attachments unless you recognize the sender and know the content is safe.

Good afternoon-

My husband, Bill Christian, and I, Lynda Christian, live at

, and would like to express our support of Option 2 relating to the Garland/Gaston/Grand "3G" intersection. Attached you will find a signed letter from each of us expressing our desire for the City of Dallas to move forward with Option 2.

Thank you very much.

My name is And Chartestan and I am a local resident impacted by the decisions made relating to the Gaston/Garland/Grand intersection. I am writing you today to let you know my opinion on the proposed changes at the Garland/Gaston/Grand ("3G") intersection. We would like to inform you of our support of the process (and subsequent result) surrounding the improvement to the 3G intersection. We believe that the public input process was fair, transparent, and that the result ("Option 2") is representative of the feedback provided by the public from those meetings. We further understand the following:

- There were 4 public input meetings dating back to May 2016
  - These meetings were advertised through direct mail campaigns to nearby residents, posted on social media, neighborhood association pages, and covered by the Lakewood Advocate
  - We feel that adequate notice/coverage was provided by the various groups involved
- "Option 2" was selected by residents who took the time to go to the public input meetings beginning back in 2016
  - 70% (14 of 20) of the tables chose some version of the "Reverse-T" intersection (8 tables chose Option 2, 3 tables chose Option 4, and 3 tables chose Option 5)
  - o 25% (5 of 20) of the tables voted for Option 1
  - "Option 1" was among the 5 options presented the first time, but was not selected
- Option 1 would increase the wait time at 3G by 3-4x over Option 2
  - This will result in people cutting down side streets and overfilling neighborhood streets that were not intended to support the level of traffic
- 70% of the morning traffic currently takes Gaston from Garland
  - TxDOT has studied Option 1 and Option 2 and does not anticipate any additional traffic being driven onto Gaston from Garland as a result of Option 2 versus Option 1

We support the decision that has been made by the public and TxDOT through the public input process, which is "Option 2".

Please do not delay this much needed enhancement to the 3G intersection any further and continue the process that was

selected by local residents during the public input meetings.

Thank you,

Email to TxDOT: Lani.Marshall@txdot.gov

Gonda & Christian

Mail to TxDOT: TxDOT Dallas District Office - 4777 East

Highway 80, Mesquite, Texas 75150

Dear TxDOT,
My name is Will and Charlo Land I am a local resident impacted by the decisions made relating to the Gaston/Garland/Grand intersection. I am writing you today to let you know my opinion on the proposed changes at the Garland/Gaston/Grand ("3G") intersection. We would like to inform you of our support of the process (and subsequent result) surrounding the improvement to the 3G intersection. We believe that the public input process was fair, transparent, and that the result ("Option 2") is representative of the feedback provided by the public from those meetings. We further understand the following:

- There were 4 public input meetings dating back to May 2016
  - These meetings were advertised through direct mail campaigns to nearby residents, posted on social media, neighborhood association pages, and covered by the Lakewood Advocate
  - We feel that adequate notice/coverage was provided by the various groups involved
- "Option 2" was selected by residents who took the time to go to the public input meetings beginning back in 2016
  - 70% (14 of 20) of the tables chose some version of the "Reverse-T" intersection (8 tables chose Option 2, 3 tables chose Option 4, and 3 tables chose Option 5)
  - o 25% (5 of 20) of the tables voted for Option 1
  - "Option 1" was among the 5 options presented the first time, but was not selected
- Option I would increase the wait time at 3G by 3-4x over Option 2
  - This will result in people cutting down side streets and overfilling neighborhood streets that were not intended to support the level of traffic
- 70% of the morning traffic currently takes Gaston from Garland
  - TxDOT has studied Option 1 and Option 2 and does not anticipate any additional traffic being driven onto Gaston from Garland as a result of Option 2 versus Option 1

We support the decision that has been made by the public and TxDOT through the public input process, which is "Option 2".

Please do not delay this much needed enhancement to the 3G intersection any further and continue the process that was

selected by local residents during the public input meetings.

Thank, you,

Email to TxDOT: Lani, Marshall@txdot.gov

Mail to TxDOT: TxDOT Dallas District Office - 4777 East

Highway 80, Mesquite, Texas 75150

From: Lani Marshall <Lani.Marshall@txdot.gov>
Sent: Friday, November 09, 2018 2:19 PM

To: Mark Palmer

**Cc:** Christine Polito; Michelle Raglon

**Subject:** RE: 3G Letter of Support (Individual).docx **Attachments:** 3G Letter of Support (Individual).docx

Mr. Palmer,

No apologies is needed. Thank you for taking the time and providing us with your comment. Please note that it will be included in the official project documentation.

Sincerely,

Lani Marshall

Lani Marshall, P.E., LEED AP Project Delivery Office/Schematics Development Supervisor (214)319-6585 (Direct)

----Original Message-----

From: Mark Palmer [mailto

Sent: Thursday, November 08, 2018 5:19 PM

To: Lani Marshall

Subject: 3G Letter of Support (Individual).docx

This email originated from outside of the organization. Do not click links or open attachments unless you recognize the sender and know the content is safe.

Lani,

Sorry for the awkward cut and paste on a form letter, but I wanted you to know that I strongly support Option 2 on the 3G intersection upgrade. I understand a small group has hired a PR firm to oppose this option, but wanted you to know that I live in the Forest Hills neighborhood to the east of the intersection and that we support Option 2.

Finally, a big thank you to TxDOT for running a very inclusive and well-communicated process.

Best regards,

Mark Palmer



Dear TxDOT,
My name is and I am a local resident impacted by the decisions made relating to the Gaston/Garland/Grand intersection. I am writing you today to let you know my opinion on the proposed changes at the Garland/Gaston/Grand ("3G") intersection. We would like to inform you of our support of the process (and subsequent result) surrounding the improvement to the 3G intersection. We believe that the public input process was fair, transparent, and that the result ("Option 2") is representative of the feedback provided by the public from those meetings. We further understand the following:
There were 4 public input meetings dating back to May 2016
<ul> <li>These meetings were advertised through direct mail campaigns to nearby residents, posted on social media, neighborhood association pages, and covered by the Lakewood Advocate</li> </ul>
<ul> <li>We feel that adequate notice/coverage was provided by the various groups involved</li> </ul>
<ul> <li>"Option 2" was selected by residents who took the time to go to the public input meetings beginning back in 2016</li> </ul>
<ul> <li>70% (14 of 20) of the tables chose some version of the "Reverse-T" intersection (8 tables chose Option 2, 3 tables chose Option 4, and 3 tables chose Option 5)</li> </ul>
o 25% (5 of 20) of the tables voted for Option 1
<ul> <li>"Option 1" was among the 5 options presented the first time, but was not selected</li> </ul>
<ul> <li>Option 1 would increase the wait time at 3G by 3-4x over Option 2</li> </ul>
<ul> <li>This will result in people cutting down side streets and overfilling neighborhood streets that were not intended to support the level of traffic</li> </ul>
70% of the morning traffic currently takes Gaston from Garland
<ul> <li>TxDOT has studied Option 1 and Option 2 and does not anticipate any additional traffic being driven onto Gaston from Garland as a result of Option 2 versus Option 1</li> </ul>
We support the decision that has been made by the public and TxDOT through the public input process, which is "Option 2".
Please do not delay this much needed enhancement to the 3G intersection any further and continue the process that was selected by local residents during the public input meetings.
Thank you,

Email to TxDOT: Lani.Marshall@txdot.gov

From: Lani Marshall <Lani.Marshall@txdot.gov>
Sent: Friday, November 09, 2018 7:03 PM

To:Engram, Marta - DALLAS TXCc:Michelle Raglon; Christine PolitoSubject:RE: Gaston/Garland/grand intersectionAttachments:NOTSETScannedImage134545.pdf

Ms. Engram,

Thank you for taking the time and providing us with your comment. Please note that it will be included in the official project documentation.

Sincerely,

Lani Marshall



Lani Marshall, P.E., LEED AP Project Delivery Office/Schematics Development Supervisor (214)319-6585 (Direct)

From: Engram, Marta - DALLAS TX

Sent: Friday, November 09, 2018 2:34 PM

To: Lani Marshall

Subject: Gaston/Garland/grand intersection

This email originated from outside of the organization. Do not click links or open attachments unless you recognize the sender and know the content is safe.

Attached is my letter of support for Option 2. My family lives on Coronado Ave. south of Gaston and we are concerned about the amount of traffic that will cut through our neighborhood should option 1 be chosen.

Marta O. Engram
Senior Vice President
Private Client Advisor
NMLS # 535875
U.S. Trust, Bank of America Private Wealth Management
Merrill Lynch, Pierce, Fenner & Smith

Dear TxDOT,

My name is Marta Engram and I am a local resident impacted by the decisions made relating to the Gaston/Garland/Grand intersection. I am writing you today to let you know my opinion on the proposed changes at the Garland/Gaston/Grand ("3G") intersection. We would like to inform you of our support of the process (and subsequent result) surrounding the improvement to the 3G intersection. We believe that the public input process was fair, transparent, and that the result ("Option 2") is representative of the feedback provided by the public from those meetings. We further understand the following:

#### There were 4 public input meetings dating back to May 2016

- o These meetings were advertised through direct mail campaigns to nearby residents, posted on social media, neighbarhood association pages, and covered by the Lakewood Advocate
- We feel that adequate notice/coverage was provided by the various groups involved
- "Option 2" was selected by residents who took the time to go to the public input meetings beginning back in 2016
  - o 70% (14 of 20) of the tables chose some version of the "Reverse-T" intersection (8 tables chose Option 2, 3 tables chose Option 4, and 3 tables chose Option 5)
  - 25% (5 of 20) of the tables voted for Option 1
  - o "Option 1" was omong the 5 options presented the first time, but was not selected
- Option 1 would increase the wait time at 3G by 3-4x over Option 2
  - o This will result in people cutting down side streets and overfilling neighborhood streets that were not intended to support the level of traffic
- 70% of the morning traffic currently takes Gaston from Garland
  - TxDOT has studied Option 1 and Option 2 and does not anticipate any additional traffic being driven onto Gaston from Garland as a result of Option 2 versus Option 1

We support the decision that has been made by the public and TxDOT through the public input process, which is "Option 2".

Please do not delay this much needed enhancement to the 3G intersection any further and continue the process that was selected by local residents during the public input meetings.

Thank you,

Email to TxDOT: Lani.Marshall@txdot.gov

narta Cucaan

From: Lani Marshall < Lani.Marshall@txdot.gov>
Sent: Friday, November 09, 2018 6:16 PM

To: Hall, Mary Helen

**Cc:** Christine Polito; Michelle Raglon

**Subject:** RE: 3G Intersection - Support for Option 2

**Attachments:** MH Hall Letter of Support.pdf

Ms. Hall,

Thank you for taking the time and providing us with your comment. Please note that it will be included in the official project documentation.

Sincerely,

Lani Marshall



Lani Marshall, P.E., LEED AP Project Delivery Office/Schematics Development Supervisor (214)319-6585 (Direct)

From: Hall, Mary Helen

Sent: Thursday, November 08, 2018 10:40 AM

To: Lani Marshall

Subject: 3G Intersection - Support for Option 2

This email originated from outside of the organization. Do not click links or open attachments unless you recognize the sender and know the content is safe.

#### Good morning.

My name is Mary Helen Hall and I live near the Garland/Grand/Gaston intersection in east Dallas. My daily commute to and from work runs through this intersection. I was not able to attend any of the public meetings related to this project, but I have spoken with people who have and I have read about the various options that were presented at those meetings. I firmly believe that Option 2 is the best option for the intersection.

Please find attached a signed letter of support.

Thank you for your time.

**Mary Helen Hall** 

Senior Vice President, SEC Reporting Manager

Dear TxDOT,

- There were 4 public input meetings dating back to May 2016
  - These meetings were advertised through direct mail campaigns to nearby residents, posted on social media, neighborhood association pages, and covered by the Lakewood Advocate
  - We feel that adequote notice/coverage was provided by the various groups involved
- "Option 2" was selected by residents who took the time to go to the public input meetings beginning back in 2016
  - 70% (14 of 20) of the tables chose some version of the "Reverse-T" intersection (8 tables chose Option 2, 3 tables chase Option 4, and 3 tables chose Option 5)
  - c 25% (5 of 20) of the tobles voted for Option 1
  - "Option 1" was among the 5 options presented the first time, but was not selected
- Option 1 would increase the wait time at 3G by 3-4x over Option 2
  - This will result in people cutting down side streets and overfilling neighborhood streets that were not intended to support the level of traffic
- 70% of the morning traffic currently takes Gaston from Garland
  - TxDOT has studied Option 1 and Option 2 and does not anticipate any additional traffic being driven onto Gaston from Garland as a result of Option 2 versus Option 1

We support the decision that has been made by the public and TxDOT through the public input process, which is "Option 2".

Please do not delay this much needed enhancement to the 3G intersection any further and continue the process that was selected by local residents during the public input meetings.

Thank you,

Email to TxDOT: Lani.Marshall@txdot.gov

From: Lani Marshall <Lani.Marshall@txdot.gov>
Sent: Friday, November 09, 2018 6:07 PM

To: Mary Preussel

**Cc:** Christine Polito; Michelle Raglon **Subject:** RE: Please consider my letter

**Attachments:** 3G\_Letter\_of\_Support\_(Individual).docx

Ms. Preussel,

Thank you for taking the time and providing us with your comment. Please note that it will be included in the official project documentation.

Sincerely,

Lani Marshall



Lani Marshall, P.E., LEED AP Project Delivery Office/Schematics Development Supervisor (214)319-6585 (Direct)

From: Mary Preussel [

Sent: Thursday, November 08, 2018 12:22 PM

To: Lani Marshall

Subject: Please consider my letter

This email originated from outside of the organization. Do not click links or open attachments unless you recognize the sender and know the content is safe.

Please consider my letter for Option 2.

Thank you, Mary

**Mary Preussel** 



Dear TxDOT,

My name is Mary Preussel and I am a local resident impacted by the decisions made relating to the Gaston/Garland/Grand intersection. I am writing you today to let you know my opinion on the proposed changes at the Garland/Gaston/Grand ("3G") intersection. We would like to inform you of our support of the process (and subsequent result) surrounding the improvement to the 3G intersection. We believe that the public input process was fair, transparent, and that the result ("Option 2") is representative of the feedback provided by the public from those meetings. We further understand the following:

#### • There were 4 public input meetings dating back to May 2016

- o These meetings were advertised through direct mail campaigns to nearby residents, posted on social media, neighborhood association pages, and covered by the Lakewood Advocate
- We feel that adequate notice/coverage was provided by the various groups involved

# • "Option 2" was selected by residents who took the time to go to the public input meetings beginning back in 2016

- o 70% (14 of 20) of the tables chose some version of the "Reverse-T" intersection (8 tables chose Option 2, 3 tables chose Option 4, and 3 tables chose Option 5)
- o 25% (5 of 20) of the tables voted for Option 1
- o "Option 1" was among the 5 options presented the first time, but was not selected

#### Option 1 would increase the wait time at 3G by 3-4x over Option 2

o This will result in people cutting down side streets and overfilling neighborhood streets that were not intended to support the level of traffic

#### • 70% of the morning traffic currently takes Gaston from Garland

 TxDOT has studied Option 1 and Option 2 and does not anticipate any additional traffic being driven onto Gaston from Garland as a result of Option 2 versus Option 1

# We support the decision that has been made by the public and TxDOT through the public input process, which is "Option 2".

Please do not delay this much needed enhancement to the 3G intersection any further and continue the process that was selected by local residents during the public input meetings.

Thank you,	
Mary Preussel	

Email to TxDOT: Lani.Marshall@txdot.gov

From: Lani Marshall <Lani.Marshall@txdot.gov>
Sent: Friday, November 09, 2018 2:13 PM

To:

**Cc:** Christine Polito; Michelle Raglon

**Subject:** RE: We support option 2

Ms. Schaar,

Thank you for taking the time and providing us with your comment. Please note that it will be included in the official project documentation.

Sincerely,

Lani Marshall



Lani Marshall, P.E., LEED AP Project Delivery Office/Schematics Development Supervisor (214)319-6585 (Direct)

From:

Sent: Thursday, November 08, 2018 7:55 PM

To: Lani Marshall

Subject: We support option 2

This email originated from outside of the organization. Do not click links or open attachments unless you recognize the sender and know the content is safe.

#### Gaston/Garland/Grand Intersection; Option #2

#### Dear TxDOT,

My name is Mary Schaar and I am a local resident who lives on Garland rd. And we are impacted by the decisions made relating to the Gaston/Garland/Grand intersection. I am writing you today to let you know my opinion on the proposed changes at the Garland/Gaston/Grand ("3G") intersection. We would like to inform you of our support of the process (and subsequent result) surrounding the improvement to the 3G intersection. We believe that the public input process was fair, transparent, and that the result ("Option 2") is representative of the feedback provided by the public from those meetings. We further understand the following:

• There were 4 public input meetings dating back to May 2016

- o These meetings were advertised through direct mail campaigns to nearby residents, posted on social media, neighborhood association pages, and covered by the Lakewood Advocate
- o We feel that adequate notice/coverage was provided by the various groups involved

# • "Option 2" was selected by residents who took the time to go to the public input meetings beginning back in 2016

- o 70% (14 of 20) of the tables chose some version of the "Reverse-T" intersection (8 tables chose Option 2, 3 tables chose Option 4, and 3 tables chose Option 5)
- o 25% (5 of 20) of the tables voted for Option 1
- o "Option 1" was among the 5 options presented the first time, but was not selected
- Option 1 would increase the wait time at 3G by 3-4x over Option 2
  - o This will result in people cutting down side streets and overfilling neighborhood streets that were not intended to support the level of traffic
- 70% of the morning traffic currently takes Gaston from Garland
  - o TxDOT has studied Option 1 and Option 2 and does not anticipate any additional traffic being driven onto Gaston from Garland as a result of Option 2 versus Option 1

# We support the decision that has been made by the public and TxDOT through the public input process, which is "Option 2".

Please do not delay this much needed enhancement to the 3G intersection any further and continue the process that was selected by local residents during the public input meetings.

Thank you,

Mary Schaar

From: Matthew MacGregor

**Sent:** Monday, October 15, 2018 1:22 PM

To: Lani Marshall

**Cc:** Dan Perge; Christine Polito; Michelle Raglon

Subject: Re: State Highway (SH) 78 (Garland Road/East Grand Avenue) At Gaston Avenue - CSJ

0009-02-067

Attachments: Public Hearing SH 78 at Gaston - MacGregor 10-15-2018.pdf

Follow Up Flag: Follow up Flag Status: Flagged

This email originated from outside of the organization. Do not click links or open attachments unless you recognize the sender and know the content is safe.

I made a small correction.

Please use this set of comments.

I inserted the word explored.

Matt

From: Lani Marshall < Lani.Marshall@txdot.gov> Sent: Monday, October 15, 2018 9:06 AM

To: Matthew MacGregor

Cc: Dan Perge; Christine Polito; Michelle Raglon

Subject: RE: State Highway (SH) 78 (Garland Road/East Grand Avenue) At Gaston Avenue - CSJ 0009-02-067

Mr. MacGregor,

Many thanks for your comments in regards to the subjected project. We look forward seeing you at the public hearing.

Sincerely,



Lani Marshall, P.E., LEED AP Project Delivery Office/Schematics Supervisor 4777 U.S. Highway 80 Mesquite, Texas 75150-6643 (214)319-6585 (Direct) From: Matthew MacGregor

Sent: Sunday, October 14, 2018 11:18 PM

To: Lani Marshall

Cc: Matthew MacGregor; Dan Perge

Subject: State Highway (SH) 78 (Garland Road/East Grand Avenue) At Gaston Avenue - CSJ 0009-02-067

This email originated from outside of the organization. Do not click links or open attachments unless you recognize the sender and know the content is safe.

My written comments are attached.

I plan to attend if my schedule permits.

The schematic looks clean, similar and improved in the South to West corner.

Matt

,....

A Texas Department of Transportation (TxDOT) message



November 13<sup>th</sup>, 2018

#### Written Comments:

We are at this hearing to discuss Option 2. I support Option 2 as presented for roadway geometrics and operations. Although Option 1 is not presented, I support it as well from a roadway geometric and operational standpoint. My remaining comments can be addresses in design and construction for either option.

I looked at the revised right turn corner from Gaston to Grand it is tighter and will improve operations and the pedestrian crossing. The Grand to Gaston Radius was kept tighter as well. This will force traffic to slow when they have the green light. By having all streets change names at this spot it is only fair to have all at a signalized stop. No one will remember you used to be able to go straight. TxDOT might consider connecting the two driveways between THE LOT and neighbor to facilitate parking loss and access. The signal at Tucker seems to work. I have not driven it during peak times.

Given the restraints of the existing ROW It is about as Bike and Pedestrian friendly as you can get. It could be better if a USE EASEMENT were provided by the property owners. TxDOT and the City provide the infrastructure for a full width better lane/path for Bikes to be off the road path if chosen. This is not a place for a bicyclist to make up time. Slow down and appreciate the revitalized urban corner.

This project is about the 3G. This project is not about Gaston Road. This project transitions between Westshore and Tucker with that future project. What has been completed for Matilda parallel to Greenville seems to work. Traffic studies and a pilot stripping program might be in order. See if that concept can work here.

Opportunities for landscaping and gateway amenities are limited. However, that is not true at the Intersections, bridges and the Bike Underpass. Painting and surface applications are cost affective as upgrades for retaining walls, sidewalk walls, the existing center bent, new abutment walls, and creative noncrash exposed bridge railings could be explored. An aesthetic option board already exists as a menu of sorts. Pavers and stamped asphalt patterns are possible. Other intersections of less prominence are upgraded. Why not the 3G.

All overhead Utilities should be relocated at a shared expense in some manner to behind existing properties or buried.

Traffic control and sequence of work could also benefit from some creativity to shorten the overall construction time. I propose a CONTINUOUS FLOW INTERSECTION (CFI) timed with intermittent signals for slowing or stops to regulate traffic. This is a TCP conspired approach. It may necessitate using some of the USE EASEMENT if the that can be worked out. Access to property owners is essential. Total construction time needs to be minimized. Used just during construction.

This Intersection is one of the first in the city to form in the early 1900's. It should rebound, economically in its approach to be reborn on its 100 birthday. Close enough anyway. Complete streets in some form can work. The project cannot extend past Winslow. Environmental concerns and issues will delay the project. Widening the bridges is not ideal, but reconstruction opens other cans of worm.

With luck, wishes, prayers, medicine, faith and hope I will see the completed project.

Matthew MacGregor,		Home -
Retired TxDOT - 28 years and 2 months.		Cell -
Consultant - 2 firms 5 years (rounded off)	Email -	
TRB Managed Lane Committee Member	•	

From: Lani Marshall <Lani.Marshall@txdot.gov>
Sent: Friday, November 09, 2018 6:15 PM

To: Melissa Ogden

Cc:Michelle Raglon; Christine PolitoSubject:RE: Gaston/Garland/Grand Option #2Attachments:Garland Gaston Grand letter.pdf

Ms. Ogden,

Thank you for taking the time and providing us with your comment. Please note that it will be included in the official project documentation.

Sincerely,

Lani Marshall



Lani Marshall, P.E., LEED AP Project Delivery Office/Schematics Development Supervisor (214)319-6585 (Direct)

From: Melissa Ogden [mailto

Sent: Thursday, November 08, 2018 10:56 AM

To: Lani Marshall

Subject: Gaston/Garland/Grand Option #2

This email originated from outside of the organization. Do not click links or open attachments unless you recognize the sender and know the content is safe.

Attached is my letter of support for the Gaston/Garland/Grand Option #2. I am a resident of Lochwood in East Dallas and I work at the Texas A&M College of Dentsitry, which is located at 3302 Gaston Avenue so I travel through that intersection everyday.

Thank you.,

Dear TxDOT,

My name is Melissa Ogden and I am a local resident impacted by the decisions made relating to the Gaston/Garland/Grand intersection. I am writing you today to let you know my opinion on the proposed changes at the Garland/Gaston/Grand ("3G") intersection. We would like to inform you of our support of the process (and subsequent result) surrounding the improvement to the 3G intersection. We believe that the public input process was fair, transparent, and that the result ("Option 2") is representative of the feedback provided by the public from those meetings. We further understand the following:

- There were 4 public input meetings dating back to May 2016
  - These meetings were advertised through direct mail campaigns to nearby residents, posted on social media, neighborhood association pages, and covered by the Lakewood Advocate
  - We feel that adequate notice/coverage was provided by the various groups involved
- "Option 2" was selected by residents who took the time to go to the public input meetings beginning back in 2016
  - 70% (14 of 20) of the tables chose some version of the "Reverse-T" intersection (8 tables chose Option 2, 3 tables chose Option 4, and 3 tables chose Option 5)
  - o 25% (5 of 20) of the tables voted for Option 1
  - o "Option 1" was among the 5 options presented the first time, but was not selected
- Option 1 would increase the wait time at 3G by 3-4x over Option 2
  - This will result in people cutting down side streets and overfilling neighborhood streets that were not intended to support the level of traffic
- 70% of the morning traffic currently takes Gaston from Garland
  - TxDOT has studied Option 1 and Option 2 and does not anticipate any additional traffic being driven onto Gaston from Garland as a result of Option 2 versus Option 1

We support the decision that has been made by the public and TxDOT through the public input process, which is "Option 2".

Please do not delay this much needed enhancement to the 3G intersection any further and continue the process that was selected by local residents during the public input meetings.

Thank you,

Email to TxDOT: Lani.Marshall@txdot.gov

From: Lani Marshall < Lani.Marshall@txdot.gov>
Sent: Friday, November 09, 2018 11:25 AM

To: Michael Szczachor

**Cc:** Christine Polito; Michelle Raglon

**Subject:** RE: 3G Letter of Support

**Attachments:** 3G\_Letter\_of\_Support\_Michael Szczachor.pdf

Mr.Szczachor,

Thank you for taking the time and providing us with your comment. Please note that it will be included in the official project documentation.

Sincerely,

Lani Marshall



Lani Marshall, P.E., LEED AP Project Delivery Office/Schematics Development Supervisor (214)319-6585 (Direct)

From: Michael Szczachor [

Sent: Friday, November 09, 2018 9:47 AM

To: Lani Marshall

Subject: 3G Letter of Support

This email originated from outside of the organization. Do not click links or open attachments unless you recognize the sender and know the content is safe.

Good Morning Lani,

Please see my attached letter in support of Option 2 for the 3G project.

Thank you,

**Michael Szczachor** | Director of Sales & Operations **Peerless** | **CCA Combustion Systems** 

Dear TxDOT,

My name is Michael Szczachor and I am a local resident impacted by the decisions made relating to the Gaston/Garland/Grand intersection. I am writing you today to let you know my opinion on the proposed changes at the Garland/Gaston/Grand ("3G") intersection. We would like to inform you of our support of the process (and subsequent result) surrounding the improvement to the 3G intersection. We believe that the public input process was fair, transparent, and that the result ("Option 2") is representative of the feedback provided by the public from those meetings. We further understand the following:

#### • There were 4 public input meetings dating back to May 2016

- o These meetings were advertised through direct mail campaigns to nearby residents, posted on social media, neighborhood association pages, and covered by the Lakewood Advocate
- o We feel that adequate notice/coverage was provided by the various groups involved

## • "Option 2" was selected by residents who took the time to go to the public input meetings beginning back in 2016

- o 70% (14 of 20) of the tables chose some version of the "Reverse-T" intersection (8 tables chose Option 2, 3 tables chose Option 4, and 3 tables chose Option 5)
- o 25% (5 of 20) of the tables voted for Option 1
- "Option 1" was among the 5 options presented the first time, but was not selected

#### Option 1 would increase the wait time at 3G by 3-4x over Option 2

o This will result in people cutting down side streets and overfilling neighborhood streets that were not intended to support the level of traffic

#### 70% of the morning traffic currently takes Gaston from Garland

 TxDOT has studied Option 1 and Option 2 and does not anticipate any additional traffic being driven onto Gaston from Garland as a result of Option 2 versus Option 1

## We support the decision that has been made by the public and TxDOT through the public input process, which is "Option 2".

Please do not delay this much needed enhancement to the 3G intersection any further and continue the process that was selected by local residents during the public input meetings.

Thank you,

Email to TxDOT: Lani.Marshall@txdot.gov

#### **Christine Polito**

From: Michelle Raglon

Sent: Wednesday, October 31, 2018 4:02 PM

To: Barbara Velhum

**Subject:** RE: Gaston and Garland INtersection

Ms. Velhum, Thank you for your interest and concern about the Garland/Gaston/Grand road improvement project. TxDOT will hold a formal public hearing on this project on November 13, 2018. I hope you will be able to participate. Staff will make the best engineering decision on the project with the least amount of impacts on the community.

Voting on road projects is not a part of the process, however, a formal public hearing will be scheduled where citizens can voice their comments in writing and from the microphone. TxDOT has held several public and stakeholder meetings over past years.

In the meantime, I will forward your email to the project team.

Visit: http://www.keepitmovingdallas.com/sites/default/files/docs/3G PM Final%20Presentation%20011118.pdf

Regards, Michelle Raglon

#### Michelle Raglon

Public Information Officer PIO Team Lead TxDOT Dallas District 214-320-4483 214-717-3347

www.txdot.gov www.keepitmovingdallas.com @TxDOTDallas

From: Barbara Velhum

Sent: Sunday, October 28, 2018 7:57 AM

To: Michelle Raglon

Subject: Gaston and Garland INtersection

This email originated from outside of the organization. Do not click links or open attachments unless you recognize the sender and know the content is safe.

#### I support Option #1

I am a East Dallas Resident and I oppose Option #2 as the 3G intersection re-development plan. Option #2 will direct additional commuter traffic into our neighborhood, causing cut through traffic on our streets and endangering the safety of our families.

Option #1 is the best choice for all of East Dallas because it maintains a straight alignment for Garland/Grand and better balances traffic volumes through the intersection.

Thank you,

Barbara Velhum

From: Lani Marshall < Lani.Marshall@txdot.gov>
Sent: Friday, November 09, 2018 6:04 PM

To: Muditha Karunatileka

**Cc:** Michelle Raglon; Christine Polito

**Subject:** RE: My comments about the Garland/Gaston/Grand intersection

Attachments: Garland Gaston 3G\_Letter\_of\_Support\_(Individual).docx

Muditha,

Thank you for taking the time and providing us with your comment. Please note that it will be included in the official project documentation.

Sincerely,

Lani Marshall



Lani Marshall, P.E., LEED AP Project Delivery Office/Schematics Development Supervisor (214)319-6585 (Direct)

From: Muditha Karunatileka

Sent: Thursday, November 08, 2018 12:50 PM

To: Lani Marshall

Subject: My comments about the Garland/Gaston/Grand intersection

This email originated from outside of the organization. Do not click links or open attachments unless you recognize the sender and know the content is safe.

Lani, I have attached a letter about my position on the proposed changes at the Garland/Gaston/Grand intersection. I do want to emphasize the following point, in addition to my full support of Option 2.

The proponents of Option 1 have not fully evaluated, nor understood the very real possibility of significant traffic through the neighborhood of Lakewood (via Winsted) if the Garland/Gaston intersection becomes traffic clogged due to only one lane from Garland Road to Gaston.

#### Muditha Karunatileka

Dear TxDOT,

My name is Muditha Karunatileka, and I reside at 8431 Santa Clara Drive, Dallas. I am a local resident impacted by the decisions made relating to the Gaston/Garland/Grand intersection. I am writing you today to let you know my opinion on the proposed changes at the Garland/Gaston/Grand ("3G") intersection. We would like to inform you of our support of the process (and subsequent result) surrounding the improvement to the 3G intersection. We believe that the public input process was fair, transparent, and that the result ("Option 2") is representative of the feedback provided by the public from those meetings. Furthermore, the proponents of Option 1 have not fully evaluated, nor understood the very real possibility of significant traffic through Lakewood (via Winsted) if the Garland/Gaston intersection becomes traffic clogged due to only one lane from Garland Road to Gaston. We further understand the following:

#### There were 4 public input meetings dating back to May 2016

- These meetings were advertised through direct mail campaigns to nearby residents, posted on social media, neighborhood association pages, and covered by the Lakewood Advocate
- We feel that adequate notice/coverage was provided by the various groups involved

## • "Option 2" was selected by residents who took the time to go to the public input meetings beginning back in 2016

- o 70% (14 of 20) of the tables chose some version of the "Reverse-T" intersection (8 tables chose Option 2, 3 tables chose Option 4, and 3 tables chose Option 5)
- o 25% (5 of 20) of the tables voted for Option 1
- o "Option 1" was among the 5 options presented the first time, but was not selected

#### Option 1 would increase the wait time at 3G by 3-4x over Option 2

o This will result in people cutting down side streets and overfilling neighborhood streets that were not intended to support the level of traffic

#### • 70% of the morning traffic currently takes Gaston from Garland

TxDOT has studied Option 1 and Option 2 and does not anticipate any additional traffic being driven onto Gaston from Garland as a result of Option 2 versus Option 1

## We support the decision that has been made by the public and TxDOT through the public input process, which is "Option 2".

Please do not delay this much needed enhancement to the 3G intersection any further and continue the process that was selected by local residents during the public input meetings.

Thank you in advance.

Email to TxDOT: Lani.Marshall@txdot.gov

From: Joshua Geyer

Sent: Wednesday, November 07, 2018 7:54 AM

**To:** Michelle Neeley

**Subject:** FW: CSJ: 0009-02-067 SH 78 at Gaston Intersection Improvement Project Public Hearing

**Attachments:** for you 2.pdf

Follow Up Flag: Follow up Flag Status: Flagged

Michelle,

Could you please place this comment with the other Public Hearing comments?

Thanks, Josh

**From:** Christine Polito [mailto:Christine.Polito@txdot.gov]

**Sent:** Tuesday, November 06, 2018 4:41 PM **To:** Joshua Geyer < jgeyer@cpyi.com>

Subject: FW: CSJ: 0009-02-067 SH 78 at Gaston Intersection Improvement Project Public Hearing

Please include this in the public hearing documentation.

From: Lani Marshall

Sent: Tuesday, November 06, 2018 4:27 PM

To: Christine Polito; Dan Perge; Travis Campbell; Lacey Rodgers

Subject: FW: CSJ: 0009-02-067 SH 78 at Gaston Intersection Improvement Project Public Hearing

FYI.

From: Lani Marshall

Sent: Tuesday, November 06, 2018 4:26 PM

To: 'nancy wilson' Cc: Michelle Raglon

Subject: RE: CSJ: 0009-02-067 SH 78 at Gaston Intersection Improvement Project Public Hearing

Ms. Wilson,

Please note that our office did not develop or send out the attached document. I am not sure who developed or was responsible for the documentation.

Thanks!

Lani

Lani Marshall, P.E., LEED AP Project Delivery Office/Schematics 4777 U.S. Highway 80 Mesquite, Texas 75150-6643 (214)319-6585 (Direct)

From: nancy wilson

Sent: Tuesday, November 06, 2018 4:16 PM

To: Lani Marshall

Subject: Re: CSJ: 0009-02-067 SH 78 at Gaston Intersection Improvement Project Public Hearing

This email originated from outside of the organization. Do not click links or open attachments unless you recognize the sender and know the content is safe.

Thank you. Is your office also the one sending this out to everyone? If so, referring to others as (distracting) is not appropriate.

Nancy F. Wilson

On Tue, Nov 6, 2018 at 4:13 PM Lani Marshall < Lani.Marshall@txdot.gov > wrote:

Good Afternoon,

Friendly reminder of our upcoming public hearing.

Thank you for your interest in the State Highway (SH) 78 (Garland Road/East Grand Avenue) at Gaston Avenue Intersection Improvements in Dallas County, Texas.

The Texas Department of Transportation (TxDOT) invites you to join us at the upcoming public hearing.

Tuesday, November 13, 2018

at the Dallas Arboretum - Rosine Hall

### 8525 Garland Road

### Dallas, TX 75218.

Open House: 6:00 p.m. – 7:00 p.m.

Formal Hearing: beginning at 7:00 p.m.

Please see a	ttached 1	public he	earing noti	ice and v	enue map f	for more	information.

Sincerely,

×	-	 v			

Lani Marshall, P.E., LEED AP

Project Delivery Office/Schematics

4777 U.S. Highway 80

Mesquite, Texas 75150-6643

(214)319-6585 (Direct)



# GARLAND/GASTON/GRAND ("3G") INTERSECTION Support for Preferred Option 2

We support the process (and subsequent result) surrounding the improvement to the Gaston/Garland/Grand ("3G") intersection in East Dallas. We believe that the public input process was fair, transparent, and that the result "Option 2" is representative of the feedback provided by the public from those meetings. We further understand the following:

- Option 2 has the largest green space to enhance beautification of the gateway to our area whereas the LCFRT is advocating for smaller green space at 3G.
- Option 2 has the shortest crosswalks thus making pedestrian/cyclist navigation less dangerous
  while the option 1 creates "islands" in the middle of the intersection where people will be
  stranded during the 5 traffic light cycles.
- Option 2 has fewer traffic light cycles (3 compared to 5 with LCRFT's option 1), thus making it
  more efficient for automobiles AND safer for pedestrians. MORE traffic lights make it MORE
  complicated for everyone!
- Option 2 has less waiting time for drivers [5.3 seconds as opposed to 30.5 seconds with LCRFT's option 1 (8.1 seconds currently)]. Once more, with a 30.5 second delay (over 3 times more than what it is now!) that the LCFRT advocates, it will inevitably force traffic from Garland Road to start using Winsted as a reliever route. Thereby increasing traffic on Loving, White Rock Road, Lakeshore, and the entire Lakewood neighborhood near White Rock Lake.
- Option 2 is ½ million dollars cheaper than what the LCFRT (distracting yard sign campaign) is advocating.
- Option 2 was selected by residents, businesses, and stakeholders who took the time to go to the public input meetings beginning back in 2016
- 70% (14 of 20) of the tables at the public meetings chose some version of the "Reverse-T" intersection (8 tables chose Option 2, 3 tables chose Option 4, and 3 tables chose Option 5)
- . The natural flow shows that 70% of current morning traffic takes Gaston from Garland
- TxDOT has studied Option 1 and Option 2 and does not anticipate any additional traffic being driven onto Gaston from Garland as a result of Option 2 versus Option 1.

Please do not delay this much needed enhancement to the 3G intersection any further and allow TxDOT to continue the process that was selected by your constituents during the public input meetings.

We support the process that led to the decision that was made by the public and TxDOT through the public input process (also known as "Option 2").

Thank you	
Signed:	
Address:	Zip:

From: Lani Marshall <Lani.Marshall@txdot.gov>
Sent: Friday, November 09, 2018 2:17 PM

To: Nellie Gerard

**Cc:** Michelle Raglon; Christine Polito

**Subject:** RE: GASTON/GARLAND/GRAND INTERSECTION; OPTION #2

**Attachments:** 3G intersectn ltr Nov 2018.pdf

Ms. Gerard,

Thank you for taking the time and providing us with your comment. Please note that it will be included in the official project documentation.

Sincerely,

Lani Marshall



Lani Marshall, P.E., LEED AP Project Delivery Office/Schematics Development Supervisor (214)319-6585 (Direct)

From: Nellie Gerard

Sent: Thursday, November 08, 2018 5:32 PM

To: Lani Marshall

Subject: GASTON/GARLAND/GRAND INTERSECTION; OPTION #2

This email originated from outside of the organization. Do not click links or open attachments unless you recognize the sender and know the content is safe.

Attached is my letter of support for Option #2 for the 3G intersection referenced above.

Thank you.

Nellie J Gerard

November 8, 2018

Dear TxDOT,

My name is Nellie J Gerard and I am a local resident impacted by the decisions made relating to the Gaston/Garland/Grand intersection. I am writing you today to let you know my opinion on the proposed changes at the Garland/Gaston/Grand ("3G") intersection. We would like to inform you of our support of the process (and subsequent result) surrounding the improvement to the 3G intersection. We believe that the public input process was fair, transparent, and that the result ("Option 2") is representative of the feedback provided by the public from those meetings. We further understand the following:

- There were 4 public input meetings dating back to May 2016
  - These meetings were advertised through direct moil campaigns to nearby residents, posted on social media, neighborhood association pages, and covered by the Lakewood Advocate
  - We feel that adequate notice/coverage was provided by the various groups involved
- "Option 2" was selected by residents who took the time to go to the public input meetings beginning back in 2016
  - 70% (14 of 20) of the tables chose some version of the "Reverse-T" intersection (8 tables chose Option 2, 3 tables chase Option 4, and 3 tables chose Option 5)
  - 25% (5 of 20) of the tables voted for Option 1
  - "Option 1" was among the 5 options presented the first time, but was not selected
- Option 1 would increase the wait time at 3G by 3-4x over Option 2
  - This will result in people cutting down side streets and overfilling neighborhood streets that were not intended to support the level of traffic
- 70% of the morning traffic currently takes Gaston from Garland
  - TxDOT has studied Optian 1 and Optian 2 and does not anticipate any additional traffic being driven onto Gaston from Garland as a result of Option 2 versus Option 1

We support the decision that has been made by the public and TxDOT through the public input process, which is "Option 2".

Please do not delay this much needed enhancement to the 3G intersection any further and continue the process that was selected by local residents during the public input meetings.

Nellie J Gerard

Thank you,

Email to TxDOT: Lani.Marshall@txdot.gov

From: Lani Marshall < Lani.Marshall@txdot.gov>
Sent: Friday, November 09, 2018 11:30 AM

**To:** pblaydes

**Cc:** Christine Polito; Michelle Raglon

**Subject:** RE: CSJ: 0009-02-067 SH 78 at Gaston Intersection Improvement Project Public Hearing

#### Good Morning Mr. Blaydes,

At the public hearing sign in table, our staff will be passing out a packet of information, included in the packet will be a yellow sheet for folks who are interested to speak at the public hearing. Each speaker will be allotted 3 minutes to speak.

Hope this helps!

Lani



Lani Marshall, P.E., LEED AP Project Delivery Office/Schematics Development Supervisor (214)319-6585 (Direct)

From: pblaydes

Sent: Friday, November 09, 2018 9:20 AM

To: Lani Marshall

Subject: Re: CSJ: 0009-02-067 SH 78 at Gaston Intersection Improvement Project Public Hearing

This email originated from outside of the organization. Do not click links or open attachments unless you recognize the sender and know the content is safe.

#### Good morning Lani,

I'm the president of a neighborhood association on Garland road and a few folks have asked if they need to sign up to speak or what the best method to notify y'all that they would like to speak. Any info I can pass along to them would greatly appreciated.

Thanks,

Patrick Blaydes

Sent from my iPhone

On Nov 6, 2018, at 4:12 PM, Lani Marshall < Lani.Marshall@txdot.gov > wrote:

Good Afternoon,

Friendly reminder of our upcoming public hearing.

Thank you for your interest in the State Highway (SH) 78 (Garland Road/East Grand Avenue) at Gaston Avenue Intersection Improvements in Dallas County, Texas.

The Texas Department of Transportation (TxDOT) invites you to join us at the upcoming public hearing.

Tuesday, November 13, 2018 at the Dallas Arboretum – Rosine Hall 8525 Garland Road Dallas, TX 75218.

Open House: 6:00 p.m. – 7:00 p.m. Formal Hearing: beginning at 7:00 p.m.

Please see attached public hearing notice and venue map for more information.

Sincerely,

#### <image001.jpg>

Lani Marshall, P.E., LEED AP Project Delivery Office/Schematics 4777 U.S. Highway 80 Mesquite, Texas 75150-6643 (214)319-6585 (Direct)

A Texas Department of Transportation (TxDOT) message



<CSJ 0009-02-067 SH 78 PH Venue Map\_FINAL.PDF>

<CSJ 0009-02-067 SH 78 Public Notice English FINAL.PDF>

<CSJ 0009-02-067 SH78 Public Notice SPANISH FINAL.pdf>

From: Lani Marshall < Lani.Marshall@txdot.gov>
Sent: Friday, November 09, 2018 2:22 PM

To: Paul Dybala

**Cc:** Christine Polito; Michelle Raglon

Subject: RE: Dybala - GASTON/GARLAND/GRAND INTERSECTION; OPTION #2

**Attachments:** 3G\_Letter\_of\_Support\_Option2\_Dybala.pdf

Mr.Dybala,

Thank you for taking the time and providing us with your comment. Please note that it will be included in the official project documentation.

Sincerely,

Lani Marshall



Lani Marshall, P.E., LEED AP Project Delivery Office/Schematics Development Supervisor (214)319-6585 (Direct)

From: Paul Dybala

Sent: Thursday, November 08, 2018 4:50 PM

To: Lani Marshall

Subject: Dybala - GASTON/GARLAND/GRAND INTERSECTION; OPTION #2

This email originated from outside of the organization. Do not click links or open attachments unless you recognize the sender and know the content is safe.

#### Hello,

I am a resident of the Forest Hills Neighborhood near the above mentioned intersection and wanted to send my letter supporting option #2.

Thank you,

Paul Dybala

Dear TxDOT,

My name is Paul Dybala and I am a local resident impacted by the decisions made relating to the Gaston/Garland/Grand intersection. I am writing you today to let you know my opinion on the proposed changes at the Garland/Gaston/Grand ("3G") intersection. We would like to inform you of our support of the process (and subsequent result) surrounding the improvement to the 3G intersection. We believe that the public input process was fair, transparent, and that the result ("Option 2") is representative of the feedback provided by the public from those meetings. We further understand the following:

#### • There were 4 public input meetings dating back to May 2016

- o These meetings were advertised through direct mail campaigns to nearby residents, posted on social media, neighborhood association pages, and covered by the Lakewood Advocate
- We feel that adequate notice/coverage was provided by the various groups involved

#### "Option 2" was selected by residents who took the time to go to the public input meetings beginning back in 2016

- o 70% (14 of 20) of the tables chose some version of the "Reverse-T" intersection (8 tables chose Option 2, 3 tables chose Option 4, and 3 tables chose Option 5)
- o 25% (5 of 20) of the tables voted for Option 1
- "Option 1" was among the 5 options presented the first time, but was not selected

#### Option 1 would increase the wait time at 3G by 3-4x over Option 2

o This will result in people cutting down side streets and overfilling neighborhood streets that were not intended to support the level of traffic

#### 70% of the morning traffic currently takes Gaston from Garland

 TxDOT has studied Option 1 and Option 2 and does not anticipate any additional traffic being driven onto Gaston from Garland as a result of Option 2 versus Option 1

## We support the decision that has been made by the public and TxDOT through the public input process, which is "Option 2".

Please do not delay this much needed enhancement to the 3G intersection any further and continue the process that was selected by local residents during the public input meetings.

Than	kγ	0/	u,
------	----	----	----

Paul Dybala

Email to TxDOT: Lani.Marshall@txdot.gov

From: Lani Marshall <Lani.Marshall@txdot.gov>
Sent: Friday, November 09, 2018 2:14 PM

**To:** Price Johnson

Cc:Christine Polito; Michelle RaglonSubject:RE: Letter Supporting Option 2Attachments:Letter Supporting Option 2.pdf

Mr. Johnson,

Thank you for taking the time and providing us with your comment. Please note that it will be included in the official project documentation.

Sincerely,

Lani Marshall



Lani Marshall, P.E., LEED AP Project Delivery Office/Schematics Development Supervisor (214)319-6585 (Direct)

From: Price Johnson [

Sent: Thursday, November 08, 2018 7:50 PM

To: Lani Marshall

Subject: Letter Supporting Option 2

This email originated from outside of the organization. Do not click links or open attachments unless you recognize the sender and know the content is safe.

Please see my attached letter supporting Option 2.

**Price** 

#### Probate ♦ Business - That's Our Business

Price L. Johnson, CPA JD



AV rated - Martindale-Hubbell Peer Review Ratings <a href="https://www.the-johnson-firm.com">www.the-johnson-firm.com</a>
Price@JohnsonBusinessLaw.com

**Dallas Office:** 

**Nacogdoches Office:** 

Dear TxDOT.

My name is Price 1.. Johnson. I am a resident of Forest Hills that is directly impacted by the decisions made relating to the Gaston/Garland/Grand intersection. I write to let you know my opinion on the proposed changes at the Garland/Gaston/Grand ("3G") intersection. We believe that the public input process was fair, transparent, and that the result ("Option 2") is representative of the feedback provided by the public from those meetings. We further understand the following:

- There were 4 public input meetings duting back to May 2016
  - These meetings were advertised through direct mail campaigns to nearby residents, posted on social media, neighborhood association pages, and covered by the Lakewood Advocate
  - We feel that adequate notice/coverage was provided by the various groups involved
- "Option 2" was selected by residents who took the time to go to the public input meetings beginning back in 2016
  - 0 70% (14 of 20) of the tables chose some version of the "Reverse-T" intersection (8 tables chose Option 2, 3 tables chose Option 4, and 3 tables chose Option 5)
  - o 25% (5 of 20) of the tables voted for Option 1
  - "Option 1" was among the 5 options presented the first time, but was not selected
- Option 1 would increase the wait time at 3G by 3-4x over Option 2
  - This will result in people cutting down side streets and overfilling neighborhood streets that were not intended to support the level of traffic
- 70% of the morning traffic currently takes Gaston from Garland
  - TxDOT has studied Option 1 and Option 2 and does not anticipate any additional traffic being driven onto Gaston from Garland as a result of Option 2 versus Option 1

## We support the decision that has been made by the public and TxDOT through the public input process, which is "Option 2".

Please do not delay this much needed enhancement to the 3G intersection any further and continue the process that was selected by local residents during the public input meetings.

Very Truly Yours,

Email to TxDOT: Lani.Marshall@txdot gov

From: Lani Marshall <Lani.Marshall@txdot.gov>
Sent: Thursday, November 08, 2018 2:54 PM

**To:** Pryce Tucker

**Cc:** Christine Polito; Michelle Raglon **Subject:** RE: Support for 3G Intersection Project

Attachments: Letter Supporting 3G Intersection Improvements-Tuckers.pdf

Mr. Tucker,

Thank you for your comment on the SH 78 intersection improvement project. Your comment will be included in our official project documentation.

I look forward meeting you at the public hearing next week.

Sincerely,

Lani



Lani Marshall, P.E., LEED AP Project Delivery Office/Schematics 4777 U.S. Highway 80 Mesquite, Texas 75150-6643 (214)319-6585 (Direct)

From: Pryce Tucker

Sent: Thursday, November 08, 2018 2:10 PM

To: Lani Marshall

Subject: Support for 3G Intersection Project

This email originated from outside of the organization. Do not click links or open attachments unless you recognize the sender and know the content is safe.

Please see the attached letter regarding the 3G intersection improvement project.

Pryce Tucker Resident of Lakewood Hills

Pryce G. Tucker

**Hartline Dacus Barger Dreyer LLP** 

#### LETTER OF SUPPORT FOR GASTON/GARLAND/GRAND INTERSECTION OPTION 2

Dear TxDOT,

We and our children are local residents impacted by the decisions relating to the Gaston/Garland/Grand intersection. We're writing to voice our opinions on the improvements to the Garland/Gaston/Grand ("3G") intersection. We support the process and subsequent result. The public input process was undeniably fair and transparent, and the selected result ("Option 2") is representative of the feedback from the public and the relevant community from public meetings.

#### There were 4 public input meetings dating back to May 2016

- These meetings were advertised through direct mail campaigns to nearby residents, posted on social media, neighborhood association pages, and covered by the Lakewood Advocate
- We feel that adequate notice/coverage was provided by the various groups involved

#### Area residents who took the time to attend public-input meetings going back to 2016 selected "Option 2"

- o 70% (14 of 20) of the tables chose some version of the "Reverse-T" intersection (8 tables chose Option 2, 3 tables chose Option 4, and 3 tables chose Option 5)
- o 25% (5 of 20) of the tables voted for Option 1
- o "Option 1" was among the 5 options presented the first time, but was not selected

#### • Option 1 would triple or quadruple the wait time at 3G over Option 2

o This will result in people cutting down side streets and overfilling neighborhood streets that were not intended to support the level of traffic. The traffic and speeding on La Vista Drive is already bad enough; we specifically chose Option 2 over Option 1 in part to avoid even more speeders on our street.

#### • 70% of the morning traffic currently takes Gaston from Garland

 TxDOT has studied Option 1 and Option 2 and does not anticipate additional traffic being driven onto Gaston from Garland as a result of Option 2 versus Option 1

We desperately need improvements to the 3G intersection. We have personally witnessed countless crashes and near-misses resulting from the current configuration of this intersection. And it is impossible for pedestrians to cross safely from our neighborhood to the shopping center on the north side of Gaston. Please do not delay this much-needed enhancement to the 3G intersection any further and continue the process that we and other local residents selected during the public input meetings. Thus, we support the decision of the public and TxDOT, which is "Option 2."

Thank you,

Pryce G. Tucker and Lourdes R. Tucker

From: Lani Marshall < Lani.Marshall@txdot.gov>
Sent: Friday, November 09, 2018 6:05 PM

To: Bekah Shamsa

Cc: Christine Polito; Michelle Raglon
Subject: RE: 3G intersection project

Ms. Shamsa,

Thank you for taking the time and providing us with your comment. Please note that it will be included in the official project documentation. I look forward meeting you in person on Tuesday.

Sincerely,

Lani Marshall



Lani Marshall, P.E., LEED AP Project Delivery Office/Schematics Development Supervisor (214)319-6585 (Direct)

From: Bekah Shamsa

Sent: Thursday, November 08, 2018 12:45 PM

To: Lani Marshall

Subject: 3G intersection project

This email originated from outside of the organization. Do not click links or open attachments unless you recognize the sender and know the content is safe.

Good afternoon. I will be attending the public hearing about this project on November 13, but wanted to send an email as well in support the proposed Option 2 plan. I trust the process that has taken place, and appreciate the hard work that TxDot has put in to design a functional, safe intersection for commuters, pedestrians, and cyclists.

Thank you,

Rebekah Shamsa

From: Lani Marshall < Lani.Marshall@txdot.gov>
Sent: Friday, November 09, 2018 6:53 PM

To: Randall Talley

**Cc:** Christine Polito; Michelle Raglon

**Subject:** RE: Gaston/Garland/Grand Intersection; Option #2

Mr. Talley,

Thank you for taking the time and providing us with your comment. Please note that it will be included in the official project documentation.

Sincerely,

Lani Marshall



Lani Marshall, P.E., LEED AP Project Delivery Office/Schematics Development Supervisor (214)319-6585 (Direct)

From: Randall Talley

Sent: Friday, November 09, 2018 5:16 PM

To: Lani Marshall

Subject: Gaston/Garland/Grand Intersection; Option #2

This email originated from outside of the organization. Do not click links or open attachments unless you recognize the sender and know the content is safe.

#### Gaston/Garland/Grand Intersection; Option #2

#### Dear TxDOT,

My name is Randall Talley and I am a local resident impacted by the decisions made relating to the Gaston/Garland/Grand intersection. I am writing you today to let you know my opinion on the proposed changes at the Garland/Gaston/Grand ("3G") intersection. We would like to inform you of our support of the process (and subsequent result) surrounding the improvement to the 3G intersection. We believe that the public input process was fair, transparent, and that the result ("Option 2") is representative of the feedback provided by the public from those meetings. We further understand the following:

• There were 4 public input meetings dating back to May 2016

o These meetings were advertised through direct mail campaigns to nearby residents, posted on social media, neighborhood association pages, and covered by the Lakewood Advocate

o We feel that adequate notice/coverage was provided by the various groups involved

## • "Option 2" was selected by residents who took the time to go to the public input meetings beginning back in 2016

- o 70% (14 of 20) of the tables chose some version of the "Reverse-T" intersection (8 tables chose Option 2, 3 tables chose Option 4, and 3 tables chose Option 5)
- o 25% (5 of 20) of the tables voted for Option 1
- o "Option 1" was among the 5 options presented the first time, but was not selected
- Option 1 would increase the wait time at 3G by 3-4x over Option 2
  - o This will result in people cutting down side streets and overfilling neighborhood streets that were not intended to support the level of traffic
- 70% of the morning traffic currently takes Gaston from Garland

o TxDOT has studied Option 1 and Option 2 and does not anticipate any additional traffic being driven onto Gaston from Garland as a result of Option 2 versus Option 1

## We support the decision that has been made by the public and TxDOT through the public input process, which is "Option 2".

Please do not delay this much needed enhancement to the 3G intersection any further and continue the process that was selected by local residents during the public input meetings.

Thank you, Randall Talley

Sent from my iPhone

#### Joshua Geyer

From: Lani Marshall <Lani.Marshall@txdot.gov>
Sent: Monday, November 12, 2018 6:28 PM

To: Bob Bosworth

Cc:Christine Polito; Michelle Raglon; Joshua GeyerSubject:RE: Garland/Grand/Gaston - YES for Option 2

Mr. Bosworth,

Thank you for taking the time and providing us with your comment. Please note that it will be included in the official project documentation.

Sincerely,

Lani Marshall



Lani Marshall, P.E., LEED AP Project Delivery Office/Schematics Development Supervisor (214)319-6585 (Direct)

From: Bob Bosworth

Sent: Monday, November 12, 2018 12:39 PM

To: Lani Marshall

Subject: Garland/Grand/Gaston - YES for Option 2

This email originated from outside of the organization. Do not click links or open attachments unless you recognize the sender and know the content is safe.

#### Dear TxDOT,

My name is Robert Bosworth and I am a local resident living in the Lakewood neighborhood impacted by the decisions made relating to the Gaston/Garland/Grand intersection. I am writing you today to let you know my opinion on the proposed changes at the Garland/Gaston/Grand ("3G") intersection. We would like to inform you of our support of the process (and subsequent result) surrounding the improvement to the 3G intersection. We believe that the public input process was fair, transparent, and that the result ("Option 2") is representative of the feedback provided by the public from those meetings. We further understand the following:


- \* There were 4 public input meetings dating back to May 2016
- o These meetings were advertised through direct mail campaigns to nearby residents, posted on social media, neighborhood association pages, and covered by the Lakewood Advocate

- o We feel that adequate notice/coverage was provided by the various groups involved
- \* "Option 2" was selected by residents who took the time to go to the public input meetings beginning back in 2016
- o 70% (14 of 20) of the tables chose some version of the "Reverse-T" intersection (8 tables chose Option 2, 3 tables chose Option 4, and 3 tables chose Option 5)
- o 25% (5 of 20) of the tables voted for Option 1
- o "Option 1" was among the 5 options presented the first time, but was not selected
- \* Option 1 would increase the wait time at 3G by 3-4x over Option 2
- o This will result in people cutting down side streets and overfilling neighborhood streets that were not intended to support the level of traffic
- \* 70% of the morning traffic currently takes Gaston from Garland
- o TxDOT has studied Option 1 and Option 2 and does not anticipate any additional traffic being driven onto Gaston from Garland as a result of Option 2 versus Option 1

We support the decision that has been made by the public and TxDOT through the public input process, which is "Option 2".

Please do not delay this much needed enhancement to the 3G intersection any further and continue the process that was selected by local residents during the public input meetings.

Thank you for your consideration,



From: Lani Marshall <Lani.Marshall@txdot.gov>
Sent: Friday, November 09, 2018 11:10 AM

To: Robert Don

**Cc:** Christine Polito; Michelle Raglon

**Subject:** RE: Support Letter for Option 2 - Gaston/Garland/Grand Intersection

Mr. Don,

Thank you for taking the time and providing us with your comment. Please note that it will be included in the official project documentation.

Sincerely,

Lani Marshall



Lani Marshall, P.E., LEED AP Project Delivery Office/Schematics Development Supervisor (214)319-6585 (Direct)

From: Robert Don

Sent: Friday, November 09, 2018 10:15 AM

To: Lani Marshall

Subject: Support Letter for Option 2 - Gaston/Garland/Grand Intersection

This email originated from outside of the organization. Do not click links or open attachments unless you recognize the sender and know the content is safe.

See attached.

I live in the planning area and support Option 2.

Thank you. Robert Don

From: Sue Beckham

Sent: Wednesday, November 07, 2018 9:45 PM

To:Lani MarshallSubject:3 G project

This email originated from outside of the organization. Do not click links or open attachments unless you recognize the sender and know the content is safe.

We want plan 2 for best traffic routing. Please consider as I can't make the meeting next week

Sue Beckham Little Forest Hills.

Sent from my iPhone

From: Lani Marshall <Lani.Marshall@txdot.gov>
Sent: Monday, November 12, 2018 10:58 AM

**To:** Tom Deighton

Cc:Christine Polito; Michelle RaglonSubject:RE: Option 2 Gaston/Garland/Grand

Attachments: Option 2 (GGG).pdf

Mr. Deighton,

Thank you for taking the time and providing us with your comment. Please note that it will be included in the official project documentation.

Sincerely,

Lani Marshall



Lani Marshall, P.E., LEED AP Project Delivery Office/Schematics Development Supervisor (214)319-6585 (Direct)

From: Tom Deighton

Sent: Monday, November 12, 2018 10:11 AM

To: Lani Marshall

Subject: Option 2 Gaston/Garland/Grand

This email originated from outside of the organization. Do not click links or open attachments unless you recognize the sender and know the content is safe.

2 forms supporting Option 2 attached

Dear TxDOT,

#### There were 4 public input meetings dating back to May 2016

- These meetings were advertised through direct mail campaigns to nearby residents, posted on social media, neighborhood association pages, and covered by the Lakewood Advocate
- We feel that adequate notice/coverage was provided by the various groups involved

#### "Option 2" was selected by residents who took the time to go to the public input meetings beginning back in 2016

- 70% (14 of 20) of the tables chose some version of the "Reverse-T" intersection (8 tables chose Option 2, 3 tables chose Option 4, and 3 tables chose Option 5)
- 25% (5 af 20) of the tables voted for Option 1
- "Optian 1" was among the 5 options presented the first time, but was not selected

#### Option 1 would increase the woit time at 3G by 3-4x over Option 2

 This will result in people cutting down side streets and overfilling neighborhood streets that were not intended to support the level of traffic

#### 70% of the morning traffic currently takes Gaston from Garland

 TxDOT has studied Option 1 and Option 2 and does not anticipate any additional traffic being driven onto Goston from Garland as a result of Option 2 versus Option 1

## We support the decision that has been made by the public and TxDOT through the public input process, which is "Option 2".

Please do not delay this much needed enhancement to the 3G intersection any further and continue the process that was selected by local residents during the public input meetings.

Thank you,

Email to TxDOT: Lani.Marshall@txdot.gov

Dear TxDOT.

My name is Mary Deign Wand I am a local resident impacted by the decisions made relating to the Gaston/Garland/Grand intersection. I am writing you today to let you know my opinion on the proposed changes at the Garland/Gaston/Grand ("3G") intersection. We would like to inform you of our support of the process (and subsequent result) surrounding the improvement to the 3G intersection. We believe that the public input process was fair, transparent, and that the result ("Option 2") is representative of the feedback provided by the public from those meetings. We further understand the following:

#### There were 4 public input meetings dating back to May 2016

- These meetings were advertised through direct mail compaigns to nearby residents, posted on social media, neighborhood ossociation pages, and covered by the Lakewood Advocate
- We feel that adequate notice/coverage was provided by the various groups involved.

### "Option 2" was selected by residents who took the time to go to the public input meetings beginning back in 2016

- o 70% (14 of 20) of the tables chose some version of the "Reverse-T" intersection (8 tables chose Option 2, 3 tables chose Option 4, and 3 tables chose Option 5)
- o 25% (5 of 20) of the tobles voted for Option 1
- "Option 1" was among the 5 aptions presented the first time, but was not selected

#### Option 1 would increase the wait time at 3G by 3-4x over Option 2

 This will result in people cutting down side streets and overfilling neighborhood streets that were not intended to support the level of traffic

#### 70% of the morning traffic currently takes Gaston fram Garland

 TxDOT has studied Option 1 and Option 2 and does not anticipate any additional traffic being driven onto Gaston from Garlond as a result of Option 2 versus Option 1

## We support the decision that has been made by the public and TxDOT through the public input process, which is "Option 2".

Please do not delay this much needed enhancement to the 3G intersection any further and continue the process that was selected by local residents during the public input meetings.

1

Email to TxDOT: Lani.Marshall@txdot.gov

From: Lani Marshall <Lani.Marshall@txdot.gov>
Sent: Friday, November 09, 2018 5:33 PM

**To:** Aaron Hubbard

**Cc:** Michelle Raglon; Christine Polito

Subject:RE: Option 2Attachments:DOC003.pdf

Mr. Hubbard,

Thank you for taking the time and providing us with your comment. Please note that it will be included in the official project documentation.

Sincerely,

Lani Marshall



Lani Marshall, P.E., LEED AP Project Delivery Office/Schematics Development Supervisor (214)319-6585 (Direct)

From: Aaron Hubbard

Sent: Thursday, November 08, 2018 4:34 PM

To: Lani Marshall Subject: Option 2

This email originated from outside of the organization. Do not click links or open attachments unless you recognize the sender and know the content is safe.

--

-Aaron Hubbard Executive Chef & Co-Founder

Garnish Kitchen

Dear TxDOT,

My name is Aaron Hubbard and I am a local resident impacted by the decisions made relating to the Gaston/Garland/Grand intersection. I am writing you today to let you know my opinion on the proposed changes at the Garland/Gaston/Grand ("3G") intersection. We would like to inform you of our support of the process (and subsequent result) surrounding the improvement to the 3G intersection. We believe that the public input process was fair, transparent, and that the result ("Option 2") is representative of the feedback provided by the public from those meetings. We further understand the following:

- There were 4 public input meetings dating bock to May 2016
  - o These meetings were advertised through direct mail campaigns to nearby residents, posted on social media, neighborhood association pages, and covered by the Lakewood Advocate
  - We feel that adequate notice/coverage was provided by the various groups involved
- "Option 2" was selected by residents who took the time to go to the public input meetings beginning back in 2016
  - o 70% (14 of 20) of the tables chose some version of the "Reverse-T" intersection (8 tables chose Option 2, 3 tables chose Option 4, and 3 tables chose Option 5)
  - o 25% (5 of 20) of the tables voted far Option 1
  - "Option 1" was among the 5 options presented the first time, but was not selected
- Option 1 would increase the wait time at 3G by 3-4x over Option 2
  - This will result in people cutting down side streets and overfilling neighborhood streets that were not intended to support the level of traffic
- 70% of the morning traffic currently takes Gaston from Garland
  - TxDOT has studied Option 1 and Option 2 and does not anticipate any additional traffic being driven onto Gaston from Garland as a result of Option 2 versus Option 1

We support the decision that has been made by the public and TxDOT through the public input process, which is "Option 2".

Please do not delay this much needed enhancement to the 3G intersection any further and continue the process that was selected by local residents during the public input meetings.

Thank you,

Email to TxDOT: Vani.Marshall@txdot.gov

Andrew Hall

Cheisea Willer	
From: Sent: To: Cc: Subject: Attachments:	Lani Marshall <lani.marshall@txdot.gov> Friday, November 09, 2018 6:14 PM Andrew Hall Christine Polito; Michelle Raglon RE: Support for Option 2 Andrew Hall Option 2 Letter of Support.pdf</lani.marshall@txdot.gov>
Mr. Hall,	
Thank you for taking the toproject documentation.	cime and providing us with your comment. Please note that it will be included in the official
Sincerely,	
Lani Marshall	
Lani Marshall, P.E., LEED	nent of Transportation  AP hematics Development Supervisor
From: Andrew Hall Sent: Thursday, Novemboro: Lani Marshall Subject: Support for Opt	
This email originated from o know the content is safe.	utside of the organization. Do not click links or open attachments unless you recognize the sender and
	all and I live in the Forest Hills area of Dallas, near the Garland/Grand/Gaston attached my letter of support <b>for</b> Option 2.
Regards,	

Dear TxDOT.

My name is And I am a local resident impacted by the decisions made relating to the Gaston/Garland/Grand intersection. I am writing you today to let you know my opinion on the proposed changes at the Garland/Gaston/Grand ("3G") intersection. We would like to inform you of our support of the process (and subsequent result) surrounding the improvement to the 3G intersection. We believe that the public input process was fair, transparent, and that the result ("Option 2") is representative of the feedback provided by the public from those meetings. We further understand the following:

- There were 4 public input meetings dating back to May 2016
  - These meetings were advertised through direct mail compaigns to nearby residents, posted on social media, neighborhood association pages, and covered by the Lakewood Advacate
  - We feel that adequate notice/coverage was provided by the various groups involved
- "Option 2" was selected by residents who took the time to go to the public input meetings beginning back in 2016
  - o 70% (14 of 20) of the tables chose same version of the "Reverse-T" intersection (8 tables chose Option 2, 3 tables chose Option 4, and 3 tables chose Option 5)
  - 25% (5 of 20) of the tables voted for Option 1
  - "Option 1" was among the 5 options presented the first time, but was not selected
- Option 1 would increase the wait time at 3G by 3-4x over Option 2
  - This will result in people cutting down side streets and overfilling neighborhood streets that were not intended to support the level of traffic
- 70% of the morning traffic currently takes Gaston from Garland
  - TxDOT has studied Option 1 and Option 2 and does not anticipate any additional traffic being driven anto Gaston from Garland as a result of Option 2 versus Option 1

We support the decision that has been made by the public and TxDOT through the public Input process, which is "Option 2".

Please do not delay this much needed enhancement to the 3G intersection any further and continue the process that was selected by local residents during the public input meetings.

Thank you,

Email to TxDOT: Lani.Marshall@txdot.gov

From: Lani Marshall < Lani.Marshall@txdot.gov>
Sent: Friday, November 09, 2018 11:11 AM

**To:** Biff Bailey

Cc: Tanisha Bailey; Christine Polito; Michelle Raglon

**Subject:** RE: Garland / Grand / Gaston Intersection We support Option 2

Mr. & Mrs. Bailey,

Thank you for taking the time and providing us with your comment. Please note that it will be included in the official project documentation.

Sincerely,

Lani Marshall



Lani Marshall, P.E., LEED AP Project Delivery Office/Schematics Development Supervisor (214)319-6585 (Direct)

From: Biff Bailey [

Sent: Friday, November 09, 2018 10:07 AM

To: Lani Marshall Cc: Tanisha Bailey

Subject: Garland / Grand / Gaston Intersection We support Option 2

This email originated from outside of the organization. Do not click links or open attachments unless you recognize the sender and know the content is safe.

#### Gaston/Garland/Grand Intersection; Option #2

Dear TxDOT,

My name is Biff Bailey and I reside at in Forest Hills. I am a local resident impacted by the decisions made relating to the Gaston/Garland/Grand intersection. My wife and I use this intersection multiple times every single day.

I am writing you today to let you know my opinion on the proposed changes at the Garland/Gaston/Grand ("3G") intersection. We would like to inform you of our support of the process (and subsequent result)

surrounding the improvement to the 3G intersection. We believe that the public input process was fair, transparent, and that the result ("Option 2") is representative of the feedback provided by the public from those meetings. We further understand the following:

- There were 4 public input meetings dating back to May 2016
  - o These meetings were advertised through direct mail campaigns to nearby residents, posted on social media, neighborhood association pages, and covered by the Lakewood Advocate
  - o We feel that adequate notice/coverage was provided by the various groups involved
- "Option 2" was selected by residents who took the time to go to the public input meetings beginning back in 2016
  - o 70% (14 of 20) of the tables chose some version of the "Reverse-T" intersection (8 tables chose Option 2, 3 tables chose Option 4, and 3 tables chose Option 5)
  - o 25% (5 of 20) of the tables voted for Option 1
  - o "Option 1" was among the 5 options presented the first time, but was not selected
- Option 1 would increase the wait time at 3G by 3-4x over Option 2
  - o This will result in people cutting down side streets and overfilling neighborhood streets that were not intended to support the level of traffic
- 70% of the morning traffic currently takes Gaston from Garland

o TxDOT has studied Option 1 and Option 2 and does not anticipate any additional traffic being driven onto Gaston from Garland as a result of Option 2 versus Option 1

We support the decision that has been made by the public and TxDOT through the public input process, which is "Option 2".

Please do not delay this much needed enhancement to the 3G intersection any further and continue the process that was selected by local residents during the public input meetings.

Thank you,

Biff and Tanisha Bailey

Email to TxDOT: Lani.Marshall@txdot.gov

From: Joshua Geyer

Sent: Thursday, November 01, 2018 7:51 AM

To: Michelle Neeley

**Subject:** FW: Gaston and Garland INtersection

Follow Up Flag: Follow up Flag Status: Flagged

Michelle,

Could you verify that this individual is on the email list and move the comment to the Public Hearing Comments?

Thanks,

#### Joshua Geyer

**Environmental Planner** 



Preferred Bank Building 11757 Katy Freeway, Suite 1540 Houston, TX 77079 P: 713.579.7411 | F: 713.532.1734 jgeyer@cpyi.com | www.cpyi.com

Connect with us:



**From:** Michelle Raglon [mailto:Michelle.Raglon@txdot.gov]

Sent: Wednesday, October 31, 2018 4:02 PM
To: Barbara Velhum 
Subject: RE: Gaston and Garland INtersection

Ms. Velhum, Thank you for your interest and concern about the Garland/Gaston/Grand road improvement project. TxDOT will hold a formal public hearing on this project on November 13, 2018. I hope you will be able to participate. Staff will make the best engineering decision on the project with the least amount of impacts on the community.

Voting on road projects is not a part of the process, however, a formal public hearing will be scheduled where citizens can voice their comments in writing and from the microphone. TxDOT has held several public and stakeholder meetings over past years.

In the meantime, I will forward your email to the project team.

Visit: http://www.keepitmovingdallas.com/sites/default/files/docs/3G PM Final%20Presentation%20011118.pdf

#### Regards, Michelle Raglon

#### **Michelle Raglon**

Public Information Officer PIO Team Lead TxDOT Dallas District 214-320-4483 214-717-3347

www.txdot.gov www.keepitmovingdallas.com @TxDOTDallas

From: Barbara Velhum

Sent: Sunday, October 28, 2018 7:57 AM

To: Michelle Raglon

Subject: Gaston and Garland INtersection

This email originated from outside of the organization. Do not click links or open attachments unless you recognize the sender and know the content is safe.

## I support Option #1

I am a East Dallas Resident and I oppose Option #2 as the 3G intersection re-development plan. Option #2 will direct additional commuter traffic into our neighborhood, causing cut through traffic on our streets and endangering the safety of our families.

Option #1 is the best choice for all of East Dallas because it maintains a straight alignment for Garland/Grand and better balances traffic volumes through the intersection.

Thank you,

Barbara Velhum

From: Lani Marshall < Lani.Marshall@txdot.gov>
Sent: Friday, November 09, 2018 2:19 PM

To: Barry Reno

**Cc:** Christine Polito; Michelle Raglon

**Subject:** RE: I support OPtion 2

Mr. Reno,

Thank you for taking the time and providing us with your comment. Please note that it will be included in the official project documentation.

Sincerely,

Lani Marshall



Lani Marshall, P.E., LEED AP Project Delivery Office/Schematics Development Supervisor (214)319-6585 (Direct)

From: Barry Reno

Sent: Thursday, November 08, 2018 5:15 PM

To: Lani Marshall

Subject: I support OPtion 2

This email originated from outside of the organization. Do not click links or open attachments unless you recognize the sender and know the content is safe.

I support OPtion 2

Barry Reno

From: Lani Marshall <Lani.Marshall@txdot.gov>
Sent: Friday, November 09, 2018 11:07 AM

To: Bill Smith

**Cc:** Angie Smith; Christine Polito; Michelle Raglon

**Subject:** RE: We support Option 2 **Attachments:** G3 Intersection - Option 2.pdf

Mr. & Mrs. Smith,

Thank you for taking the time and providing us with your comment. Please note that it will be included in the official project documentation.

Sincerely,

Lani Marshall



Lani Marshall, P.E., LEED AP Project Delivery Office/Schematics 4777 U.S. Highway 80 Mesquite, Texas 75150-6643 (214)319-6585 (Direct)

From: Bill Smith

Sent: Friday, November 09, 2018 10:47 AM

To: Lani Marshall Cc: Angie Smith

Subject: We support Option 2

This email originated from outside of the organization. Do not click links or open attachments unless you recognize the sender and know the content is safe.

TxDOT,

Please find the attached letters in support of Option #2 for the intersection of Garland/Gaston/Grand. My wife and I will be unable to attend the meeting on November 13th but wanted to voice our support of Option 2.

Thank you, Bill B. Smith Resident in zip code 75218

Dear TxDOT,

My name is Angela S. Smith and I am a local Forest Hills resident impacted by the decisions made relating to the Gaston/Garland/Grand intersection. I am writing you today to let you know my opinion on the proposed changes at the Garland/Gaston/Grand ("3G") intersection. We would like to inform you of our support of the process (and subsequent result) surrounding the improvement to the 3G intersection. We believe that the public input process was fair, transparent, and that the result ("Option 2") is representative of the feedback provided by the public from those meetings. We further understand the following:

## · There were 4 public input meetings dating back to May 2016

- o These meetings were advertised through direct mail campaigns to nearby residents, pasted on social media, neighborhood association pages, and covered by the Lakewood Advocate
- We feel that adequate notice/coverage was provided by the various groups involved

## "Option 2" was selected by residents who took the time to go to the public input meetings beginning back in 2016

- 70% (14 of 20) of the tables chose some version of the "Reverse-T" intersection (8 tables chose Option 2, 3 tables chose Option 4, and 3 tables chose Option 5)
- 25% (5 of 20) of the tables voted for Option 1
- Option 1" was among the 5 options presented the first time, but was not selected

### Option 1 would increase the wait time at 3G by 3-4x over Option 2

 This will result in people cutting down side streets and overfilling neighborhood streets that were not intended to support the level of traffic

## 70% of the morning traffic currently takes Gaston from Garland

 TxDOT has studied Option 1 and Option 2 and does not anticipate any additional traffic being driven onto Gaston from Garland as a result of Option 2 versus Option 1

# We support the decision that has been made by the public and TxDOT through the public input process, which is "Option 2".

Please do not delay this much needed enhancement to the 3G intersection any further and continue the process that was selected by local residents during the public input meetings.

Thank you,

Email to TxDOT: Lani.Marshall@txdot.gov

Dear TxDOT,

My name is Bill B. Smith and I am a local Forest Hills resident impacted by the decisions made relating to the Gaston/Garland/Grand intersection. I am writing you today to let you know my opinion on the proposed changes at the Garland/Gaston/Grand ("3G") intersection. We would like to inform you of our support of the process (and subsequent result) surrounding the improvement to the 3G intersection. We believe that the public input process was fair, transparent, and that the result ("Option 2") is representative of the feedback provided by the public from those meetings. We further understand the following:

- There were 4 public input meetings dating back to May 2016
  - o These meetings were advertised through direct mail campaigns to nearby residents, posted on social media, neighborhood association pages, and covered by the Lakewood Advocate
  - We feel that adequate notice/coverage was provided by the various groups involved
- "Option 2" was selected by residents who took the time to go to the public input meetings beginning back in 2016
  - 70% (14 of 20) of the tables chose some version of the "Reverse-T" intersection (8 tables chose Optian 2, 3 tables chose Option 4, and 3 tables chose Option 5)
  - o 25% (5 of 20) of the tables voted for Option 1
  - "Option 1" was among the 5 options presented the first time, but was not selected
- Option 1 would increase the wait time at 3G by 3-4x over Option 2
  - This will result in people cutting down side streets and overfilling neighborhood streets that were not intended to support the level of traffic
- 70% of the morning traffic currently takes Gaston fram Garland
  - TxDOT has studied Option 1 and Option 2 and does not anticipate any additional traffic being driven onto Gaston from Garland as a result of Option 2 versus Option 1

We support the decision that has been made by the public and TxDOT through the public input process, which is "Option 2".

Please do not delay this much needed enhancement to the 3G intersection any further and continue the process that was selected by local residents during the public input meetings.

Thank you,

Email to TxDOT: Lani.Marshall@txdot.gov

From: Blair Pogue

Sent: Sunday, November 11, 2018 8:37 AM

To: Lani Marshall

**Cc:** Christine Polito; Michelle Raglon

**Subject:** Re: Gaston/Garland/Grand Intersection Dallas

This email originated from outside of the organization. Do not click links or open attachments unless you recognize the sender and know the content is safe.

Thank you so much for your consideration! Cheers!

Blair Pogue

Pogue Investments

On Nov 9, 2018, at 7:32 PM, Lani Marshall < <u>Lani.Marshall@txdot.gov</u> > wrote:

Blair,

Thank you for taking the time and providing us with your comment. Please note that it will be included in the official project documentation.

Sincerely,

Lani Marshall

<image001.jpg>
Lani Marshall, P.E., LEED AP
Project Delivery Office/Schematics Development Supervisor
(214)319-6585 (Direct)

From: Blair Pogue

Sent: Friday, November 09, 2018 11:54 AM

To: Lani Marshall

Subject: Gaston/Garland/Grand Intersection Dallas

This email originated from outside of the organization. Do not click links or open attachments unless you recognize the sender and know the content is safe.

#### Dear TxDOT,

My name is Blair Pogue and my family and I live at 8372 Garland Road. We are impacted by the decisions made relating to the Gaston/Garland/Grand intersection, as we live less than a mile from the intersection. I am writing you today to let you know my opinion on the proposed changes at the Garland/Gaston/Grand ("3G") intersection. We would like to inform you of our support of the process (and subsequent result) surrounding the improvement to the 3G intersection. We believe that the public input process was fair, transparent, and that the result ("Option 2") is representative of the feedback provided by the public from those meetings. We further understand the following:

## There were 4 public input meetings dating back to May 2016

- These meetings were advertised through direct mail campaigns to nearby residents, posted on social media, neighborhood association pages, and covered by the Lakewood Advocate
- We feel that adequate natice/coverage was provided by the various groups involved

# "Option 2" was selected by residents who took the time to go to the public input meetings beginning back in 2016

- 70% (14 of 20) of the tables chose some version of the "Reverse-T" intersection (8 tables chose Option 2, 3 tables chose Option 4, and 3 tables chase Option 5)
- 25% (5 of 20) of the tables voted for Option 1
- o "Option 1" was among the 5 options presented the first time, but was not selected

## Option 1 would increase the wait time at 3G by 3-4x over Option 2

 This will result in people cutting down side streets and overfilling neighborhood streets that were not intended to support the level of traffic

# 70% of the morning traffic currently takes Gaston from Garland

 TxDOT has studied Option 1 and Option 2 and does not anticipate any additional traffic being driven onto Gaston from Garland as a result of Option 2 versus Option 1

# We support the decision that has been made by the public and TxDOT through the public input process, which is "Option 2".

Please do not delay this much needed enhancement to the 3G intersection any further and continue the process that was selected by local residents during the public input meetings.

Dair & Cristin Posse

From: Lani Marshall < Lani.Marshall@txdot.gov>
Sent: Friday, November 09, 2018 2:16 PM

To: Brad Hickerson

**Cc:** Michelle Raglon; Christine Polito

**Subject:** RE: TxDOT 3G plan for Garland, Gaston, Grand - I support Option 2

**Attachments:** TxDOT letter supporting Option 2 - Garland-Gaston-Grand - Nov 2018.pdf

Mr. Hickerson,

Thank you for taking the time and providing us with your comment. Please note that it will be included in the official project documentation.

Sincerely,

Lani Marshall



Lani Marshall, P.E., LEED AP Project Delivery Office/Schematics Development Supervisor (214)319-6585 (Direct)

From: Brad Hickerson

Sent: Thursday, November 08, 2018 5:49 PM

To: Lani Marshall

Subject: TxDOT 3G plan for Garland, Gaston, Grand - I support Option 2

This email originated from outside of the organization. Do not click links or open attachments unless you recognize the sender and know the content is safe.

Dear Lani,

I support Option #2. I live along Garland Road, near the Arboretum. The approved Option #2 should be implemented as originally conceived and approved.

Thanks,

**Brad Hickerson** 

Dear TxDOT,

My name is Brad Hickerson, and I am a local resident living just off Garland Road near Emerald Isle. I'm directly impacted by the traffic along Garland Road and my morning commute to Downtown Dallas using Gaston. The decisions made relating to the Gaston/Garland/Grand intersection will have a huge impact on my quality of life and the future value of my home. I am writing you today to let you know my opinion on the proposed changes at the Garland/Gaston/Grand ("3G") intersection. I would like to inform you of my support of the TxDOT process (and subsequent result) surrounding the improvement to the 3G intersection. I believe that the public input process was fair, transparent, and that the result ("Option 2") is representative of the feedback provided by the public from those meetings. I further understand the following:

#### There were 4 public input meetings dating back to May 2016

- These meetings were advertised through direct mail campaigns to nearby residents, posted on social media, neighborhood association pages, and covered by the Lokewood Advocate
- We feel that odequate notice/coverage was provided by the various groups involved

## "Option 2" was selected by residents who took the time to go to the public input meetings beginning back in 2016

- 70% (14 of 20) of the tables chose same version of the "Reverse-T" intersection (8 tables chose Option 2, 3 tables chose Option 4, and 3 tables chose Option 5)
- 25% (5 of 20) of the tables voted for Option 1
- "Option 1" was among the 5 options presented the first time, but was not selected

#### Option 1 would increase the wait time at 3G by 3-4x over Option 2

 This will result in people cutting down side streets and overfilling neighborhood streets that were not intended to support the level of traffic

#### 70% of the morning traffic currently takes Gaston from Garland

 TxDOT has studied Option 1 and Option 2 and does not onticipate any additional traffic being driven onto Gaston from Garland as a result of Option 2 versus Option 1

# I support the decision that has been made by the public and TxDOT through the public input process, which is "Option 2".

Please do not delay this much needed enhancement to the 3G intersection any further and continue the process that was selected by local residents during the public input meetings.

Thank you,

Email to TxDOT: Lani.Marshall@txdot.gov

From: Lani Marshall < Lani.Marshall@txdot.gov>
Sent: Monday, November 12, 2018 11:05 AM

Middella Bankara Christian Balta

**To:** Michelle Raglon; Christine Polito

**Subject:** FW: Garland/Grand/Gaston - YES for Option 2 **Attachments:** Scanned from a Xerox Multifunction Printer.pdf

FYI.

Lani Marshall, P.E., LEED AP
Project Delivery Office/Schematics Development Supervisor
(214)319-6585 (Direct)

-----Original Message-----

From: Brent Bosworth

Sent: Monday, November 12, 2018 8:48 AM

To: Lani Marshall

Subject: Garland/Grand/Gaston - YES for Option 2

This email originated from outside of the organization. Do not click links or open attachments unless you recognize the sender and know the content is safe.

Dear TxDOT.

My name is \_\_Brent Bosworth\_\_\_ and I am a local resident impacted by the decisions made relating to the Gaston/Garland/Grand intersection. I am writing you today to let you know my opinion on the proposed changes at the Garland/Gaston/Grand ("3G") intersection. We would like to inform you of our support of the process (and subsequent result) surrounding the improvement to the 3G intersection. We believe that the public input process was fair, transparent, and that the result ("Option 2") is representative of the feedback provided by the public from those meetings. We further understand the following:

- \* There were 4 public input meetings dating back to May 2016
- o These meetings were advertised through direct mail campaigns to nearby residents, posted on social media, neighborhood association pages, and covered by the Lakewood Advocate
- o We feel that adequate notice/coverage was provided by the various groups involved
- \* "Option 2" was selected by residents who took the time to go to the public input meetings beginning back in 2016
- o 70% (14 of 20) of the tables chose some version of the "Reverse-T" intersection (8 tables chose Option 2, 3 tables chose Option 4, and 3 tables chose Option 5)
- o 25% (5 of 20) of the tables voted for Option 1
- "Option 1" was among the 5 options presented the first time, but was not selected

- \* Option 1 would increase the wait time at 3G by 3-4x over Option 2
- o This will result in people cutting down side streets and overfilling neighborhood streets that were not intended to support the level of traffic
- \* 70% of the morning traffic currently takes Gaston from Garland
- o TxDOT has studied Option 1 and Option 2 and does not anticipate any additional traffic being driven onto Gaston from Garland as a result of Option 2 versus Option 1

We support the decision that has been made by the public and TxDOT through the public input process, which is "Option 2".

Please do not delay this much needed enhancement to the 3G intersection any further and continue the process that was selected by local residents during the public input meetings.

Thank you,

**Brent Bosworth** 

Dear TxDOT,

My name is <u>Second</u> and I am a local resident impacted by the decisions made relating to the Gaston/Garland/Grand intersection. I am writing you today to let you know my opinion on the proposed changes at the Garland/Gaston/Grand ("3G") intersection. We would like to inform you of our support of the process (and subsequent result) surrounding the improvement to the 3G intersection. We believe that the public input process was fair, transparent, and that the result ("Option 2") is representative of the feedback provided by the public from those meetings. We further understand the following:

- There were 4 public input meetings dating back to May 2016
  - These meetings were advertised through direct mail campaigns to nearby residents, posted on social media, neighborhood association pages, and covered by the Lakewood Advocate
  - We feel that adequate notice/coverage was provided by the various groups involved
- "Option 2" was selected by residents who took the time to go to the public input meetings beginning back in 2016
  - 70% (14 of 20) of the tables chase some version of the "Reverse-T" intersection (8 tables chose Option 2, 3 tables chose Option 4, and 3 tables chose Option 5)
  - o 25% (5 of 20) of the tables voted for Option 1
  - o "Option 1" was among the 5 options presented the first time, but was nat selected
- Option 1 would increase the wait time at 3G by 3-4x over Option 2
  - This will result in people cutting down side streets and overfilling neighborhood streets that were not intended to support the level of traffic
- 70% of the morning traffic currently takes Gaston from Garland
  - o TxDOT has studied Option 1 and Option 2 and does not anticipate any additional traffic being driven onto Goston from Garland as a result of Option 2 versus Option 1

We support the decision that has been made by the public and TxDOT through the public input process, which is "Option 2".

Please do not delay this much needed enhancement to the 3G intersection any further and continue the process that was selected by local residents during the public input meetings.

Thank you,

Email to TxDOT: Lani, Marshall@txdot.gov

From: Carol Payne

Sent: Thursday, November 08, 2018 8:35 AM

To: Lani Marshall

**Subject:** Gaston/Garland/Grand Intersection -- Support for Option 2

**Attachments:** Option 2 Support Letter Garland Gaston.pdf

This email originated from outside of the organization. Do not click links or open attachments unless you recognize the sender and know the content is safe.

Please see the attached letter.

Carol Payne

Dear TxDOT,

My name is Carol Payne and I am a local resident impacted by the decisions made relating to the Gaston/Gariand/Grand intersection. I am writing you today to let you know my opinion on the proposed changes at the Garland/Gaston/Grand ("3G") intersection. We would like to inform you of our support of the process (and subsequent result) surrounding the improvement to the 3G intersection. We believe that the public input process was fair, transparent, and that the result ("Option 2") is representative of the feedback provided by the public from those meetings. We further understand the following:

- There were 4 public input meetings dating back to May 2016
  - o These meetings were advertised through direct mail compaigns to nearby residents, posted on social media, neighborhood association pages, and covered by the Lakewood Advocate
  - We feel that adequate notice/coverage was provided by the various groups involved
- "Option 2" was selected by residents who took the time to go to the public input meetings beginning back in 2016
  - o 70% (14 of 20) of the tables chose some version of the "Reverse-T" intersection (8 tables chose Optian 2, 3 tables chose Option 4, and 3 tables chase Option 5)
  - o 25% (5 af 20) af the tables voted for Option 1
  - "Option 1" was among the 5 options presented the first time, but was not selected
- Option 1 would increase the wait time at 3G by 3-4x aver Option 2
  - o This will result in people cutting down side streets and overfilling neighborhood streets that were not intended to support the level of traffic
- 70% of the morning traffic currently takes Gaston from Garland
  - TxDOT has studied Option 1 and Option 2 and does not anticipate any additional traffic being driven onto Gaston from Garland as a result of Option 2 versus Option 1

We support the decision that has been made by the public and TxDOT through the public input process, which is "Option 2".

Please do not delay this much needed enhancement to the 3G intersection any further and continue the process that was selected by local residents during the public input meetings.

Thank you,

Email to TxDOT: Lani.Marshall@txdot.gov

From: Lani Marshall <Lani.Marshall@txdot.gov>
Sent: Monday, November 12, 2018 11:01 AM

**To:** Chris Shafer

**Cc:** Christine Polito; Michelle Raglon **Subject:** RE: 3G intersection NO on option 2

**Attachments:** Dear TxDOT NO on 2.docx

Mr. Shafer,

Thank you for taking the time and providing us with your comment. Please note that it will be included in the official project documentation.

Sincerely,

Lani Marshall



Lani Marshall, P.E., LEED AP Project Delivery Office/Schematics Development Supervisor (214)319-6585 (Direct)

From: Chris Shafer

Sent: Monday, November 12, 2018 9:26 AM

To: Lani Marshall

Subject: 3G intersection NO on option 2

This email originated from outside of the organization. Do not click links or open attachments unless you recognize the sender and know the content is safe.

Dear TxDOT,

My name is Christopher Shafer and I am a local resident impacted by the decisions made relating to the Gaston/Garland/Grand intersection. I am writing you today to let you know my opinion on the proposed changes at the Garland/Gaston/Grand ("3G") intersection. There has not been adequate process to inform impacted residents. I DO NOT believe that the public input process was fair or transparent and never received any information in the mail or via social media. And I DO NOT support "Option 2." I would support "Option 1" as a fair alternative that does not funnel state highway traffic directly onto Gaston.

Please halt this process until local residents are able to weigh in.

Thank you,

Chris Shafer

Dear TxDOT,

My name is Christopher Shafer and I am a local resident impacted by the decisions made relating to the Gaston/Garland/Grand intersection. I am writing you today to let you know my opinion on the proposed changes at the Garland/Gaston/Grand ("3G") intersection. There has not been adequate process to inform impacted residents. I DO NOT believe that the public input process was fair or transparent and never received any information in the mail or via social media. And I DO NOT support "Option 2." I would support "Option 1" as a fair alternative that does not funnel state highway traffic directly onto Gaston.

Please halt this process until local residents are able to weigh in.

Thank you,

Chris Shafer

Email to TxDOT: Lani.Marshall@txdot.gov

From: Lani Marshall <Lani.Marshall@txdot.gov>
Sent: Monday, November 12, 2018 11:02 AM

**To:** Christine Unruh

**Cc:** Christine Polito; Michelle Raglon

**Subject:** RE: Letter of Support for Prop 2 for 3G Intersection

**Attachments:** 3G\_Letter\_of\_Support\_(Individual) (1).docx

Good Morning Ms. Unruh,

Thank you for taking the time and providing us with your comment. Please note that it will be included in the official project documentation.

Sincerely,

Lani Marshall



Lani Marshall, P.E., LEED AP Project Delivery Office/Schematics Development Supervisor (214)319-6585 (Direct)

From: Christine Unruh

Sent: Monday, November 12, 2018 9:16 AM

To: Lani Marshall

Subject: Letter of Support for Prop 2 for 3G Intersection

This email originated from outside of the organization. Do not click links or open attachments unless you recognize the sender and know the content is safe.

Good morning Ms.Marshall,

I would like to let my voice be heard in support of the sensible choice for the many people living east of the lake, as I do.

Please let this letter add to the many who agree.

I hope to be in attendance at tomorrow's final meeting at the Arboretum.

Best regards, Christine Unruh

Dear TxDOT,

My name is \_Christine Unruh, living at \_\_\_\_\_\_\_ in Casa View Haven and I am a local resident impacted by the decisions made relating to the Gaston/Garland/Grand intersection. I am writing you today to let you know my opinion on the proposed changes at the Garland/Gaston/Grand ("3G") intersection. We would like to inform you of our support of the process (and subsequent result) surrounding the improvement to the 3G intersection. We believe that the public input process was fair, transparent, and that the result ("Option 2") is representative of the feedback provided by the public from those meetings. We further understand the following:

#### • There were 4 public input meetings dating back to May 2016

- o These meetings were advertised through direct mail campaigns to nearby residents, posted on social media, neighborhood association pages, and covered by the Lakewood Advocate
- o We feel that adequate notice/coverage was provided by the various groups involved

## "Option 2" was selected by residents who took the time to go to the public input meetings beginning back in 2016

- o 70% (14 of 20) of the tables chose some version of the "Reverse-T" intersection (8 tables chose Option 2, 3 tables chose Option 4, and 3 tables chose Option 5)
- o 25% (5 of 20) of the tables voted for Option 1
- "Option 1" was among the 5 options presented the first time, but was not selected

#### Option 1 would increase the wait time at 3G by 3-4x over Option 2

• This will result in people cutting down side streets and overfilling neighborhood streets that were not intended to support the level of traffic

#### • 70% of the morning traffic currently takes Gaston from Garland

 TxDOT has studied Option 1 and Option 2 and does not anticipate any additional traffic being driven onto Gaston from Garland as a result of Option 2 versus Option 1

# We support the decision that has been made by the public and TxDOT through the public input process, which is "Option 2".

Please do not delay this much needed enhancement to the 3G intersection any further and continue the process that was selected by local residents during the public input meetings.

Th	an	١K	V۲	ור	I.

**Christine Ann Unruh** 

\_\_\_\_\_

Email to TxDOT: Lani.Marshall@txdot.gov

From: Lani Marshall <Lani.Marshall@txdot.gov>
Sent: Friday, November 09, 2018 5:34 PM

**To:** David Lowe

**Cc:** Christine Polito; Michelle Raglon

Subject:RE: Support of Option 2 (Garland/Gaston/Grand)Attachments:Support of Option 2 (GarlandGastonGrand)

Mr. Lowe,

Thank you for taking the time and providing us with your comment. Please note that it will be included in the official project documentation.

Sincerely,

Lani Marshall Lani Marshall, P.E., LEED AP Project Delivery Office/Schematics Development Supervisor (214)319-6585 (Direct)

----Original Message-----

From: David Lowe [mailto:

Sent: Thursday, November 08, 2018 4:33 PM

To: Lani Marshall

Subject: Support of Option 2 (Garland/Gaston/Grand)

This email originated from outside of the organization. Do not click links or open attachments unless you recognize the sender and know the content is safe.

David Lowe

My name is \_\_\_\_\_ and I am a local resident impacted by the decisions made relating to the Gaston/Garland/Grand intersection. I am writing you today to let you know my opinion on the proposed changes at the Garland/Gaston/Grand ("3G") intersection. We would like to inform you of our support of the process (and subsequent result) surrounding the improvement to the 3G intersection. We believe that the public input process was fair, transparent, and that the result ("Option 2") is representative of the feedback provided by

There were 4 public input meetings dating back to May 2016

the public from those meetings. We further understand the following:

- These meetings were advertised through direct mail campaigns to nearby residents, posted on social media, neighborhood association pages, and covered by the Lakewood Advocate
- We feel that adequate notice/coverage was provided by the various groups involved
- "Option 2" was selected by residents who took the time to go to the public input meetings beginning back in 2016
  - o 70% (14 of 20) of the tables chose some version of the "Reverse-T" intersection (8 tables chose Option 2, 3 tables chose Option 4, and 3 tables chose Option 5)
  - 25% (5 of 20) of the tables voted for Option 1
  - "Option 1" was among the 5 options presented the first time, but was not selected
- \* Option 1 would increase the wait time at 3G by 3-4x over Option 2
  - This will result in people cutting down side streets and overfilling neighborhood streets that were not intended to support the level of traffic
- \* 70% of the morning traffic currently takes Gaston from Garland
  - TxDOT has studied Option 1 and Option 2 and does not anticipate any additional traffic being driven onto Gaston from Garland as a result of Option 2 versus Option 1

We support the decision that has been made by the public and TxDOT through the public input process, which is "Option 2".

Please do not delay this much needed enhancement to the 3G intersection any further and continue the process that was selected by local residents during the public input meetings.

Thank you,

Email to TxDOT: <u>Lani.Marshall@txdot.gov</u>

From: Carol Payne

Sent: Thursday, November 08, 2018 8:37 AM

To: Lani Marshall

Subject:Gaston/Garland Support for Option 2Attachments:Garland Road Option 2 Support Letter.pdf

This email originated from outside of the organization. Do not click links or open attachments unless you recognize the sender and know the content is safe.

Please see the attached letter.

Dear TxDOT,

My name is David Payne and I am a local resident impacted by the decisions made relating to the Gaston/Garland/Grand intersection. I am writing you today to let you know my opinion on the proposed changes at the Garland/Gaston/Grand ("3G") intersection. We would like to inform you of our support of the process (and subsequent result) surrounding the improvement to the 3G intersection. We believe that the public input process was fair, transparent, and that the result ("Option 2") is representative of the feedback provided by the public from those meetings. We further understand the following:

- There were 4 public input meetings dating back to May 2016
  - These meetings were advertised through direct mail campaigns to nearby residents, posted on social media, neighborhood association pages, and covered by the Lakewood Advocate
  - We feel that adequate notice/coverage was provided by the various groups involved
- "Option 2" was selected by residents who took the time to go to the public input meetings beginning back in 2016
  - o 70% (14 of 20) of the tables chose same version of the "Reverse-T" intersection (8 tables chose Option 2, 3 tables chose Option 4, and 3 tables chose Option 5)
  - o 25% (5 of 20) of the tables voted for Option 1
  - "Option 1" was among the 5 options presented the first time, but was not selected
- Option 1 would increase the wait time at 3G by 3-4x over Option 2
  - This will result in people cutting dawn side streets and overfilling neighborhood streets that were nat intended to support the level of traffic
- 70% of the morning traffic currently takes Gaston from Garland
  - TxDOT has studied Option 1 and Option 2 and does not anticipate any additional traffic being driven onto Gaston from Gorland as a result of Option 2 versus Option 1

We support the decision that has been made by the public and TxDOT through the public input process, which is "Option 2".

Please do not delay this much needed enhancement to the 3G intersection any further and continue the process that was selected by local residents during the public input meetings.

Thank you,

Email to TxDOT: Lani.Marshall@txdot.gov

From: Lani Marshall < Lani.Marshall@txdot.gov>
Sent: Friday, November 09, 2018 11:24 AM

**To:** Donna Swanson

**Cc:** Michelle Raglon; Christine Polito

**Subject:** RE: Support for Option 2 - Gaston/Garland/Grand

Good Morning Ms. Swanson,

Thank you for taking the time and providing us with your comment. Per our phone conversation, please provide us a hard copy or higher resolution of the attachment, we are having a tough time reading your comment in its entirety. Once we receive a copy that is legible, I would be glad to incorporated into the official project documentation. Also, I look forward meeting you next Tuesday at the public hearing.

Sincerely,

Lani Marshall



Lani Marshall, P.E., LEED AP Project Delivery Office/Schematics Development Supervisor 4777 U.S. Highway 80 Mesquite, Texas 75150-6643 (214)319-6585 (Direct)

From: Donna Swanson

Sent: Friday, November 09, 2018 9:48 AM

To: Lani Marshall

Subject: Support for Option 2 - Gaston/Garland/Grand

This email originated from outside of the organization. Do not click links or open attachments unless you recognize the sender and know the content is safe.

Please see attached our letter in support of Option 2. Thank you for your time and efforts on this project.

Regards,

Donna Swanson

ther ToDOS.

We can't is Design Settle-Michael I am a local ventilent for the devicions make extring to the design-fitted-Michael I am a local ventilent for the devicions make extrang to the design-fitted-Michael III and writing you taken to be just home my against an ide protected dranges at the defined/distant/Michael III internation. We would like to inform your of our against of the protection devicement must be assuming the improvement to the 35 internation. We believe that the public impolyments was filled. Throughout, and that the make II public impolyments was like it to protect the make III in a public from thisse meetings. We further understand the following.

- There were 4 public input meetings disting both to May 2026
   There meetings were informated frough distinct mall comparison to reach resident, pasked, on notal media, neighborhood constitute paper, and convent by the Labracoid Advante.
  - We first that adequate hotios/interrupt was provided by the intrinse process minuted.
- "Option 2" went solveter by receiving who have the time to go to the public travel meetings beginning back in 2008
   1991 (14 of 70) of the follow these names ordinated the "Research of" instruction (2 tables these cylains 2, 2 states their cylains 2, 2 states their cylains 2, 2 states that cylains 2.

- $_{\odot}$  25% (3 of 20) of the tables were the Option 2  $_{\odot}$  . Option 2' was among the 3 options, presented the first time, that was not selected
- "Option 2" was awaring set (against presented the first lines (air was not sketched)." Option 3" with instruction for water of the lines of the Confident 2".
   "Not with recall its presents on other stams into instruct and insufficing morphisms of shorts the view or not instructed to support the love of confident."
   "27% of the morning morphism and instruct distribution from distribution and shorts of the confident of the confident and confident and instruction are distribution of the confident and instruction are distribution of the confidence on confident provided in the confidence on confidence of the confidence of the confidence on confiden

We assport the decision that has been made to the public and TxDOT through the public hard process, which is "Getter 2".

The service of the plan much conduct or transmission to the Electronistic any higher and continue the process that was executed by their consideration from pulsar than the content by the consideration of the process that was executed by the content of the conte

Dona S. Swanson

Shall to TubOff: Just Manifest Strategy ACT San Highway Mail to TubOff: NoOrt Dafes Shallon Office - ACT San Highway

## Joshua Geyer

From: Lani Marshall <Lani.Marshall@txdot.gov>
Sent: Monday, November 12, 2018 7:13 PM

To: Aaron Hubbard

**Cc:** Michelle Raglon; Christine Polito; Joshua Geyer

**Subject:** RE: Option 2

**Attachments:** Re Option 2; Re Option 2

No problem Mr. Hubbard,

We have received all your e-mails.

Thanks!

Lani



Lani Marshall, P.E., LEED AP Project Delivery Office/Schematics Development Supervisor (214)319-6585 (Direct)

From: Aaron Hubbard

Sent: Saturday, November 10, 2018 10:04 AM

To: Lani Marshall Subject: Re: Option 2

This email originated from outside of the organization. Do not click links or open attachments unless you recognize the sender and know the content is safe.

## Lani,

My apologies, I had a miss-communication on my end. As Forest Hills residents we are in favor of the plan and proposition for option #2 as presented in the document. Please include it in your documentation. Thank you,

-Aaron

On Fri, Nov 9, 2018 at 5:33 PM Lani Marshall < Lani. Marshall@txdot.gov> wrote:

Mr. Hubbard,

Thank you for taking the time and providing us with your comment. Please note that it will be included in the official project documentation.
project documentation.
Sincerely,
Lani Marshall
× · · · · · ·
Lani Marshall, P.E., LEED AP
Project Delivery Office/Schematics Development Supervisor
(214)319-6585 (Direct)
(214)313-0363 (Direct)
From: Aaron Hubbard
Sent: Thursday, November 08, 2018 4:34 PM  To: Lani Marshall
Subject: Option 2
This email originated from outside of the organization. Do not click links or open attachments unless you
recognize the sender and know the content is safe.
-Aaron Hubbard
Executive Chef & Co-Founder
Garnish Kitchen



## Please expect longer than normal response times

Thursday - Sunday as we are in class.

#### **CONFIDENTIALITY NOTICE:**

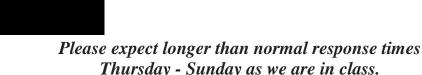
The contents of this email message and any attachments are intended solely for the addressee(s) and may contain confidential and/or privileged information and may be legally protected from disclosure. If you are not the intended recipient of this message or their agent, or if this message has been addressed to you in error, please immediately alert the sender by reply email and then delete this message and any attachments. If you are not the intended recipient, you are hereby notified that any use, dissemination, copying, or storage of this message or its attachments is strictly prohibited.



--

-Aaron Hubbard Executive Chef & Co-Founder





#### **CONFIDENTIALITY NOTICE:**

The contents of this email message and any attachments are intended solely for the addressee(s) and may contain confidential and/or privileged information and may be legally protected from disclosure. If you are not the intended recipient of this message or their agent, or if this message has been addressed to you in error, please immediately alert the sender by reply email and then delete this message and any attachments. If you are

not the intended recipient, you are hereby notified that any use, dissemination, copying, or storage of this message or its attachments is strictly prohibited.



From:	Lani Marshall <lani.marshall@txdot.gov></lani.marshall@txdot.gov>
Sent:	Monday, November 12, 2018 6:58 PM
То:	Alan Garrison
Cc:	Christine Polito; Michelle Raglon; Joshua Geyer

Mr. Garrison,

**Subject:** 

Thank you for taking the time and providing us with your comment. Please note that it will be included in the official project documentation.

RE: Support letter for Garland/Gaston/Grand OPTION 2

Sincerely,

Lani Marshall



Lani Marshall, P.E., LEED AP Project Delivery Office/Schematics Development Supervisor (214)319-6585 (Direct)

From: Alan Garrison

Sent: Sunday, November 11, 2018 2:41 PM

To: Lani Marshall

Subject: Support letter for Garland/Gaston/Grand OPTION 2

This email originated from outside of the organization. Do not click links or open attachments unless you recognize the sender and know the content is safe.

Lani-I did not know that there was an official letter supporting Option 2. Here it is. Thanks!

Dear TxDOT,

My name is \_\_\_\_\_\_ Alan Garrrison\_\_\_\_\_ and I am a local resident impacted by the decisions made relating to the Gaston/Garland/Grand intersection. I am writing you today to let you know my opinion on the proposed changes at the Garland/Gaston/Grand ("3G") intersection. We would like to inform you of our support of the process (and subsequent result) surrounding the improvement to the 3G intersection. We believe that the public input process was fair, transparent, and that the result ("Option 2") is representative of the feedback provided by the public from those meetings. We further understand the following:

There were 4 public input meetings dating back to May 2016

These meetings were advertised through direct mail campaigns to nearby residents, posted on social media, neighborhood association pages, and covered by the Lakewood Advocate

We feel that adequate notice/coverage was provided by the various groups involved

"Option 2" was selected by residents who took the time to go to the public input meetings beginning back in 2016

70% (14 of 20) of the tables chose some version of the "Reverse-T" intersection (8 tables chose Option 2, 3 tables chose Option 4, and 3 tables chose Option 5)

25% (5 of 20) of the tables voted for Option 1

Thank you.

"Option 1" was among the 5 options presented the first time, but was not selected

Option 1 would increase the wait time at 3G by 3-4x over Option 2

This will result in people cutting down side streets and overfilling neighborhood streets that were not intended to support the level of traffic

70% of the morning traffic currently takes Gaston from Garland

TxDOT has studied Option 1 and Option 2 and does not anticipate any additional traffic being driven onto Gaston from Garland as a result of Option 2 versus Option 1

We support the decision that has been made by the public and TxDOT through the public input process, which is "Option 2".

Please do not delay this much needed enhancement to the 3G intersection any further and continue the process that was selected by local residents during the public input meetings.

,,,,,,,,,,,,,,,,,,,,,,,,,,,,,,,,,,,,,,,		
Alan Garrison		

From: Lani Marshall < Lani.Marshall@txdot.gov>
Sent: Monday, November 12, 2018 7:18 PM

**To:** Amy Kristofek

**Cc:** Christine Polito; Michelle Raglon; Joshua Geyer

**Subject:** RE: 3G Intersection **Attachments:** 3G Intersection

Ms. Kristofek,

Thank you for taking the time and providing us with your comment. Please note that it will be included in the official project documentation.

Sincerely,

Lani Marshall

Lani Marshall, P.E., LEED AP Project Delivery Office/Schematics Development Supervisor (214)319-6585 (Direct)

----Original Message-----

From: Amy Kristofek

Sent: Wednesday, November 07, 2018 8:30 PM

To: Lani Marshall

Subject: 3G Intersection

This email originated from outside of the organization. Do not click links or open attachments unless you recognize the sender and know the content is safe.

 $[A\ Texas\ Department\ of\ Transportation\ (TxDOT)\ message] < https://urldefense.proofpoint.com/v2/url?u=https-3A\__www.txdot.gov_inside-2Dtxdot_media-2Dcenter_featured.html&d=DwIFAg&c=euGZstcaTDllvimEN8b7jXrwqOf-v5A\_CdpgnVfiiMM&r=b0-$ 

Wwo3M8yvw1djstz2Wtg&m=C0u\_1ETBHuvznySZuHxIVunTVfYomMNnln1B1lV8B44&s=2ZlL8QSs47opUP-U55QfX8E iufvu1AHcdAMaWO7JKA&e=>

Dear TxDOT,

My name is Amy L Kristofek and I am a local resident impacted by the decisions made relating to the Gaston/Garland/Grand intersection. I am writing you today to let you know my opinion on the proposed changes at the Garland/Gaston/Grand ("3G") intersection. We would like to inform you of our support of the process (and subsequent result) surrounding the improvement to the 3G intersection. We believe that the public input process was fair, transparent, and that the result ("Option 2") is representative of the feedback provided by the public from those meetings. We further understand the following:

#### There were 4 public input meetings dating back to May 2016

- o These meetings were advertised through direct mail campaigns to nearby residents, posted on social media, neighborhood association pages, and covered by the Lakewood Advocate
- o We feel that adequate notice/coverage was provided by the various groups involved

#### "Option 2" was selected by residents who took the time to go to the public input meetings beginning back in 2016

- o 70% (14 of 20) of the tables chose some version of the "Reverse-T" intersection (8 tables chose Option 2, 3 tables chose Option 4, and 3 tables chose Option 5)
- o 25% (5 of 20) of the tables voted for Option 1
- "Option 1" was among the 5 options presented the first time, but was not selected

#### Option 1 would increase the wait time at 3G by 3-4x over Option 2

• This will result in people cutting down side streets and overfilling neighborhood streets that were not intended to support the level of traffic

#### 70% of the morning traffic currently takes Gaston from Garland

 TxDOT has studied Option 1 and Option 2 and does not anticipate any additional traffic being driven onto Gaston from Garland as a result of Option 2 versus Option 1

## We support the decision that has been made by the public and TxDOT through the public input process, which is "Option 2".

Please do not delay this much needed enhancement to the 3G intersection any further and continue the process that was selected by local residents during the public input meetings.

Thank you,		
Amy L Kristofek		

Email to TxDOT: Lani.Marshall@txdot.gov

From: Lani Marshall < Lani.Marshall@txdot.gov>
Sent: Monday, November 12, 2018 6:52 PM

**To:** carmonannetta

**Cc:** Christine Polito; Michelle Raglon; Joshua Geyer

**Subject:** RE: Grand, Gaston, and Garland

Ms. Thomas,

Thank you for taking the time and providing us with your comment. Please note that it will be included in the official project documentation.

Sincerely,

Lani Marshall



Lani Marshall, P.E., LEED AP Project Delivery Office/Schematics Development Supervisor (214)319-6585 (Direct)

From: carmonannetta

Sent: Sunday, November 11, 2018 6:48 PM

To: Lani Marshall

Subject: Grand, Gaston, and Garland

This email originated from outside of the organization. Do not click links or open attachments unless you recognize the sender and know the content is safe.

Hi, I just want to put in my 3 cents for the hard T at this Dallas intersection.

Coming off Grand onto Gaston now is scary dangerous.

Thanks!

Annetta Thomas

Sent from my Verizon, Samsung Galaxy smartphone

From: Lani Marshall < Lani.Marshall@txdot.gov>
Sent: Monday, November 12, 2018 7:04 PM

**To:** Barbara Clay

**Cc:** Christine Polito; Michelle Raglon; Joshua Geyer

Subject: RE: 30

Attachments: Scanned Documents.pdf; Scanned Documents.pdf; Scanned Documents.pdf

Ms. Clay,

Thank you for taking the time and providing us with your comment as well as Mr. Berusten's comment. Please note that it will be included in the official project documentation.

Sincerely,

Lani Marshall



Lani Marshall, P.E., LEED AP Project Delivery Office/Schematics Development Supervisor (214)319-6585 (Direct)

From: Barbara Clay

Sent: Sunday, November 11, 2018 8:53 AM

To: Lani Marshall Subject: 3G

This email originated from outside of the organization. Do not click links or open attachments unless you recognize the sender and know the content is safe.

OBJ

OBJ

Out and about!



My name is and I am a local resident impacted by the decisions made relating to the Gaston/Garland/Grand intersection. I am writing you today to let you know my opinion on the proposed changes at the Garland/Gaston/Grand ("3G") intersection. We would like to inform you of our support of the process (and subsequent result) surrounding the improvement to the 3G intersection. We believe that the public input process was fair, transparent, and that the result ("Option 2") is representative of the feedback provided by the public from those meetings. We further understand the following:

- · There were 4 public input meetings dating back to May 2016
  - These meetings were advertised through direct mail campaigns to nearby residents, posted on social media, neighborhood association pages, and covered by the Lakewood Advocate
  - We feel that adequate notice/coverage was provided by the various groups involved
- "Option 2" was selected by residents who took the time to go to the public input meetings beginning back in 2016
  - o 70% (14 of 20) of the tables chose some version of the "Reverse-T" intersection (8 tables chose Option 2, 3 tables chose Option 4, and 3 tables chose Option 5)
  - . 25% (5 of 20) of the tables voted for Option 1
  - "Option 1" was among the 5 options presented the first time, but was not selected
- · Option 1 would increase the wait time at 3G by 3-4x over Option 2
  - This will result in people cutting down side streets and overfilling neighborhood streets that were not intended to support the level of traffic
- · 70% of the morning traffic currently takes Gaston from Garland
  - TxDOT has studied Option 1 and Option 2 and does not anticipate any additional traffic being driven onto Gaston from Garland as a result of Option 2 versus

We support the decision that has been made by the public and TxDDY through the public input process, which is "Option 2".

Please do not delay this much needed enhancement to the 3G intersection any further and continue the process that was selected by local residents during the public input meetings.

Thank you,

Email to TxDOT: Lani.Marshall@txdot.gov

Mail to TxDOT: TxDOT Dallas District Office - 4777 East

with a feed at the control of the property of the strong to the con-

THE REPORT OF THE PARTY OF THE

CONTRACTOR AND RESIDENCE OF THE PERSON OF TH

AT AMERICAN SERVICE OF COMMENTS OF THE STREET, AND ASSESSED AS A SERVICE OF THE STREET, AND ASSESSED ASSESSED AS A SERVICE OF THE STREET, AND ASSESSED ASSESSED AS A SERVICE OF THE STREET, AND ASSESSED AS A SERVICE OF THE STREET, ASSESSED AS A SERVICE OF THE STREET, AS A SE

Highway 80, Mesquite, Texas 75150

Dear TxDOT,
My name is proposed lam a local resident impacted by the decisions made relating to the Gaston/Garland/Grand intersection. I am writing you today to let you know my opinion on the proposed changes at the Garland/Gaston/Grand ("3G") intersection. We would like to inform you of our support of the process (and subsequent result) surrounding the improvement to the 3G intersection. We believe that the public input process was fair, transparent, and that the result ("Option 2") is representative of the feedback provided by the public from those meetings. We further understand the following:

· There were 4 public input meetings dating back to May 2016

- These meetings were advertised through direct mail campaigns to nearby residents, posted on social media, neighborhood association pages, and covered by the Lakewood Advocate
- We feel that adequate notice/coverage was provided by the various groups involved
- "Option 2" was selected by residents who took the time to go to the public input meetings beginning back in 2016
  - "Reverse-I" intersection (8 tables chose Option 2, 3 tables chose Option 4, and 3 tables chose Option 5)
  - 5 25% (5 of 20) of the tables voted for Option 1
  - "Option 1" was among the 5 options presented the first time, but was not selected
- · Option I would increase the wait time at 3G by 3-4x over Option 2
  - This will result in people cutting down side streets and overfilling neighborhood streets that were not intended to support the level of traffic
- . 70% of the morning traffic currently takes Gaston from Garland
  - TxDOT has studied Option 1 and Option 2 and does not anticipate any additional traffic being driven onto Gaston from Garland as a result of Option 2 wersus Option i

the public input process, which is "Option 2".

From: Lani Marshall <Lani.Marshall@txdot.gov>
Sent: Monday, November 12, 2018 6:09 PM

**To:** brad h

**Cc:** Michelle Raglon; Christine Polito; Joshua Geyer

Subject:RE: Option 2Attachments:Option 2.pdf

Ms. Huddleston,

Thank you for taking the time and providing us with your comment. Please note that it will be included in the official project documentation.

Sincerely,

Lani Marshall



Lani Marshall, P.E., LEED AP Project Delivery Office/Schematics Development Supervisor (214)319-6585 (Direct)

From: brad h

Sent: Monday, November 12, 2018 5:49 PM

To: Lani Marshall Subject: Option 2

This email originated from outside of the organization. Do not click links or open attachments unless you recognize the sender and know the content is safe.

Sent from Mail for Windows 10



Dear TxDOT,

My name is Lara Huddleston and I am a local resident impacted by the decisions made relating to the Gaston/Garland/Grand intersection. I am writing you today to let you know my opinion on the proposed changes at the Garland/Gaston/Grand ("3G") intersection. We would like to inform you of our support of the process (and subsequent result) surrounding the improvement to the 3G intersection. We believe that the public input process was fair, transparent, and that the result ("Option 2") is representative of the feedback provided by the public from those meetings. We further understand the following:

#### There were 4 public input meetings dating back to May 2016

- These meetings were advertised through direct mail campaigns to nearby residents, posted on social media, neighborhood association pages, and covered by the Lakewood Advocate
- We feel that adequate notice/coverage was provided by the various groups involved

#### "Option 2" was selected by residents who took the time to go to the public input meetings beginning back in 2016

- 70% (14 of 20) of the tables chose some version of the "Reverse-T" intersection (8 tables chose Option 2, 3 tables chose Option 4, and 3 tables chose Option 5)
- o 25% (5 of 20) of the tables voted for Option 1
- "Option 1" was among the 5 options presented the first time, but was not selected

### \*Option 1 would increase the wait time at 3G by 3-4x over Option 2

 This will result in people cutting down side streets and overfilling neighborhood streets that were not intended to support the level of traffic

### \*70% of the morning traffic currently takes Gaston from Garland

 TxDOT has studied Option 1 and Option 2 and does not anticipate any additional traffic being driven onto Gaston from Garland as a result of Option 2 versus Option 1

## We support the decision that has been made by the public and TxDOT through the public input process, which is "Option 2".

Please do not delay this much needed enhancement to the 3G intersection any further and continue the process that was selected by local residents during the public input meetings.

Thank you,

Lara Huddleston

Email to TxDOT: Lani.Marshall@txdot.gov

Mail to TxDOT: TxDOT Dallas District Office - 4777 East Highway 80, Mesquite, Texas 75150

Dear TxDOT,

My name is <u>Brad Huddleston</u> and I am a local resident impacted by the decisions made relating to the Gaston/Garland/Grand intersection. I am writing you today to let you know my opinion on the proposed changes at the Garland/Gaston/Grand ("3G") intersection. We would like to inform you of our support of the process (and subsequent result) surrounding the improvement to the 3G intersection. We believe that the public input process was fair, transparent, and that the result ("Option 2") is representative of the feedback provided by the public from those meetings. We further understand the following:

#### There were 4 public input meetings dating back to May 2016

- These meetings were advertised through direct mail campaigns to nearby residents, posted on social media, neighborhood association pages, and covered by the Lakewood Advocate
- We feel that adequate notice/coverage was provided by the various groups involved

### "Option 2" was selected by residents who took the time to go to the public input meetings beginning back in 2016

- 70% (14 of 20) of the tables chose some version of the "Reverse-T" intersection (8 tables chose Option 2, 3 tables chose Option 4, and 3 tables chose Option 5)
- o 25% (5 of 20) of the tables voted for Option 1
- "Option 1" was among the 5 options presented the first time, but was not selected

### \*Option 1 would increase the wait time at 3G by 3-4x over Option 2

 This will result in people cutting down side streets and overfilling neighborhood streets that were not intended to support the level of traffic

### •70% of the morning traffic currently takes Gaston from Garland

 TxDOT has studied Option 1 and Option 2 and does not anticipate any additional traffic being driven onto Gaston from Garland as a result of Option 2 versus Option 1

## We support the decision that has been made by the public and TxDOT through the public input process, which is "Option 2".

Please do not delay this much needed enhancement to the 3G intersection any further and continue the process that was selected by local residents during the public input meetings.

Thank you,

Email to TxDOT: <u>Lani.Marshall@txdot.gov</u>

Brad Suddleton

Mail to TxDOT: TxDOT Dallas District Office - 4777 East Highway 80, Mesquite, Texas 75150

From:Lani Marshall < Lani.Marshall@txdot.gov>Sent:Monday, November 12, 2018 6:25 PMTo:Brenda; Philip.Kingston@dallascityhall.comCc:Michelle Raglon; Christine Polito; Joshua Geyer

**Subject:** RE: weighing in on Option 2

Ms. Busch,

Thank you for taking the time and providing us with your comment. Please note that it will be included in the official project documentation.

Sincerely,

Lani Marshall



Lani Marshall, P.E., LEED AP Project Delivery Office/Schematics Development Supervisor (214)319-6585 (Direct)

From: Brenda

Sent: Monday, November 12, 2018 1:05 PM

To: Lani Marshall; Philip.Kingston@dallascityhall.com

Subject: weighing in on Option 2

This email originated from outside of the organization. Do not click links or open attachments unless you recognize the sender and know the content is safe.

I'd just like to weigh in and say I wish the city would leave the intersection alone, and save some tax dollars. My property taxes are about to price me out of the neighborhood, and they will be raised again thanks to the recent amendments that passed. I am all for supporting our schools, which on a national scale do not perform well. However, I am fully against wasteful road measures like this, when our property taxes are among the highest in the nation as well. (Not the VERY highest, mind you, but exorbitantly high).

Rather than spending MILLIONS of dollars "fixing" roads and changing traffic patterns that will please nobody, please put the money back in the city's coffers, into the schools, or back in the taxpayers' wallets.

Thank you for hearing me out.

Brenda Busch

From: Lani Marshall < Lani.Marshall@txdot.gov>
Sent: Monday, November 12, 2018 7:24 PM

**To:** Brent Bosworth

Cc:Michelle Raglon; Christine Polito; Joshua GeyerSubject:RE: Garland/Grand/Gaston - YES for Option 2Attachments:Scanned from a Xerox Multifunction Printer.pdf

Mr. Bosworth,

Thank you for taking the time and providing us with your comment. Please note that it will be included in the official project documentation.

Sincerely,

Lani Marshall

Lani Marshall, P.E., LEED AP Project Delivery Office/Schematics Development Supervisor (214)319-6585 (Direct)

----Original Message-----

From: Brent Bosworth

Sent: Monday, November 12, 2018 8:48 AM

To: Lani Marshall

Subject: Garland/Grand/Gaston - YES for Option 2

This email originated from outside of the organization. Do not click links or open attachments unless you recognize the sender and know the content is safe.

Dear TxDOT,

My name is \_\_Brent Bosworth\_\_\_ and I am a local resident impacted by the decisions made relating to the Gaston/Garland/Grand intersection. I am writing you today to let you know my opinion on the proposed changes at the Garland/Gaston/Grand ("3G") intersection. We would like to inform you of our support of the process (and subsequent result) surrounding the improvement to the 3G intersection. We believe that the public input process was fair, transparent, and that the result ("Option 2") is representative of the feedback provided by the public from those meetings. We further understand the following:

- \* There were 4 public input meetings dating back to May 2016
- o These meetings were advertised through direct mail campaigns to nearby residents, posted on social media, neighborhood association pages, and covered by the Lakewood Advocate
- o We feel that adequate notice/coverage was provided by the various groups involved
- \* "Option 2" was selected by residents who took the time to go to the public input meetings beginning back in 2016

Dear TxDOT,

My name is <u>Second</u> and I am a local resident impacted by the decisions made relating to the Gaston/Garland/Grand intersection. I am writing you today to let you know my opinion on the proposed changes at the Garland/Gaston/Grand ("3G") intersection. We would like to inform you of our support of the process (and subsequent result) surrounding the improvement to the 3G intersection. We believe that the public input process was fair, transparent, and that the result ("Option 2") is representative of the feedback provided by the public from those meetings. We further understand the following:

#### There were 4 public input meetings dating back to May 2016

- These meetings were advertised through direct mail campaigns to nearby residents, posted on social media, neighborhood association pages, and covered by the Lakewood Advocate
- We feel that adequate notice/coverage was provided by the various groups involved
- "Option 2" was selected by residents who took the time to go to the public input meetings beginning back in 2016
  - 70% (14 of 20) of the tables chase some version of the "Reverse-T" intersection (8 tables chose Option 2, 3 tables chose Option 4, and 3 tables chose Option 5)
  - o 25% (5 of 20) of the tables voted for Option 1
  - o "Option 1" was among the 5 options presented the first time, but was nat selected

#### Option 1 would increase the wait time at 3G by 3-4x over Option 2

- This will result in people cutting down side streets and overfilling neighborhood streets that were not intended to support the level of traffic
- 70% of the morning traffic currently takes Gaston from Garland
  - TxDOT has studied Option 1 and Option 2 and does not anticipate any additional traffic being driven onto Goston from Garland as a result of Option 2 versus Option 1

## We support the decision that has been made by the public and TxDOT through the public input process, which is "Option 2".

Please do not delay this much needed enhancement to the 3G intersection any further and continue the process that was selected by local residents during the public input meetings.

Thank you,

Email to TxDOT: Lani.Marshall@txdot.gov

Mall to TxDOT: TxDOT Dallas District Office - 4777 East Highway 80, Mesquite, Texas 75150

- o 70% (14 of 20) of the tables chose some version of the "Reverse-T" intersection (8 tables chose Option 2, 3 tables chose Option 4, and 3 tables chose Option 5)
- o 25% (5 of 20) of the tables voted for Option 1
- o "Option 1" was among the 5 options presented the first time, but was not selected
- \* Option 1 would increase the wait time at 3G by 3-4x over Option 2
- o This will result in people cutting down side streets and overfilling neighborhood streets that were not intended to support the level of traffic
- \* 70% of the morning traffic currently takes Gaston from Garland
- o TxDOT has studied Option 1 and Option 2 and does not anticipate any additional traffic being driven onto Gaston from Garland as a result of Option 2 versus Option 1

We support the decision that has been made by the public and TxDOT through the public input process, which is "Option 2".

Please do not delay this much needed enhancement to the 3G intersection any further and continue the process that was selected by local residents during the public input meetings.

was selected by local residents during the public input meetings.
Thank you,

Brent Bosworth

[A Texas Department of Transportation (TxDOT) message]<a href="https://urldefense.proofpoint.com/v2/url?u=https-3A\_\_www.txdot.gov\_inside-2Dtxdot\_media-2Dcenter\_featured.html&d=DwlFAg&c=euGZstcaTDllvimEN8b7jXrwqOf-v5A\_CdpgnVfiiMM&r=b0-Wwo3M8yvw1djstz2Wtg&m=pr5L9R-G3AM4ZogJnJydtc4lqG-qn-k2cagO5-6ihlE&s=ncJlhxOrB4iVnyu4mVd68sSilR1PDCLhb7hci495EdE&e=>

From: Lani Marshall <Lani.Marshall@txdot.gov>
Sent: Monday, November 12, 2018 7:02 PM

**To:** Funderburk, Carrie

Cc: Christine Polito; Michelle Raglon; Joshua Geyer

**Subject:** RE: 3G - Option 2

Ms. Funderburk,

Thank you for taking the time and providing us with your comment. Please note that it will be included in the official project documentation.

Sincerely,

Lani Marshall

Lani Marshall, P.E., LEED AP Project Delivery Office/Schematics Development Supervisor (214)319-6585 (Direct)

-----Original Message-----From: Funderburk, Carrie

Sent: Sunday, November 11, 2018 10:09 AM

To: Lani Marshall Subject: 3G - Option 2

This email originated from outside of the organization. Do not click links or open attachments unless you recognize the sender and know the content is safe.

I support Option 2!!

Sent from my iBall

CONFIDENTIALITY NOTICE: This message and any attachments are for the sole use of the intended recipient(s). This message is confidential and may also be privileged. If you are not the intended recipient, please contact the sender immediately, delete the contents of this message and do not use it for any purpose.

[A Texas Department of Transportation (TxDOT) message]<a href="https://urldefense.proofpoint.com/v2/url?u=https-3A\_\_www.txdot.gov\_inside-2Dtxdot\_media-2Dcenter\_featured.html&d=DwIGaQ&c=euGZstcaTDllvimEN8b7jXrwqOf-v5A\_CdpgnVfiiMM&r=b0-">https://urldefense.proofpoint.com/v2/url?u=https-3A\_\_www.txdot.gov\_inside-2Dtxdot\_media-2Dcenter\_featured.html&d=DwIGaQ&c=euGZstcaTDllvimEN8b7jXrwqOf-v5A\_CdpgnVfiiMM&r=b0-">https://urldefense.proofpoint.com/v2/url?u=https-3A\_\_www.txdot.gov\_inside-2Dtxdot\_media-2Dcenter\_featured.html&d=DwIGaQ&c=euGZstcaTDllvimEN8b7jXrwqOf-v5A\_CdpgnVfiiMM&r=b0-">https://urldefense.proofpoint.com/v2/url?u=https-3A\_\_www.txdot.gov\_inside-2Dtxdot\_media-2Dcenter\_featured.html&d=DwIGaQ&c=euGZstcaTDllvimEN8b7jXrwqOf-v5A\_CdpgnVfiiMM&r=b0-">https://urldefense.proofpoint.com/v2/url?u=https-3A\_\_www.txdot.gov\_inside-2Dtxdot\_media-2Dcenter\_featured.html&d=DwIGaQ&c=euGZstcaTDllvimEN8b7jXrwqOf-v5A\_CdpgnVfiiMM&r=b0-">https://urldefense.proofpoint.com/v2/url?u=https-3A\_\_www.txdot.gov\_inside-2Dtxdot\_media-2Dcenter\_featured.html&d=DwIGaQ&c=euGZstcaTDllvimEN8b7jXrwqOf-v5A\_CdpgnVfiiMM&r=b0-">https://urldefense.proofpoint.com/v2/urldefens

Wwo3M8yvw1djstz2Wtg&m=E4Js9AV7vbVn2gzLr7inoMp8NymhEgA6X0gQ1tu5I04&s=woNg75Y7wx3HvlkHxjU2FB25-MJTZ-pfHvEawnS9cK0&e=>

From: Lani Marshall <Lani.Marshall@txdot.gov>
Sent: Monday, November 12, 2018 7:27 PM

**To:** Chris McCauley

**Cc:** Christine Polito; Michelle Raglon; Joshua Geyer **Subject:** RE: Option 2 support letter - 8163 Santa Clara Dr

Mr. McCauley,

Thank you for taking the time and providing us with your comment. Please note that it will be included in the official project documentation.

Sincerely,

Lani Marshall



Lani Marshall, P.E., LEED AP Project Delivery Office/Schematics Development Supervisor (214)319-6585 (Direct)

From: Chris McCauley

Sent: Monday, November 12, 2018 7:25 PM

To: Lani Marshall

Subject: Option 2 support letter - 8163 Santa Clara Dr

This email originated from outside of the organization. Do not click links or open attachments unless you recognize the sender and know the content is safe.

#### Dear TxDOT,

My name is Chris McCauley and I am a local resident impacted by the decisions made relating to the Gaston/Garland/Grand intersection. I am writing you today to let you know my opinion on the proposed changes at the Garland/Gaston/Grand ("3G") intersection. I would like to inform you of my support of the process (and subsequent result) surrounding the improvement to the 3G intersection. I believe that the public input process was fair, transparent, and that the result ("Option 2") is representative of the feedback provided by the public from those meetings. I further understand the following:

- There were 4 public input meetings dating back to May 2016
  - These meetings were advertised through direct mail campaigns to nearby residents, posted on social media, neighborhood association pages, and covered by the Lakewood Advocate
  - We feel that adequate notice/coverage was provided by the various groups involved

- "Option 2" was selected by residents who took the time to go to the public input meetings beginning back in 2016
  - o 70% (14 of 20) of the tables chose some version of the "Reverse-T" intersection (8 tables chose Option 2, 3 tables chose Option 4, and 3 tables chose Option 5)
  - o 25% (5 of 20) of the tables voted for Option 1
  - o "Option 1" was among the 5 options presented the first time, but was not selected
- Option 1 would increase the wait time at 3G by 3-4x over Option 2
  - o This will result in people cutting down side streets and overfilling neighborhood streets that were not intended to support the level of traffic
- 70% of the morning traffic currently takes Gaston from Garland
  - TxDOT has studied Option 1 and Option 2 and does not anticipate any additional traffic being driven onto Gaston from Garland as a result of Option 2 versus Option 1

# I support the decision that has been made by the public and TxDOT through the public input process, which is "Option 2".

Please do not delay this much needed enhancement to the 3G intersection any further and continue the process that was selected by local residents during the public input meetings.

Thank you,	
Chris McCauley	



From: Lani Marshall <Lani.Marshall@txdot.gov>
Sent: Monday, November 12, 2018 7:07 PM

To: Chris Rex

**Cc:** Christine Polito; Michelle Raglon; Joshua Geyer

**Subject:** RE: 3G intersection

Mr. Rex,

Thank you for taking the time and providing us with your comment. Please note that it will be included in the official project documentation.

Sincerely,

Lani Marshall



Lani Marshall, P.E., LEED AP Project Delivery Office/Schematics Development Supervisor (214)319-6585 (Direct)

From: Chris Rex [

Sent: Saturday, November 10, 2018 7:13 PM

To: Lani Marshall

Subject: 3G intersection

This email originated from outside of the organization. Do not click links or open attachments unless you recognize the sender and know the content is safe.

Lani,

Option 2 for the Garland/Grand/Gaston intersection is the best option for traffic. Please keep that in mind since this is a traffic management decision. Local neighborhood interests don't take the entire city of Dallas' interests into account.

Thank you, Chris



From: Lani Marshall <Lani.Marshall@txdot.gov>
Sent: Monday, November 12, 2018 6:50 PM

To:

**Cc:** Christine Polito; Michelle Raglon; Joshua Geyer

**Subject:** RE: Garland/Grand/Gaston Intersection

**Attachments:** 3G\_Letter\_of\_Support.pdf

Ms. Sanford,

Thank you for taking the time and providing us with your comment. Please note that it will be included in the official project documentation.

Sincerely,

Lani Marshall



Lani Marshall, P.E., LEED AP Project Delivery Office/Schematics Development Supervisor (214)319-6585 (Direct)

From:

Sent: Monday, November 12, 2018 11:09 AM

To: Lani Marshall

Subject: Garland/Grand/Gaston Intersection

This email originated from outside of the organization. Do not click links or open attachments unless you recognize the sender and know the content is safe.

Please see the attached letter of support.

Regards,

**Christa Sanford** 

Baker Botts L.L.P.

Dear TxDOT,

My name is Christa Sanford and I am a local resident impacted by the decisions made relating to the Gaston/Garland/Grand intersection. I am writing you to let you know my opinion on the proposed changes at the Garland/Gaston/Grand ("3G") intersection. My husband and I would like to inform you of our support of the process (and subsequent result) surrounding the improvement to the 3G intersection. We believe that the public input process was fair, transparent, and that the result ("Option 2") is representative of the feedback provided by the public from those meetings. We further understand the following:

#### • There were 4 public input meetings dating back to May 2016

- o These meetings were advertised through direct mail campaigns to nearby residents, posted on social media, neighborhood association pages, and covered by the Lakewood Advocate
- o We feel that adequate notice/coverage was provided by the various groups involved

#### "Option 2" was selected by residents who took the time to go to the public input meetings beginning back in 2016

- o 70% (14 of 20) of the tables chose some version of the "Reverse-T" intersection (8 tables chose Option 2, 3 tables chose Option 4, and 3 tables chose Option 5)
- o 25% (5 of 20) of the tables voted for Option 1
- "Option 1" was among the 5 options presented the first time, but was not selected

#### Option 1 would increase the wait time at 3G by 3-4x over Option 2

• This will result in people cutting down side streets and overfilling neighborhood streets that were not intended to support the level of traffic

#### • 70% of the morning traffic currently takes Gaston from Garland

 TxDOT has studied Option 1 and Option 2 and does not anticipate any additional traffic being driven onto Gaston from Garland as a result of Option 2 versus Option 1

## We support the decision that has been made by the public and TxDOT through the public input process, which is "Option 2".

Please do not delay this much needed enhancement to the 3G intersection any further and continue the process that was selected by local residents during the public input meetings.

Thank you,

Christa and Ketric Sanford Forest Hills Residents

Email to TxDOT: Lani.Marshall@txdot.gov

Mail to TxDOT: TxDOT Dallas District Office - 4777 East Highway 80, Mesquite, Texas 75150

From: Lani Marshall < Lani.Marshall@txdot.gov>
Sent: Monday, November 12, 2018 6:45 PM

To: Crystal Bell

**Cc:** Christine Polito; Michelle Raglon; Joshua Geyer

**Subject:** RE: Gaston-Garland intersection

Ms. Bell,

Thank you for taking the time and providing us with your comment. Please note that it will be included in the official project documentation.

Sincerely,

Lani Marshall



Lani Marshall, P.E., LEED AP
Project Delivery Office/Schematics Development Supervisor
(214)319-6585 (Direct)

From: Crystal Bell

Sent: Monday, November 12, 2018 12:29 PM

To: Lani Marshall

Subject: Gaston-Garland intersection

This email originated from outside of the organization. Do not click links or open attachments unless you recognize the sender and know the content is safe.

Hello. I have been a resident of the Hollywood/Santa Monica neighborhood in Dallas since 1983. As you know, the neighborhood, which is of historical significance to the City of Dallas and is a Conservation District, is bordered on the east by Grand Avenue. I am in favor of Option 2 for the Gaston/Garland Road intersection for several reasons.

Option 1 will increase traffic on Grand and will have a negative, and potentially severe, impact on our neighborhood. It will mean that:

- Our neighbors on or near Grand will see an increase in high-speed, noisy, dangerous, and polluting traffic.
- It will be even more difficult to cross Grand Avenue in order to access the Tenison Park Pollinator Garden, Tenison Park, and Samuell Grand Park.

• There will be an increase in the number of commuters cutting through our neighborhood in order to get to Abrams/Columbia, Gaston and Live Oak. This will be a very real safety and noise concern.

It is vital that Option 2 is the one that is selected. Please keep this in mind at the public hearing on Tuesday evening, Nov. 13, at the Arboretum.

Thank you.

Crystal C. Bell



From: Lani Marshall < Lani.Marshall@txdot.gov>
Sent: Monday, November 12, 2018 6:59 PM
To: Daniel Ortman; Linda N. Ortman

**Cc:** Christine Polito; Michelle Raglon; Joshua Geyer

**Subject:** RE: 3G - Option 2 - DOrtman

**Attachments:** 3G - Option 2 - DOrtman.pdf; 3G - Option 2 - LNOrtman.pdf

Mr. & Mrs. Ortman,

Thank you for taking the time and providing us with your comments. Please note that it will be included in the official project documentation.

Sincerely,

Lani Marshall



Lani Marshall, P.E., LEED AP Project Delivery Office/Schematics Development Supervisor (214)319-6585 (Direct)

From: Daniel Ortman

Sent: Sunday, November 11, 2018 2:32 PM

To: Lani Marshall

Subject: 3G - Option 2 - DOrtman

This email originated from outside of the organization. Do not click links or open attachments unless you recognize the sender and know the content is safe.

#### **Daniel Ortman**



Dear TxDOT,

My name is Daniel Ortman and I am a local resident impacted by the decisions made relating to the Gaston/Garland/Grand intersection. I am writing you today to let you know my opinion on the proposed changes at the Garland/Gaston/Grand ("3G") intersection. We would like to inform you of our support of the process (and subsequent result) surrounding the improvement to the 3G intersection. We believe that the public input process was fair, transparent, and that the result ("Option 2") is representative of the feedback provided by the public from those meetings. We further understand the following:

- There were 4 public input meetings dating back to May 2016
  - These meetings were advertised through direct mail campaigns to nearby residents, posted on social media, neighborhood ossociation pages, and covered by the Lakewood Advocate
  - We feel that adequate notice/coverage was provided by the various groups involved
- "Option 2" was selected by residents who took the time to go to the public input meetings beginning back in 2016
  - o 70% (14 of 20) of the tables chose some version of the "Reverse-T" intersection (8 tables chose Option 2, 3 tables chose Option 4, and 3 tables chose Option 5)
  - o 25% (5 of 20) of the tables voted for Option 1
  - o "Option 1" was omong the 5 options presented the first time, but was not selected
- Option 1 would increase the wait time at 3G by 3-4x over Option 2
  - This will result in people cutting down side streets and overfilling neighborhood streets that were not intended to support the level of traffic
- 70% of the morning traffic currently takes Gaston from Garland
  - TxDOT has studied Option 1 and Option 2 and does not anticipate any additional traffic being driven onto Gaston from Garland as a result of Option 2 versus Option 1

We support the decision that has been made by the public and TxDOT through the public input process, which is "Option 2".

Please do not delay this much needed enhancement to the 3G intersection any further and continue the process that was selected by local residents during the public input meetings.

Thank you,

Email to TxDOT: Lani.Marshall@txdot.gov

Mail to TxDOT: TxDOT Dallas District Office - 4777 East Highway 80, Mesquite, Texas 75150

Dear TxDOT,

My name is Linda Ortman and I am a local resident impacted by the decisions made relating to the Gaston/Garland/Grand intersection. I am writing you today to let you know my opinion on the proposed changes at the Garland/Gaston/Grand ("3G") intersection. We would like to inform you of our support of the process (and subsequent result) surrounding the improvement to the 3G intersection. We believe that the public input process was fair, transparent, and that the result ("Option 2") is representative of the feedback provided by the public from those meetings. We further understand the following:

- There were 4 public input meetings dating back to May 2016
  - These meetings were advertised through direct mail campaigns to nearby residents, posted on social media, neighborhood association pages, and covered by the Lakewood Advocate
  - o We feel that adequate notice/coverage was provided by the various groups involved
- "Option 2" was selected by residents who took the time to go to the public input meetings beginning back in 2016
  - o 70% (14 of 20) of the tables chose some version of the "Reverse-T" intersection (8 tables chose Option 2, 3 tables chose Option 4, and 3 tables chose Option 5)
  - o 25% (5 of 20) of the tables voted for Option 1
  - o "Option 1" was among the 5 options presented the first time, but was not selected
- Option 1 would increase the wait time at 3G by 3-4x over Option 2
  - This will result in people cutting down side streets and overfilling neighborhood streets that were not intended to support the level of traffic
- 70% of the morning traffic currently takes Gaston from Garland
  - TxDOT has studied Option 1 and Option 2 and does not anticipate any additional traffic being driven onto Gaston from Garland as a result of Option 2 versus Option 1

We support the decision that has been made by the public and TxDOT through the public input process, which is "Option 2".

Please do not delay this much needed enhancement to the 3G intersection any further and continue the process that was selected by local residents during the public input meetings.

Mada Othnan

Email to TxDOT: Lani.Marshall@txdot.gov

Mail to TxDOT: TxDOT Dallas District Office - 4777 East Highway 80, Mesquite, Texas 75150

From: Lani Marshall < Lani.Marshall@txdot.gov>
Sent: Monday, November 12, 2018 7:13 PM

**To:** David Tarbet

**Cc:** Christine Polito; Michelle Raglon; Joshua Geyer

Subject:RE: Option 2 SupportAttachments:TxDot Option 2.pdf

Mr. Tarbet,

Thank you for taking the time and providing us with your comment. Please note that it will be included in the official project documentation.

Sincerely,

Lani Marshall

Lani Marshall, P.E., LEED AP Project Delivery Office/Schematics Development Supervisor (214)319-6585 (Direct)

----Original Message-----

From: David Tarbet

Sent: Saturday, November 10, 2018 9:00 AM

To: Lani Marshall

Subject: Option 2 Support

This email originated from outside of the organization. Do not click links or open attachments unless you recognize the sender and know the content is safe.

We are out of state and unable to attend the upcoming meeting. Attached please find our letter of support for Option 2.

[A Texas Department of Transportation (TxDOT) message]<a hre="https://urldefense.proofpoint.com/v2/url?u=https-34\_\_www.txdot.gov\_inside-2Dtxdot\_media-2Dcenter\_featured.html&d=DwIFAg&c=euGZstcaTDllvimEN8b7jXrwqOf-v5A\_CdpgnVfiiMM&r=b0-Wwo3M8yvw1djstz2Wtg&m=BKk0R0M2U0F48UXhXdI6TxVRFK-GoI7XN4xgnClwiw4&s=bNd6ajuc9WythBIPYVqAwbBRVs6eVEZvKOvfwpjTMYl&e=>

My name is David and Paula Tarbet and we are local residents impacted by the decisions made relating to the Gaston/Garland/Grand intersection. We are writing you today to let you know our opinion on the proposed changes at the Garland/Gaston/Grand ("3G") intersection. We would like to inform you of our support of the process (and subsequent result) surrounding the improvement to the 3G intersection. We believe that the public input process was fair, transparent, and that the result ("Option 2") is representative of the feedback provided by the public from those meetings. We further understand the following:

- There were 4 public input meetings dating back to May 2016
- These meetings were advertised through direct mail campaigns to nearby residents, posted on social media, neighborhood association pages, and covered by the Lakewood Advocate
- o We feel that adequate notice/coverage was provided by the various groups involved
- "Option 2" was selected by residents who took the time to go to the public input meetings beginning back in 2016
- o 70% (14 of 20) of the tables chose some version of the "Reverse-T" intersection (8 tables chose Option 2, 3 tables chose Option 4, and 3 tables chose Option 5)
- o 25% (5 of 20) of the tables voted for Option 1
- o "Option 1" was among the 5 options presented the first time, but was not selected
- Option 1 would increase the wait time at 3G by 3-4x over Option 2
- o This will result in people cutting down side streets and overfilling neighborhood streets that were not intended to support the level of traffic
- 70% of the morning traffic currently takes Gaston from Garland
- o TxDOT has studied Option 1 and Option 2 and does not anticipate any additional traffic being driven onto Gaston from Garland as a result of Option 2 versus Option 1

We support the decision that has been made by the public and TxDOT through the public input process, which is "Option 2".

Please do not delay this much needed enhancement to the 3G intersection any further and continue the process that was selected by local residents during the public input meetings.

Thank you,
David and Paula Tarbet

From: Lani Marshall < Lani.Marshall@txdot.gov>
Sent: Monday, November 12, 2018 6:24 PM

To: David LaBrec

**Cc:** Christine Polito; Michelle Raglon; Joshua Geyer

**Subject:** RE: Gaston/Garland intersection

No problem Mr. LaBrec.

Lani



Lani Marshall, P.E., LEED AP Project Delivery Office/Schematics Development Supervisor (214)319-6585 (Direct)

From: David LaBrec [

Sent: Monday, November 12, 2018 2:07 PM

To: Lani Marshall

Subject: Fwd: Gaston/Garland intersection

This email originated from outside of the organization. Do not click links or open attachments unless you recognize the sender and know the content is safe.

I think I got confused on which option is which. I'm against the option that's designed to reduce traffic flow from Garland/Grand to and from Gaston. Sorry about the confusion.

Dave LaBrec

Begin forwarded message:

From: David LaBrec

**Date:** November 12, 2018 at 1:48:24 PM CST

To: Lani.Marshall@txdot.gov

**Subject: Gaston/Garland intersection** 

I am in favor of option 1 which is far better than option 2. Gastonwood is a thoroughfare and needs to continue to be used as such.

As to the people living on Gaston who say that option 1 will cause a safety hazard for children who play in their front yards, that's a total falsehood. No children play in the front yards on Gaston road-none-ever!

Please use option one for the convenience of all of the residents of the community.



From: Lani Marshall <Lani.Marshall@txdot.gov>
Sent: Monday, November 12, 2018 6:16 PM

**To:** Dominique Whelan

**Cc:** Christine Polito; Michelle Raglon; Joshua Geyer

**Subject:** RE: Support for Option 2 at 3G

**Attachments:** 3G\_Letter\_of\_Support\_(Individual)-2-4.docx

Mr. Wrobel,

Thank you for taking the time and providing us with your comment. Please note that it will be included in the official project documentation.

Sincerely,

Lani Marshall



Lani Marshall, P.E., LEED AP Project Delivery Office/Schematics Development Supervisor (214)319-6585 (Direct)

From: Dominique Whelan

Sent: Monday, November 12, 2018 4:52 PM

To: Lani Marshall

Subject: Support for Option 2 at 3G

This email originated from outside of the organization. Do not click links or open attachments unless you recognize the sender and know the content is safe.



Dear TxDOT,

My name is David Wrobel and I am a local resident impacted by the decisions made relating to the Gaston/Garland/Grand intersection. I am writing you today to let you know my opinion on the proposed changes at the Garland/Gaston/Grand ("3G") intersection. We would like to inform you of our support of the process (and subsequent result) surrounding the improvement to the 3G intersection. We believe that the public input process was fair, transparent, and that the result ("Option 2") is representative of the feedback provided by the public from those meetings. We further understand the following:

#### There were 4 public input meetings dating back to May 2016

- o These meetings were advertised through direct mail campaigns to nearby residents, posted on social media, neighborhood association pages, and covered by the Lakewood Advocate
- o We feel that adequate notice/coverage was provided by the various groups involved

## • "Option 2" was selected by residents who took the time to go to the public input meetings beginning back in 2016

- o 70% (14 of 20) of the tables chose some version of the "Reverse-T" intersection (8 tables chose Option 2, 3 tables chose Option 4, and 3 tables chose Option 5)
- o 25% (5 of 20) of the tables voted for Option 1
- "Option 1" was among the 5 options presented the first time, but was not selected

#### Option 1 would increase the wait time at 3G by 3-4x over Option 2

o This will result in people cutting down side streets and overfilling neighborhood streets that were not intended to support the level of traffic

#### 70% of the morning traffic currently takes Gaston from Garland

 TxDOT has studied Option 1 and Option 2 and does not anticipate any additional traffic being driven onto Gaston from Garland as a result of Option 2 versus Option 1

## We support the decision that has been made by the public and TxDOT through the public input process, which is "Option 2".

Please do not delay this much needed enhancement to the 3G intersection any further and continue the process that was selected by local residents during the public input meetings.

Thank you,

David Wrobel

Email to TxDOT: Lani.Marshall@txdot.gov

Mail to TxDOT: TxDOT Dallas District Office - 4777 East Highway 80, Mesquite, Texas 75150

From: Lani Marshall <Lani.Marshall@txdot.gov>
Sent: Monday, November 12, 2018 6:49 PM

**To:** Smith, Dawn

**Cc:** Christine Polito; Michelle Raglon; Joshua Geyer

Subject:RE: Support for 3G Option 2Attachments:3G Option 2 Support.pdf

Mr. & Mrs. Smith,

Thank you for taking the time and providing us with your comment. Please note that it will be included in the official project documentation.

Sincerely,

Lani Marshall



Lani Marshall, P.E., LEED AP Project Delivery Office/Schematics Development Supervisor (214)319-6585 (Direct)

From: Smith, Dawn [

Sent: Monday, November 12, 2018 11:23 AM

To: Lani Marshall

Subject: Support for 3G Option 2

This email originated from outside of the organization. Do not click links or open attachments unless you recognize the sender and know the content is safe.

My husband and I live on the east side of White Rock Lake, near San Rafael and Garland. We support Option 2. Please find our support forms attached. I plan to be at the meeting tomorrow night to show support as well. Thank you for all the hard work you're doing to get this issue ironed out.

#### **Dawn Smith**

Petroleum Analyst Coordinator Netherland, Sewell & Associates, Inc.

Dallas, Texas |

www.netherlandsewell.com

# GARLAND/GASTON/GRAND ("3G") INTERSECTION Support for Preferred Option 2

We support the process (and subsequent result) surrounding the improvement to the Gaston/Garland/Grand ("3G") intersection in East Dallas. We believe that the public input process was fair, transparent, and that the result "Option 2" is representative of the feedback provided by the public from those meetings. We further understand the following:

- Option 2 has the largest green space to enhance beautification of the gateway to our area whereas the LCFRT is advocating for smaller green space at 3G.
- Option 2 has the shortest crosswafks thus making pedestrian/cyclist navigation less dangerous
  while the option 1 creates "islands" in the middle of the intersection where people will be
  stranded during the 5 traffic light cycles.
- Option 2 has fewer traffic light cycles (3 compared to 5 with LCRFT's option 1), thus making it
  more efficient for automobiles AND safer for pedestrians. MORE traffic lights make it MORE
  complicated for everyone!
- Option 2 has less waiting time for drivers [5.3 seconds as opposed to 30.5 seconds with LCRFT's option 1 (8.1 seconds currently)]. Once more, with a 30.5 second delay (over 3 times more than what it is now!) that the LCFRT advocates, it will inevitably force traffic from Garland Road to start using Winsted as a reliever route. Thereby increasing traffic on Loving, White Rock Road, Lakeshore, and the entire Lakewood neighborhood near White Rock Lake.
- Option 2 is % million dollars cheaper than what the LCFRT (distracting yard sign campaign) is advocating.
- Option 2 was selected by residents, businesses, and stakeholders who took the time to go to the
  public input meetings beginning back in 2016
- 70% (14 of 20) of the tables at the public meetings chose some version of the "Reverse-T" intersection (8 tables chose Option 2, 3 tables chose Option 4, and 3 tables chose Option 5).
- The natural flow shows that 70% of current morning traffic takes Gaston from Garland
- TxDOT has studied Option 1 and Option 2 and does not anticipate any additional traffic being driven onto Gaston from Garland as a result of Option 2 versus Option 1.

Please do not delay this much needed enhancement to the 3G intersection any further and allow TxDOT to continue the process that was selected by your constituents during the public input meetings.

We support the process that led to the decision that was made by the public and TxDOT through the public input process (also known as "Option 2").

Thank you	5 1 5 1	
Signed: ' au	selly mut	
Address		data cara ar

# GARLAND/GASTON/GRAND ("3G") INTERSECTION Support for Preferred Option 2

We support the process (and subsequent result) surrounding the improvement to the Gaston/Garland/Grand ("3G") intersection in East Dallas. We believe that the public input process was fair, transparent, and that the result "**Option 2**" is representative of the feedback provided by the public from those meetings. We further understand the following:

- Option 2 has the largest green space to enhance beautification of the gateway to our area whereas the LCFRT is advocating for smaller green space at 3G.
- Option 2 has the shortest crosswalks thus making pedestrian/cyclist navigation less dangerous
  while the option 1 creates "islands" in the middle of the intersection where people will be
  stranded during the 5 traffic light cycles.
- Option 2 has fewer traffic light cycles (3 compared to 5 with LCRFT's option 1), thus making it
  more efficient for automobiles AND safer for pedestrians. MORE traffic lights make it MORE
  complicated for everyone!
- Option 2 has less waiting time for drivers [5.3 seconds as opposed to 30.5 seconds with LCRFT's option 1 (8.1 seconds currently)]. Once more, with a 30.5 second delay (over 3 times more than what it is now!) that the LCFRT advocates, it will inevitably force traffic from Garland Road to start using Winsted as a reliever route. Thereby increasing traffic on Loving, White Rock Road, Lakeshore, and the entire Lakewood neighborhood near White Rock Lake.
- Option 2 is ½ million dollars cheaper than what the LCFRT (distracting yard sign campaign) is advocating
- Option 2 was selected by residents, businesses, and stakeholders who took the time to go to the public input meetings beginning back in 2016
- 70% (14 of 20) of the tables at the public meetings chose some version of the "Reverse-T" intersection (8 tables chose Option 2, 3 tables chose Option 4, and 3 tables chose Option 5)
- . The natural flow shows that 70% of current morning traffic takes Gaston from Garland
- TxDOT has studied Option 1 and Option 2 and does not anticipate any additional traffic being driven onto Gaston from Garland as a result of Option 2 versus Option 1.

Please do not delay this much needed enhancement to the 3G intersection any further and allow TxDOT to continue the process that was selected by your constituents during the public input meetings.

We support the process that led to the decision that was made by the public and TxDOT through the public input process (also known as "Option 2").

Thank you	
Signed: Glenn Inth	
Address	

From: Lani Marshall <Lani.Marshall@txdot.gov>
Sent: Monday, November 12, 2018 6:15 PM

**To:** Denise Bethel Molina

**Cc:** Christine Polito; Michelle Raglon; Joshua Geyer

Subject:RE: Option 2Attachments:Marshall.pdf

Ms. Molina,

Thank you for taking the time and providing us with your comment. Please note that it will be included in the official project documentation.

Sincerely,

Lani Marshall



Lani Marshall, P.E., LEED AP Project Delivery Office/Schematics Development Supervisor (214)319-6585 (Direct)

From: Denise Bethel Molina

Sent: Monday, November 12, 2018 6:13 PM

To: Lani Marshall Subject: Option 2

This email originated from outside of the organization. Do not click links or open attachments unless you recognize the sender and know the content is safe.

Mrs. Marshall,

Enclosed is my letter in support of option #2 for the Garland/Gaston intersection.

Regards,

Denise Molina



Dear TxDOT,

My name is \_\_\_\_\_\_\_ and ! am a local resident impacted by the decisions made relating to the Gaston/Garland/Grand intersection. I am writing you today to let you know my opinion on the proposed changes at the Garland/Gaston/Grand ("3G") intersection. We would like to inform you of our support of the process (and subsequent result) surrounding the improvement to the 3G intersection. We believe that the public input process was fair, transparent, and that the result ("Option 2") is representative of the feedback provided by the public from those meetings. We further understand the following:

#### There were 4 public input meetings dating back to May 2016

- These meetings were advertised through direct mail campaigns to nearby residents, posted on social media, neighborhood association pages, and covered by the Lakewood Advocate
- We feel that adequate notice/coverage was provided by the various groups involved

#### "Option 2" was selected by residents who took the time to go to the public input meetings beginning back in 2016

- 70% (14 of 20) of the tables chose some version of the "Reverse-T" intersection (8 tables chose Option 2, 3 tables chose Option 4, and 3 tables chose Option 5)
- 25% (5 of 20) of the tables voted for Option 1
- "Option 1" was among the 5 options presented the first time, but was not selected

#### Option 1 would increase the woit time at 3G by 3-4x over Option 2

 This will result in people cutting dawn side streets and overfilling neighborhood streets that were not intended to support the level of traffic

#### 70% of the morning traffic currently takes Gaston from Garland

 TxDOT has studied Option 1 and Option 2 and does not onticipate any additional traffic being driven onto Gaston from Garland as a result of Option 2 versus Option 1

# We support the decision that has been made by the public and TxDOT through the public input process, which is "Option 2".

Please do not delay this much needed enhancement to the 3G intersection any further and continue the process that was selected by local residents during the public input meetings.

Thank you,

Email to TxDOT: Lani.Marshall@txdot.gov

From: Lani Marshall <Lani.Marshall@txdot.gov>
Sent: Monday, November 12, 2018 7:15 PM

To: Erin

**Cc:** Christine Polito; Michelle Raglon; Joshua Geyer

**Subject:** RE: GGG Intersection **Attachments:** 2018-11-09 15-42.pdf

Ms. Foster,

Thank you for taking the time and providing us with your comment. Please note that it will be included in the official project documentation.

Sincerely,

Lani Marshall



Lani Marshall, P.E., LEED AP Project Delivery Office/Schematics Development Supervisor (214)319-6585 (Direct)

From: Erin

To: Lani Marshall

Subject: GGG Intersection

This email originated from outside of the organization. Do not click links or open attachments unless you recognize the sender and know the content is safe.

Lani,

Please see attached, 2 letters in support of Option 2 for the rerouting of Garland, Gaston & Grand. Regards,

Е

\_\_\_

Sent with Genius Scan for iOS.

https://dl.tglapp.com/genius-scan

Bob & Erin Foster

Dear TxDOT, When the Lower and I am a local resident impacted by the decisions made relating to the Gaston/Garland/Grand intersection. I am writing you today to let you know my opinion on the proposed changes at the Garland/Gaston/Grand ("3G") intersection. We would like to inform you of our support of the process (and subsequent result) surrounding the improvement to the 3G intersection. We believe that the public input process was fair, transparent, and that the result ("Option 2") is representative of the feedback provided by the public from those meetings. We further understand the following:

- · There were 4 public input meetings dating back to May 2016
  - These meetings were advertised through direct mail campaigns to nearby residents, posted on social media, neighborhood association pages, and covered by the Lakewood Advocate
  - We feel that adequate notice/coverage was provided by the various groups involved
- "Option 2" was selected by residents who took the time to go to the public input meetings beginning back in 2016
  - o 70% (14 of 20) of the tables chose some version of the "Reverse-T" intersection (8 tables chose Option 2, 3 tables chose Option 4, and 3 tables chose Option 5)
  - o 25% (5 of 20) of the tables voted for Option 1
  - "Option 1" was among the 5 options presented the first time, but was not selected
- Option I would increase the wait time at 3G by 3-4x over Option 2
  - This will result in people cutting down side streets and overfilling neighborhood streets that were not intended to support the level of traffic
- . 70% of the morning traffic currently takes Gaston from Garland
  - TxDOT has studied Option 1 and Option 2 and does not anticipate any additional traffic being driven onto Gaston from Garland as a result of Option 2 versus Option 1

We support the decision that has been made by the public and TxDOT through the public input process, which is "Option 2".

Please do not delay this much needed enhancement to the 3G intersection any further and continue the process that was

selected by local residents during the public input meetings.

Email to TxDQT: Lani Marshall@txdot.gov

Mail to TxDOT: TxDOT Dallas District Office - 4777 East

Highway 80, Mesquite, Texas 75150

Dear TxDOT,
My name is Nobert Ts size and I am a local resident impacted by the decisions made relating to the Gaston/Garland/Grand intersection. I am writing you today to let you know my opinion on the proposed changes at the Garland/Gaston/Grand ("3G") intersection. We would like to inform you of our support of the process (and subsequent result) surrounding the improvement to the 3G intersection. We believe that the public input process was fair, transparent, and that the result ("Option 2") is representative of the feedback provided by the public from those meetings. We further understand the following:

- There were 4 public input meetings dating back to May 2016
  - These meetings were advertised through direct mail campaigns to nearby residents, posted on social media, neighborhood association pages, and covered by the Lakewood Advocate
  - We feel that adequate notice/coverage was provided by the various groups involved
- "Option 2" was selected by residents who took the time to go to the public input meetings beginning back in 2016
  - o 70% (14 of 20) of the tables chose some version of the "Reverse-T" intersection (8 tables chose Option 2, 3 tables chose Option 4, and 3 tables chose Option 5)
  - o 25% (5 of 20) of the tables voted for Option 1
  - "Option 1" was among the 5 options presented the first time, but was not selected
- Option 1 would increase the wait time at 3G by 3-4x over Option 2
  - This will result in people cutting down side streets and overfilling neighborhood streets that were not intended to support the level of traffic
- 70% of the morning traffic currently takes Gaston from Garland
  - TxDOT has studied Option 1 and Option 2 and does not anticipate any additional traffic being driven onto Gaston from Garland as a result of Option 2 versus Option 1

We support the decision that has been made by the public and TxDOT through the public input process, which is "Option 2".

Please do not delay this much needed enhancement to the 3G intersection any further and continue the process that was

selected by local residents during the public input meetings.

Thank you,

Email to TxDOT Lani Marshall@txdot.gov

Mail to TxDOT: TxDOT Dallas District Office - 4777 East

Highway 80, Mesquite, Texas 75150

From: Lani Marshall < Lani.Marshall@txdot.gov>
Sent: Monday, November 12, 2018 7:15 PM

**To:** Castillo, Gloria

**Cc:** Christine Polito; Michelle Raglon; Joshua Geyer

**Subject:** RE: November 9 **Attachments:** November 9.pdf

Ms. Castillo,

Thank you for taking the time and providing us with your comment. Please note that it will be included in the official project documentation.

Sincerely,

Lani Marshall



Lani Marshall, P.E., LEED AP Project Delivery Office/Schematics Development Supervisor (214)319-6585 (Direct)

From: Castillo, Gloria

Sent: Friday, November 09, 2018 3:44 PM

To: Lani Marshall Subject: November 9

This email originated from outside of the organization. Do not click links or open attachments unless you recognize the sender and know the content is safe.

Dear Ms. Marshall:

Please see the attached regarding the 3G.

Thank you your attention to this matter – it is very important to us and our neighborhood.



November 9, 2018

Dear TxDOT:

My name is GLORIA CASTILLO and I am a local resident impacted by the decisions made relating to the Gaston/Garland/Grand intersection. I am writing you today to let you know my opinion on the proposed changes at the Garland/Gaston/Grand ("3G") intersection. We would like to inform you of our support of the process (and subsequent result) surrounding the improvement to the 3G intersection. We believe that the public input process was fair, transparent, and that the result ("Option 2") is representative of the feedback provided by the public from those meetings. We further understand the following:

#### There were 4 public input meetings dating back to May 2016

These meetings were advertised through direct mail campaigns to nearby residents, posted on social media, neighborhood association pages, and covered by the Lakewoo Advocate.

We feel that adequate notice/coverage was provided by the various groups involved

## - "Option 2" was selected by resident who took the time to go to the public input meetings beginning back in 2016

70% (14 of 20) of the tables chose some version of the "Reverse-T" intersection (8 tables chose Option 2, 3 tables chose Option 4, and 3 tables chose Option 5)

25% (5 of 20) of the tables voted for Option 1

"Option 1" was among the 5 options presented the first time but was not selected

#### Option 1 would increase the wait time at 3G by 3-4x over Option 2

This will result in people cutting down side streets and overfilling neighborhood streets that were not intended to support the level of traffic

#### - 70% of the morning traffic currently takes Gaston from Garland

TxDOT has studied Option 1 and Option 2 and does not anticipate any additional traffic being driven onto Gaston from Garland as a result of Option 2 versus Option 1

## We support the decision that has been made by the public and TxDOT through the public input process, which is "Option 2."

Please do not delay this much needed enhancement to the 3G intersection any further and continue the process that was selected by local resident during the public input meetings.

Thank you.

Gloria and Lorenzo Castillo

From: Lani Marshall <Lani.Marshall@txdot.gov>
Sent: Monday, November 12, 2018 6:18 PM

To: GLORIA TARPLEY

Cc: Christine Polito; Michelle Raglon; Joshua Geyer

**Subject:** RE: 3-G Intersection re-design....

Ms. Tarpley,

Thank you for taking the time and providing us with your comment. Please note that it will be included in the official project documentation.

Sincerely,

Lani Marshall

Lani Marshall, P.E., LEED AP Project Delivery Office/Schematics Development Supervisor (214)319-6585 (Direct)

----Original Message-----

From: GLORIA TARPLEY

Sent: Monday, November 12, 2018 2:28 PM

To: Lani Marshall

Subject: 3-G Intersection re-design....

This email originated from outside of the organization. Do not click links or open attachments unless you recognize the sender and know the content is safe.

Ms. Marshall,

I have lived in Forest Hills, very near the 3-G intersection, for the last 31 years, and I have always been concerned about my safety going through the intersection, at least once a day. The re-striping that was done some time ago was a huge improvement, but it is still a very, very dangerous intersection. As a result of my proximity to the intersection, I've followed the process you have been engaged in very closely, and am fully supportive of Option 2 — not only is it the best choice for the neighborhood, but it was also arrived at through a consultative, thoughtful, and transparent process.

I have been dismayed by the noise and agitation that has been generated lately by the recent opposition — the group opposing Option 2 is either genuinely misinformed about the options, or is cynically spreading misinformation for its own agenda. PLEASE STICK WITH OPTION 2 AS HAS BEEN PLANNED, AND MOVE FULL SPEED AHEAD WITH THE ROADWORK! Thank you so very much for taking the time to read this, and thank you for all you do for us, in the vicinity of this most critical intersection.

Best regards, Gloria Tarpley

Gloria M. Tarpley

[A Texas Department of Transportation (TxDOT) message]<a href="https://urldefense.proofpoint.com/v2/url?u=https-3A\_\_www.txdot.gov\_inside-2Dtxdot\_media-2Dcenter\_featured.html&d=DwIGaQ&c=euGZstcaTDllvimEN8b7jXrwqOf-v5A\_CdpgnVfiiMM&r=b0-Wwo3M8yvw1djstz2Wtg&m=-9LiNtN\_Sm-Wy9vZ0NJmdJ4kY3DBTpMuA9GErb\_9BxM&s=FJ89qb2VKg5lLpQoqFGO\_MShqXwvTjygjrL\_\_azhEUY&e=>

From: Lani Marshall <Lani.Marshall@txdot.gov>
Sent: Monday, November 12, 2018 7:19 PM

To: Gustavo Molina

Cc: Joshua Geyer; Michelle Raglon; Christine Polito

**Subject:** RE: Gaston/Carland

Attachments: Option2.pdf

Mr. Molina,

Thank you for taking the time and providing us with your comment. Please note that it will be included in the official project documentation.

Sincerely,

Lani Marshall



Lani Marshall, P.E., LEED AP Project Delivery Office/Schematics Development Supervisor (214)319-6585 (Direct)

From: Gustavo Molina

Sent: Monday, November 12, 2018 6:36 PM

To: Lani Marshall

Subject: Gaston/Carland

This email originated from outside of the organization. Do not click links or open attachments unless you recognize the sender and know the content is safe.

Lani,

Attached to this email is my letter in support of Option 2 for the Gaston/Garland intersection.

Regards,

Gustavo Molina



Dear TxDOT,

My name is <u>Coustavo Modina</u> and I am a local resident impacted by the decisions made relating to the Gaston/Garland/Grand intersection. I am writing you today to let you know my opinion on the proposed changes at the Garland/Gaston/Grand ("3G") intersection. We would like to inform you of our support of the process (and subsequent result) surrounding the improvement to the 3G intersection. We believe that the public input process was fair, transparent, and that the result ("Option 2") is representative of the feedback provided by the public from those meetings. We further understand the following:

#### • There were 4 public input meetings dating back to May 2016

- These meetings were advertised through direct mail campaigns to nearby residents, posted on social media, neighborhood association pages, and covered by the Lakewood Advocate
- We feel that adequate notice/coverage was provided by the various groups involved

## • "Option 2" was selected by residents who took the time to go to the public input meetings beginning back in 2016

- 70% (14 of 20) of the tables chose some version of the "Reverse-T" intersection (8 tables chose Option 2, 3 tables chose Option 4, and 3 tables chose Option 5)
- o 25% (5 of 20) of the tables voted for Option 1
- "Option 1" was among the 5 options presented the first time, but was not selected

#### Option 1 would increase the wait time at 3G by 3-4x over Option 2

 This will result in people cutting down side streets and overfilling neighborhood streets that were not intended to support the level of traffic

#### • 70% of the morning traffic currently takes Gaston from Garland

 TxDOT has studied Option 1 and Option 2 and does not anticipate any additional traffic being driven onto Gaston from Garland as a result of Option 2 versus Option 1

# We support the decision that has been made by the public and TxDOT through the public input process, which is "Option 2".

Please do not delay this much needed enhancement to the 3G intersection any further and continue the process that was selected by local residents during the public input meetings.

Thank you,

Email to TxDOT: Lani.Marshall@txdot.gov

From: Lani Marshall <Lani.Marshall@txdot.gov>
Sent: Monday, November 12, 2018 6:17 PM

To: Nakita Johnson

**Cc:** Michelle Raglon; Christine Polito; Joshua Geyer **Subject:** RE: Gaston/Garland/Grand Intersection; Option #2

**Attachments:** Scanned Documents.pdf

Ms. Johnson,

Thank you for taking the time and providing us with your comment. Please note that it will be included in the official project documentation.

Sincerely,

Lani Marshall



Lani Marshall, P.E., LEED AP Project Delivery Office/Schematics Development Supervisor (214)319-6585 (Direct)

From: Nakita Johnson

Sent: Monday, November 12, 2018 2:58 PM

To: Lani Marshall

Subject: Gaston/Garland/Grand Intersection; Option #2

This email originated from outside of the organization. Do not click links or open attachments unless you recognize the sender and know the content is safe.

OBJ Hello Lani-

Please find attached a letter of support for Option 2!

We have had several public meetings, where option 2 was decided by those who have been participating in this very open public input process dating back to 2016. I hope TxDOT does not let this project be derailed by those who were not involved over the last 2 years of public meetings.



Dear TxDOT,

My name is Heather Johnson and I am a local resident impacted by the decisions made relating to the Gaston/Garland/Grand Intersection. I am writing you today to let you know my opinion on the proposed changes at the Garland/Gaston/Grand ("3G") intersection. We would like to inform you of our support of the process (and subsequent result) surrounding the Improvement to the 3G intersection. We believe that the public input process was fair, transparent, and that the result ("Option 2") is representative of the feedback provided by the public from those meetings. We further understand the following:

- · There were 4 public input meetings dating back to May 2016
  - These meetings were advertised through direct mail campaigns to nearby residents, posted on social media, neighborhood association pages, and covered by the Lakewood Advocate
  - We feel that adequate notice/coverage was provided by the various groups involved
- "Option 2" was selected by residents who took the time to go to the public input meetings beginning back in 2016
  - 70% (14 of 20) of the tables chose some version of the "Reverse-T" intersection (8 tables chose Option 2, 3 tables chose Option 4, and 3 tables chose Option 5)
  - o 25% (5 of 20) of the tables voted for Option 1
  - o "Option 1" was among the 5 options presented the first time, but was not selected
- Option 1 would increase the wait time at 3G by 3-4x over Option 2
  - This will result in people cutting down side streets and overfilling neighborhood streets that were not intended to support the level of traffic
- 70% of the morning traffic currently takes Gaston from Garland
  - TxDOT has studied Option 1 and Option 2 and does not anticipate any additional traffic being driven onto Gaston from Garland as a result of Option 2 versus Option 1

We support the decision that has been made by the public and TxDOT through the public input process, which is "Option 2".

Please do not delay this much needed enhancement to the 3G intersection any further and continue the process that was selected by local residents during the public input meetings.

Thank you,

Email to TxDOT: Lani.Marshall@txdot.gov

Heather Johnson

From: Lani Marshall < Lani.Marshall@txdot.gov>
Sent: Monday, November 12, 2018 6:23 PM

To: Jade Osborne

Cc:Joshua Geyer; Christine Polito; Michelle RaglonSubject:RE: 3G intersection - support for option 2Attachments:3G option #2 support - form letter.pdf

Ms. Osborne,

Thank you for taking the time and providing us with your comment. Please note that it will be included in the official project documentation.

Sincerely,

Lani Marshall



Lani Marshall, P.E., LEED AP Project Delivery Office/Schematics Development Supervisor (214)319-6585 (Direct)

From: Jade Osborne

Sent: Monday, November 12, 2018 1:42 PM

To: Lani Marshall

Subject: 3G intersection - support for option 2

This email originated from outside of the organization. Do not click links or open attachments unless you recognize the sender and know the content is safe.

Hello Ms. Marshall.

I am a resident of the Hollywood Santa Monica neighborhood and will not be able to attend the public meeting tomorrow for the improvements to the 3G intersection; however, I would like to voice my support of Option 2. I am attaching a signed support letter.

Thank you, Jade Osborne



	_		_
Dear	1 V	116	
	10	$\sim$	

My name is \_\_\_\_\_\_ and I am a local resident impacted by the decisions made relating to the Gaston/Garland/Grand intersection. I am writing you today to let you know my opinion on the proposed changes at the Garland/Gaston/Grand ("3G") intersection. We would like to inform you of our support of the process (and subsequent result) surrounding the improvement to the 3G intersection. We believe that the public input process was fair, transparent, and that the result ("Option 2") is representative of the feedback provided by the public from those meetings. We further understand the following:

- There were 4 public input meetings dating back to May 2016
  - o These meetings were advertised through direct mail campaigns to nearby residents, posted on social media, neighborhood association pages, and covered by the Lakewood Advocate
  - o We feel that adequate notice/coverage was provided by the various groups involved
- "Option 2" was selected by residents who took the time to go to the public input meetings beginning back in 2016
  - o 70% (14 of 20) af the tables chose some version of the "Reverse-T" intersection (8 tables chose Option 2, 3 tables chose Option 4, and 3 tables chose Option 5)
  - o 25% (5 of 20) of the tables voted for Option 1
  - o "Option 1" was among the 5 options presented the first time, but was not selected
- Option 1 would increase the wait time at 3G by 3-4x over Option 2
  - o This will result in people cutting down side streets and overfilling neighborhood streets that were not intended to support the level of traffic
- 70% of the morning traffic currently takes Gaston from Garland
  - o TxDOT has studied Option 1 and Option 2 and does not anticipate any odditional traffic being driven onto Goston from Garland as a result of Option 2 versus Option 1

# We support the decision that has been made by the public and TxDOT through the public input process, which is "Option 2".

Please do not delay this much needed enhancement to the 3G intersection any further and continue the process that was selected by local residents during the public input meetings.

Thank you,

Email to TxDOT: Lani, Marshall@txdot.gov

From: Lani Marshall < Lani.Marshall@txdot.gov>
Sent: Monday, November 12, 2018 7:17 PM

**To:** Janine Carley

**Cc:** Christine Polito; Michelle Raglon; Joshua Geyer

Subject:RE: Option 2 is the Right OptionAttachments:Option 2 is the Right Option.pdf

Ms. Carley,

Thank you for taking the time and providing us with your comment. Please note that it will be included in the official project documentation.

Sincerely,

Lani Marshall



Lani Marshall, P.E., LEED AP Project Delivery Office/Schematics Development Supervisor (214)319-6585 (Direct)

From: Janine Carley

Sent: Wednesday, November 07, 2018 9:36 PM

To: Lani Marshall

Subject: Option 2 is the Right Option

This email originated from outside of the organization. Do not click links or open attachments unless you recognize the sender and know the content is safe.

Please see attached letter regarding Option 2.

Thank you, Janine Carley



Dear TxDOT,

My name is Janine Carley and I am a Forest Hills resident impacted by the decisions made relating to the Gaston/Garland/Grand intersection. I have lived in Forest Hills for 16 years and plan to live here for many more. I drive through the intersection of Garland/Gaston/Grand every day, at least 4 times a day. I am writing you today to let you know my opinion on the proposed changes at the Garland/Gaston/Grand ("3G") intersection. We would like to inform you of our support of the process (and subsequent result) surrounding the improvement to the 3G intersection. We believe that the **public** input process was **fair, transparent, and that the result ("Option 2") is representative of the feedback provided by the public from those meetings.** We further understand the following:

#### \* There were 4 public input meetings dating back to May 2016

- These meetings were advertised through direct mail campaigns to nearby residents, posted on social media, neighborhood association pages, and covered by the Lakewood Advocate
- We feel that adequate notice/coverage was provided by the various groups involved
- \* "Option 2" was selected by residents who took the time to go to the public input meetings beginning back in 2016
  - 70% (14 of 20) of the tables chose some version of the "Reverse-T" intersection (8 tables chose Option 2, 3 tables chose Option 4, and 3 tables chose Option 5)
  - o 25% (5 of 20) of the tables voted for Option 1
  - o "Option 1" was among the 5 options presented the first time, but was not selected

\* Option 1 would increase the wait time at 3G by 3-4x over Option 2

this will result in people cutting down side streets and overfilling neighborhood streets and laushor that were not intended to support the level of traffic

\*70% of the morning traffic currently takes Gaston from Garland

TxDOT has studied Option 1 and Option 2 and does not anticipate any additional traffic being driven onto Gaston from Garland as a result of Option 2 versus Option 1

We support the decision that has been made by the public and TxDOT through the public input process, which is "Option 2".

Please do not delay this much needed enhancement to the 3G intersection any further and continue the process that was selected by local residents during the public input meetings.

Thank you,

Janine Carley

Email to TxDOT: <u>Lani.Marshallætxdot.gov</u>

From: Lani Marshall <Lani.Marshall@txdot.gov>
Sent: Monday, November 12, 2018 7:09 PM

**To:** Katie Ferrand

**Cc:** Christine Polito; Michelle Raglon; Joshua Geyer

**Subject:** RE: 3G Option 2 Support Letter

**Attachments:** 3G Statement.pdf

Mr. Ferrand,

Thank you for taking the time and providing us with your comment. Please note that it will be included in the official project documentation.

Sincerely,

Lani Marshall



Lani Marshall, P.E., LEED AP Project Delivery Office/Schematics Development Supervisor (214)319-6585 (Direct)

From: Katie Ferrand

Sent: Saturday, November 10, 2018 9:23 AM

To: Lani Marshall

Subject: 3G Option 2 Support Letter

This email originated from outside of the organization. Do not click links or open attachments unless you recognize the sender and know the content is safe.

Dear Ms. Marshall:

Please see letter below.

Thank you in advance.

Jeffrey and Kathleen Ferrand



#### Dear TxDOT.

Our names are Jeffrey Ferrand and Kathleen Ferrand and we are local residents/homeowners impacted by the decisions made relating to the Gaston/Garland/Grand intersection. We are writing you today to let you know our opinion on the proposed changes at the Garland/Gaston/Grand ("3G") intersection. We would like to inform you of our support of the process (and subsequent result) surrounding the improvement to the 3G intersection. We believe that the public input process was fair, transparent, and that the result ("Option 2") is representative of the feedback provided by the public from those meetings. We further understand the following:

#### There were 4 public input meetings dating back to May 2016

- o These meetings were advertised through direct mail campaigns to neorby residents, posted on social medio, neighborhood association pages, and covered by the Lakewood Advocate
- o We feel that adequate notice/coverage was provided by the vorious groups involved
- "Option 2" was selected by residents who took the time to go to the public input meetings beginning back in 2016
- o 70% (14 of 20) of the tables chose some version of the "Reverse-T" intersection (8 tables chose Option 2, 3 tables chose Option 4, and 3 tables chose Option 5)
- o 25% (5 of 20) of the tables voted for Option 1
- o "Option 1" was among the 5 options presented the first time, but was not selected
- Option 1 would increase the wait time at 3G by 3-4x over Option 2
- o This will result in people cutting down side streets and overfilling neighborhood streets that were not intended to support the level of traffic
- 70% of the morning traffic currently takes Gaston from Garland

o TxDOT has studied Option 1 and Option 2 and does not anticipate any additional traffic being driven onto Goston from Garland as a result of Option 2 versus Option 1

We support the decision that has been made by the public and TxDOT through the public input process, which is "Option 2".

Please do not delay this much needed enhancement to the 3G intersection any further and continue the process that was selected by local residents during the public input meetings.

Thank you,

Jeffrey Ferrand and Kathleen Ferrand

From: Lani Marshall <Lani.Marshall@txdot.gov>
Sent: Monday, November 12, 2018 7:10 PM

To: John R. Tindall

**Cc:** Christine Polito; Michelle Raglon; Joshua Geyer

**Subject:** RE: Support Option 2 **Attachments:** Yes Option 2.pdf

Mr. Tindall,

Thank you for taking the time and providing us with your comment. Please note that it will be included in the official project documentation.

Sincerely,

Lani Marshall



Lani Marshall, P.E., LEED AP Project Delivery Office/Schematics Development Supervisor (214)319-6585 (Direct)

From: John R. Tindall

Sent: Saturday, November 10, 2018 10:49 AM

To: Lani Marshall

Subject: Support Option 2

This email originated from outside of the organization. Do not click links or open attachments unless you recognize the sender and know the content is safe.

Please see my attached letter in support of Option 2 in the intersection at Garland/Gaston/Grand issue. Thanks, John Tindall



Dear TxDOT.

- There were 4 public input meetings dating back to May 2016
  - These meetings were advertised through direct mail campaigns to nearby residents, posted on social media, neighborhood association pages, and covered by the Lakewood Advocate
  - o We feel that adequate notice/coverage was provided by the various groups involved
- "Option 2" was selected by residents who took the time to go to the public input meetings beginning back in 2016
  - 70% (14 of 20) of the tables chose some version of the "Reverse-T" intersection (8 tables chose Option 2, 3 tables chose Option 4, and 3 tables chose Option 5)
  - o 25% (5 of 20) of the tables voted for Option 1
  - "Option 1" was among the 5 options presented the first time, but was not selected
- Option 1 would increase the wait time at 3G by 3-4x over Option 2
  - This will result in people cutting down side streets and overfilling neighborhood streets that were not intended to support the level of traffic
- 70% of the morning traffic currently takes Gaston from Garland
  - TxDOT has studied Option 1 and Option 2 and does not anticipate any additional traffic being driven onto Gaston from Garland as a result of Option 2 versus Option 1

We support the decision that has been made by the public and TxDOT through the public input process, which is "Option 2".

Please do not delay this much needed enhancement to the 3G intersection any further and continue the process that was selected by local residents during the public input meetings.

Thank you,

Email to TxDOT: Lani.Marshall@txdot.gov

marel

From: Lani Marshall <Lani.Marshall@txdot.gov>
Sent: Monday, November 12, 2018 7:11 PM

To: Julia Woods

**Cc:** Christine Polito; Michelle Raglon; Joshua Geyer **Subject:** RE: Support Option 2 for 3G intersection

Ms. Woods,

Thank you for taking the time and providing us with your comment. Please note that it will be included in the official project documentation.

Sincerely,

Lani Marshall



Lani Marshall, P.E., LEED AP Project Delivery Office/Schematics Development Supervisor (214)319-6585 (Direct)

From: Julia Woods

Sent: Saturday, November 10, 2018 10:21 AM

To: Lani Marshall

Cc: Christine Polito; Michelle Raglon

Subject: Support Option 2 for 3G intersection

This email originated from outside of the organization. Do not click links or open attachments unless you recognize the sender and know the content is safe.

#### Dear TxDOT,

I am a local resident impacted by the decisions made relating to the Gaston/Garland/Grand intersection ("3G"). I am writing you today to let you know my opinion on the proposed changes at the 3G intersection. I believe that the prior public input process was fair and transparent, and that the result ("Option 2") is representative of the feedback provided by the public from those meetings.

I understand that there has been opposition to this decision, but I believe the overwhelming majority of residents impacted by the 3G intersection design have already spoken and expressed their support for Option 2. Please do not delay this much needed enhancement to the 3G intersection any further, and please continue the process that was selected by local residents during the public input meetings.

Thank you,



From: Lani Marshall < Lani.Marshall@txdot.gov>
Sent: Monday, November 12, 2018 6:21 PM

**To:** Kenneth Kristofek

Cc: Christine Polito; Michelle Raglon; Joshua Geyer

**Subject:** RE: Support for Option 2 - GGG

**Attachments:** 3G\_Letter\_of\_Support\_(Individual) signed.pdf

Mr. Kristofek,

Thank you for taking the time and providing us with your comment. Please note that it will be included in the official project documentation.

Sincerely,

Lani Marshall



Lani Marshall, P.E., LEED AP Project Delivery Office/Schematics Development Supervisor (214)319-6585 (Direct)

From: Kenneth Kristofek

Sent: Monday, November 12, 2018 1:59 PM

To: Lani Marshall

Subject: Support for Option 2 - GGG

This email originated from outside of the organization. Do not click links or open attachments unless you recognize the sender and know the content is safe.

Please find attached my letter of support for Option 2 for the 3G intersection.

Thanks,

k2

Ken Kristofek

Dear TxDOT,

My name is Kenneth A. Kristofek and I am a local resident impacted by the decisions made relating to the Gaston/Garland/Grand intersection. I am writing you today to let you know my opinion on the proposed changes at the Garland/Gaston/Grand ("3G") intersection. We would like to inform you of our support of the process (and subsequent result) surrounding the improvement to the 3G intersection. We believe that the public input process was fair, transparent, and that the result ("Option 2") is representative of the feedback provided by the public from those meetings. We further understand the following:

- There were 4 public input meetings dating back to May 2016
  - These meetings were advertised through direct mail campaigns to nearby residents, posted on social media, neighborhood association pages, and covered by the Lakewood Advocate
  - o We feel that adequate notice/coverage was provided by the various groups involved
- "Option 2" was selected by residents who took the time to go to the public input meetings beginning back in 2016
  - 70% (14 of 20) of the tables chose some version of the "Reverse-T" intersection (8 tables chose Option 2, 3 tables chose Option 4, and 3 tables chose Option 5)
  - 25% (5 of 20) of the tables voted for Option 1
  - "Option 1" was among the 5 options presented the first time, but was not selected
- Option 1 would increase the wait time at 3G by 3-4x over Option 2
  - This will result in people cutting down side streets and overfilling neighborhood streets that were not intended to support the level of traffic
- 70% of the morning traffic currently takes Gaston from Garland
  - TxDOT has studied Option 1 and Option 2 and does not anticipate ony additional traffic being driven onto Gaston from Garland as a result of Option 2 versus Option 1

We support the decision that has been made by the public and TxDOT through the public input process, which is "Option 2".

Please do not delay this much needed enhancement to the 3G intersection any further and continue the process that was selected by local residents during the public input meetings.

Thank you,

Kenneth A. Kristofek

Email to TxDOT: Lani.Marshall@txdot.gov

From:	Lani Marshall <lani.marshall@txdot.gov></lani.marshall@txdot.gov>
Sent:	Monday, November 12, 2018 6:57 PM

To:

Cc: Michelle Raglon; Christine Polito; Joshua Geyer

**Subject:** RE: \*\*Support for Option 2\*\*

Ms. Johnson & Mr. Peggs,

Thank you for taking the time and providing us with your comment. Please note that it will be included in the official project documentation.

Sincerely,

Lani Marshall

Lani Marshall, P.E., LEED AP Project Delivery Office/Schematics Development Supervisor (214)319-6585 (Direct)

----Original Message-----

From: lauren\_j@me.com

Sent: Sunday, November 11, 2018 3:00 PM

To: Lani Marshall

Subject: \*\*Support for Option 2\*\*

This email originated from outside of the organization. Do not click links or open attachments unless you recognize the sender and know the content is safe.

Hello.

Please consider this e-mail as documentation of my family's support for Option 2 (re: the 3G Intersection in East Dallas). We are residents of the Hollywood Heights neighborhood and will be negatively impacted by Option 1 (and any other design that makes it hard to turn onto Gaston from Garland Road).

Thank you,

Lauren Johnson and Steve Peggs

[A Texas Department of Transportation (TxDOT) message]<a href="https://urldefense.proofpoint.com/v2/url?u=https-34">https://urldefense.proofpoint.com/v2/url?u=https-34</a> www.txdot.gov inside-2Dtxdot media-2Dcenter featured.html&d=DwIGaQ&c=euGZstcaTDllvimEN8b7jXrwqOf-

From: Lani Marshall < Lani.Marshall@txdot.gov>
Sent: Monday, November 12, 2018 7:06 PM

To: Liz Tindall

**Cc:** Michelle Raglon; Christine Polito; Joshua Geyer

Subject:RE: option 2 letterAttachments:option2\_tindall.pdf

Ms. Tindall,

Thank you for taking the time and providing us with your comment. Please note that it will be included in the official project documentation.

Sincerely,

Lani Marshall

Lani Marshall, P.E., LEED AP Project Delivery Office/Schematics Development Supervisor (214)319-6585 (Direct)

----Original Message-----

From: Liz Tindall

Sent: Saturday, November 10, 2018 10:17 PM

To: Lani Marshall Subject: option 2 letter

This email originated from outside of the organization. Do not click links or open attachments unless you recognize the sender and know the content is safe.

Pleases attached letter for option 2 Liz Tindall, Forest Hills

[A Texas Department of Transportation (TxDOT) message]<a href="https://urldefense.proofpoint.com/v2/url?u=https-3A\_\_www.txdot.gov\_inside-2Dtxdot\_media-2Dcenter\_featured.html&d=DwlFAg&c=euGZstcaTDllvimEN8b7jXrwqOf-v5A\_CdpgnVfiiMM&r=b0-Wwo3M8yvw1djstz2Wtg&m=aKY8XpHG0yCQXWA8zxMeo15TzzOxr0FO6tte3x2-q14&s=bGlKDWyK14l7OoGsMdc4lriZcKMnrZvRijd\_PBFsyeA&e=>

Dear TxDOT,

My name is \_\_\_\_\_ and I am a local resident impacted by the decisions made relating to the Gaston/Garland/Grand intersection. I am writing you today to let you know my opinion on the proposed changes at the Garland/Gaston/Grand ("3G") intersection. We would like to inform you of our support of the process (and subsequent result) surrounding the improvement to the 3G intersection. We believe that the public input process was fair, transparent, and that the result ("Option 2") is representative of the feedback provided by the public from those meetings. We further understand the following:

- There were 4 public input meetings dating back to May 2016
  - These meetings were advertised through direct mail campaigns to nearby residents, posted on social media, neighborhood association pages, and covered by the Lakewood Advocate
  - We feel that adequate notice/coverage was provided by the various groups involved
- "Option 2" was selected by residents who took the time to go to the public input meetings beginning back in 2016
  - 70% (14 of 20) of the tables chose some version of the "Reverse-T" intersection (8 tables chose Option 2, 3 tables chose Option 4, and 3 tables chose Option 5)
  - o 25% (5 of 20) of the tables voted for Option 1
  - "Option 1" was among the 5 options presented the first time, but was not selected
- Option 1 would increase the wait time at 3G by 3-4x over Option 2
  - This will result in people cutting down side streets and overfilling neighborhood streets that were not intended to support the level of traffic
- 70% of the morning traffic currently takes Gaston from Garland
  - TxDOT has studied Option 1 and Option 2 and does not anticipate any additional traffic being driven onto Gaston from Garlond as a result of Option 2 versus Option 1

We support the decision that has been made by the public and TxDOT through the public input process, which is "Option 2".

Please do not delay this much needed enhancement to the 3G intersection any further and continue the process that was selected by local residents during the public input meetings.

Forest Hills)

Thank you,

Email to TxDOT: Lani.Marshall@txdot.gov

From: Lani Marshall < Lani.Marshall@txdot.gov>
Sent: Monday, November 12, 2018 6:57 PM

To: MARY Pat SMITH

**Cc:** Christine Polito; Michelle Raglon; Joshua Geyer

Subject:RE: Garland/ Gaston AveAttachments:Smith Gaston Ave letters.pdf

Ms. Smith,

Thank you for taking the time and providing us with your comment. Please note that it will be included in the official project documentation.

Sincerely,

Lani Marshall



Lani Marshall, P.E., LEED AP Project Delivery Office/Schematics Development Supervisor (214)319-6585 (Direct)

From: MARY Pat SMITH

Sent: Sunday, November 11, 2018 4:04 PM

To: Lani Marshall

Subject: Garland/ Gaston Ave

This email originated from outside of the organization. Do not click links or open attachments unless you recognize the sender and know the content is safe.

Please see the attached signatures for our household

Thank you, Mary-Pat Smith



Dear TxDOT,

My name is <u>Mary to mill</u> and I am a local resident impacted by the decisions made relating to the Gaston/Garland/Grand intersection. I am writing you today to let you know my opinion on the proposed changes at the Garland/Gaston/Grand ("3G") intersection. We would like to inform you of our support of the process (and subsequent result) surrounding the improvement to the 3G intersection. We believe that the public input process was fair, transparent, and that the result ("Option 2") is representative of the feedback provided by the public from those meetings. We further understand the following:

#### There were 4 public input meetings dating back to May 2016

- These meetings were advertised through direct mail campaigns to nearby residents, posted on social media, neighborhood association pages, and covered by the Lakewood Advocate
- We feel that adequate notice/coverage was provided by the various groups involved

#### "Option 2" was selected by residents who took the time to go to the public input meetings beginning back in 2016

- 70% (14 of 20) of the tables chose some version of the "Reverse-T" intersection (8 tables chose Option 2, 3 tables chose Option 4, and 3 tables chose Option 5)
- o 25% (5 of 20) of the tables voted for Option 1
- "Option 1" was among the 5 options presented the first time, but was not selected

#### Option 1 would increase the wait time at 3G by 3-4x over Option 2

 This will result in people cutting down side streets and overfilling neighborhood streets that were not intended to support the level of traffic

#### 70% of the morning traffic currently takes Gaston from Gorland

 TxDOT has studied Option 1 and Option 2 and does not anticipate any additional traffic being driven onto Gaston from Garland as a result of Option 2 versus Option 1

# We support the decision that has been made by the public and TxDOT through the public input process, which is "Option 2".

Please do not defay this much needed enhancement to the 3G intersection any further and continue the process that was selected by local residents during the public input meetings.

Thank you,

Email to TxDOT: Lani.Marshall@txdot.gov

Dear TxDOT,

My name is <u>Druce 2mith</u> and I am a local resident impacted by the decisions made relating to the Gaston/Garland/Grand intersection. I am writing you today to let you know my opinion on the proposed changes at the Garland/Gaston/Grand ("3G") intersection. We would like to inform you of our support of the process (and subsequent result) surrounding the improvement to the 3G intersection. We believe that the public input process was fair, transparent, and that the result ("Option 2") is representative of the feedback provided by the public from those meetings. We further understand the following:

- There were 4 public input meetings dating back to May 2016
  - These meetings were advertised through direct mail campaigns to nearby residents, posted on sacial media, neighborhood association pages, and covered by the Lakewood Advocate
  - We feel that adequate notice/coverage was provided by the various groups involved
- "Option 2" was selected by residents who took the time to go to the public input meetings beginning back in 2016
  - 70% (14 of 20) of the tables chose same version of the "Reverse-T" intersection (8 tables chose Option 2, 3 tables chose Option 4, and 3 tables chose Option 5)
  - o 25% (5 of 20) of the tables voted for Option 1
  - "Option 1" was among the 5 options presented the first time, but was not selected
- Option 1 would increase the wait time at 3G by 3-4x over Option 2
  - This will result in people cutting down side streets and overfilling neighborhood streets that were not intended to support the level of traffic
- 70% of the morning traffic currently takes Gaston from Garland
  - TxDOT has studied Option 1 and Option 2 and does not anticipate any additional traffic being driven onto Gaston from Garland as a result of Option 2 versus Option 1

We support the decision that has been made by the public and TxDOT through the public input process, which is "Option 2".

Please do not delay this much needed enhancement to the 3G intersection any further and continue the process that was selected by local residents during the public input meetings.

Thank you,

Email to TxDOT: Lani.Marshall@txdot.gov

From: Lani Marshall < Lani.Marshall@txdot.gov>
Sent: Monday, November 12, 2018 6:53 PM

To: Paul Echart

**Cc:** Christine Polito; Michelle Raglon; Joshua Geyer

Subject:RE: 3G IntersectionAttachments:scan0022.pdf

Mr. Echart,

Thank you for taking the time and providing us with your comment. Please note that it will be included in the official project documentation.

Sincerely,

Lani Marshall



Lani Marshall, P.E., LEED AP Project Delivery Office/Schematics Development Supervisor (214)319-6585 (Direct)

From: Paul Echart

Sent: Sunday, November 11, 2018 5:48 PM

To: Lani Marshall

Subject: 3G Intersection

This email originated from outside of the organization. Do not click links or open attachments unless you recognize the sender and know the content is safe.

Hi Lani.

Please find attached my letter in support of Option 2.

Thanks, Paul Echart



Dear TxDOT,

My name is Paul Echart and I am a local resident impacted by the decisions made relating to the Gaston/Garland/Grand intersection. I am writing you today to let you know my opinion on the proposed changes at the Garland/Gaston/Grand ("3G") intersection. We would like to inform you of our support of the process (and subsequent result) surrounding the improvement to the 3G intersection. We believe that the public input process was fair, transparent, and that the result ("Option 2") is representative of the feedback provided by the public from those meetings. We further understand the following:

#### There were 4 public input meetings dating back to May 2016

- These meetings were advertised through direct mail campaigns to nearby residents, posted on social media, neighborhood association pages, and covered by the Lakewood Advocate
- We feel that adequate notice/coverage was provided by the various groups invalved

#### "Option 2" was selected by residents who took the time to go to the public input meetings beginning back in 2016

- 70% (14 of 20) of the tables chose some version of the "Reverse-T" intersection (8 tables chose Option 2, 3 tables chose Option 4, and 3 tables chose Option 5)
- 25% (5 of 20) of the tables voted for Option 1
- "Option 1" was among the 5 options presented the first time, but was not selected

#### Option 1 would increose the wait time at 3G by 3-4x over Option 2

 This will result in people cutting down side streets and overfilling neighborhood streets that were not intended to support the level of traffic

#### 70% of the morning traffic currently takes Gaston from Garland

 TxDOT has studied Option 1 and Option 2 and does not anticipate any additional traffic being driven onto Gaston from Garland as a result of Option 2 versus Option 1

We support the decision that has been made by the public and TxDOT through the public input process, which is "Option 2".

Please do not delay this much needed enhancement to the 3G intersection any further and continue the process that was selected by local residents during the public input meetings.

Thank you,

**Email to TxDOT:** 

From: Lani Marshall <Lani.Marshall@txdot.gov>
Sent: Monday, November 12, 2018 6:48 PM

**To:** Patrick Kirby

Cc: Joshua Geyer; Michelle Raglon; Christine Polito

Subject:RE: Garland/Gaston/Grand redesignAttachments:11121801.pdf; 11121802.pdf

Mr. Kirby & Ms. Waudstrat,

Thank you for taking the time and providing us with your comments. Please note that it will be included in the official project documentation.

Sincerely,

Lani Marshall



Lani Marshall, P.E., LEED AP Project Delivery Office/Schematics Development Supervisor (214)319-6585 (Direct)

From: Patrick Kirby

Sent: Monday, November 12, 2018 12:04 PM

To: Lani Marshall

Subject: Garland/Gaston/Grand redesign

This email originated from outside of the organization. Do not click links or open attachments unless you recognize the sender and know the content is safe.

Lani,

Please see attached letters of support for Option 2.

Thanks,

Pat Kirby, CEO
Kirby Oil Field Supply LLC / DFW Valve & Fitting

www.kirby-ofs.com

Dear TxDOT,

My name is PATRICK WRBM and I am a local resident impacted by the decisions made relating to the Gaston/Garland/Grand intersection. I am writing you today to let you know my opinion on the proposed changes at the Garland/Gaston/Grand ("3G") intersection. We would like to inform you of our support of the process (and subsequent result) surrounding the improvement to the 3G intersection. We believe that the public input process was fair, transparent, and that the result ("Option 2") is representative of the feedback provided by the public from those meetings. We further understand the following:

- There were 4 public input meetings dating back to May 2016
  - These meetings were advertised through direct mail compaigns to nearby residents, posted on social media, neighborhood association pages, and covered by the Lakewood Advocate
  - We feel that adequate notice/coverage was provided by the various groups involved
- "Option 2" was selected by residents who took the time to go to the public input meetings beginning back in 2016
  - o 70% (14 of 20) of the tables chose some version of the "Reverse-T" intersection (8 tables chose Option 2, 3 tables chose Option 4, and 3 tables chose Option 5)
  - o 25% (5 of 20) of the tables voted for Option 1
  - o "Option 1" was among the 5 options presented the first time, but was not selected
- Option 1 would increase the wait time at 3G by 3-4x over Option 2
  - This will result in people cutting down side streets and overfilling neighborhood streets that were not intended to support the level of traffic
- 70% of the morning traffic currently takes Gaston from Garland
  - TxDOT has studied Option 1 and Option 2 and does not anticipate any additional troffic being driven onto Gaston from Garland as a result of Option 2 versus Option 1

We support the decision that has been made by the public and TxDOT through the public input process, which is "Option 2".

Please do not delay this much needed enhancement to the 3G intersection any further and continue the process that was selected by local residents during the public input meetings.

Thank you,

Email to TxDOT: Lani.Marshall@txdot.gov

Dear TxDOT,

My name is Away Wald and I am a local resident impacted by the decisions made relating to the Gaston Garland/Grand intersection. I am writing you today to let you know my opinion on the proposed changes at the Garland/Gaston/Grand ("3G") intersection. We would like to inform you of our support of the process (and subsequent result) surrounding the improvement to the 3G intersection. We believe that the public input process was fair, transparent, and that the result ("Option 2") is representative of the feedback provided by the public from those meetings. We further understand the following:

- There were 4 public input meetings dating back to May 2016
  - These meetings were advertised through direct mail campaigns to nearby residents, posted on social media, neighborhood association pages, and covered by the Lakewood Advocate
  - We feel that adequate notice/coverage was provided by the various groups involved
- "Option 2" was selected by residents who took the time to go to the public input meetings beginning back in 2016
  - o 70% (14 of 20) of the tables chose some version of the "Reverse-T" intersection (8 tables chose Option 2, 3 tables chose Option 4, and 3 tables chose Option 5)
  - o 25% (5 of 20) of the tables voted for Option 1
  - "Option 1" was among the 5 options presented the first time, but was not selected
- Option 1 would increase the wait time at 3G by 3-4x over Option 2
  - This will result in people cutting down side streets and overfilling neighborhood streets that were not intended to support the level of traffic
- 70% of the morning traffic currently takes Gaston from Garland
  - TxDOT has studied Option 1 and Option 2 and does not anticipate any additional traffic being driven onto Gaston from Garland as a result of Option 2 versus Option 1

We support the decision that has been made by the public and TxDOT through the public input process, which is "Option 2".

Please do not delay this much needed enhancement to the 3G intersection any further and continue the process that was selected by local residents during the public input meetings.

Thank you,

Email to TxDOT: Lani.Marshall@txdot.gov

From: Lani Marshall <Lani.Marshall@txdot.gov>
Sent: Monday, November 12, 2018 6:55 PM

**To:** Peter Anderson

Cc: Katie Anderson; Michelle Raglon; Christine Polito; Joshua Geyer

**Subject:** RE: Letter of Support

**Attachments:** 3G\_Letter\_of\_Support\_(Individual).docx

Mr. Anderson,

Thank you for taking the time and providing us with your comment. Please note that it will be included in the official project documentation.

Sincerely,

Lani Marshall



Lani Marshall, P.E., LEED AP Project Delivery Office/Schematics Development Supervisor (214)319-6585 (Direct)

From: Peter Anderson

Sent: Sunday, November 11, 2018 4:23 PM

To: Lani Marshall Cc: Katie Anderson

Subject: Letter of Support

This email originated from outside of the organization. Do not click links or open attachments unless you recognize the sender and know the content is safe.

Please find my letter of support.

Thanks Peter

Peter H. Anderson, Managing Partner

Kershaw Anderson, PLLC

Dear TxDOT,

- There were 4 public input meetings dating back to May 2016
  - These meetings were advertised through direct mail campaigns to nearby residents, posted on social media, neighborhood association pages, and covered by the Lakewood Advocate
  - We feel that adequate notice/coverage was provided by the various groups involved
- "Option 2" was selected by residents who took the time to go to the public input meetings beginning back in 2016
  - o 70% (14 of 20) of the tables chose some version of the "Reverse-T" intersection (8 tables chose Option 2, 3 tables chose Option 4, and 3 tables chose Option 5)
  - o 25% (5 of 20) of the tables voted for Option 1
  - o "Option 1" was among the 5 options presented the first time, but was not selected
- Option 1 would increase the wait time at 3G by 3-4x over Option 2
  - This will result in people cutting down side streets and overfilling neighborhood streets that were not intended to support the level of traffic
- 70% of the morning traffic currently takes Gaston from Garland
  - TxDOT has studied Option 1 and Option 2 and does not anticipate any additional traffic being driven onto Gaston from Garland as a result of Option 2 versus Option 1

We support the decision that has been made by the public and TxDOT through the public input process, which is "Option 2".

Please do not delay this much needed enhancement to the 3G intersection any further and continue the process that was selected by local residents during the public input meetings.

Thank you,

Email to TxDOT: Lani.Marshall@txdot.gov

From: Lani Marshall <Lani.Marshall@txdot.gov>
Sent: Monday, November 12, 2018 7:04 PM

**To:** Martha Jeavons

**Cc:** Christine Polito; Michelle Raglon; Joshua Geyer

Subject: RE

Mr. & Mrs. Williams,

Thank you for taking the time and providing us with your comment. Please note that it will be included in the official project documentation.

Sincerely,

Lani Marshall



Lani Marshall, P.E., LEED AP Project Delivery Office/Schematics Development Supervisor (214)319-6585 (Direct)

From: Martha Jeavons

Sent: Sunday, November 11, 2018 6:41 AM

To: Lani Marshall

Subject:

This email originated from outside of the organization. Do not click links or open attachments unless you recognize the sender and know the content is safe.

Please put us down for voting "yes" on option 2! Thank you,

Ray and Martha Williams



From: Lani Marshall < Lani.Marshall@txdot.gov>
Sent: Monday, November 12, 2018 6:52 PM

To: Robert Baldwin

**Cc:** Christine Polito; Michelle Raglon; Joshua Geyer

**Subject:** RE: 3G Option 2 **Attachments:** scan0021.pdf

Mr. Baldwin,

Thank you for taking the time and providing us with your comment. Please note that it will be included in the official project documentation.

Sincerely,

Lani Marshall



Lani Marshall, P.E., LEED AP Project Delivery Office/Schematics Development Supervisor (214)319-6585 (Direct)

From: Robert Baldwin

Sent: Sunday, November 11, 2018 5:54 PM

To: Lani Marshall Subject: 3G Option 2

This email originated from outside of the organization. Do not click links or open attachments unless you recognize the sender and know the content is safe.

Hi Ms Marshall,

Attached is my letter of support for Option 2.

Best regards,

Robert Baldwin



Dear TxDOT,

My name is Robert Baldwin and I am a local resident and business owner impacted by the decisions made relating to the Gaston/Garland/Grand intersection. I am writing you today to let you know my opinion on the proposed changes at the Garland/Gaston/Grand ("3G") intersection. We would like to inform you of our support of the process (and subsequent result) surrounding the improvement to the 3G intersection. We believe that the public input process was fair, transparent, and that the result ("Option 2") is representative of the feedback provided by the public from those meetings. We further understand the following:

#### There were 4 public input meetings dating back to May 2016

- o These meetings were advertised through direct mail campaigns to nearby residents, posted on social media, neighborhood association pages, and covered by the Lakewood Advocate
- We feel that adequate notice/coverage was provided by the various groups involved

#### "Option 2" was selected by residents who took the time to go to the public input meetings beginning back in 2016

- 70% (14 of 20) of the tables chose some version of the "Reverse-T" intersection (8 tables chose Option 2, 3 tables chose Option 4, and 3 tables chose Option 5)
- o 25% (5 of 20) of the tables voted for Option 1
- "Option 1" was among the 5 options presented the first time, but was not selected

#### Option 1 would increase the wait time at 3G by 3-4x aver Option 2

 This will result in people cutting down side streets and overfilling neighborhood streets that were not intended to support the level of traffic

#### 70% of the morning traffic currently takes Gaston fram Garland

 TxDOT has studied Option 1 and Option 2 and does not anticipate any additional traffic being driven anto Gaston from Garland as a result of Option 2 versus Option 1

We support the decision that has been made by the public and TxDOT through the public input process, which is "Option 2".

Please do not delay this much needed enhancement to the 3G intersection any further and continue the process that was selected by local residents during the public input meetings.

Thank you, Lobutt Daldw

Email to TxDOT:

From: Lani Marshall <Lani.Marshall@txdot.gov>
Sent: Monday, November 12, 2018 6:28 PM

**To:** Bob Bosworth

Cc:Christine Polito; Michelle Raglon; Joshua GeyerSubject:RE: Garland/Grand/Gaston - YES for Option 2

Mr. Bosworth,

Thank you for taking the time and providing us with your comment. Please note that it will be included in the official project documentation.

Sincerely,

Lani Marshall



Lani Marshall, P.E., LEED AP Project Delivery Office/Schematics Development Supervisor (214)319-6585 (Direct)

From: Bob Bosworth

Sent: Monday, November 12, 2018 12:39 PM

To: Lani Marshall

Subject: Garland/Grand/Gaston - YES for Option 2

This email originated from outside of the organization. Do not click links or open attachments unless you recognize the sender and know the content is safe.

#### Dear TxDOT,

My name is Robert Bosworth and I am a local resident living in the Lakewood neighborhood impacted by the decisions made relating to the Gaston/Garland/Grand intersection. I am writing you today to let you know my opinion on the proposed changes at the Garland/Gaston/Grand ("3G") intersection. We would like to inform you of our support of the process (and subsequent result) surrounding the improvement to the 3G intersection. We believe that the public input process was fair, transparent, and that the result ("Option 2") is representative of the feedback provided by the public from those meetings. We further understand the following:

- \* There were 4 public input meetings dating back to May 2016
- o These meetings were advertised through direct mail campaigns to nearby residents, posted on social media, neighborhood association pages, and covered by the Lakewood Advocate

- o We feel that adequate notice/coverage was provided by the various groups involved
- \* "Option 2" was selected by residents who took the time to go to the public input meetings beginning back in 2016
- o 70% (14 of 20) of the tables chose some version of the "Reverse-T" intersection (8 tables chose Option 2, 3 tables chose Option 4, and 3 tables chose Option 5)
- o 25% (5 of 20) of the tables voted for Option 1
- o "Option 1" was among the 5 options presented the first time, but was not selected
- \* Option 1 would increase the wait time at 3G by 3-4x over Option 2
- o This will result in people cutting down side streets and overfilling neighborhood streets that were not intended to support the level of traffic
- \* 70% of the morning traffic currently takes Gaston from Garland
- o TxDOT has studied Option 1 and Option 2 and does not anticipate any additional traffic being driven onto Gaston from Garland as a result of Option 2 versus Option 1

We support the decision that has been made by the public and TxDOT through the public input process, which is "Option 2".

Please do not delay this much needed enhancement to the 3G intersection any further and continue the process that was selected by local residents during the public input meetings.

Thank you for your consideration,





From: Lani Marshall < Lani.Marshall@txdot.gov>
Sent: Monday, November 12, 2018 6:55 PM

To: Rob Peebles

**Cc:** Christine Polito; Michelle Raglon; Joshua Geyer **Subject:** RE: Support for Option 2 - 3 G intersection

Mr. Peebles,

Thank you for taking the time and providing us with your comment. Please note that it will be included in the official project documentation.

Sincerely,

Lani Marshall



Lani Marshall, P.E., LEED AP Project Delivery Office/Schematics Development Supervisor (214)319-6585 (Direct)

From: Rob Peebles

Sent: Sunday, November 11, 2018 4:41 PM
To: Lani Marshall; Philip.Kingston@dallascityhall.com

Subject: Support for Option 2 - 3 G intersection

This email originated from outside of the organization. Do not click links or open attachments unless you recognize the sender and know the content is safe.

#### **Greetings:**

I'm writing to voice my support for Option 2 as the solution to the issue at Gaston and Garland. I believe that Option 2 is far better than Option 1 which I fear would force more traffic toward the schools and parks on East Grand.

Thank for the opportunity to voice my preference.

**Rob Peebles** 

75223



From: Lani Marshall < Lani.Marshall@txdot.gov>
Sent: Monday, November 12, 2018 7:07 PM

**To:** Ronnica Nady

**Cc:** Christine Polito; Michelle Raglon; Joshua Geyer **Subject:** RE: Gaston/Garland/Grand Intersection; Option #2

Ms. Nady,

Thank you for taking the time and providing us with your comment. Please note that it will be included in the official project documentation.

Sincerely,

Lani Marshall



Lani Marshall, P.E., LEED AP Project Delivery Office/Schematics Development Supervisor (214)319-6585 (Direct)

From: Ronnica Nady

Sent: Saturday, November 10, 2018 7:07 PM

To: Lani Marshall

Subject: Gaston/Garland/Grand Intersection; Option #2

This email originated from outside of the organization. Do not click links or open attachments unless you recognize the sender and know the content is safe.

#### Gaston/Garland/Grand Intersection; Option #2

#### Dear TxDOT.

My name is Ronnica Nady and I am a local resident impacted by the decisions made relating to the Gaston/Garland/Grand intersection. I am writing you today to let you know my opinion on the proposed changes at the Garland/Gaston/Grand ("3G") intersection. We would like to inform you of our support of the process (and subsequent result) surrounding the improvement to the 3G intersection. We believe that the public input process was fair, transparent, and that the result ("Option 2") is representative of the feedback provided by the public from those meetings. We further understand the following:

• There were 4 public input meetings dating back to May 2016

o These meetings were advertised through direct mail campaigns to nearby residents, posted on social media, neighborhood association pages, and covered by the Lakewood Advocate

o We feel that adequate notice/coverage was provided by the various groups involved

## • "Option 2" was selected by residents who took the time to go to the public input meetings beginning back in 2016

- o 70% (14 of 20) of the tables chose some version of the "Reverse-T" intersection (8 tables chose Option 2, 3 tables chose Option 4, and 3 tables chose Option 5)
- o 25% (5 of 20) of the tables voted for Option 1
- o "Option 1" was among the 5 options presented the first time, but was not selected
- Option 1 would increase the wait time at 3G by 3-4x over Option 2
  - o This will result in people cutting down side streets and overfilling neighborhood streets that were not intended to support the level of traffic
- 70% of the morning traffic currently takes Gaston from Garland

o TxDOT has studied Option 1 and Option 2 and does not anticipate any additional traffic being driven onto Gaston from Garland as a result of Option 2 versus Option 1

## We support the decision that has been made by the public and TxDOT through the public input process, which is "Option 2".

Please do not delay this much needed enhancement to the 3G intersection any further and continue the process that was selected by local residents during the public input meetings.

Thank you,

Ronnica Nadi

Email to TxDOT: Lani.Marshall@txdot.gov

Mail to TxDOT: TxDOT Dallas District Office - 4777 East Highway 80, Mesquite, Texas 75150

Sent from my iPhone

×

From: Lani Marshall < Lani.Marshall@txdot.gov>
Sent: Monday, November 12, 2018 7:08 PM

To: Sharon Hill

Cc:Christine Polito; Joshua Geyer; Michelle RaglonSubject:RE: 3G Intersection Gaston - Garland - GrandAttachments:3G Intersection Option 2 Support SH.PDF

Ms. Hill,

Thank you for taking the time and providing us with your comment. Please note that it will be included in the official project documentation.

Sincerely,

Lani Marshall



Lani Marshall, P.E., LEED AP Project Delivery Office/Schematics Development Supervisor (214)319-6585 (Direct)

From: Sharon Hill

Sent: Saturday, November 10, 2018 12:54 PM

To: Lani Marshall

Subject: 3G Intersection Gaston - Garland - Grand

This email originated from outside of the organization. Do not click links or open attachments unless you recognize the sender and know the content is safe.

Ms. Marshall,

I have attached my letter of support for Option 2. After reviewing the information Option 2 is clearly the best choice for all neighborhoods.

Sincerely,

Sharon Hill

Resident of Forest Hills



Dear TxDOT,

My name is Sharon Hill and I am a local resident impacted by the decisions made relating to the Gaston/Garland/Grand intersection. I am writing you today to let you know my opinion on the proposed changes at the Garland/Gaston/Grand ("3G") intersection. We would like to inform you of our support of the process (and subsequent result) surrounding the improvement to the 3G intersection. We believe that the public input process was fair, transparent, and that the result ("Option 2") is representative of the feedback provided by the public from those meetings. We further understand the following:

#### There were 4 public input meetings dating back to May 2016

- These meetings were advertised through direct mail campaigns to nearby residents, posted on social media, neighborhood association pages, and cavered by the Lakewood Advocate
- We feel that adequate notice/coverage was provided by the various groups involved

#### "Option 2" was selected by residents who took the time to go to the public input meetings beginning back in 2016

- o 70% (14 of 20) of the tables chose some version of the "Reverse-T" intersection (8 tables chose Option 2, 3 tables chose Option 4, and 3 tables chose Option 5)
- o 25% (5 of 20) of the tables voted for Option 1
- o "Option 1" was among the 5 options presented the first time, but was not selected

#### Option 1 would increase the wait time at 3G by 3-4x over Option 2

 This will result in people cutting down side streets and overfilling neighborhood streets that were not intended to support the level of traffic

#### 70% of the morning traffic currently takes Gaston from Garland

 TxDOT has studied Option 1 and Option 2 and does not anticipate any additional traffic being driven onto Gaston from Garland as a result of Option 2 versus Option 1

# We support the decision that has been made by the public and TxDOT through the public input process, which is "Option 2".

Please do not delay this much needed enhancement to the 3G intersection any further and continue the process that was selected by local residents during the public input meetings.

Thankyou, Theren Heil

Email to TxDOT: Lani.Marshall@txdot.gov

From: Lani Marshall < Lani.Marshall@txdot.gov>
Sent: Monday, November 12, 2018 7:08 PM

To: Sonia King

**Cc:** Christine Polito; Michelle Raglon; Joshua Geyer

**Subject:** RE: Garland/Gaston/Grand

Ms. King,

Thank you for taking the time and providing us with your comment. Please note that it will be included in the official project documentation.

Sincerely,

Lani Marshall

Lani Marshall, P.E., LEED AP Project Delivery Office/Schematics Development Supervisor (214)319-6585 (Direct)

----Original Message-----

From: Sonia King

Sent: Saturday, November 10, 2018 6:53 PM

To: Philip.Kingston@dallascityhall.com; Lani Marshall

Subject: Garland/Gaston/Grand

This email originated from outside of the organization. Do not click links or open attachments unless you recognize the sender and know the content is safe.

Please register my support for Option 2. I own a house on Sarasota Circle.

Thank you.

Sonia King

https://urldefense.proofpoint.com/v2/url?u=http-

3A www.mosaicworks.com&d=DwIFAg&c=euGZstcaTDllvimEN8b7jXrwqOf-v5A CdpgnVfiiMM&r=b0-

Wwo3M8yvw1djstz2Wtg&m=vP7QLHPbTB-qw4oSw1Nt4X-

4tC5ZWIPzEZHLnMmvEdY&s=78LZjydBjlq29e4mEYoUlcI4Vp7OXIeHUcEDX\_D5fDw&e=

Sent from my iPhone

[A Texas Department of Transportation (TxDOT) message]<a href="https://urldefense.proofpoint.com/v2/url?u=https-3A\_\_www.txdot.gov\_inside-2Dtxdot\_media-2Dcenter\_featured.html&d=DwIFAg&c=euGZstcaTDllvimEN8b7jXrwqOf-v5A\_CdpgnVfiiMM&r=b0-Wwo3M8yvw1djstz2Wtg&m=vP7QLHPbTB-qw4oSw1Nt4X-4tC5ZWIPzEZHLnMmvEdY&s=eMbtotpGQEHt15vosXYgX3gUmqfJEGJzm6fnVPD7fKk&e=>

From: Lani Marshall <Lani.Marshall@txdot.gov>
Sent: Monday, November 12, 2018 6:54 PM

To: Susan Falvo

**Cc:** Michelle Raglon; Christine Polito; Joshua Geyer

**Subject:** RE: November 13th meeting

**Attachments:** 3G\_Letter\_of\_Support\_(Individual).docx

Ms. Falvo,

Thank you for taking the time and providing us with your comment. Please note that it will be included in the official project documentation.

Sincerely,

Lani Marshall



Lani Marshall, P.E., LEED AP Project Delivery Office/Schematics Development Supervisor (214)319-6585 (Direct)

From: Susan Falvo

Sent: Sunday, November 11, 2018 5:19 PM

To: Lani Marshall Cc: Michelle Raglon

Subject: November 13th meeting

This email originated from outside of the organization. Do not click links or open attachments unless you recognize the sender and know the content is safe.

Ms. Marshall, My letter of support for Option 2 is attached. I am unable to attend the November 13<sup>th</sup> meeting due to a previous commitment, but am very much in support of Option and truly appreciate the efforts of TxDot throughout this entire process. Thank you very much! Susan



Business and Investment Solutions, LLC

Susan Falvo Partner

#### Susan J. Falvo

Ms. Lani Marshall

Sent via email: <u>Lani.Marshall@txdot.gov</u>

Re: Gaston/Garland/Grand Intersection – In Support of Option 2

Dear Ms. Marshall.

I am a long-time resident in East Dallas, very involved in the community and am very much impacted by the decisions that will be made at the Gaston/Garland/Grand Intersection, commonly referred to as the 3G's. This letter is to inform you of my opinion on the proposed changes at this intersection and to let you know I thoroughly support the process and the result arrived at through the process as it related to the 3G Intersection. I believe the public input process was fair, transparent, and that the resulting recommendation, Option 2, is representative of the feedback provided by the public from those meetings. These meetings were held over a 2-year period with plenty of notification regarding the meetings, the times held and the locations of each meeting. The process was both fair and very much appreciated.

As stated in several documents that I have seen and as stated above, appreciate, I understand the following:

- There were 4 public input meetings dating back to May 2016
  - These meetings were advertised through direct mail campaigns to nearby residents, posted on social media, neighborhood association pages, and covered by the Lakewood Advocate
  - o I believe adequate notice/coverage was provided by the various groups involved
- "Option 2" was selected by residents who took the time to go to the public input meetings beginning back in 2016
  - o 70% (14 of 20) of the tables chose some version of the "Reverse-T" intersection (8 tables chose Option 2, 3 tables chose Option 4, and 3 tables chose Option 5)
  - o 25% (5 of 20) of the tables voted for Option 1
  - o "Option 1" was among the 5 options presented the first time, but was not selected
- Option 1 would increase the wait time at 3G by 3-4x over Option 2
  - This will result in people cutting down side streets and overfilling neighborhood streets that were not intended to support the level of traffic
- 70% of the morning traffic currently takes Gaston from Garland

o TxDOT has studied Option 1 and Option 2 and does not anticipate any additional traffic being driven onto Gaston from Garland as a result of Option 2 versus Option 1

<u>I support the decision that has been made by the public and TxDOT through the public input process, which is "Option 2".</u> I cannot emphasize enough the obvious advantages that come with the choice of Option 2: reduced wait time, improved green space, and shorter, safer crossing and access for pedestrians and bicyclists. Please do not delay this much needed enhancement to the 3G intersection any further and continue the process that was selected by local residents during the public input meetings.

Thank you,

Susan J. Falvo

From: Lani Marshall <Lani.Marshall@txdot.gov>
Sent: Monday, November 12, 2018 6:53 PM

**To:** Susan Matusewicz

**Cc:** Christine Polito; Michelle Raglon; Joshua Geyer

**Subject:** RE: Garland/Gaston

Ms. Matusewicz,

Thank you for taking the time and providing us with your comment. Please note that it will be included in the official project documentation.

Sincerely,

Lani Marshall



Lani Marshall, P.E., LEED AP Project Delivery Office/Schematics Development Supervisor (214)319-6585 (Direct)

From: Susan Matusewicz

Sent: Sunday, November 11, 2018 5:54 PM

To: Lani Marshall

Subject: Garland/Gaston

This email originated from outside of the organization. Do not click links or open attachments unless you recognize the sender and know the content is safe.

As a Lakewood resident, I am strongly in support of Option 2 for the redesign of the subject interchange.

Respectfully, Susan Matusewicz

#### **Susan Matusewicz**

Vice President

Briggs Freeman Sothebys International Realty

# Preservation Dallas Historic House Specialist **D Best Realtor**





From: Lani Marshall < Lani.Marshall@txdot.gov>
Sent: Monday, November 12, 2018 7:00 PM

**To:** Susie Williams

**Cc:** Christine Polito; Michelle Raglon; Joshua Geyer

**Subject:** RE: Gastonia intersection

Ms. Williams,

Thank you for taking the time and providing us with your comment. Please note that it will be included in the official project documentation.

Sincerely,

Lani Marshall



Lani Marshall, P.E., LEED AP Project Delivery Office/Schematics Development Supervisor (214)319-6585 (Direct)

From: Susie Williams

Sent: Sunday, November 11, 2018 1:28 PM

To: Lani Marshall

Subject: Gastonia intersection

This email originated from outside of the organization. Do not click links or open attachments unless you recognize the sender and know the content is safe.

I support option 2. Listen to the professionals!



From: Lani Marshall < Lani.Marshall@txdot.gov>
Sent: Monday, November 12, 2018 6:48 PM

To: Tena Callahan

**Cc:** Christine Polito; Michelle Raglon; Joshua Geyer **Subject:** RE: Gaston, Grand, Garland intersection option

Ms. Callahan,

Thank you for taking the time and providing us with your comment. Please note that it will be included in the official project documentation.

Sincerely,

Lani Marshall

Lani Marshall, P.E., LEED AP Project Delivery Office/Schematics Development Supervisor (214)319-6585 (Direct)

----Original Message-----

From: Tena Callahan

Sent: Monday, November 12, 2018 11:44 AM

To: Lani Marshall

Subject: Gaston, Grand, Garland intersection option

This email originated from outside of the organization. Do not click links or open attachments unless you recognize the sender and know the content is safe.

Ms. Marshall

I live in the Hollywood Heights/Santa Monica area of Lakewood and am directly affected by the decision regarding what is known as the "3G" intersection. Please make note that I remain in favor of OPTION 2 and strongly urge the final approval of same. My thanks for your attentions.

Regards, Tena Callahan

[A Texas Department of Transportation (TxDOT) message] <a href="https://urldefense.proofpoint.com/v2/url?u=https-3A\_www.txdot.gov\_inside-2Dtxdot\_media-2Dcenter\_featured.html&d=DwIGaQ&c=euGZstcaTDllvimEN8b7jXrwqOf-v5A\_CdpgnVfiiMM&r=b0-Wwo3M8yvw1djstz2Wtg&m=lT548hdTUfZ3WgJZQr4c855HbrfLi6dWJ4ahY7U-VHc&s=emOzWA0q4RXGln8Wb1ol4ygo1Xrw5cU7eNSpHywaLBk&e=>

From: Lani Marshall <Lani.Marshall@txdot.gov>
Sent: Monday, November 12, 2018 7:01 PM

**To:** Thomas Carr

**Cc:** Christine Polito; Michelle Raglon; Joshua Geyer **Subject:** RE: Support Option 2 for the 3G intersection

Mr. & Mrs. Carr,

Thank you for taking the time and providing us with your comment. Please note that it will be included in the official project documentation.

Sincerely,

Lani Marshall



Lani Marshall, P.E., LEED AP Project Delivery Office/Schematics Development Supervisor (214)319-6585 (Direct)

From: Thomas Carr

Sent: Sunday, November 11, 2018 11:05 AM
To: Lani Marshall; Philip.Kingston@dallascityhall.com
Subject: Support Option 2 for the 3G intersection

This email originated from outside of the organization. Do not click links or open attachments unless you recognize the sender and know the content is safe.

We support the approved and well vetted Option 2 for the Garland/Gaston/Grand intersection.

Option 2 provides a reasonable balance between directing traffic to Gaston and Grand. Given the parks, rec center, schools and density of residences in the vicinity of Grand Ave. the approved option 2 can very fairly stake primary claim to keeping "kids and streets safe." Please support the originally approved Option 2 for 3G.

Thank you.

Thomas and Lisa Carr



From: Lani Marshall <Lani.Marshall@txdot.gov>
Sent: Monday, November 12, 2018 6:56 PM

To: Tim Laczkowski

**Cc:** Christine Polito; Michelle Raglon; Joshua Geyer

**Subject:** RE: Option 2 support letter

**Attachments:** Option 2 letters.pdf

Mr. Laczkowski,

Thank you for taking the time and providing us with your comment. Please note that it will be included in the official project documentation.

Sincerely,

Lani Marshall



Lani Marshall, P.E., LEED AP Project Delivery Office/Schematics Development Supervisor (214)319-6585 (Direct)

From: Tim Laczkowski

Sent: Sunday, November 11, 2018 4:11 PM

To: Lani Marshall

Subject: Option 2 support letter

This email originated from outside of the organization. Do not click links or open attachments unless you recognize the sender and know the content is safe.

Ms. Marshall - Please see our letters in support of Option 2 attached. We are unable to attend the meeting on Tuesday, these letters stand in place for our support.

Thank you,

Tim

Tim Laczkowski

Dear TxDOT.

My name is TIM LACKING and I am a local resident impacted by the decisions made relating to the Gaston/Garland/Grand intersection. I am writing you today to let you know my opinion on the proposed changes at the Garland/Gaston/Grand ("3G") intersection. We would like to inform you of our support of the process (and subsequent result) surrounding the improvement to the 3G intersection. We believe that the public input process was fair, transparent, and that the result ("Option 2") is representative of the feedback provided by the public from those meetings. We further understand the following:

### There were 4 public input meetings dating back to May 2016

- These meetings were advertised through direct mail compaigns to nearby residents, posted on social media, neighborhood association pages, and covered by the Lakewood Advocate
- We feel that adequate notice/coverage was provided by the various groups involved
- "Option 2" was selected by residents who took the time to go to the public input meetings beginning back in 2016
  - 70% (14 of 20) of the tables chase some version of the "Reverse-T" intersection (8 tables chase Option 2, 3 tables chose Option 4, and 3 tables chose Option 5)
  - 25% (5 of 20) of the tables vated for Option 1
  - "Option 1" was among the 5 options presented the first time, but was not selected

## Option 1 would increase the wait time at 3G by 3-4x over Option 2

- This will result in people cutting down side streets and overfilling neighborhood streets that were not intended to support the level of traffic
- 70% of the morning traffic currently takes Gaston from Garland
  - TxDOT has studied Option 1 and Option 2 and does not onficipate any additional traffic being driven onto Gaston from Garland as a result of Option 2 versus Option 1

We support the decision that has been made by the public and TxDOT through the public input process, which is "Option 2".

Please do not delay this much needed enhancement to the 3G intersection any further and continue the process that was selected by local residents during the public input meetings.

Thank you,

Email to TxDOT: Lani. Marshall@txdot.gov

Dear TxDOT

- There were 4 public input meetings dating back to May 2016
  - These meetings were advertised through direct mail compaigns to nearby residents, posted on social media, neighborhood association pages, and covered by the Lakewood Advocate
  - We feel that adequate notice/coverage was provided by the various groups involved
- "Option 2" was selected by residents who took the time to go to the public input meetings beginning back in 2016
  - 70% (14 of 20) of the tables chose some version of the "Reverse-T" intersection (8 tables chose Option 2, 3 tables chose Option 4, and 3 tables chose Option 5)
  - : 25% (5 of 20) of the tables voted for Option 1
  - "Option 1" was among the 5 options presented the first time, but was not selected
- Option 1 would increase the wait time at 3G by 3-4x over Option 2
  - This will result in people cutting down side streets and overfilling neighborhood streets that were not intended to support the level of traffic
- 70% of the morning traffic currently takes Gaston from Garland
  - 5 TxDOT has studied Option 1 and Option 2 and does not anticipate any additional traffic being driven anto Gaston from Garland as a result of Option 2 versus Option 1

We support the decision that has been made by the public and TxDOT through the public input process, which is "Option 2".

Please do not delay this much needed enhancement to the 3G intersection any further and continue the process that was selected by local residents during the public input meetings.

Thank you,

Email to TxDOT: Lant.Marshall@txriot.How.

From: Lani Marshall <Lani.Marshall@txdot.gov>
Sent: Monday, November 12, 2018 6:46 PM

To: vikki rae espinosa

**Cc:** Christine Polito; Michelle Raglon; Joshua Geyer

**Subject:** RE: 3G

Ms. Espinosa,

Thank you for taking the time and providing us with your comment. Please note that it will be included in the official project documentation.

Sincerely,

Lani Marshall

Lani Marshall, P.E., LEED AP Project Delivery Office/Schematics Development Supervisor (214)319-6585 (Direct)

----Original Message-----

From: vikki rae espinosa

Sent: Monday, November 12, 2018 12:15 PM

To: Lani Marshall Subject: 3G

This email originated from outside of the organization. Do not click links or open attachments unless you recognize the sender and know the content is safe.

Please consider this brief note my SUPPORT for option 2 for the 3G project.

Sincerely,

Vikki Rae Espinosa

Sent from my iPhone

[A Texas Department of Transportation (TxDOT) message]<a href="https://urldefense.proofpoint.com/v2/url?u=https-3A\_\_www.txdot.gov\_inside-2Dtxdot\_media-2Dcenter\_featured.html&d=DwlFAg&c=euGZstcaTDllvimEN8b7jXrwqOf-v5A\_CdpgnVfiiMM&r=b0-Wwo3M8yvw1djstz2Wtg&m=8-QQ4ybppliQLCWDe3d8wg9xvEy-w7-FAeRuxqbGYgc&s=ECpiOvBlcbxEJUYMeTK2WBEjB5dm3QHNEf-zLVCNEt0&e=>

From: Lani Marshall <Lani.Marshall@txdot.gov>
Sent: Monday, November 12, 2018 7:09 PM

To: William Hill

Cc:Christine Polito; Michelle Raglon; Joshua GeyerSubject:RE: Gaston/Garland/Grand (3G) IntersectionAttachments:3G Intersection Option 2 Support.docx

Mr. Hill,

Thank you for taking the time and providing us with your comment. Please note that it will be included in the official project documentation.

Sincerely,

Lani Marshall



Lani Marshall, P.E., LEED AP Project Delivery Office/Schematics Development Supervisor (214)319-6585 (Direct)

From: William Hill

Sent: Saturday, November 10, 2018 12:48 PM

To: Lani Marshall

Subject: Gaston/Garland/Grand (3G) Intersection

This email originated from outside of the organization. Do not click links or open attachments unless you recognize the sender and know the content is safe.

Ms. Marshall.

Please see attached letter of support for option 2. I frequently travel through this intersection and visit the retailers located at this intersection.

Option 2 makes the most sense for all communities affected by this intersection.

Best regards,

William J. Hill Forest Hills Resident



Dear TxDOT,

My name is William Hill and I am a local resident impacted by the decisions made relating to the Gaston/Garland/Grand intersection. I am writing you today to let you know my opinion on the proposed changes at the Garland/Gaston/Grand ("3G") intersection. We would like to inform you of our support of the process (and subsequent result) surrounding the improvement to the 3G intersection. We believe that the public input process was fair, transparent, and that the result ("Option 2") is representative of the feedback provided by the public from those meetings. We further understand the following:

#### There were 4 public input meetings dating back to May 2016

- o These meetings were advertised through direct mail campaigns to nearby residents, posted on social media, neighborhood association pages, and covered by the Lakewood Advocate
- We feel that adequate notice/coverage was provided by the various groups involved

## • "Option 2" was selected by residents who took the time to go to the public input meetings beginning back in 2016

- o 70% (14 of 20) of the tables chose some version of the "Reverse-T" intersection (8 tables chose Option 2, 3 tables chose Option 4, and 3 tables chose Option 5)
- o 25% (5 of 20) of the tables voted for Option 1
- o "Option 1" was among the 5 options presented the first time, but was not selected

#### Option 1 would increase the wait time at 3G by 3-4x over Option 2

• This will result in people cutting down side streets and overfilling neighborhood streets that were not intended to support the level of traffic

#### 70% of the morning traffic currently takes Gaston from Garland

 TxDOT has studied Option 1 and Option 2 and does not anticipate any additional traffic being driven onto Gaston from Garland as a result of Option 2 versus Option 1

# We support the decision that has been made by the public and TxDOT through the public input process, which is "Option 2".

Please do not delay this much needed enhancement to the 3G intersection any further and continue the process that was selected by local residents during the public input meetings.

Thank you,

William J' Sily

Email to TxDOT: Lani.Marshall@txdot.gov

From: Lani Marshall <Lani.Marshall@txdot.gov>
Sent: Monday, November 12, 2018 6:16 PM

To: William McFarland

**Cc:** Christine Polito; Michelle Raglon; Joshua Geyer

Subject:RE: 3G Intersection/Support option 2Attachments:3G\_Letter\_of\_Support Option 2.pdf

Mr. McFarland,

Thank you for taking the time and providing us with your comment. Please note that it will be included in the official project documentation.

Sincerely,

Lani Marshall



Lani Marshall, P.E., LEED AP Project Delivery Office/Schematics Development Supervisor (214)319-6585 (Direct)

From: William McFarland

Sent: Monday, November 12, 2018 4:55 PM

To: Lani Marshall

Subject: 3G Intersection/Support option 2

This email originated from outside of the organization. Do not click links or open attachments unless you recognize the sender and know the content is safe.

Lani,

I will not be able to attend the public hearing. This is to show my support for option 2. Thank you for your time and consideration.

Regards,

William McFarland

We support the decision that has been made by the public and TxDOT through the public input process, which is "Option 2".

_	_		
Dear	Tν	דמח	
DEGL	1.0	w	

My name is <u>William McFarland</u> and I am a local resident impacted by the decisions made relating to the Gaston/Garland/Grand intersection. I am writing you today to let you know my opinion on the proposed changes at the Garland/Gaston/Grand ("3G") intersection. We would like to inform you of our support of the process (and subsequent result) surrounding the improvement to the 3G intersection. We believe that the public input process was fair, transparent, and that the result ("Option 2") is representative of the feedback provided by the public from those meetings. We further understand the following:

- There were 4 public input meetings dating back to May 2016
  - o These meetings were advertised through direct mail campaigns to nearby residents, posted an sacial media, neighborhood association pages, and covered by the Lakewood Advacate
  - We feel that adequate notice/coverage was provided by the various groups involved
- "Option 2" was selected by residents who took the time to go to the public input meetings beginning back in 2016
  - o 70% (14 of 20) of the tables chose some version of the "Reverse-T" intersection (8 tables chose Option 2, 3 tables chose Option 4, and 3 tables chose Option 5)
  - o 25% (5 of 20) of the tables voted for Option 1
  - "Option 1" was among the 5 options presented the first time, but was not selected
- Option 1 would increase the wait time at 3G by 3-4x over Option 2
  - o This will result in people cutting down side streets and overfilling neighborhoad streets that were not intended to support the level of traffic
- 70% of the morning traffic currently takes Gaston from Garland
  - TxDOT has studied Option 1 and Option 2 and daes nat anticipate any additional traffic being driven anto Gaston from Gorland as a result of Option 2 versus Option 1

# We support the decision that has been made by the public and TxDOT through the public input process, which is "Option 2".

Please do not delay this much needed enhancement to the 3G intersection any further and continue the process that was selected by local residents during the public input meetings.

• •	
William McFarland	

Thank you,

Email to TxDOT: Lani.Marshall@txdot.gov

#### **Chelsea Miller**

From: Lani Marshall <Lani.Marshall@txdot.gov>
Sent: Tuesday, November 13, 2018 3:25 PM

To: Abi Hoffman

**Cc:** Christine Polito; Michelle Raglon; Joshua Geyer

**Subject:** RE: Garland/Gaston/Grand intersection

#### Dear Abi,

Thank you for taking the time and providing us with your comment. Please note that it will be included in the official project documentation.

Sincerely,

Lani Marshall



Lani Marshall, P.E., LEED AP Project Delivery Office/Schematics Development Supervisor (214)319-6585 (Direct)

From: Abi Hoffman

Sent: Tuesday, November 13, 2018 12:46 PM

To: Lani Marshall

Subject: Garland/Gaston/Grand intersection

This email originated from outside of the organization. Do not click links or open attachments unless you recognize the sender and know the content is safe.

#### Dear TxDOT,

My name is Abi Hoffman and I am a local resident impacted by the decisions made relating to the Gaston/Garland/Grand intersection. I am writing you today to let you know my opinion on the proposed changes at the Garland/Gaston/Grand ("3G") intersection. We would like to inform you of my support of the process (and subsequent result) surrounding the improvement to the 3G intersection. I believe that the public input process was fair, transparent, and that the result ("Option 2") is representative of the feedback provided by the public from those meetings.

I support the decision that has been made by the public and TxDOT through the public input process, which is "Option 2". Please do not delay this much needed enhancement to the 3G intersection any further and continue the process that was selected by local residents during the public input meetings.

Thank you,

Abi Hoffman

#### **Chelsea Miller**

From: Lani Marshall <Lani.Marshall@txdot.gov>
Sent: Tuesday, November 13, 2018 2:58 PM

To: Alexandra Lowers

**Cc:** Christine Polito; Michelle Raglon; Joshua Geyer

Subject:RE: 3G Intersection Option #2 SupportAttachments:3G\_Letter\_of\_Support\_Option 2.pdf

Ms. Lowers,

Thank you for taking the time and providing us with your comment. Please note that it will be included in the official project documentation.

Sincerely,

Lani Marshall



Lani Marshall, P.E., LEED AP Project Delivery Office/Schematics Development Supervisor (214)319-6585 (Direct)

From: Alexandra Lowers

Sent: Tuesday, November 13, 2018 2:52 PM

To: Lani Marshall

Subject: 3G Intersection Option #2 Support

This email originated from outside of the organization. Do not click links or open attachments unless you recognize the sender and know the content is safe.

Lani,

Please see attached for my letter of support for TxDOT's option #2 for the Garland/Gaston/Grand intersection. I trust TxDOT and their engineers and traffic experts have come up with the best plan in Option #2 for the 3G intersection.

Thank you, Alexandra Lowers

Dear TxDOT,

My name is Alexandra Lowers and I am a local resident impacted by the decisions made relating to the Gaston/Garland/Grand intersection. I am writing you today to let you know my opinion on the proposed changes at the Garland/Gaston/Grand ("3G") intersection. We would like to inform you of our support of the process (and subsequent result) surrounding the improvement to the 3G intersection. We believe that the public input process was fair, transparent, and that the result ("Option 2") is representative of the feedback provided by the public from those meetings. We further understand the following:

#### • There were 4 public input meetings dating back to May 2016

- o These meetings were advertised through direct mail campaigns to nearby residents, posted on social media, neighborhood association pages, and covered by the Lakewood Advocate
- We feel that adequate notice/coverage was provided by the various groups involved

## • "Option 2" was selected by residents who took the time to go to the public input meetings beginning back in 2016

- o 70% (14 of 20) of the tables chose some version of the "Reverse-T" intersection (8 tables chose Option 2, 3 tables chose Option 4, and 3 tables chose Option 5)
- o 25% (5 of 20) of the tables voted for Option 1
- o "Option 1" was among the 5 options presented the first time, but was not selected

#### Option 1 would increase the wait time at 3G by 3-4x over Option 2

 This will result in people cutting down side streets and overfilling neighborhood streets that were not intended to support the level of traffic

#### • 70% of the morning traffic currently takes Gaston from Garland

 TxDOT has studied Option 1 and Option 2 and does not anticipate any additional traffic being driven onto Gaston from Garland as a result of Option 2 versus Option 1

# We support the decision that has been made by the public and TxDOT through the public input process, which is "Option 2".

Please do not delay this much needed enhancement to the 3G intersection any further and continue the process that was selected by local residents during the public input meetings.

Thank you,

Alexandra Lowers

Email to TxDOT: Lani.Marshall@txdot.gov

#### **Chelsea Miller**

Lani Marshall < Lani. Marshall@txdot.gov> From: Tuesday, November 13, 2018 10:11 AM Sent: Michelle Raglon; Christine Polito; Joshua Geyer To:

FW: Letter of Support **Subject:** 

**Attachments:** 3G\_Letter\_of\_Support\_(Individual) (5).docx



Lani Marshall, P.E., LEED AP Project Delivery Office/Schematics Development Supervisor (214)319-6585 (Direct)

From: Lani Marshall

Sent: Tuesday, November 13, 2018 10:11 AM

To: 'Andrea Johnston'

Subject: RE: Letter of Support

Ms. Johnston,

Thank you for taking the time and providing us with your comment. Please note that it will be included in the official project documentation.

Sincerely,

Lani Marshall



Lani Marshall, P.E., LEED AP Project Delivery Office/Schematics Development Supervisor (214)319-6585 (Direct)

From: Andrea Johnston

Sent: Tuesday, November 13, 2018 7:02 AM

To: Lani Marshall

Subject: Letter of Support

Lani,

Please find below and attached my letter of support.

Sincerely,
Andrea Johnston

Dear TxDOT,

My name is \_\_\_\_\_\_ and I am a local resident impacted by the decisions made relating to the Gaston/Garland/Grand intersection. I am writing you today to let you know my opinion on the proposed changes at the Garland/Gaston/Grand ("3G") intersection. We would like to inform you of our support of the process (and subsequent result) surrounding the improvement to the 3G intersection. We believe that the public input process was fair, transparent, and that the result ("Option 2") is representative of the feedback provided by the public from those meetings. We further understand the following:

This email originated from outside of the organization. Do not click links or open attachments unless you recognize the sender and

- There were 4 public input meetings dating back to May 2016
  - o These meetings were advertised through direct mail campaigns to nearby residents, posted on social media, neighborhood association pages, and covered by the Lakewood Advocate
  - We feel that adequate notice/coverage was provided by the various groups involved
- "Option 2" was selected by residents who took the time to go to the public input meetings beginning back in 2016
  - o 70% (14 of 20) of the tables chose some version of the "Reverse-T" intersection (8 tables chose Option 2, 3 tables chose Option 4, and 3 tables chose Option 5)
  - o 25% (5 of 20) of the tables voted for Option 1
  - o "Option 1" was among the 5 options presented the first time, but was not selected
- Option 1 would increase the wait time at 3G by 3-4x over Option 2
  - This will result in people cutting down side streets and overfilling neighborhood streets that were not intended to support the level of traffic
- 70% of the morning traffic currently takes Gaston from Garland
  - o TxDOT has studied Option 1 and Option 2 and does not anticipate any additional traffic being driven onto Gaston from Garland as a result of Option 2 versus Option 1

We support the decision that has been made by the public and TxDOT through the public input process, which is "Option 2".

Please do not delay this much needed enhancement to the 3G intersection any further and continue the process that was selected by local residents during the public input meetings.

Thank you,

Andrea Johnston



Dear TxDOT,					
My name is _	Andrea Johnston	and I am a local i	resident impacted	by the decision	ns made
relating to the	Gaston/Garland/Grand inters	section. I am writi	ng you today to le	et you know m	y opinior
on the propos	sed changes at the Garland/G	aston/Grand ("3G'	') intersection.  W	/e would like t	o inform
you of our su	pport of the process (and su	ıbsequent result) s	surrounding the in	mprovement t	o the 30
intersection. \	We believe that the public inp	ut process was fair,	transparent, and	that the result	("Option
2") is represe	entative of the feedback pr	ovided by the ρι	ublic from those	meetings. We	e furthe
understand the	e following:				

- There were 4 public input meetings dating back to May 2016
  - o These meetings were advertised through direct mail campaigns to nearby residents, posted on social media, neighborhood association pages, and covered by the Lakewood Advocate
  - o We feel that adequate notice/coverage was provided by the various groups involved
- "Option 2" was selected by residents who took the time to go to the public input meetings beginning back in 2016
  - o 70% (14 of 20) of the tables chose some version of the "Reverse-T" intersection (8 tables chose Option 2, 3 tables chose Option 4, and 3 tables chose Option 5)
  - o 25% (5 of 20) of the tables voted for Option 1
  - "Option 1" was among the 5 options presented the first time, but was not selected
- Option 1 would increase the wait time at 3G by 3-4x over Option 2
  - This will result in people cutting down side streets and overfilling neighborhood streets that were not intended to support the level of traffic
- 70% of the morning traffic currently takes Gaston from Garland
  - o TxDOT has studied Option 1 and Option 2 and does not anticipate any additional traffic being driven onto Gaston from Garland as a result of Option 2 versus Option 1

# We support the decision that has been made by the public and TxDOT through the public input process, which is "Option 2".

Please do not delay this much needed enhancement to the 3G intersection any further and continue the process that was selected by local residents during the public input meetings.

Thank you,		
Andrea Johnston		

Email to TxDOT: Lani.Marshall@txdot.gov

From: Lani Marshall < Lani.Marshall@txdot.gov>
Sent: Tuesday, November 13, 2018 3:37 PM

**To:** Annelise Pedersen

**Cc:** Christine Polito; Michelle Raglon; Joshua Geyer

Subject:RE: 3G Letter of SupportAttachments:3G Letter of Support

Ms. Pedersen,

Thank you for taking the time and providing us with your comment. Please note that it will be included in the official project documentation.

Sincerely,

Lani Marshall

Lani Marshall, P.E., LEED AP Project Delivery Office/Schematics Development Supervisor (214)319-6585 (Direct)

-----Original Message-----

From: Annelise Pedersen

Sent: Tuesday, November 13, 2018 11:56 AM

To: Lani Marshall

Subject: 3G Letter of Support

This email originated from outside of the organization. Do not click links or open attachments unless you recognize the sender and know the content is safe.

[A Texas Department of Transportation (TxDOT) message]<a href="https://urldefense.proofpoint.com/v2/url?u=https-34\_\_www.txdot.gov\_inside-2Dtxdot\_media-2Dcenter\_featured.html&d=DwIFAg&c=euGZstcaTDllvimEN8b7jXrwqOf-v5A\_CdpgnVfiiMM&r=b0-Wwo3M8yvw1djstz2Wtg&m=q4BafxaJXatLn6ckMadSMnZKloFhGkECBxhseJwQbg0&s=Jo8-dTY2NUY0G5CTleD5UssXzfPzuEdZZsxEKKCeJt0&e=>

My name is \_Annelise Pedersen \_\_\_\_\_ and I am a local resident impacted by the decisions made relating to the Gaston/Garland/Grand intersection. I am writing you today to let you know my opinion on the proposed changes at the Garland/Gaston/Grand ("3G") intersection. We would like to inform you of our support of the process (and subsequent result) surrounding the improvement to the 3G intersection. We believe that the public input process was fair, transparent, and that the result ("Option 2") is representative of the feedback provided by the public from those meetings. We further understand the following:

- There were 4 public input meetings dating back to May 2016
  - These meetings were advertised through direct mail campaigns to nearby residents, posted on social media, neighborhood association pages, and covered by the Lakewood Advocate
  - We feel that adequate notice/coverage was provided by the various groups involved
- "Option 2" was selected by residents who took the time to go to the public input meetings beginning back in 2016
  - o 70% (14 of 20) of the tables chose some version of the "Reverse-T" intersection (8 tables chose Option 2, 3 tables chose Option 4, and 3 tables chose Option 5)
  - o 25% (5 of 20) of the tables voted for Option 1
  - "Option 1" was among the 5 options presented the first time, but was not selected
- Option 1 would increase the wait time at 3G by 3-4x over Option 2
  - This will result in people cutting down side streets and overfilling neighborhood streets that were not intended to support the level of traffic
- 70% of the morning traffic currently takes Gaston from Garland
  - TxDOT has studied Option 1 and Option 2 and does not anticipate any additional traffic being driven onto Gaston from Garland as a result of Option 2 versus Option 1

# We support the decision that has been made by the public and TxDOT through the public input process, which is "Option 2".

Please do not delay this much needed enhancement to the 3G intersection any further and continue the process that was selected by local residents during the public input meetings.

Thank you,	
Annelise Pedersen	

Email to TxDOT: <u>Lani.Marshall@txdot.gov</u>

From: Michelle Raglon < Michelle.Raglon@txdot.gov>

Sent: Tuesday, November 13, 2018 10:54 PM

**To:** Anne Maurer

Cc:lani-marshall@txdot.gov; Lani Marshall; Joshua GeyerSubject:Re: Public meeting results on Garland-Gaston-Grand

Thank you and Maurer. Your comments have been added to the official hearing record. Sent from my iPhone

On Nov 13, 2018, at 10:48 PM, Anne Maurer

> wrote:

This email originated from outside of the organization. Do not click links or open attachments unless you recognize the sender and know the content is safe.

Hello,

I was unable to attend the evening meeting on November 13th for the Garland-Gaston-Grand project. Your emails were supplied in the Lakewood Advocate magazine (link

here: <a href="https://lakewood.advocatemag.com/2018/11/12/garland-gaston-grand">https://lakewood.advocatemag.com/2018/11/12/garland-gaston-grand</a>) and I am taking the opportunity to send you both a note.

First and foremost, I would like to thank everyone who has spent so much time on this project. I understand the proposed changes to the 3G intersection have been long forthcoming. Changing the intersection is not only appreciable, it is imperative in order to reconstruct and navigate traffic in a healthier and more efficient way in this area of East Dallas.

However, I especially want to thank a member of the public, John Botefuhr, for investing his time and energy defending the public's better interests and underscoring the benefits of Option 2 in his community. Although many individuals are "pro Option 2" and this remains by-and-large the preferred choice, John's dedication to Option 2 and his community participation stands out as a testimonial for the betterment of East Dallas. It's been a shame watching a group of well-intended, but misguided, "say no" community members attempt to derail TXDOT's proposed plan to better the intersection, but seeing citizens of East Dallas stand up for what's best for their community is the epitome of what Texas is all about.

Here's to hoping Option 2, the public's choice, wins out. It's certainly my choice too.

Have a great rest of your week! Thank you for reading.

Sincerely, Anne Maurer

From:	Lani Marshall <lani.marshall@txdot.gov></lani.marshall@txdot.gov>
Sent:	Tuesday, November 13, 2018 3:00 PM
To:	Annette Cox
Cc:	Christine Polito; Michelle Raglon; Joshua Geyer
Subject:	RE: Option 2 at Gaston/Grand/Garland
Ms. Cox,	
Absolutely!	
Lani	
2011	
Lani Marchall D.E. LEED AD	
Lani Marshall, P.E., LEED AP Project Delivery Office/Schemati	cs Davelanment Supervisor
(214)319-6585 (Direct)	cs bevelopment supervisor
(214)313 0303 (511 000)	
Original Message	
From: Annette Cox [	10.2.44 PM
Sent: Tuesday, November 13, 20	18 2:44 PM
To: Lani Marshall	
Subject: Re: Option 2 at Gaston/	Grand/Garland
This email originated from outsic sender and know the content is	de of the organization. Do not click links or open attachments unless you recognize the safe.
I'm planning to be there tonight	but please consider my email to be my comments on the issue. Thank you.
Sent from my iPhone	
> On Nov. 12, 2010, at 2:00 DM I	ani Marahall shttps://www.dafarasa.propfraint.com/s2/wd2.c.http.20lani Marahall
	ani Marshall <a href="https://urldefense.proofpoint.com/v2/url?u=http-3ALani.Marshall-vctcaTDll.im=N8h7iYnuqOf.vcA_CdngnVfiiMM8.r=h0">http-3ALani.Marshall-vctcaTDll.im=N8h7iYnuqOf.vcA_CdngnVfiiMM8.r=h0</a>
_	ZstcaTDllvimEN8b7jXrwqOf-v5A_CdpgnVfiiMM&r=b0-
H6XOixJt0mQEz08&e=> wrote:	oovu7kUY06PBSgB6gLU7DXbj8fkXg3sNU5TJdRzpA&s=11UI3qij9v7WZrGrvDBwAJrP-Iw-
> wrote:	
> Good Afternoon Ms. Cox,	
> Good Arternoon Wis. Cox,	
	and providing us with your comments. Please note that we are currently not taking
	outs, however, we are taking all comments on the project and including them in our
	If you plan to attend the public hearing tonight, I encourage you to give either a verbal
	All comments once again will be included in our project documentation. I look forward
	All comments once again will be included in our project documentation. Thook forward
to meeting you in person.	
> Sincaraly	
> Sincerely,	
> Lani Marshall	
/ Latti iviai Stiati	

```
> Lani Marshall, P.E., LEED AP
> Project Delivery Office/Schematics Development Supervisor
> (214)319-6585 (Direct)
>
>
> -----Original Message-----
> From: Annette Cox
> Sent: Tuesday, November 13, 2018 1:43 PM
> To: Lani Marshall
> Subject: Option 2 at Gaston/Grand/Garland
>
> This email originated from outside of the organization. Do not click
```

> This email originated from outside of the organization. Do not click links or open attachments unless you recognize the sender and know the content is safe.

> I live in Hollywood Santa Monica and I vote in favor of Option 2 that will allow for 2 lanes southbound traffic to go right onto Gaston Ave. Clearly this is the majority of the traffic flow anyway and will simply smooth out the process. I also believe reducing the Grand lanes after that intersection would slow down traffic that today goes too fast through neighborhoods, parks and school zones on East Grand. Thanks for supporting Option 2!!!

> Annette Cox

>

> Sent from my iPhone
> [A Texas Department of Transportation (TxDOT)
> message]<a href="https://urldefense.proofpoint.com/v2/url?u=https-3A\_\_www.txdo">https://urldefense.proofpoint.com/v2/url?u=https-3A\_\_www.txdo</a>
> t.gov\_inside-2Dtxdot\_media-2Dcenter\_featured.html&d=DwIFAg&c=euGZstcaT
> DllvimEN8b7jXrwqOf-v5A\_CdpgnVfiiMM&r=b0-Wwo3M8yvw1djstz2Wtg&m=ykoovu7k
> UY06PBSgB6gLU7DXbj8fkXg3sNU5TJdRzpA&s=-UBhi-B4wYllR2bx-dQNYuZNgpM5VQQr
> 4UzV7vdbo9U&e=>

[A Texas Department of Transportation (TxDOT) message] <a href="https://urldefense.proofpoint.com/v2/url?u=https-3A\_\_www.txdot.gov\_inside-2Dtxdot\_media-2Dcenter\_featured.html&d=DwlFAg&c=euGZstcaTDllvimEN8b7jXrwqOf-v5A\_CdpgnVfiiMM&r=b0-Wwo3M8yvw1djstz2Wtg&m=ykoovu7kUY06PBSgB6gLU7DXbj8fkXg3sNU5TJdRzpA&s=-UBhi-B4wYllR2bx-dQNYuZNgpM5VQQr4UzV7vdbo9U&e=>

From: Lani Marshall <Lani.Marshall@txdot.gov>
Sent: Tuesday, November 13, 2018 3:00 PM

**To:** robert burditt

**Cc:** Christine Polito; Michelle Raglon; Joshua Geyer

Subject:RE: Option2 supportAttachments:Option2support.pdf

Mr. Burditt,

Thank you for taking the time and providing us with your comment. Please note that it will be included in the official project documentation.

Sincerely,

Lani Marshall



Lani Marshall, P.E., LEED AP Project Delivery Office/Schematics Development Supervisor (214)319-6585 (Direct)

From: robert burditt

Sent: Tuesday, November 13, 2018 2:58 PM

To: Lani Marshall

Subject: Option2 support

This email originated from outside of the organization. Do not click links or open attachments unless you recognize the sender and know the content is safe.

Please include the following letter as signed support for option 2 of Garland/Gaston/Grand Intersection

**Bob Burditt** 

# Garland/Gaston/East Grand Intersection Option 2

Dear TxDOT,

My name is Robert Surpline and I am a local resident impacted by the decisions made relating to the Gaston/Garland/Grand intersection. I am writing you today to let you know my opinion on the proposed changes at the Garland/Gaston/Grand ("3G") intersection. We would like to inform you of our support of the process (and subsequent result) surrounding the improvement to the 3G intersection. We believe that the public input process was fair, transparent, and that the result ("Option 2") is representative of the feedback provided by the public from those meetings. We further understand the following:

#### There were 4 public input meetings dating back to May 2016

- These meetings were advertised through direct mail campaigns to nearby residents, posted on social media, neighborhood association pages, and covered by the Lakewood Advocate
- We feel that adequate notice/coverage was provided by the various groups involved

## •"Option 2" was selected by residents who took the time to go to the public input meetings beginning back in 2016

- •70% (14 of 20) of the tables chose some version of the "Reverse-T" intersection (8 tables chose Option 2, 3 tables chose Option 4, and 3 tables chose Option 5)
- •25% (5 of 20) of the tables voted for Option 1
- "Option 1" was among the 5 options presented the first time, but was not selected

#### Option 1 would increase the wait time at 3G by 3-4x over Option 2

• This will result in people cutting down side streets and overfilling neighborhood streets that were not intended to support the level of traffic

#### • 70% of the morning traffic currently drives to Gaston from Garland

• TxDOT has studied Option 1 and Option 2 and does not anticipate any additional traffic being driven onto Gaston from Garland as a result of Option 2 versus Option 1

We support the decision that has been made by the public and TxDOT through the public input process, which is "Option 2". Please do not delay this much needed enhancement to the 3G intersection any further and continue the process that was selected by local residents during the public input meetings.

Name

Email to TxDOT: Lani.Marshall@txdot.gov

From: Lani Marshall <Lani.Marshall@txdot.gov>
Sent: Tuesday, November 13, 2018 3:17 PM

To: Brad Grist

**Cc:** Michelle Raglon; Joshua Geyer; Christine Polito

**Subject:** RE: 3G - Support for Option 2 **Attachments:** Letter of Support (Signed).pdf

Mr. Grist,

I appreciate your kind words. Also, on behalf of TxDOT, thank you for taking the time and providing us with your comment. Please note that it will be included in the official project documentation.

Sincerely,

Lani Marshall



Lani Marshall, P.E., LEED AP Project Delivery Office/Schematics Development Supervisor (214)319-6585 (Direct)

From: Brad Grist

Sent: Tuesday, November 13, 2018 1:54 PM

To: Lani Marshall Cc: Michelle Ragion

Subject: 3G - Support for Option 2

This email originated from outside of the organization. Do not click links or open attachments unless you recognize the sender and know the content is safe.

Hi Lani,

I'm sure you've gotten a number of these letters of support (hopefully more often from folks supporting Option 2, like me) in the last few days. Please accept this letter from me to show my support for Option 2 and my further support of the process that led to the selection of Option 2. Good luck with compiling all of these. I know that this is a thankless task, but we really do appreciate all of your hard work on this.

Best, Brad Grist



Dear TxDOT,

My name is PRAD (7RIST) and I am a local resident impacted by the decisions made relating to the Gaston/Garland/Grand intersection. I am writing you today to let you know my opinion on the proposed changes at the Garland/Gaston/Grand ("3G") intersection. We would like to inform you of our support of the process (and subsequent result) surrounding the improvement to the 3G intersection. We believe that the public input process was fair, transparent, and that the result ("Option 2") is representative of the feedback provided by the public from those meetings. We further understand the following:

#### There were 4 public input meetings dating back to May 2016

- These meetings were advertised through direct mail campaigns to nearby residents, posted on social media, neighborhood association pages, and covered by the Lakewood Advocote
- We feel that adequate notice/coverage was provided by the various groups involved

#### "Option 2" was selected by residents who took the time to go to the public input meetings beginning back in 2016

- o 70% (14 of 20) of the tables chose some version of the "Reverse-T" intersection (8 tables chose Option 2, 3 tables chose Option 4, and 3 tables chose Option 5)
- o 25% (5 of 20) of the tables voted for Option 1
- "Option 1" wos among the 5 options presented the first time, but was not selected

#### Option 1 would increase the wait time at 3G by 3-4x over Option 2

 This will result in people cutting down side streets and overfilling neighborhood streets that were not intended to support the level of traffic

#### 70% of the morning troffic currently takes Gaston from Garland

 TxDOT has studied Option 1 and Option 2 and does not anticipate any additional traffic being driven onto Gaston from Garland as a result of Option 2 versus Option 1

# We support the decision that has been made by the public and TxDOT through the public input process, which is "Option 2".

Please do not delay this much needed enhancement to the 3G intersection any further and continue the process that was selected by local residents during the public input meetings.

Thank you,

Email to TxDOT: \_\_\_\_\_\_\_\_\_\_ Driving the pay.

From: Lani Marshall < Lani.Marshall@txdot.gov>
Sent: Tuesday, November 13, 2018 9:48 AM

To: Brian Mier

Cc: 'Jennifer Mier'; Christine Polito; Michelle Raglon; Joshua Geyer

Subject: RE: Gaston/Garland/Grand Intersection - Support for Option #2

**Attachments:** Support for Option #2.pdf

Mr.& Mrs. Mier,

Thank you for taking the time and providing us with your comment. Please note that it will be included in the official project documentation.

Sincerely,

Lani Marshall



Lani Marshall, P.E., LEED AP Project Delivery Office/Schematics Development Supervisor (214)319-6585 (Direct)

From: Brian Mier

Sent: Tuesday, November 13, 2018 9:36 AM

To: Lani Marshall Cc: 'Jennifer Mier'

Subject: Gaston/Garland/Grand Intersection - Support for Option #2

This email originated from outside of the organization. Do not click links or open attachments unless you recognize the sender and know the content is safe.

Please see attached letters of support for Option #2 from Brian and Jennifer Mier. Thank you.

#### Brian C. Mier, Esq.



#### www.mierlaw.com



CONFIDENTIALITY NOTICE: This electronic mail transmission has been sent by a law firm. It may contain information that is confidential, privileged, proprietary, or otherwise legally exempt from disclosure. If you are not the intended recipient, you are hereby notified that you are not authorized to read, print, retain, copy or disseminate this message, or any part of it, or any attachments. If you have received this message in error, please delete this message and any attachments from your system without reading the content and notify the sender immediately of the inadvertent transmission. There is no intent on the part of the sender to waive any privilege, including the attorney-client privilege, that may attach to this communication.

Treasury Circular 230 Disclosure - To comply with requirements imposed by the Internal Revenue Service, we inform you that any tax advice contained in this written communication (including any attachment) is not intended or written to be used, and cannot be used, by any person for the purpose of avoiding tax penalties that may be imposed on the person. If this written communication contains any tax advice that is used or referred to in connection with the promoting, marketing or recommending of any transaction(s) or matter(s), this written communication should be construed as written to support the promoting, marketing or recommending of the transaction(s) or matter(s) addressed by this written communication, and the taxpayer should seek advice based on the taxpayer's particular circumstances from an independent tax advisor. No limitation has been imposed by Mier Law PLLC on disclosure of the tax treatment or tax structure of the transaction(s) or matter(s).



Dear TxDOT,

My name is Brian Miler and I am a local resident impacted by the decisions made relating to the Gaston/Garland/Grand intersection. I am writing you today to let you know my opinion on the proposed changes at the Garland/Gaston/Grand ("3G") intersection. We would like to inform you of our support of the process (and subsequent result) surrounding the improvement to the 3G intersection. We believe that the public input process was fair, transparent, and that the result ("Option 2") is representative of the feedback provided by the public from those meetings. We further understand the following:

- There were 4 public input meetings dating back to May 2016
  - These meetings were advertised through direct mail campaigns to nearby residents, posted on social media, neighborhood association pages, and covered by the Lakewood Advocate
  - We feel that adequate notice/coverage was provided by the various groups involved
- "Option 2" was selected by residents who took the time to go to the public input meetings beginning back in 2016
  - o 70% (14 of 20) of the tables chose some version of the "Reverse-T" intersection (8 tables chose Option 2, 3 tables chose Option 4, and 3 tables chose Option 5)
  - o 25% (5 of 20) of the tables voted for Option 1
  - "Option 1" was among the 5 options presented the first time, but was not selected
- Option 1 would increase the wait time at 3G by 3-4x over Option 2
  - This will result in people cutting down side streets and overfilling neighborhood streets that were not intended to support the level of traffic
- 70% of the morning traffic currently takes Gaston from Garland
  - TxDOT has studied Option 1 and Option 2 and does not anticipate any additional traffic being driven onto Gaston from Garland as a result of Option 2 versus Option 1

We support the decision that has been made by the public and TxDOT through the public input process, which is "Option 2".

Please do not delay this much needed enhancement to the 3G intersection any further and continue the process that was selected by local residents during the public input meetings.

Thank you,

**Email to TxDOT:** 

Dear TxDOT,

My name is <u>JENNIFER</u> <u>MER</u> and I am a local resident impacted by the decisions made relating to the Gaston/Garland/Grand intersection. I am writing you today to let you know my opinion on the proposed changes at the Garland/Gaston/Grand ("3G") intersection. We would like to inform you of our support of the process (and subsequent result) surrounding the improvement to the 3G intersection. We believe that the public input process was fair, transparent, and that the result ("Option 2") is representative of the feedback provided by the public from those meetings. We further understand the following:

- There were 4 public input meetings dating back to May 2016
  - These meetings were advertised through direct mail campaigns to nearby residents, posted on social media, neighborhood association pages, and covered by the Lakewood Advocate
  - We feel that adequate notice/coverage was provided by the various groups involved
- "Option 2" was selected by residents who took the time to go to the public input meetings beginning back in 2016
  - o 70% (14 of 20) of the tables chose some version of the "Reverse-T" intersection (8 tables chose Option 2, 3 tables chose Option 4, and 3 tables chose Option 5)
  - o 25% (5 of 20) of the tables voted for Option 1
  - "Option 1" was among the 5 options presented the first time, but was not selected
- Option 1 would increase the wait time at 3G by 3-4x over Option 2
  - This will result in people cutting down side streets and overfilling neighborhood streets that were not intended to support the level of traffic
- 70% of the morning traffic currently takes Gaston from Garland
  - TxDOT has studied Option 1 and Option 2 and does not anticipate any additional traffic being driven onto Gaston from Garland as a result of Option 2 versus Option 1

We support the decision that has been made by the public and TxDOT through the public input process, which is "Option 2".

Please do not delay this much needed enhancement to the 3G intersection any further and continue the process that was selected by local residents during the public input meetings.

Thank you,

**Email to TxDOT:** 

From: Lani Marshall <Lani.Marshall@txdot.gov>
Sent: Tuesday, November 13, 2018 10:04 AM

To: Carrie Cole

**Cc:** Christine Polito; Michelle Raglon; Joshua Geyer

**Subject:** RE: Letter of support for Option 2 for the 3G intersection

Attachments: 3g.pdf

Ms. Bevers,

Thank you for taking the time and providing us with your comment. Please note that it will be included in the official project documentation.

Sincerely,

Lani Marshall



Lani Marshall, P.E., LEED AP Project Delivery Office/Schematics Development Supervisor (214)319-6585 (Direct)

From: Carrie Cole

Sent: Tuesday, November 13, 2018 8:19 AM

To: Lani Marshall

Subject: Letter of support for Option 2 for the 3G intersection

This email originated from outside of the organization. Do not click links or open attachments unless you recognize the sender and know the content is safe.

Attached is my letter of support for the 3G intersection option 2 in East Dallas.

Thanks,

Carrie Bevers

Dear TxDOT,

My name is ARRIE BEVERS and I am a local resident impacted by the decisions made relating to the Gaston/Garland/Grand intersection. I am writing you today to let you know my opinion on the proposed changes at the Garland/Gaston/Grand ("3G") intersection. We would like to inform you of our support of the process (and subsequent result) surrounding the improvement to the 3G intersection. We believe that the public input process was fair, transparent, and that the result ("Option 2") is representative of the feedback provided by the public from those meetings. We further understand the following:

- There were 4 public input meetings dating back to May 2016
  - These meetings were advertised through direct mail campaigns to nearby residents, posted on social media, neighborhood association pages, and covered by the Lakewood Advocate
  - We feel that adequate notice/coverage was provided by the various groups involved
- "Option 2" was selected by residents who took the time to go to the public input meetings beginning back in 2016
  - 70% (14 of 20) of the tables chose some version of the "Reverse-T" intersection (8 tables chose Option 2, 3 tables chose Option 4, and 3 tables chose Option 5)
  - o 25% (5 of 20) of the tables voted for Option 1
  - o "Option 1" was among the 5 options presented the first time, but was not selected
- Option 1 would increase the wait time at 3G by 3-4x over Option 2
  - This will result in people cutting down side streets and overfilling neighborhood streets that were not intended to support the level of traffic
- 70% of the morning traffic currently takes Gaston from Garland
  - TxDOT has studied Option 1 and Option 2 and does not anticipate any additional traffic being driven onto Gaston from Garland as a result of Option 2 versus Option 1

We support the decision that has been made by the public and TxDOT through the public input process, which is "Option 2".

Please do not delay this much needed enhancement to the 3G intersection any further and continue the process that was selected by local residents during the public input meetings.

Thank you,

Email to TxDOT: Lani.Marshall@txdot.gov

From: Lani Marshall <Lani.Marshall@txdot.gov>
Sent: Tuesday, November 13, 2018 3:30 PM

**To:** Casey Stewart

**Cc:** Christine Polito; Michelle Raglon; Joshua Geyer

**Subject:** RE: 3G letter of support

**Attachments:** 3G letter.docx

Mrs. & Mr. Stewart,

Thank you for taking the time and providing us with your comment. Please note that it will be included in the official project documentation.

Sincerely,

Lani Marshall



Lani Marshall, P.E., LEED AP Project Delivery Office/Schematics Development Supervisor (214)319-6585 (Direct)

From: Casey Stewart

Sent: Tuesday, November 13, 2018 12:23 PM

To: Lani Marshall

Subject: 3G letter of support

This email originated from outside of the organization. Do not click links or open attachments unless you recognize the sender and know the content is safe.

Please see attachment.

Thank you!

Casey and Craig Stewart



Dear TxDOT,		
made relating opinion on the inform you of intersection.	g to the Gaston/Garland/Grar ne proposed changes at the G four support of the process (ar We believe that the public inp ntative of the feedback provid	and I am a local resident impacted by the decisions and intersection. I am writing you today to let you know my sarland/Gaston/Grand ("3G") intersection. We would like to and subsequent result) surrounding the improvement to the 3G out process was fair, transparent, and that the result ("Option led by the public from those meetings. We further understand
• Ther	e were 4 public input meeti	ings dating back to May 2016
	_	ed through direct mail campaigns to nearby residents, posted association pages, and covered by the Lakewood Advocate
0	We feel that adequate notice/	coverage was provided by the various groups involved
-	ion 2" was selected by resid tings beginning back in 201	dents who took the time to go to the public input 6
		ose some version of the "Reverse-T" intersection (8 s chose Option 4, and 3 tables chose Option 5)
0	25% (5 of 20) of the tables vot	ed for Option 1
0	"Option 1" was among the 5 o	ptions presented the first time, but was not selected
• Optio	on 1 would increase the wa	it time at 3G by 3-4x over Option 2
	This will result in people cuttin were not intended to support t	g down side streets and overfilling neighborhood streets that the level of traffic
• 70%	of the morning traffic curre	ently takes Gaston from Garland
	•	nd Option 2 and does not anticipate any additional traffic n Garland as a result of Option 2 versus Option 1
		been made by the public and TxDOT through
the public	input process, which is	<u>"Option 2".</u>
	•	incement to the 3G intersection any further and continue the during the public input meetings.
Thank you,		
Casey	Stewart	

**Email to TxDOT:** <u>Lani.Marshall@txdot.gov</u>

From: Lani Marshall < Lani.Marshall@txdot.gov>
Sent: Tuesday, November 13, 2018 10:31 AM

To: Chuck Brodsky

**Cc:** Christine Polito; Michelle Raglon; Joshua Geyer

**Subject:** RE: SUPPORT for Option 2, the Garland/Gaston/Grand ("3G") intersection, Dallas

Dr. Brodsky,

Thank you for taking the time and providing us with your comment. Please note that it will be included in the official project documentation.

Sincerely,

Lani Marshall



Lani Marshall, P.E., LEED AP Project Delivery Office/Schematics Development Supervisor (214)319-6585 (Direct)

From: Chuck Brodsky

Sent: Monday, November 12, 2018 8:01 PM

To: Lani Marshall

Subject: SUPPORT for Option 2, the Garland/Gaston/Grand ("3G") intersection, Dallas

This email originated from outside of the organization. Do not click links or open attachments unless you recognize the sender and know the content is safe.

As a current resident of the Hollywood/Santa Monica neighborhood and a former resident of Forest Hills, I wanted to voice my full support for "Option 2" of the proposed 3G intersection plans.

Tomorrow night, residents who live on Gaston Avenue will portray their protests of Option 2 on the basis of "child safety and security". These concerns border on nonsensical, as those residents have never publicly expressed those worries before now; and, clearly, Option 2 will improve all citizens' safety and security, compared to the deadly intersection we have now. Instead, their protests smack of home owners trying to maximize property values, at the cost of safety, efficiency and improved connectivity for the wider communities.

Please know that--despite their numbers and false anger--the surrounding neighborhoods completely agree with the advice of our leaders and the TXDOT professionals who have studied this issue extensively, and who

have recommended Option 2. Valuable time has been wasted trying to reason with unreasonable people; it is time for the adults to take charge.

Anybody paying attention can see the hollow grandstanding that the Gaston Avenue protestors are portraying; for the safety and improvement of our neighborhoods, please ignore them!

Respectfully, Dr. Charles Brodsky

A Texas Department of Transportation (TxDOT) message



From: Lani Marshall <Lani.Marshall@txdot.gov>
Sent: Tuesday, November 13, 2018 10:31 AM

To: Mike&Kelly Miller

Ct: CHARLES MILLER; Michelle Raglon; Christine Polito; Joshua Geyer

Subject: RE: Letter of Support - Garland/Gaston/Grand (3G) Intersection

**Attachments:** 3G\_Letter\_of\_Support\_Charles Miller.pdf

Mr. Miller,

Thank you for taking the time and providing us with your comment. Please note that it will be included in the official project documentation.

Sincerely,

Lani Marshall



Lani Marshall, P.E., LEED AP Project Delivery Office/Schematics Development Supervisor (214)319-6585 (Direct)

From: Mike&Kelly Miller

Sent: Monday, November 12, 2018 8:01 PM

To: Lani Marshall Cc: CHARLES MILLER

Subject: Letter of Support - Garland/Gaston/Grand (3G) Intersection

This email originated from outside of the organization. Do not click links or open attachments unless you recognize the sender and know the content is safe.

Ms. Marshall,

Please see my attached Letter of Support for Option #2.

Thank you in advance.

Charles Miller

Dear TxDOT,

My name is Charles Miller and I am a local resident impacted by the decisions made relating to the Gaston/Garland/Grand intersection. I am writing you today to let you know my opinion on the proposed changes at the Garland/Gaston/Grand ("3G") intersection. We would like to inform you of our support of the process (and subsequent result) surrounding the improvement to the 3G intersection. We believe that the public input process was fair, transparent, and that the result ("Option 2") is representative of the feedback provided by the public from those meetings. We further understand the following:

#### There were 4 public input meetings dating back to May 2016

- These meetings were advertised through direct mail campaigns to nearby residents, posted on social media, neighborhood association pages, and covered by the Lakewood Advocate
- We feel that adequate notice/coverage was pravided by the various groups involved

#### "Option 2" was selected by residents who took the time to go to the public input meetings beginning back in 2016

- 70% (14 of 20) of the tables chase same version of the "Reverse-T" intersection (8 tables chose Option 2, 3 tables chose Option 4, and 3 tables chose Option 5)
- 25% (5 of 20) of the tables voted for Option 1
- "Option 1" was among the 5 options presented the first time, but was not selected

#### Option 1 would increase the woit time at 3G by 3-4x over Option 2

 This will result in people cutting down side streets and overfilling neighborhood streets that were not intended to support the level of traffic

#### 70% of the morning traffic currently takes Gaston from Garland

 TxDOT has studied Option 1 and Option 2 and does not anticipate any additional traffic being driven onto Gaston from Garland as a result of Option 2 versus Option 1

# We support the decision that has been made by the public and TxDOT thraugh the public input process, which is "Option 2".

Please do not delay this much needed enhancement to the 3G intersection any further and continue the process that was selected by local residents during the public input meetings.

Thank you,

Email to TxDOT: Lani.Marshall@txdot.gov

From: Lani Marshall < Lani.Marshall@txdot.gov>
Sent: Tuesday, November 13, 2018 10:34 AM

To: Chris Austin

Cc: Christine Polito; Michelle Raglon; Joshua Geyer

Subject:RE: 3G Letter of Support (Individual)Attachments:3G Letter of Support (Individual).docx

Mr. Austin,

Thank you for taking the time and providing us with your comment. Please note that it will be included in the official project documentation.

Sincerely,

Lani Marshall



Lani Marshall, P.E., LEED AP Project Delivery Office/Schematics Development Supervisor (214)319-6585 (Direct)

From: Chris Austin

Sent: Tuesday, November 13, 2018 10:22 AM

To: Lani Marshall

Subject: 3G Letter of Support (Individual)

This email originated from outside of the organization. Do not click links or open attachments unless you recognize the sender and know the content is safe.

Dear Lani,

Please see the attached letter in support of 3G option 2. Will you provide a receipt confirmation of this email?

Thank you,

Chris Austin

Dear TxDOT,

My name is Chris Austin and I am a local resident impacted by the decisions made relating to the Gaston/Garland/Grand intersection. I am writing you today to let you know my opinion on the proposed changes at the Garland/Gaston/Grand ("3G") intersection. We would like to inform you of our support of the process (and subsequent result) surrounding the improvement to the 3G intersection. We believe that the public input process was fair, transparent, and that the result ("Option 2") is representative of the feedback provided by the public from those meetings. We further understand the following:

#### • There were 4 public input meetings dating back to May 2016

- o These meetings were advertised through direct mail campaigns to nearby residents, posted on social media, neighborhood association pages, and covered by the Lakewood Advocate
- We feel that adequate notice/coverage was provided by the various groups involved

# • "Option 2" was selected by residents who took the time to go to the public input meetings beginning back in 2016

- o 70% (14 of 20) of the tables chose some version of the "Reverse-T" intersection (8 tables chose Option 2, 3 tables chose Option 4, and 3 tables chose Option 5)
- o 25% (5 of 20) of the tables voted for Option 1
- o "Option 1" was among the 5 options presented the first time, but was not selected

#### Option 1 would increase the wait time at 3G by 3-4x over Option 2

• This will result in people cutting down side streets and overfilling neighborhood streets that were not intended to support the level of traffic

#### • 70% of the morning traffic currently takes Gaston from Garland

 TxDOT has studied Option 1 and Option 2 and does not anticipate any additional traffic being driven onto Gaston from Garland as a result of Option 2 versus Option 1

# We support the decision that has been made by the public and TxDOT through the public input process, which is "Option 2".

Please do not delay this much needed enhancement to the 3G intersection any further and continue the process that was selected by local residents during the public input meetings.

Thank	you,

Chris Austin

Email to TxDOT: Lani.Marshall@txdot.gov

From: Lani Marshall <Lani.Marshall@txdot.gov>
Sent: Tuesday, November 13, 2018 9:50 AM

To: Chris Black

**Cc:** Christine Polito; Michelle Raglon; Joshua Geyer

**Subject:** RE: Option 2

Attachments: Doc Nov 13, 2018, 0914.pdf

#### Mr. Black,

Thank you for taking the time and providing us with your comment. Please note that it will be included in the official project documentation.

Sincerely,

Lani Marshall



Lani Marshall, P.E., LEED AP Project Delivery Office/Schematics Development Supervisor (214)319-6585 (Direct)

From: Chris Black

Sent: Tuesday, November 13, 2018 9:16 AM

To: Lani Marshall Subject: Option 2

This email originated from outside of the organization. Do not click links or open attachments unless you recognize the sender and know the content is safe.

Sent from my iPhone

Dear TxDOT.

My name is Chris Black and I am a local resident impacted by the decisions made relating to the Gaston/Garland/Grand intersection. I am writing you today to let you know my opinion on the proposed changes at the Garland/Gaston/Grand ("3G") intersection. We would like to inform you of our support of the process (and subsequent result) surrounding the improvement to the 3G intersection. We believe that the public input process was fair, transparent, and that the result ("Option 2") is representative of the feedback provided by the public from those meetings. We further understand the following:

- There were 4 public input meetings dating back to May 2016
  - These meetings were advertised through direct mail campaigns to nearby residents, posted on social media, neighborhood association pages, and covered by the Lakewood Advocate
  - We feel that adequate notice/coverage was provided by the various groups involved
- "Option 2" was selected by residents who took the time to go to the public input meetings beginning back in 2016
  - o 70% (14 of 20) of the tables chose some version of the "Reverse-T" intersection (8 tables chose Option 2, 3 tables chose Option 4, and 3 tables chose Option 5)
  - 25% (5 of 20) of the tables voted for Option 1
  - o "Option 1" was among the 5 options presented the first time, but was not selected
- Option 1 would increase the wait time at 3G by 3-4x over Option 2
  - o This will result in people cutting down side streets and overfilling neighborhood streets that were not intended to support the level of traffic
- 70% of the morning traffic currently takes Gaston from Garland
  - o TxDOT has studied Optian 1 and Option 2 and does not anticipate any additional traffic being driven onto Gaston from Garland as a result of Option 2 versus Option 1

We support the decision that has been made by the public and TxDOT through the public input process, which is "Option 2".

Please do not delay this much needed enhancement to the 3G intersection any further and continue the process that was selected by local residents during the public input meetings.

Thank you,

Email to TxDOT: Lani.Marshall@txdot.gov

From: Lani Marshall <Lani.Marshall@txdot.gov>
Sent: Tuesday, November 13, 2018 3:26 PM

To: Chris Carr

**Cc:** Christine Polito; Michelle Raglon; Joshua Geyer

**Subject:** RE: State Highway (SH) 78 (Garland Road/East Grand Avenue)

Ms. Carr,

Thank you for taking the time and providing us with your comment. Please note that it will be included in the official project documentation.

Sincerely,

Lani Marshall



Lani Marshall, P.E., LEED AP Project Delivery Office/Schematics Development Supervisor (214)319-6585 (Direct)

From: Chris Carr

Sent: Tuesday, November 13, 2018 12:38 PM

To: Lani Marshall

Subject: State Highway (SH) 78 (Garland Road/East Grand Avenue)

This email originated from outside of the organization. Do not click links or open attachments unless you recognize the sender and know the content is safe.

Hi Ms. Marshall:

As a resident of Forest Hills, and someone who travels through this intersection about 10 times per week, I am writing to support Option 2. I looked at the plans for all options, reviewed the website of the group in opposition, and read Mark Clayton's letter on the issue. The current intersection is confusing, dangerous and ugly, and must be updated. It appears to me that the options have been carefully studied, publicly vetted, revised and re-presented for more public comment and debate. It appears that Option 2 is the best compromise for the intersection. I urge the DOT to move forward with it. I urge the DOT to avoid further delay or abandonment of this project.

Thanks.

Chris Carr San Benito Way

From: Lani Marshall <Lani.Marshall@txdot.gov>
Sent: Tuesday, November 13, 2018 10:27 AM

To:

Cc: Christine Polito; Michelle Raglon; Joshua Geyer

Subject: RE: Forest Hills Neighborhood - Support of Option 2 choice @ 3G intersection

Attachments: 3G\_Letter\_of\_Support - Option 2 - Forest Hills Neighborhood Association....docx; Forest

Hill Neighborhood Association Board - 3G Intersection - Support ....pdf

Mr. McCauley,

We have received tremendous amount of e-mails from residents these days. Thank you for taking the time to sending us these comments and letters of support. Our team will make sure they get incorporated into the project documentation. I look forward meeting you tonight if you plan to attend the hearing.

Sincerely,

Lani Marshall



Lani Marshall, P.E., LEED AP Project Delivery Office/Schematics Development Supervisor (214)319-6585 (Direct)

From:

Sent: Monday, November 12, 2018 8:49 PM

To: Lani Marshall

Cc:

Subject: Forest Hills Neighborhood - Support of Option 2 choice @ 3G intersection

This email originated from outside of the organization. Do not click links or open attachments unless you recognize the sender and know the content is safe.

#### Good Evening Lani,

I realize you're likely getting lots of email these days. Please take the signed letter attached here as support for Option 2 of the 3G Intersection design choices per the Forest Hills Neighborhood Association Board. I'm embedding the text of the letter below in case the attachments don't come thru.

Thank you for your help and effort on this.

Dear TxDOT,

My name is Chris McCauley and I am the President of the Forest Hills Neighborhood Association. We are authoring this note to communicate the support of our complete Forest Hills Board of Option 2 design for the SH 78/3G intersection. This support comes not just from the Board, but from the many neighbors and surrounding neighborhoods in our area who have reached out on this topic and are looking forward to the improvement in safety for pedestrians and cyclists, better traffic flow for all drivers that make this trek multiple times a day, and for the greater improvement and beautification of the area.

Additionally, we would like to inform you of our support of the process (and subsequent result) surrounding the improvement to the 3G intersection; we've had numerous residents and Board members attend each session. Moreover, we believe that the public input process was fair, transparent, and that the result ("Option 2") is representative of the feedback provided by the public from those meetings. We further understand the following:

- There were 4 public input meetings dating back to May 2016
  - These meetings were advertised through direct mail campaigns to nearby residents, posted on social media, neighborhood association pages, and covered by the Lakewood Advocate
  - We feel that adequate notice/coverage was provided by the various groups involved
- "Option 2" was selected by residents who took the time to go to the public input meetings beginning back in 2016
  - o 70% (14 of 20) of the tables chose some version of the "Reverse-T" intersection (8 tables chose Option 2, 3 tables chose Option 4, and 3 tables chose Option 5)
  - o 25% (5 of 20) of the tables voted for Option 1
  - o "Option 1" was among the 5 options presented the first time, but was not selected
- Option 1 would increase the wait time at 3G by 3-4x over Option 2
  - o This will result in people cutting down side streets and overfilling neighborhood streets that were not intended to support the level of traffic

- No driver currently using this intersection would choose to wait this time or use Option 1 and drive almost 2 miles further, wait thru 4-5 stop lights, and 15-20 extra minutes or more of traffic time to then endure Interstate-30 freeway traffic
- 70% of the morning traffic currently takes Gaston from Garland
  - TxDOT has studied Option 1 and Option 2 and does not anticipate any additional traffic being driven onto Gaston from Garland as a result of Option 2 versus Option 1
- Option 1 would impact the safety of residents in the Lakewood and C-streets neighborhood, no neighborhood deserves increased traffic on its streets
  - Drivers impacted by the Option 1 design will use Winstead to cross onto Gaston via Loving,
     Whiterock Road, Tokalon Dr, and perhaps even Lakewood Blvd as a conduit creating new strain on those residents and children
  - o An alternative path drivers will likely take would be up Casa Loma, Coronado, or La Vista Dr, again adding strain on those residents and children

# In conclusion, we support the decision that has been made by the public and TxDOT through the public input process, which is "Option 2".

Please do not delay this much needed enhancement to the 3G intersection any further and continue the process that was selected by local residents during the public input meetings.

Thank you,
Chris McCauley, President & Board Forest Hills Neighborhood Association
#EndTheStreakTX



#### Dear TxDQT,

My name is Chris McCauley and I am the President of the Forest Hills Neighborhood Association. We are authoring this note to communicate the support of our complete Forest Hills Board of Option 2 design for the SH 78/3G intersection. This support comes not just from the Board, but from the many neighbors and surrounding neighborhoods in our area who have reached out on this topic and are looking forward to the improvement in safety for pedestrians and cyclists, better traffic flow for all drivers that make this trek multiple times a day, and for the greater improvement and beautification of the area.

Additionally, we would like to inform you of our support of the process (and subsequent result) surrounding the improvement to the 3G intersection; we've had numerous residents and Board members attend each session. Moreover, we believe that the public input process was fair, transparent, and that the result ("Option 2") is representative of the feedback provided by the public from those meetings. We further understand the following:

#### There were 4 public input meetings dating back to May 2016

- These meetings were advertised through direct mail campaigns to nearby residents, posted on social media, neighborhood association pages, and covered by the Lakewood Advocate
- We feel that adequate notice/coverage was provided by the various groups involved

#### "Option 2" was selected by residents who took the time to go to the public input meetings beginning back in 2016

- 70% (14 of 20) of the tables chose some version of the "Reverse-T" intersection (8 tables chose Option 2, 3 tables chose Option 4, and 3 tables chose Option 5)
- o 25% (5 of 20) of the tables voted for Option 1
- "Optian 1" was among the 5 options presented the first time, but was not selected

#### Option 1 would increase the wait time at 3G by 3-4x aver Option 2

- This will result in people cutting down side streets and overfilling neighborhood streets that were not intended to support the level of traffic
- No driver currently using this intersection would choose to wait this time or use Option 1 and drive almost 2 miles further, wait thru 4-5 stop lights, and 15-20 extra minutes or more of traffic time ta then endure Interstate-30 freeway traffic

#### 70% of the morning traffic currently takes Gaston from Garland

 TxDOT has studied Option 1 and Option 2 and does not anticipate any additional traffic being driven onto Gaston from Garland as a result of Option 2 versus Option 1

Forest Hills Neighborhood Association, P.O. Box 180897, Dallas, TX 75218



- Option 1 would impact the safety of residents in the Lakewood and C-streets neighborhood, no neighborhood deserves increased traffic on its streets
  - Drivers impacted by the Option 1 design will use Winstead to cross onto Gaston via Loving, Whiterock Road, Tokalon Dr, and perhaps even Lakewood Blvd as a conduit creating new strain on those residents and children
  - An alternative path drivers will likely take would be up Casa Loma, Coronado, or La Vista Dr, again adding strain on those residents and children

# In conclusion, we support the decision that has been made by the public and TxDOT through the public input process, which is "Option 2".

Please do not delay this much needed enhancement to the 3G intersection any further and continue the process that was selected by local residents during the public input meetings.

Thank you,

Chris McCauley, President & Board

Forest Hills Neighborhood Association



#### Dear TxDOT,

My name is Chris McCauley and I am the President of the Forest Hills Neighborhood Association. We are authoring this note to communicate the support of our complete Forest Hills Board of Option 2 design for the SH 78/3G intersection. This support comes not just from the Board, but from the many neighbors and surrounding neighborhoods in our area who have reached out on this topic and are looking forward to the improvement in safety for pedestrians and cyclists, better traffic flow for all drivers that make this trek multiple times a day, and for the greater improvement and beautification of the area.

Additionally, we would like to inform you of our support of the process (and subsequent result) surrounding the improvement to the 3G intersection; we've had numerous residents and Board members attend each session. Moreover, we believe that the public input process was fair, transparent, and that the result ("Option 2") is representative of the feedback provided by the public from those meetings. We further understand the following:

#### • There were 4 public input meetings dating back to May 2016

- o These meetings were advertised through direct mail campaigns to nearby residents, posted on social media, neighborhood association pages, and covered by the Lakewood Advocate
- We feel that adequate notice/coverage was provided by the various groups involved

# • "Option 2" was selected by residents who took the time to go to the public input meetings beginning back in 2016

- o 70% (14 of 20) of the tables chose some version of the "Reverse-T" intersection (8 tables chose Option 2, 3 tables chose Option 4, and 3 tables chose Option 5)
- o 25% (5 of 20) of the tables voted for Option 1
- o "Option 1" was among the 5 options presented the first time, but was not selected

#### • Option 1 would increase the wait time at 3G by 3-4x over Option 2

- This will result in people cutting down side streets and overfilling neighborhood streets that were not intended to support the level of traffic
- No driver currently using this intersection would choose to wait this time or use Option 1 and drive almost 2 miles further, wait thru 4-5 stop lights, and 15-20 extra minutes or more of traffic time to then endure Interstate-30 freeway traffic

#### • 70% of the morning traffic currently takes Gaston from Garland

 TxDOT has studied Option 1 and Option 2 and does not anticipate any additional traffic being driven onto Gaston from Garland as a result of Option 2 versus Option 1



- Option 1 would impact the safety of residents in the Lakewood and C-streets neighborhood, no neighborhood deserves increased traffic on its streets
  - Drivers impacted by the Option 1 design will use Winstead to cross onto Gaston via Loving, Whiterock Road, Tokalon Dr, and perhaps even Lakewood Blvd as a conduit creating new strain on those residents and children
  - o An alternative path drivers will likely take would be up Casa Loma, Coronado, or La Vista Dr, again adding strain on those residents and children

# In conclusion, we support the decision that has been made by the public and TxDOT through the public input process, which is "Option 2".

Please do not delay this much needed enhancement to the 3G intersection any further and continue the process that was selected by local residents during the public input meetings.

Thank you,

Chris McCauley, President & Board

Forest Hills Neighborhood Association

From: Lani Marshall < Lani.Marshall@txdot.gov>
Sent: Tuesday, November 13, 2018 9:55 AM

To: Chuck Hammonds

Cc:Christine Polito; Michelle Raglon; Joshua GeyerSubject:RE: Gaston/Garland - in favor of Option 2Attachments:Gaston-Garland - in favor of Option 2.pdf

Mr. Hammonds,

Thank you for taking the time and providing us with your comment. Please note that it will be included in the official project documentation.

Sincerely,

Lani Marshall



Lani Marshall, P.E., LEED AP Project Delivery Office/Schematics Development Supervisor (214)319-6585 (Direct)

From: Chuck Hammonds

Sent: Tuesday, November 13, 2018 8:46 AM

To: Lani Marshall

Subject: Fwd: Gaston/Garland - in favor of Option 2

This email originated from outside of the organization. Do not click links or open attachments unless you recognize the sender and know the content is safe.

Lani,

Thanks for taking my email in regards to the differing Options at the Gaston/Garland intersection. Please accept this letter as my support for Option 2.

Thanks,

Charles Hammonds neighbor and resident impacted by this intersection

Dear TxDOT,
My name is Charles Hammer and I am a local resident impacted by the decisions made relating to the Gaston/Garland/Grand intersection. I am writing you today to let you know my opinion on the proposed changes at the Garland/Gaston/Grand ("3G") intersection. We would like to inform you of our support of the process (and subsequent result) surrounding the improvement to the 3G intersection. We believe that the public input process was fair, transparent, and that the result ("Option 2") is representative of the feedback provided by the public from those meetings. We further understand the following:

- There were 4 public input meetings dating back to May 2016
  - These meetings were advertised through direct mail campaigns to nearby residents, posted on social media, neighborhood association pages, and covered by the Lakewood Advocate
  - We feel that adequate notice/coverage was provided by the various groups involved
- "Option 2" was selected by residents who took the time to go to the public input meetings beginning back in 2016
  - 70% (14 of 20) of the tables chose some version of the "Reverse-T" intersection (8 tables chose Option 2, 3 tables chose Option 4, and 3 tables chose Option 5)
  - o 25% (5 of 20) of the tables voted for Option 1
  - "Option 1" was among the 5 options presented the first time, but was not selected
- Option 1 would increase the wait time at 3G by 3-4x over Option 2
  - This will result in people cutting down side streets and overfilling neighborhood streets that were not intended to support the level of traffic
- 70% of the morning traffic currently takes Gaston from Garland
  - TxDOT has studied Option 1 and Option 2 and does not anticipate any additional traffic being driven onto Gaston from Garland as a result of Option 2 versus Option 1

We support the decision that has been made by the public and TxDOT through the public input process, which is "Option 2".

Please do not delay this much needed enhancement to the 3G intersection any further and continue the process that was selected by local residents during the public input meetings.

From: Lani Marshall <Lani.Marshall@txdot.gov>
Sent: Tuesday, November 13, 2018 3:02 PM

To: Clay Kennedy

**Cc:** Christine Polito; Michelle Raglon; Joshua Geyer

Subject:RE: 3G intersectionAttachments:3G intersection.pdf

Mr. Kennedy,

Thank you for taking the time and providing us with your comment. Please note that it will be included in the official project documentation.

Sincerely,

Lani Marshall



Lani Marshall, P.E., LEED AP Project Delivery Office/Schematics Development Supervisor (214)319-6585 (Direct)

From: Clay Kennedy

Sent: Tuesday, November 13, 2018 2:23 PM

To: Lani Marshall

Subject: 3G intersection

This email originated from outside of the organization. Do not click links or open attachments unless you recognize the sender and know the content is safe.

Clay Kennedy Clayton Kennedy Construction

# Garland/Gaston/East Grand Intersection Option 2

Dear TxDOT,

My name is Corrow Krous and I am a local resident impacted by the decisions made relating to the Gaston/Garland/Grand intersection. I am writing you today to let you know my opinion on the proposed changes at the Garland/Gaston/Grand ("3G") intersection. We would like to inform you of our support of the process (and subsequent result) surrounding the improvement to the 3G intersection. We believe that the public input process was fair, transparent, and that the result ("Option 2") is representative of the feedback provided by the public from those meetings. We further understand the following:

#### There were 4 public input meetings dating back to May 2016

- These meetings were advertised through direct mail campaigns to nearby residents, posted on social media, neighborhood association pages, and covered by the Lakewood Advocate
- We feel that adequate notice/coverage was provided by the various groups involved

# •"Option 2" was selected by residents who took the time to go to the public input meetings beginning back in 2016

- •70% (14 of 20) of the tables chose some version of the "Reverse-T" intersection (8 tables chose Option 2, 3 tables chose Option 4, and 3 tables chose Option 5)
- •25% (5 of 20) of the tables voted for Option 1
- "Option 1" was among the 5 options presented the first time, but was not selected

#### Option 1 would increase the wait time at 3G by 3-4x over Option 2

• This will result in people cutting down side streets and overfilling neighborhood streets that were not intended to support the level of traffic

#### • 70% of the morning traffic currently drives to Gaston from Garland

• TxDOT has studied Option 1 and Option 2 and does not anticipate any additional traffic being driven onto Gaston from Garland as a result of Option 2 versus Option 1

We support the decision that has been made by the public and TxDOT through the public input process, which is "Option 2". Please do not delay this much needed enhancement to the 3G intersection any further and continue the process that was selected by local residents during the public input meetings.

Thank fou,

Name

Email to TxDOT: Lani.Marshall@txdot.gov

From: Lani Marshall <Lani.Marshall@txdot.gov>
Sent: Tuesday, November 13, 2018 3:18 PM

To: Clayton Killam

**Cc:** Christine Polito; Michelle Raglon; Joshua Geyer **Subject:** RE: Gaston/Garland/Grand Intersection: Option2

Attachments: 20181113\_JkillamOption2.pdf; 20181113\_CKillamOption2.pdf

Mr. & Mrs. Killam,

Thank you for taking the time and providing us with your comment. Please note that it will be included in the official project documentation.

Sincerely,

Lani Marshall



Lani Marshall, P.E., LEED AP Project Delivery Office/Schematics Development Supervisor (214)319-6585 (Direct)

From: Clayton Killam

Sent: Tuesday, November 13, 2018 1:43 PM

To: Lani Marshall

Subject: Gaston/Garland/Grand Intersection: Option2

This email originated from outside of the organization. Do not click links or open attachments unless you recognize the sender and know the content is safe.

Please see attached in support of Option 2 for the Gaston/Garland/Grand Intersection. We live in the Hollywood neighborhood just off East Grand. Our street already gets a lot of traffic cutting through to Lakewood and we don't want to add more traffic.

Thank you. Clayton and Jill Killam

Dear TxDOT,

My name is Clayton Killam and I am a local resident impacted by the decisions made relating to the Gaston/Garland/Grand intersection. I am writing you today to let you know my opinion on the proposed changes at the Garland/Gaston/Grand ("3G") intersection. We would like to inform you of our support of the process (and subsequent result) surrounding the improvement to the 3G intersection. We believe that the public input process was fair, transparent, and that the result ("Option 2") is representative of the feedback provided by the public from those meetings. We further understand the following:

#### There were 4 public input meetings dating back to May 2016

- These meetings were odvertised through direct mail campaigns to nearby residents, posted on social media, neighborhood associotion pages, and covered by the Lakewood Advocate
- We feel that adequate notice/coverage was provided by the various groups involved

#### "Option 2" was selected by residents who took the time to go to the public input meetings beginning back in 2016

- 70% (14 of 20) of the tobles chose some version of the "Reverse-T" intersection (8 tables chose Option 2, 3 tables chose Option 4, and 3 tables chose Option 5)
- o 25% (5 of 20) of the tables voted for Option 1
- "Option 1" was among the 5 options presented the first time, but was not selected

#### Option 1 would increase the wait time at 3G by 3-4x over Option 2

 This will result in people cutting down side streets and overfilling neighborhood streets that were not intended to support the level of traffic

#### 70% of the morning traffic currently takes Gaston from Garland

 TxDOT has studied Option 1 and Option 2 and does not anticipote any additional traffic being driven onto Gaston from Garland as a result of Option 2 versus Option 1

# We support the decision that has been made by the public and TxDOT through the public input process, which is "Option 2".

Please do not delay this much needed enhancement to the 3G intersection any further and continue the process that was selected by local residents during the public input meetings.

Thank you,

Clayton Killam

Email to TxDOT: Lani.Marshall@txdot.gov

Dear TxDOT,

My name is Jill Killam and I am a local resident impacted by the decisions made relating to the Gaston/Garland/Grand intersection. I am writing you today to let you know my opinion on the proposed changes at the Garland/Gaston/Grand ("3G") intersection. We would like to inform you of our support of the process (and subsequent result) surrounding the improvement to the 3G intersection. We believe that the public input process was fair, transparent, and that the result ("Option 2") is representative of the feedback provided by the public from those meetings. We further understand the following:

#### There were 4 public input meetings dating back to May 2016

- These meetings were advertised through direct mail campaigns to nearby residents, posted on social media, neighborhood association pages, and covered by the Lakewood Advocate
- We feel that adequate notice/coverage was provided by the various groups involved

#### "Option 2" was selected by residents who took the time to go to the public input meetings beginning back in 2016

- 70% (14 of 20) of the tables chose some version of the "Reverse-T" intersection (8 tables chose Option 2, 3 tables chose Option 4, and 3 tables chose Option 5)
- o 25% (5 of 20) of the tables voted for Option 1

11 Killam

"Option 1" was among the 5 options presented the first time, but was not selected

#### Option 1 would increase the wait time at 3G by 3-4x over Option 2

 This will result in people cutting down side streets and overfilling neighborhood streets that were not intended to support the level of traffic

#### 70% of the morning traffic currently takes Gaston from Garland

 TxDOT hos studied Option 1 and Option 2 and does not anticipate any additional traffic being driven onto Gaston from Garland as a result of Option 2 versus Option 1

# We support the decision that has been made by the public and TxDOT through the public input process, which is "Option 2".

Please do not delay this much needed enhancement to the 3G intersection any further and continue the process that was selected by local residents during the public input meetings.

Thank you,

Jill Killam

Email to TxDOT: Lani.Marshall@txdot.gov

From: Lani Marshall <Lani.Marshall@txdot.gov>
Sent: Tuesday, November 13, 2018 9:53 AM

To: David Goad

**Cc:** Christine Polito; Michelle Raglon; Joshua Geyer

**Subject:** RE: Option 2 for the TXDOT 3G **Attachments:** Option 2 TXDOT 3G.PDF

Mr. Goad,

Thank you for taking the time and providing us with your comment. Please note that it will be included in the official project documentation.

Sincerely,

Lani Marshall



Lani Marshall, P.E., LEED AP Project Delivery Office/Schematics Development Supervisor (214)319-6585 (Direct)

From: David Goad

Sent: Tuesday, November 13, 2018 8:53 AM

To: Lani Marshall

Subject: Option 2 for the TXDOT 3G

This email originated from outside of the organization. Do not click links or open attachments unless you recognize the sender and know the content is safe.

See attached.



Dear TxDOT,

My name is \_\_\_\_\_\_\_\_ and I am a local resident impacted by the decisions made relating to the Gaston/Garland/Grand intersection. I am writing you today to let you know my opinion on the proposed changes at the Garland/Gaston/Grand ("3G") intersection. We would like to inform you of our support of the process (and subsequent result) surrounding the improvement to the 3G intersection. We believe that the public input process was fair, transparent, and that the result ("Option 2") is representative of the feedback provided by the public from those meetings. We further understand the following:

#### There were 4 public input meetings dating back to May 2016

- These meetings were advertised through direct mail campaigns to nearby residents, posted on social media, neighborhood association pages, and covered by the Lakewood Advocate
- We feel that adequate notice/coverage was provided by the various groups involved

#### "Option 2" was selected by residents who took the time to go to the public input meetings beginning back in 2016

- 70% (14 of 20) of the tables chose some version of the "Reverse-T" intersection (8 tables chose Option 2, 3 tables chose Option 4, and 3 tables chose Option 5)
- o 25% (5 of 20) of the tables voted for Option 1
- "Option 1" was among the 5 options presented the first time, but was not selected

#### Option 1 would increase the wait time at 3G by 3-4x over Option 2

 This will result in people cutting down side streets and overfilling neighborhood streets that were not intended to support the level of traffic

#### 70% of the morning traffic currently takes Gaston from Garland

 TxDOT has studied Option 1 and Option 2 and does not anticipate any additional traffic being driven onto Gaston from Garland as a result of Option 2 versus Option 1

# We support the decision that has been made by the public and TxDOT through the public input process, which is "Option 2".

Please do not delay this much needed enhancement to the 3G intersection any further and continue the process that was selected by local residents during the public input meetings.

Thank you,

Email to TxDOT: Lani.Marshall@txdot.gov

From: Lani Marshall <Lani.Marshall@txdot.gov>
Sent: Tuesday, November 13, 2018 9:35 AM

To: David Hille

Cc: David Hille; Michelle Raglon; Christine Polito; Joshua Geyer

**Subject:** RE: Gaston/garland intersection

Mr. Hille,

Thank you for taking the time and providing us with your comment. Please note that it will be included in the official project documentation.

Sincerely,

Lani Marshall

Lani Marshall, P.E., LEED AP Project Delivery Office/Schematics Development Supervisor (214)319-6585 (Direct)

----Original Message-----

From: David Hille

Sent: Tuesday, November 13, 2018 9:31 AM

To: Lani Marshall Cc: David Hille

Subject: Gaston/garland intersection

This email originated from outside of the organization. Do not click links or open attachments unless you recognize the sender and know the content is safe.

I live in forest hills and strongly favor option 2.

Best Regards,

David

David Hille DVM

VCA Park Cities Animal Hospital



https://urldefense.proofpoint.com/v2/url?u=http-

3A Parkcitiesanimalhospital.com&d=DwIFAg&c=euGZstcaTDIlvimEN8b7jXrwqOf-v5A CdpgnVfiiMM&r=b0-

Wwo3M8yvw1djstz2Wtg&m=684uGGbz0lPSQkKxxj-y6hTlcNZDFhNY3laesYI\_ZYM&s=8wzzX2QzFhrP2k5MGNdZr\_I71hreHo9ZRh5eQFy784s&e=

 $[A\ Texas\ Department\ of\ Transportation\ (TxDOT)\ message] < https://urldefense.proofpoint.com/v2/url?u=https-3A\__www.txdot.gov_inside-2Dtxdot_media-2Dcenter_featured.html&d=DwIFAg&c=euGZstcaTDllvimEN8b7jXrwqOf-v5A_CdpgnVfiiMM&r=b0-Wwo3M8yvw1djstz2Wtg&m=684uGGbz0IPSQkKxxj-y6hTlcNZDFhNY3IaesYI_ZYM&s=fT3V8AShJgk-SLvZOt64RluSSy24CVzOqpM-HC5KaTE&e=>$ 

From: Lani Marshall < Lani.Marshall@txdot.gov>
Sent: Tuesday, November 13, 2018 10:21 AM

**To:** McLean, David P.

Cc:Christine Polito; Michelle Raglon; Joshua GeyerSubject:RE: 3G Letter of Support (Individual)-AnnotatedAttachments:3G Letter of Support (Individual)-Annotated.pdf

Mr. McLean,

Thank you for taking the time and providing us with your comment. Please note that it will be included in the official project documentation.

Sincerely,

Lani Marshall



Lani Marshall, P.E., LEED AP Project Delivery Office/Schematics Development Supervisor (214)319-6585 (Direct)

From: McLean, David P.

Sent: Monday, November 12, 2018 9:21 PM

To: Lani Marshall

Subject: 3G Letter of Support (Individual)-Annotated

This email originated from outside of the organization. Do not click links or open attachments unless you recognize the sender and know the content is safe.

Marked up using iAnnotate PDF on my iPad

This e-mail from McGuireWoods may contain confidential or privileged information. If you are not the intended recipient, please advise by return e-mail and delete immediately without reading or forwarding to others.

Dear TxDOT,

My name is DAVID MoleAN and I am a local resident impacted by the decisions made relating to the Gaston/Garland/Grand intersection. I am writing you today to let you know my opinion on the proposed changes at the Garland/Gaston/Grand ("3G") intersection. We would like to inform you of our support of the process (and subsequent result) surrounding the improvement to the 3G intersection. We believe that the public input process was fair, transparent, and that the result ("Option 2") is representative of the feedback provided by the public from those meetings. We further understand the following:

- There were 4 public input meetings dating back to May 2016
  - These meetings were advertised through direct mail campaigns to nearby residents, posted on social media, neighborhood association pages, and covered by the Lakewood Advocate
  - o We feel that adequate notice/coverage was provided by the various groups involved
- "Option 2" was selected by residents who took the time to go to the public input meetings beginning back in 2016
  - o 70% (14 of 20) of the tables chose some version of the "Reverse-T" intersection (8 tables chose Option 2, 3 tables chose Option 4, and 3 tables chose Option 5)
  - o 25% (5 of 20) of the tables voted for Option 1
  - "Option 1" was among the 5 options presented the first time, but was not selected
- Option 1 would increase the wait time at 3G by 3-4x over Option 2
  - o This will result in people cutting down side streets and overfilling neighborhood streets that were not intended to support the level of traffic
- 70% of the morning traffic currently takes Gaston from Garland
  - TxDOT has studied Option 1 and Option 2 and does not anticipate any additional traffic being driven onto Gaston from Garland as a result of Option 2 versus Option 1

We support the decision that has been made by the public and TxDOT through the public input process, which is "Option 2".

Please do not delay this much needed enhancement to the 3G intersection any further and continue the process that was selected by local residents during the public input meetings.

Thank you,

Email to TxDOT: Lani.Marshall@txdot.gov

In wil P.M.Z

From: Lani Marshall <Lani.Marshall@txdot.gov>
Sent: Tuesday, November 13, 2018 2:04 PM

To:

**Cc:** Michelle Raglon; Christine Polito; Joshua Geyer

**Subject:** RE: Emailing: Image (72).jpg/ Option 2

**Attachments:** Emailing Image (71).jpg Option 2; Emailing Image (72).jpg Option 2

Mr. & Mrs. Maher,

Thank you for taking the time and providing us with your comments. Please note that it will be included in the official project documentation.

Sincerely,

Lani Marshall

Lani Marshall, P.E., LEED AP Project Delivery Office/Schematics Development Supervisor (214)319-6585 (Direct)

----Original Message-----

From:

Sent: Tuesday, November 13, 2018 1:47 PM

To: Lani Marshall

Subject: Emailing: Image (72).jpg/ Option 2

This email originated from outside of the organization. Do not click links or open attachments unless you recognize the sender and know the content is safe.

 $[A\ Texas\ Department\ of\ Transportation\ (TxDOT)\ message] < https://urldefense.proofpoint.com/v2/url?u=https-3A\__www.txdot.gov_inside-2Dtxdot_media-2Dcenter_featured.html&d=DwlFAg&c=euGZstcaTDllvimEN8b7jXrwqOf-v5A\_CdpgnVfiiMM&r=b0-Wwo3M8yvw1djstz2Wtg&m=WK2oNez3iC-v5A\_CdpgnVfiiMM&r=b0-Wwo3M8yvw1djstz2Wtg&m=WM2oNez3iC-v5A\_CdpgnVfiiMM&r=b0-Wwo3M8yvw1djstz2Wtg&m=WM2oNez3iC-v5A\_CdpgnVfiiMM&r=b0-Wwo3M8yvw1djstz2Wtg&m=WM2oNez3iC-v5A\_CdpgnVfiiMM&r=b0-Wwo3M8yvw1djstz2Wtg&m=WM2oNez3iC-v5A\_CdpgnVfiiMM&r=b0-Wwo3M8yvw1djstz2Wtg&m=WM2oNez3iC-v5A\_CdpgnVfiiMM&r=b0-Wwo3M8yvw1djstz2Wtg&m=WM2oNez3iC-v5A\_CdpgnVfiiMM&r=b0-Wwo3M8yvw1djstz2Wtg&m=WM2oNez3iC-v5A\_CdpgnVfiiMM&r=b0-Wwo3M8yvw1djstz2Wtg&m=WM2oNez3iC-v5A\_CdpgnVfiiMM&r=b0-Wwo3M8yvw1djstz2Wtg&m=WM2oNez3iC-v5A\_CdpgnVfiiMM&r=b0-Wwo3M8yvw1djstz2Wtg&m=WM2oNez3iCdpgnVfiiMM&r=b0-WW2oNez3iCdpgnWfiiMM&r=b0-WW2oNez3iCdpgnWfiiMM&r=b0-WW2oNez3iCdpgnWfiiMM&r=b0-WW2oNez3iCdpgnWfiiMM&r=b0-WW2oNez3iCdpgnWfiiMM&r=b0-WW2oNez3iCdp$ 

FxzvBJDmE2BnCHTSgY8fGkUSHeo2mE9c&s= MBlp6qkU2BZl6uKQ6ltwg 3-gq03L78uxHXEcirFPI&e=>

#### Dear TxDOT,

My name is him with and I am a local resident impacted by the decisions made relating to the Gaston/Garland/Grand intersection. I am writing you today to let you know my opinion on the proposed changes at the Garland/Gaston/Grand ("3G") intersection. We would like to inform you of our support of the process (and subsequent result) surrounding the improvement to the 3G intersection. We believe that the public input process was fair, transparent, and that the result ("Option 2") is representative of the feedback provided by the public from those meetings. We further understand the following:

#### There were 4 public input meetings dating back to May 2016

- These meetings were advertised through direct mail campaigns to nearby residents, posted on social media, neighborhood association pages, and covered by the Lakewood Advocate
- We feel that adequate notice/caverage was provided by the various groups involved

# \* "Option 2" was selected by residents who took the time to go to the public input meetings beginning back in 2016

- 70% (14 of 20) of the tables chose some version of the "Reverse-T" intersection (8 tables chose Option 2, 3 tables chose Option 4, and 3 tables chose Option 5)
- 25% (5 of 20) of the tables voted for Option 1
- "Option 1" was among the 5 options presented the first time, but was not selected

#### \*Option 1 would increase the wait time at 3G by 3-4x over Option 2

 This will result in people cutting down side streets and overfilling neighborhood streets that were not intended to support the level of traffic

#### \*70% of the morning traffic currently takes Gaston from Garland

 TxDOT has studied Option 1 and Option 2 and does not anticipate any additional traffic being driven onto Gaston from Garland as a result of Option 2 versus Option 1

# We support the decision that has been made by the public and TxDOT through the public input process, which is "Option 2".

Please do not delay this much needed enhancement to the 3G intersection any further and continue the process that was selected by local residents during the public input meetings.

Thank you,

Email to TxDOT: Lani.Marshall@txdot.gov

#### Dear TxDOT,

My name is Denois MAHER and I am a local resident impacted by the decisions made relating to the Gaston/Garland/Grand intersection. I am writing you today to let you know my opinion on the proposed changes at the Garland/Gaston/Grand ("3G") intersection. We would like to inform you of our support of the process (and subsequent result) surrounding the improvement to the 3G intersection. We believe that the public input process was fair, transparent, and that the result ("Option 2") is representative of the feedback provided by the public from those meetings. We further understand the following:

#### \*There were 4 public input meetings dating back to May 2016

- These meetings were advertised through direct mail campaigns to nearby residents, posted on social media, neighborhood association pages, and covered by the Lakewood Advocate
- We feel that adequate notice/coverage was provided by the various groups involved

# \* "Option 2" was selected by residents who took the time to go to the public input meetings beginning back in 2016

- 70% (14 of 20) of the tables chose some version of the "Reverse-T" intersection (8 tables chose Option 2, 3 tables chase Option 4, and 3 tables chose Option 5)
- 25% (5 of 20) of the tables voted for Option 1
- "Option 1" was among the 5 options presented the first time, but was not selected

### \*Option 1 would increase the wait time at 3G by 3-4x over Optian 2

 This will result in peaple cutting down side streets and overfilling neighborhood streets that were not intended to support the level of traffic

#### \*70% of the morning traffic currently takes Gaston from Garland

 TxDOT has studied Option 1 and Option 2 and does not anticipate any additional traffic being driven onto Gaston from Garland as a result of Option 2 versus Option 1

# We support the decision that has been made by the public and TxDOT through the public input process, which is "Option 2".

Please do not delay this much needed enhancement to the 3G intersection any further and continue the process that was selected by local residents during the public input meetings.

Email to TxDOT: Lani.Marshall@txdot.gov

Thank you

From: Lani Marshall <Lani.Marshall@txdot.gov>
Sent: Tuesday, November 13, 2018 10:09 AM

To: Dennis Reed

**Cc:** Christine Polito; Michelle Raglon; Joshua Geyer

Subject:RE: 3G Garland/Gaston/GrandAttachments:3G\_Letter\_of\_Support\_Option 2.pdf

Mr. Reed,

Thank you for taking the time and providing us with your comment. Please note that it will be included in the official project documentation.

Sincerely,

Lani Marshall



Lani Marshall, P.E., LEED AP Project Delivery Office/Schematics Development Supervisor (214)319-6585 (Direct)

From: Dennis Reed

Sent: Tuesday, November 13, 2018 7:36 AM

To: Lani Marshall

Subject: 3G Garland/Gaston/Grand

This email originated from outside of the organization. Do not click links or open attachments unless you recognize the sender and know the content is safe.

Please see attached letter in support of Option 2.

Dennis Reed CPA

Burds Reed & Mercer. P.C.

RULES CONTAINED IN CIRCULAR 230 WHICH GOVERN OUR PRACTICE BEFORE THE INTERNAL REVENUE SERVICE REQUIRE THAT WE ADVISE YOU THAT ANY TAX ADVICE IN THIS COMMUNICATION (AND ANY ATTACHMENTS) (i) IS INTENDED ONLY FOR THE ADDRESSEE, AND (ii) IS NOT WRITTEN WITH THE INTENT THAT IT BE USED, AND IN FACT IT CANNOT BE USED, TO AVOID PENALTIES IMPOSED UNDER THE INTERNAL REVENUE CODE OR TO PROMOTE, MARKET, OR RECOMMEND TO ANOTHER PERSON ANY TAX-RELATED CONCEPT.

THIS COMMUNICATION AND ANY ATTACHMENTS ARE PRIVILEGED AND CONFIDENTIAL. ANY UNAUTHORIZED RECEIPT, USE, OR DISSEMINATION IS STRICTLY PROHIBITED. IF YOU HAVE RECEIVED THIS COMMUNICATION IN ERROR, PLEASE NOTIFY THE SENDER IMMEDIATELY BY RETURN EMAIL, AND DELETE THIS COMMUNICATION FROM ALL AFFECTED DATABASES. THANK YOU FOR YOUR COOPERATION.

A Texas Department of Transportation (TxDOT) message

#EndTheStreakTX

-	-	-	_
Dear	1 37	1 3 7 1	
Deal	1.8	-	
			- 7

My name is \_Dennis Reed\_\_\_\_\_\_ and I am a local resident impacted by the decisions made relating to the Gaston/Garland/Grand intersection. I am writing you today to let you know my opinion on the proposed changes at the Garland/Gaston/Grand ("3G") intersection. We would like to inform you of our support of the process (and subsequent result) surrounding the improvement to the 3G intersection. We believe that the public input process was fair, transparent, and that the result ("Option 2") is representative of the feedback provided by the public from those meetings. We further understand the following:

- There were 4 public input meetings dating back to May 2016
  - These meetings were advertised through direct mail campaigns to nearby residents, posted an social media, neighborhood associotion pages, and covered by the Lakewood Advocate
  - We feel that adequate notice/coverage was provided by the various groups involved
- "Option 2" was selected by residents who took the time to go to the public input meetings beginning back in 2016
  - 70% (14 of 20) of the tables chose some version of the "Reverse-T" intersection (8 tables chose Option 2, 3 tables chose Option 4, and 3 tables chose Option 5)
  - 25% (5 of 20) of the tables voted for Option 1
  - o "Option 1" was among the 5 options presented the first time, but was not selected
- Option 1 would increase the wait time at 3G by 3-4x over Option 2
  - This will result in people cutting down side streets and overfilling neighborhood streets that were not intended to support the level of traffic
- 70% of the morning traffic currently takes Gaston from Garland
  - TxDOT has studied Option 1 and Option 2 and does not anticipate any additional traffic being driven onto Gaston from Garland as a result of Option 2 versus Option 1

We support the decision that has been made by the public and TxDOT through the public input process, which is "Option 2".

Please do not delay this much needed enhancement to the 3G intersection any further and continue the process that was selected by local residents during the public input meetings.

Thank you,

Email to TxDOT: Lani.Marshall@txdot.gov

From: Lani Marshall < Lani.Marshall@txdot.gov>
Sent: Tuesday, November 13, 2018 3:15 PM

To: Denny Hunt

**Cc:** Christine Polito; Michelle Raglon; Joshua Geyer

**Subject:** RE: We are for the Option 2 **Attachments:** Gaston429.jpg; Gaston 2430.jpg

Mr. & Mrs. Hunt,

Thank you for taking the time and providing us with your comments. Please note that it will be included in the official project documentation.

Sincerely,

Lani Marshall



Lani Marshall, P.E., LEED AP Project Delivery Office/Schematics Development Supervisor (214)319-6585 (Direct)

From: Denny Hunt

November 13, 2018 2:08 PM

To: Lani Marshall

Subject: We are for the Option 2

This email originated from outside of the organization. Do not click links or open attachments unless you recognize the sender and know the content is safe.

My wife and I are not able to make the meeting tonight at the Arboretum but want to express our support of the Option 2.

Thanks,

Denny & Lori Hunt

Dear TxDOT,

My name is \_Denny Hunt \_\_\_\_\_ and I am a local resident impacted by the decisions made relating to the Gaston/Garland/Grand intersection. I am writing you today to let you know my opinion on the proposed changes at the Garland/Gaston/Grand ("3G") intersection. We would like to inform you of our support of the process (and subsequent result) surrounding the improvement to the 3G intersection. We believe that the public input process was fair, transparent, and that the result ("Option 2") is representative of the feedback provided by the public from those meetings. We further understand the following:

- There were 4 public input meetings dating back to May 2016
  - o These meetings were advertised through direct mall campaigns to nearby residents, posted on social media, neighborhood association pages, and covered by the Lakewood Advocate
  - o We feel that adequate notice/coverage was provided by the various groups involved
- "Option 2" was selected by residents who took the time to go to the public input meetings beginning back in 2016
  - o 70% (14 of 20) of the tables chose some version of the "Reverse-T" intersection (8 tables chose Option 2, 3 tables chose Option 4, and 3 tobles chose Option 5)
  - o 25% (5 of 20) of the tables yoted for Option 1
  - "Option 1" was among the 5 options presented the first time, but was not selected
- Option 1 would increase the wait time at 3G by 3-4x over Option 2
  - This will result in people cutting down side streets and overfilling neighborhood streets that were not intended to support the level of traffic
- 70% of the morning traffic currently takes Gaston from Garland
  - TxDOT has studied Option 1 and Option 2 and does not anticipate any additional troffic being driven onto Gaston from Garland as a result of Option 2 versus Option 1

We support the decision that has been made by the public and TxDOT through the public input process, which is "Option 2".

Please do not delay this much needed enhancement to the 3G intersection any further and continue the process that was selected by local residents during the public input meetings.

Thank you,

Email to TxDOT: Lani.Marshall@txdot.gov

Dear TxDOT,

My name is \_Lori Hunt \_\_\_\_\_ and I am a local resident impacted by the decisions made relating to the Gaston/Garland/Grand intersection. I am writing you today to let you know my opinion on the proposed changes at the Garland/Gaston/Grand ("3G") intersection. We would like to inform you of our support of the process (and subsequent result) surrounding the improvement to the 3G intersection. We believe that the public input process was fair, transparent, and that the result ("Option 2") is representative of the feedback provided by the public from those meetings. We further understand the following:

- There were 4 public input meetings dating back to May 2016
  - These meetings were advertised through direct mail campaigns to nearby residents, posted on social media, neighborhood association pages, and covered by the Lakewood Advocate
  - We feel that adequate notice/coverage was provided by the various groups involved
- "Option 2" was selected by residents who took the time to go to the public input meetings beginning back in 2016
  - 70% (14 of 20) of the tables chose same version of the "Reverse-T" intersection (8 tables chose Option 2, 3 tables chose Option 4, and 3 tables chose Option 5)
  - o 25% (5 of 20) of the tables voted for Option 1
  - "Option 1" was among the 5 options presented the first time, but was not selected
- Option 1 would increase the wait time at 3G by 3-4x over Option 2
  - This will result in people cutting down side streets and overfilling neighborhood streets that were not intended to support the level of troffic
- 70% of the morning traffic currently takes Gaston from Garland
  - TxDOT has studied Option 1 and Option 2 and does not anticipate any additional traffic being driven onto Gaston fram Garland as a result of Option 2 versus Option 1

We support the decision that has been made by the public and TxDOT through the public input process, which is "Option 2".

Please do not delay this much needed enhancement to the 3G intersection any further and continue the process that was selected by local residents during the public input meetings.

Thank you,

Email to TxDOT: Lani.Marshall@txdot.gov

From: Lani Marshall <Lani.Marshall@txdot.gov>
Sent: Tuesday, November 13, 2018 10:23 AM

To: Diana

**Cc:** Christine Polito; Michelle Raglon; Joshua Geyer

**Subject:** RE: Option #2 Forms

**Attachments:** Option #2.pdf

Ms. Cox,

Thank you for taking the time and providing us with your comment. Please note that it will be included in the official project documentation.

Sincerely,

Lani Marshall



Lani Marshall, P.E., LEED AP Project Delivery Office/Schematics Development Supervisor (214)319-6585 (Direct)

From: Diana

Sent: Monday, November 12, 2018 8:58 PM

To: Lani Marshall

Subject: Option #2 Forms

This email originated from outside of the organization. Do not click links or open attachments unless you recognize the sender and know the content is safe.

Please find attached the Gaston/Garland/Grand Intersection; Option 2 forms.

Dear TxDOT,

My name is \( \) \( \) \( \) \( \) and I am a local resident impacted by the decisions made relating to the Gaston/Garland/Grand intersection. I am writing you today to let you know my opinion on the proposed changes at the Garland/Gaston/Grand ("3G") intersection. We would like to inform you of our support of the process (and subsequent result) surrounding the improvement to the 3G intersection. We believe that the public input process was fair, transparent, and that the result ("Option 2") is representative of the feedback provided by the public from those meetings. We further understand the following:

- There were 4 public input meetings dating back to May 2016
  - These meetings were advertised through direct mail campaigns to nearby residents, posted on sacial media, neighborhaod association pages, and covered by the Lakewood Advocate
  - We feel that adequate notice/coverage was provided by the various groups involved
- "Option 2" was selected by residents who took the time to go to the public input meetings beginning back in 2016
  - 70% (14 of 20) of the tables chose some version of the "Reverse-T" intersection (8 tables chose Option 2, 3 tables chose Option 4, and 3 tables chose Option 5)
  - o 25% (5 of 20) of the tables voted for Option 1
  - "Option 1" was among the 5 options presented the first time, but was not selected
- Option 1 would increase the wait time at 3G by 3-4x over Option 2
  - This will result in people cutting down side streets and overfilling neighborhood streets that were not intended to support the level of traffic
- 70% of the morning traffic currently takes Goston from Garland
  - TxDOT has studied Option 1 and Option 2 and daes not anticipate any additional traffic being driven onto Gaston from Garland as a result of Option 2 versus Option 1

We support the decision that has been made by the public and TxDOT through the public input process, which is "Option 2".

Please do not delay this much needed enhancement to the 3G intersection any further and continue the process that was selected by local residents during the public input meetings.

Thank you,

Email to TxDOT: Lani.Marshall@txdot.gov

Dear TxDOT,

My name is \_\_\_\_\_ and I am a local resident impacted by the decisions made relating to the Gaston/Garland/Grand intersection. I am writing you today to let you know my opinion on the proposed changes at the Garland/Gaston/Grand ("3G") intersection. We would like to inform you of our support of the process (and subsequent result) surrounding the improvement to the 3G intersection. We believe that the public input process was fair, transparent, and that the result ("Option 2") is representative of the feedback provided by the public from those meetings. We further understand the following:

- There were 4 public input meetings dating back to May 2016
  - These meetings were advertised through direct mail campaigns to nearby residents, posted an social media, neighborhood association pages, and covered by the Lakewood Advocate
  - o We feel that adequate notice/coverage was provided by the various groups involved
- "Option 2" was selected by residents who took the time to go to the public input meetings beginning back in 2016
  - 70% (14 of 20) of the tables chose some version of the "Reverse-T" intersection (8 tables chose Option 2, 3 tables chase Option 4, and 3 tables chose Option 5)
  - o 25% (5 of 20) of the tables voted for Option 1
  - o "Option 1" was among the 5 options presented the first time, but was not selected
- Option 1 would increase the wait time at 3G by 3-4x over Option 2
  - This will result in people cutting down side streets and overfilling neighborhood streets that were not intended to support the level of traffic
- 70% of the morning traffic currently takes Gaston from Garland
  - TxDOT has studied Option 1 and Option 2 and does not anticipate ony additional traffic being driven onto Gaston from Garland as a result of Option 2 versus Option 1

We support the decision that has been made by the public and TxDOT through the public input process, which is "Option 2".

Please do not delay this much needed enhancement to the 3G intersection any further and continue the process that was selected by local residents during the public input meetings.

Thank you,

Email to TxDOT: Lani.Marshall@txdot.gov

From: Lani Marshall <Lani.Marshall@txdot.gov>
Sent: Tuesday, November 13, 2018 10:10 AM

**To:** Edward Whittler

**Cc:** Joshua Geyer; Michelle Raglon; Christine Polito

Subject: RE: Opposition to Option 2 regarding State Highway (SH) 78 (Garland Road/East Grand

Avenue)

Mr.Whittler,

Thank you for taking the time and providing us with your comment. Please note that it will be included in the official project documentation.

Sincerely,

Lani Marshall



Lani Marshall, P.E., LEED AP Project Delivery Office/Schematics Development Supervisor (214)319-6585 (Direct)

From: Edward Whittler

Sent: Tuesday, November 13, 2018 7:24 AM

To: Lani Marshall

Subject: Opposition to Option 2 regarding State Highway (SH) 78 (Garland Road/East Grand Avenue)

This email originated from outside of the organization. Do not click links or open attachments unless you recognize the sender and know the content is safe.

Lani Marshall, P.E.
TxDOT Project Manager
State Highway (SH) 78 (Garland Road/East Grand Avenue)

Lani Marshall.

Being unable to attend the Public Hearing Tuesday evening, November 13, regarding the proposed intersection improvements to State Highway (SH) 78 (Garland Road/East Grand Avenue) at Gaston Avenue in Dallas County, Texas, I thought I would contact you via email and voice my opposition to Option 2.

I fail to see to benefit forcing additional traffic down Gaston Ave when it is evident to anyone who actually travels it that it will. Traffic signals and crosswalks can be added without changing the intersection configuration. An easy right turn vs a left turn? Re-configuring an entire lane from Garland Rd to Gaston Ave will force more traffic onto Gaston Ave and

therefore through more residential areas. I live on Richmond Ave and traffic is already to much. You are more than welcome to sit on my front porch and examine this for yourself.

Once again, as an actual resident of a neighborhood affected by this project, I am very much opposed to Option 2.

Thank you for your time.

**Edward Whittler** 

A Texas Department of Transportation (TxDOT) message



From: Lani Marshall <Lani.Marshall@txdot.gov>
Sent: Tuesday, November 13, 2018 3:39 PM

**To:** Elizabeth Ferguson

**Cc:** Christine Polito; Michelle Raglon; Joshua Geyer

**Subject:** RE: We Support Option #2 - Gaston, Garland and Grand Intersection

**Attachments:** Ferguson Option #2 Signature Pages.pdf

Ms. Ferguson,

Thank you for taking the time and providing us with your comment. Please note that it will be included in the official project documentation.

Sincerely,

Lani Marshall



Lani Marshall, P.E., LEED AP Project Delivery Office/Schematics Development Supervisor (214)319-6585 (Direct)

From: Elizabeth Ferguson

Sent: Tuesday, November 13, 2018 11:43 AM

To: Lani Marshall

Subject: We Support Option #2 - Gaston, Garland and Grand Intersection

This email originated from outside of the organization. Do not click links or open attachments unless you recognize the sender and know the content is safe.

#### Good morning,

Attached are 4 signature pages in favor of Option #2. Please let me know if you do not receive or can not download.

Thank you,

Elizabeth Ferguson

Dear TxDOT,

My name is Carlton Ferguson and I am a local resident impacted by the decisions made relating to the Gaston/Garland/Grand intersection. I am writing you today to let you know my opinion on the proposed changes at the Garland/Gaston/Grand ("3G") intersection. We would like to inform you of our support of the process (and subsequent result) surrounding the improvement to the 3G intersection. We believe that the public input process was fair, transparent, and that the result ("Option 2") is representative of the feedback provided by the public from those meetings. We further understand the following:

#### There were 4 public input meetings dating back to May 2016

- These meetings were advertised through direct mail campaigns to nearby residents, posted on social media, neighborhood association pages, and covered by the Lakewood Advocate
- o We feel that adequate notice/coverage was provided by the various groups involved

#### "Option 2" was selected by residents who took the time to go to the public input meetings beginning back in 2016

- o 70% (14 of 20) of the tables chose some version of the "Reverse-T" intersection (8 tables chose Option 2, 3 tables chose Option 4, and 3 tables chose Option 5)
- o 25% (5 of 20) of the tables voted for Option 1
- o "Option 1" was among the 5 options presented the first time, but was not selected

#### Option 1 would increase the wait time ot 3G by 3-4x over Option 2

 This will result in people cutting down side streets and overfilling neighborhood streets that were not intended to support the level of traffic

#### 70% of the morning traffic currently takes Gaston from Garland

 TxDOT has studied Option 1 and Option 2 and does not anticipate any additional traffic being driven onto Gaston from Garland as a result of Option 2 versus Option 1

# We support the decision that has been made by the public and TxDOT through the public input process, which is "Option 2".

Please do not delay this much needed enhancement to the 3G intersection any further and continue the process that was selected by local residents during the public input meetings.

Thank you,

Carlton Ferguson

Email to TxDOT: Lani.Marshall@txdot.gov

Dear TxDOT,

My name is Elizabeth Ferguson and I am a local resident impacted by the decisions made relating to the Gaston/Garland/Grand intersection. I am writing you today to let you know my opinion on the proposed changes at the Garland/Gaston/Grand ("3G") intersection. We would like to inform you of our support of the process (and subsequent result) surrounding the improvement to the 3G intersection. We believe that the public input process was fair, transparent, and that the result ("Option 2") is representative of the feedback provided by the public from those meetings. We further understand the following:

#### There were 4 public input meetings dating back to May 2016

- These meetings were advertised through direct mail campaigns to nearby residents, posted on social media, neighborhood association pages, and covered by the Lakewood Advocate
- We feel that adequate notice/coverage was provided by the various groups involved

#### "Option 2" was selected by residents who took the time to go to the public input meetings beginning back in 2016

- o 70% (14 of 20) of the tables chase some version of the "Reverse-T" intersection (8 tables chose Option 2, 3 tables chose Option 4, and 3 tables chose Option 5)
- o 25% (5 of 20) of the tables voted for Option 1
- "Option 1" was among the 5 options presented the first time, but was not selected

#### Option 1 would increase the wait time at 3G by 3-4x over Option 2

 This will result in people cutting down side streets and overfilling neighborhood streets that were not intended to support the level of traffic

#### 70% of the morning traffic currently takes Gaston from Garland

 TxDOT has studied Optian 1 and Option 2 and does not anticipate any additional traffic being driven onto Gaston from Garland as a result of Option 2 versus Option 1

# We support the decision that has been made by the public and TxDOT through the public input process, which is "Option 2".

Please do not delay this much needed enhancement to the 3G intersection any further and continue the process that was selected by local residents during the public input meetings.

Thank you,

Elizabeth Ferguson

Email to TxDOT: Lani.Marshall@txdot.gov

erguson

Dear TxDOT,

My name is Georgia Ferguson and I am a local resident impacted by the decisions made relating to the Gaston/Garland/Grand intersection. I am writing you today to let you know my opinion on the proposed changes at the Garland/Gaston/Grand ("3G") intersection. We would like to inform you of our support of the process (and subsequent result) surrounding the improvement to the 3G intersection. We believe that the public input process was fair, transparent, and that the result ("Option 2") is representative of the feedback provided by the public from those meetings. We further understand the following:

#### There were 4 public input meetings dating back to May 2016

- These meetings were advertised through direct mail campaigns to nearby residents, posted on social media, neighborhood association pages, and covered by the Lakewood Advocate
- We feel that adequote notice/coverage was provided by the various groups involved

# • "Option 2" was selected by residents who took the time to go to the public input meetings beginning back in 2016

- o 70% (14 of 20) of the tables chose some version of the "Reverse-T" intersection (8 tobles chose Option 2, 3 tables chose Option 4, and 3 tables chose Option 5)
- o 25% (5 of 20) of the tables voted for Option 1
- "Option 1" was among the 5 options presented the first time, but was not selected

#### Option 1 would increase the wait time at 3G by 3-4x over Option 2

 This will result in people cutting down side streets and overfilling neighborhood streets that were not intended to support the level of traffic

#### 70% of the morning traffic currently takes Gaston from Garland

 TxDOT has studied Option 1 and Option 2 and does not onticipate any additional traffic being driven onto Gaston from Garland as a result of Option 2 versus Option 1

# We support the decision that has been made by the public and TxDOT through the public input process, which is "Option 2".

Please do not delay this much needed enhancement to the 3G intersection any further and continue the process that was selected by local residents during the public input meetings.

Thank you,

Georgia Ferguson

Email to TxDOT: Lani.Marshall@txdot.gov

Dear TxDOT,

My name is Giulia Ferguson and I am a local resident impacted by the decisions made relating to the Gaston/Garland/Grand intersection. I am writing you today to let you know my opinion on the proposed changes at the Garland/Gaston/Grand ("3G") intersection. We would like to inform you of our support of the process (and subsequent result) surrounding the improvement to the 3G intersection. We believe that the public input process was fair, transparent, and that the result ("Option 2") is representative of the feedback provided by the public from those meetings. We further understand the following:

#### There were 4 public input meetings dating back to May 2016

- These meetings were advertised through direct mail campaigns to nearby residents, posted on social media, neighborhood association pages, and covered by the Lakewood Advocate
- We feel that adequate notice/coverage was provided by the various groups involved

#### "Option 2" was selected by residents who took the time to go to the public input meetings beginning back in 2016

- o 70% (14 of 20) of the tables chose some version of the "Reverse-T" intersection (8 tables chose Option 2, 3 tables chose Option 4, and 3 tables chose Option 5)
- 25% (5 of 20) of the tables voted for Option 1
- "Option 1" was among the 5 options presented the first time, but was not selected

#### Option 1 would increase the wait time at 3G by 3-4x over Option 2

 This will result in people cutting down side streets and overfilling neighborhood streets that were not intended to support the level of traffic

#### 70% of the morning traffic currently takes Gaston from Garland

 TxDOT has studied Option 1 and Option 2 and does not anticipate any additional traffic being driven onto Gaston from Garland as a result of Option 2 versus Option 1

# We support the decision that has been made by the public and TxDOT through the public input process, which is "Option 2".

Please do not delay this much needed enhancement to the 3G intersection any further and continue the process that was selected by local residents during the public input meetings.

Thank you,

Giulia Ferguson

Liulia Figuson

Email to TxDOT: Lani.Marshall@txdot.gov

From: Lani Marshall <Lani.Marshall@txdot.gov>
Sent: Tuesday, November 13, 2018 1:35 PM

To: Emily Cassady

**Cc:** Christine Polito; Michelle Raglon; Joshua Geyer

**Subject:** RE: Option 2

Ms. Cassady,

Thank you for taking the time and providing us with your comment. Please note that it will be included in the official project documentation.

Sincerely,

Lani Marshall



Lani Marshall, P.E., LEED AP Project Delivery Office/Schematics Development Supervisor (214)319-6585 (Direct)

From: Emily Cassady

Sent: Tuesday, November 13, 2018 11:05 AM

To: Lani Marshall Subject: Option 2

This email originated from outside of the organization. Do not click links or open attachments unless you recognize the sender and know the content is safe.

#### Gaston/Garland/Grand Intersection; Option #2

#### Dear TxDOT,

My name is Emily Cassady and I am a local resident impacted by the decisions made relating to the Gaston/Garland/Grand intersection. I am writing you today to let you know my opinion on the proposed changes at the Garland/Gaston/Grand ("3G") intersection. We would like to inform you of our support of the process (and subsequent result) surrounding the improvement to the 3G intersection. We believe that the public input process was fair, transparent, and that the result ("Option 2") is representative of the feedback provided by the public from those meetings. We further understand the following:

• There were 4 public input meetings dating back to May 2016

o These meetings were advertised through direct mail campaigns to nearby residents, posted on social media, neighborhood association pages, and covered by the Lakewood Advocate

o We feel that adequate notice/coverage was provided by the various groups involved

# • "Option 2" was selected by residents who took the time to go to the public input meetings beginning back in 2016

- o 70% (14 of 20) of the tables chose some version of the "Reverse-T" intersection (8 tables chose Option 2, 3 tables chose Option 4, and 3 tables chose Option 5)
- o 25% (5 of 20) of the tables voted for Option 1
- o "Option 1" was among the 5 options presented the first time, but was not selected
- Option 1 would increase the wait time at 3G by 3-4x over Option 2
  - o This will result in people cutting down side streets and overfilling neighborhood streets that were not intended to support the level of traffic
- 70% of the morning traffic currently takes Gaston from Garland
  - o TxDOT has studied Option 1 and Option 2 and does not anticipate any additional traffic being driven onto Gaston from Garland as a result of Option 2 versus Option 1

# We support the decision that has been made by the public and TxDOT through the public input process, which is "Option 2".

Please do not delay this much needed enhancement to the 3G intersection any further and continue the process that was selected by local residents during the public input meetings.

Thank you,	
Emily Cassady	
Sent from my iPhone	
	ini
A Texas Department of Transportation (TxDOT) message	



From: Lani Marshall <Lani.Marshall@txdot.gov>
Sent: Tuesday, November 13, 2018 10:00 AM

To: Eric Daniel

**Cc:** Christine Polito; Michelle Raglon; Joshua Geyer

Subject: RE:

Attachments: [Untitled].pdf

Mr. Daniel,

Thank you for taking the time and providing us with your comment. Please note that it will be included in the official project documentation.

Sincerely,

Lani Marshall



Lani Marshall, P.E., LEED AP Project Delivery Office/Schematics Development Supervisor (214)319-6585 (Direct)

From: Eric Daniel

Sent: Tuesday, November 13, 2018 8:42 AM

To: Lani Marshall Subject: Fwd:

This email originated from outside of the organization. Do not click links or open attachments unless you recognize the sender and know the content is safe.

Sent from my iPhone

Begin forwarded message:

From:

**Date:** November 12, 2018 at 9:26:15 PM CST

To:

\*

The information contained in this e-mail may be privileged and/or confidential, and protected from disclosure, and no waiver of any attorney-client, work product, or other privilege is intended. If you are the intended recipient, further disclosures are prohibited without proper authorization. If you are not the intended recipient (or have received this e-mail in error) please notify the sender immediately and destroy this e-mail. Any unauthorized copying, disclosure or distribution of the material in this e-mail is strictly forbidden and possibly a violation of federal or state law and regulations. The sender and Baylor Scott & White Health, and its affiliated entities, hereby expressly reserve all privileges and confidentiality that might otherwise be waived as a result of an erroneous or misdirected e-mail transmission. No employee or agent is authorized to conclude any binding agreement on behalf of Baylor Scott & White Health, or any affiliated entity, by e-mail without express written confirmation by the CEO, the Senior Vice President of Supply Chain Services or other duly authorized representative of Baylor Scott & White Health.

......

A Texas Department of Transportation (TxDOT) message



Dear TxDOT.

My name is \_\_\_\_\_\_ and I am a local resident impacted by the decisions made relating to the Gaston/Garland/Grand intersection. I am writing you today to let you know my opinion on the proposed changes at the Garland/Gaston/Grand ("3G") intersection. We would like to inform you of our support of the process (and subsequent result) surrounding the improvement to the 3G intersection. We believe that the public input process was fair, transparent, and that the result ("Option 2") is representative of the feedback provided by the public from those meetings. We further understand the following:

- There were 4 public input meetings dating back to May 2016
  - These meetings were advertised through direct mail campaigns to nearby residents, posted on social media, neighborhood association pages, and covered by the Lakewood Advocate
  - o. We feel that adequate notice/coverage was provided by the various groups involved
- "Option 2" was selected by residents who took the time to ga to the public input meetings beginning back in 2016
  - 70% (14 of 20) of the tables chose some version of the "Reverse-T" intersection (8 tables chose Option 2, 3 tables chose Option 4, and 3 tables chose Option 5)
  - o. 25% (5 of 20) of the tables voted for Option 1
  - o "Option 1" was among the 5 options presented the first time, but was not selected
- Option 1 would increase the wait time at 3G by 3-4x over Option 2
  - of This will result in people cutting down side streets and overfilling neighborhood streets that were not intended to support the level of traffic.
- 70% of the morning traffic currently takes Gaston from Garland
  - TxDOT has studied Option 1 and Option 2 and does not anticipate any additional traffic being driven anta Gastan fram Garland as a result of Option 2 versus Option 1

We support the decision that has been made by the public and TxDOT through the public input process, which is "Option 2".

Please do not delay this much needed enhancement to the 3G intersection any further and continue the process that was selected by local residents during the public input meetings.

Thank you,

Email to TxDOT: Lani.Marshall@txdot.gov

From: Lani Marshall <Lani.Marshall@txdot.gov>
Sent: Tuesday, November 13, 2018 3:35 PM

To:

**Cc:** Christine Polito; Michelle Raglon; Joshua Geyer

**Subject:** RE: Letter Regarding 3G Intersection

**Attachments:** 94999\_LCEURK217504.pdf

Mr. Winwood,

I appreciate your kind words. Thank you for taking the time and providing us with your comment. Please note that it will be included in the official project documentation.

Sincerely,

Lani Marshall



Lani Marshall, P.E., LEED AP Project Delivery Office/Schematics Development Supervisor (214)319-6585 (Direct)

From:

Sent: Tuesday, November 13, 2018 12:09 PM

To: Lani Marshall

Subject: Letter Regarding 3G Intersection

This email originated from outside of the organization. Do not click links or open attachments unless you recognize the sender and know the content is safe.

Lani,

Please see the attached.

Thanks for all you do.

Best,

Eric Winwood

BAKER BOTTS LLP



# **Confidentiality Notice:**

The information contained in this email and any attachments is intended only for the recipient[s] listed above and may be privileged and confidential. Any dissemination, copying, or use of or reliance upon such information by or to anyone other than the recipient[s] listed above is prohibited. If you have received this message in error, please notify the sender immediately at the email address above and destroy any and all copies of this message.



# GASTON/GARLAND/GRAND INTERSECTION; OPTION #2

Dear TxDOT,

My name is Eric Windows and I am a local resident impacted by the decisions made relating to the Gaston/Garland/Grand intersection. I am writing you today to let you know my opinion on the proposed changes at the Garland/Gaston/Grand ("3G") intersection. We would like to inform you of our support of the process (and subsequent result) surrounding the improvement to the 3G intersection. We believe that the public input process was fair, transparent, and that the result ("Option 2") is representative of the feedback provided by the public from those meetings. We further understand the following:

- There were 4 public input meetings dating back to May 2016
  - These meetings were advertised through direct mail campaigns to nearby residents, posted on social media, neighborhood association pages, and covered by the Lakewood Advocate
  - We feel that adequate notice/caverage was provided by the various groups involved
- "Option 2" was selected by residents who took the time to go to the public input meetings beginning back in 2016
  - 70% (14 of 20) of the tobles chose same version of the "Reverse-T" intersection (8 tables chose Option 2, 3 tables chose Option 4, and 3 tables chose Option 5)
  - 25% (5 of 20) of the tables voted for Option 1
  - o "Option 1" was among the 5 options presented the first time, but was not selected
- Option 1 would increase the wait time at 3G by 3-4x over Option 2
  - This will result in people cutting down side streets and overfilling neighborhood streets that were not intended to support the level of traffic
- 70% of the morning troffic currently takes Gaston from Garland
  - TxDOT has studied Option 1 and Option 2 and does not anticipate any additional traffic being driven onto Gaston from Garland as a result of Option 2 versus Option 1

We support the decision that has been made by the public and TxDOT through the public input process, which is "Option 2".

Please do not delay this much needed enhancement to the 3G intersection any further and continue the process that was selected by local residents during the public input meetings.

Thank you,

Email to TxDOT: Lani.Marshall@txdot.gov

Mail to TxDOT: TxDOT Dallas District Office - 4777 East Highway 80, Mesquite, Texas 75150

From: Lani Marshall <Lani.Marshall@txdot.gov>
Sent: Tuesday, November 13, 2018 12:59 PM

**To:** George & Debbie Knight

Cc:Michelle Raglon; Christine Polito; Joshua GeyerSubject:RE: Scanned document from HP ePrint user

**Attachments:** filename-1.pdf

Mr. & Mrs. Knight,

Thank you for taking the time and providing us with your comment. Please note that it will be included in the official project documentation.

Sincerely,

Lani Marshall



Lani Marshall, P.E., LEED AP Project Delivery Office/Schematics Development Supervisor (214)319-6585 (Direct)

From: George & Debbie Knight

Sent: Tuesday, November 13, 2018 10:42 AM

To: Lani Marshall

Subject: FW: Scanned document from HP ePrint user

This email originated from outside of the organization. Do not click links or open attachments unless you recognize the sender and know the content is safe.

# Letter of support for option 2

From:

Sent: Tuesday, November 13, 2018 10:36 AM

To:

Subject: Scanned document from HP ePrint user

This email and attachment are sent on behalf

If you do not want to receive this email in future, you may contact directly or you may consult your email application for spam or junk email filtering options.

# Regards, HP Team

\_\_\_\_\_

A Texas Department of Transportation (TxDOT) message



#### **Christine Polito**

From: Lani Marshall

Sent: Tuesday, November 13, 2018 9:38 AM

To: Lee Lamont

Cc: Christine Polito; Michelle Raglon; Joshua Geyer (jgeyer@cpyi.com)

**Subject:** RE: 3 G support of option 2

**Attachments:** filename-1.pdf; Re: Gaston/Garland Option #2 support; Fwd: Gaston/Garland Option #

2; Fwd: 3G Letter of Support (Individual)-Annotated; G3 support of Option 2

Mr. Lamont,

Please note that I have received the attached e-mails from you last night, my apologies that you were wondering if I have received them.

I would also like to thank you for taking the time and providing us with your comment. Please note that it will be included in the official project documentation.

Sincerely,

Lani Marshall



Lani Marshall, P.E., LEED AP Project Delivery Office/Schematics Development Supervisor (214)319-6585 (Direct)

From: Lee Lamont

Sent: Tuesday, November 13, 2018 9:21 AM

To: Lani Marshall

Subject: 3 G support of option 2

This email originated from outside of the organization. Do not click links or open attachments unless you recognize the sender and know the content is safe.

Here is a signed copy.

My neighbors in forest Hills who also support Option 2, say they got an acknowledgment, I have not yet received that. Please advise.

Thx

Sent from my iPhone

Lee Lamont

Begin forwarded message:

From:
<b>Date:</b> November 13, 2018 at 9:19:24 AM CST
Subject: Scanned document from HP ePrint user
Reply-
This email and attachment are sent on behalf
If you do not want to receive this email in future, you may
directly or you may consult your email application for spam or junk email filtering options.
directly of you may consult your email application for spain of Jank email intering options.
Regards,
HP Team
III Team

# **Christine Polito**

From: Lee Lamont

Sent: Monday, November 12, 2018 9:18 PM

To: Lani Marshall

**Subject:** Fwd: Gaston/Garland Option #2

Attachments: 3G Letter of Support (Individual).pdf; ATT00001.htm

This email originated from outside of the organization. Do not click links or open attachments unless you recognize the sender and know the content is safe.

Another neighbor below.

Sent from my iPhone

Lee Lamont

Begin forwarded message:

From: Todd Kirby

Date: November 12, 2018 at 9:15:30 PM CST

To: Lee Lamont

**Subject: Gaston/Garland Option #2** 

--

Todd W Kirby

Floor 22 Consulting

# GASTON/GARLAND/GRAND INTERSECTION; OPTION #2

Dear TxDOT,

My name is <u>Todd W. Kirby</u> and I am a local resident impacted by the decisions made relating to the Gaston/Garland/Grand intersection. I am writing you today to let you know my opinion on the proposed changes at the Garland/Gaston/Grand ("3G") intersection. We would like to inform you of our support of the process (and subsequent result) surrounding the improvement to the 3G intersection. We believe that the public input process was fair, transparent, and that the result ("Option 2") is representative of the feedback provided by the public from those meetings. We further understand the following:

# There were 4 public input meetings dating back to May 2016

- These meetings were advertised through direct mail campaigns to nearby residents, posted on social media, neighborhood association pages, and covered by the Lakewood Advocate
- We feel that adequate notice/coverage was provided by the various groups involved

# • "Option 2" was selected by residents who took the time to go to the public input meetings beginning back in 2016

- 70% (14 of 20) of the tables chose some version of the "Reverse-T" intersection (8 tables chose Option 2, 3 tables chose Option 4, and 3 tables chose Option 5)
- o 25% (5 of 20) of the tables voted for Option 1
- o "Option 1" was among the 5 options presented the first time, but was not selected

# • Option 1 would increase the wait time at 3G by 3-4x over Option 2

• This will result in people cutting down side streets and overfilling neighborhood streets that were not intended to support the level of traffic

# • 70% of the morning traffic currently takes Gaston from Garland

 TxDOT has studied Option 1 and Option 2 and does not anticipate any additional traffic being driven onto Gaston from Garland as a result of Option 2 versus Option 1

# We support the decision that has been made by the public and TxDOT through the public input process, which is "Option 2".

Please do not delay this much needed enhancement to the 3G intersection any further and continue the process that was selected by local residents during the public input meetings.

Thank you,

Email to TxDOT: Lani.Marshall@txdot.gov

Mail to TxDOT: TxDOT Dallas District Office - 4777 East Highway 80, Mesquite, Texas 75150

# **Christine Polito**

From:
Lee Lamont
Monday, November 12, 2018 9:03 PM

To: Lani Marshall Cc: Lee Lamont

**Subject:** G3 support of Option 2

This email originated from outside of the organization. Do not click links or open attachments unless you recognize the sender and know the content is safe.

# Gaston/Garland/Grand Intersection; Option #2

Dear TxDOT,		
My name is	Lee Lamont	and I am a local resident impacted by the decisions made
relating to the Ga	ston/Garland/Grand interse	ection. I am writing you today to let you know my opinion on the
proposed changes	s at the Garland/Gaston/Gra	and ("3G") intersection. We would like to inform you of our
support of the pro	ocess (and subsequent resul	t) surrounding the improvement to the 3G intersection. We believe
that the public in	put process was fair, transp	arent, and that the result ("Option 2") is representative of the
feedback provide	d by the public from those	meetings. We further understand the following:

- There were 4 public input meetings dating back to May 2016
  - o These meetings were advertised through direct mail campaigns to nearby residents, posted on social media, neighborhood association pages, and covered by the Lakewood Advocate
  - o We feel that adequate notice/coverage was provided by the various groups involved
- "Option 2" was selected by residents who took the time to go to the public input meetings beginning back in 2016
  - o 70% (14 of 20) of the tables chose some version of the "Reverse-T" intersection (8 tables chose Option 2, 3 tables chose Option 4, and 3 tables chose Option 5)
  - o 25% (5 of 20) of the tables voted for Option 1
  - o "Option 1" was among the 5 options presented the first time, but was not selected
- Option 1 would increase the wait time at 3G by 3-4x over Option 2
  - o This will result in people cutting down side streets and overfilling neighborhood streets that were not intended to support the level of traffic
- 70% of the morning traffic currently takes Gaston from Garland
  - o TxDOT has studied Option 1 and Option 2 and does not anticipate any additional traffic being driven onto Gaston from Garland as a result of Option 2 versus Option 1

# We support the decision that has been made by the public and TxDOT through the public input process, which is "Option 2".

Please do not delay this much needed enhancement to the 3G intersection any further and continue the process that was selected by local residents during the public input meetings.

nank you,	
Lee Lamont	
mail to TxDOT: Lani.Marshall@txdot.gov	
Tail to TxDOT: TxDOT Dallas District Office - 4777 East Highway 80, Mesquite, Texas 7515	0
ent from my iPhone ee Lamont	

# GASTON/GARLAND/GRAND INTERSECTION; OPTION #2

Dear TxDOT,
My name is and I am a local resident impacted by the decisions made relating to the Gaston/Garland/Grand intersection. I am writing you today to let you know my opinion on the proposed changes at the Garland/Gaston/Grand ("3G") intersection. We would like to inform you of our support of the process (and subsequent result) surrounding the improvement to the 3G intersection. We believe that the public input process was fair, transparent, and that the result ("Option 2") is representative of the feedback provided by the public from those meetings. We further understand the following:

- There were 4 public input meetings dating back to May 2016
  - These meetings were advertised through direct mail campaigns to nearby residents, posted on social media, neighborhood association pages, and covered by the Lakewood Advocate
  - We feel that adequate notice/coverage was provided by the various groups involved
- "Option 2" was selected by residents who took the time to go to the public input meetings beginning back in 2016
  - o 70% (14 of 20) of the tables chose some version of the "Reverse-T" intersection (8 tables chose Option 2, 3 tables chose Option 4, and 3 tables chose Option 5)
  - . 25% (5 of 20) of the tables voted for Option 1
  - "Option 1" was among the 5 options presented the first time, but was not selected
- · Option 1 would increase the wait time at 3G by 3-4x over Option 2
  - This will result in people cutting down side streets and overfilling neighborhood streets that were not intended to support the level of traffic
- 70% of the morning traffic currently takes Gaston from Garland
  - TxDOT has studied Option 1 and Option 2 and does not anticipate any additional traffic being driven onto Gaston from Garland as a result of Option 2 versus Option 1

We support the decision that has been made by the public and TxDOT through the public input process, which is "Option 2".

Please do not delay this much needed enhancement to the 3G intersection any further and continue the process that was selected by local residents during the public input meetings.

Thank you,

# **Christine Polito**

From: Lee Lamont Sent: Monday, November 12, 2018 9:04 PM

To: Lani Marshall

**Subject:** Fwd: 3G Letter of Support (Individual)-Annotated

**Attachments:** 3G Letter of Support (Individual)-Annotated.pdf; ATT00001.htm

This email originated from outside of the organization. Do not click links or open attachments unless you recognize the sender and know the content is safe.

Sent from my iPhone

Lee Lamont

Begin forwarded message:

From: "McLean, David P."

**Date:** November 12, 2018 at 9:01:09 PM CST

To: Lamont Lee

Subject: 3G Letter of Support (Individual)-Annotated

Marked up using iAnnotate PDF on my iPad

This e-mail from McGuireWoods may contain confidential or privileged information. If you are not the intended recipient, please advise by return e-mail and delete immediately without reading or forwarding to others.

# GASTON/GARLAND/GRAND INTERSECTION; OPTION #2

Dear TxDOT,

# There were 4 public input meetings dating back to May 2016

- o These meetings were advertised through direct mail campaigns to nearby residents, posted on social media, neighborhood association pages, and covered by the Lakewood Advocate
- We feel that adequate notice/coverage was provided by the various groups involved

# "Option 2" was selected by residents who took the time to go to the public input meetings beginning back in 2016

- o 70% (14 of 20) of the tables chose some version of the "Reverse-T" intersection (8 tables chose Option 2, 3 tables chose Option 4, and 3 tables chose Option 5)
- o 25% (5 of 20) of the tables voted for Option 1
- "Option 1" was among the 5 options presented the first time, but was not selected

#### Option 1 would increase the wait time at 3G by 3-4x over Option 2

o This will result in people cutting down side streets and overfilling neighborhood streets that were not intended to support the level of traffic

# 70% of the morning traffic currently takes Gaston from Garland

 TxDOT has studied Option 1 and Option 2 and does not anticipate any additional traffic being driven onto Gaston from Garland as a result of Option 2 versus Option 1

# We support the decision that has been made by the public and TxDOT through the public input process, which is "Option 2".

Please do not delay this much needed enhancement to the 3G intersection any further and continue the process that was selected by local residents during the public input meetings.

Thank you,

Email to TxDOT: Lani.Marshall@txdot.gov

In wil P.M.Z

Mail to TxDOT: TxDOT Dallas District Office - 4777 East Highway 80, Mesquite, Texas 75150

From: Lani Marshall <Lani.Marshall@txdot.gov>
Sent: Tuesday, November 13, 2018 10:14 AM

**To:** Gregory E. Norton

**Cc:** Christine Polito; Michelle Raglon; Joshua Geyer **Subject:** RE: Gaston/Garland/Grand Intersection; Option #2

Mr. Norton,

Thank you for taking the time and providing us with your comment. Please note that it will be included in the official project documentation.

Sincerely,

Lani Marshall



Lani Marshall, P.E., LEED AP
Project Delivery Office/Schematics Development Supervisor
(214)319-6585 (Direct)

From: Gregory E. Norton

Sent: Monday, November 12, 2018 10:03 PM

To: Lani Marshall

Subject: Gaston/Garland/Grand Intersection; Option #2

This email originated from outside of the organization. Do not click links or open attachments unless you recognize the sender and know the content is safe.

#### Dear TxDOT.

My name is Gregory E. Norton and I am a local resident impacted by the decisions made relating to the Gaston/Garland/Grand intersection. I am writing you today to let you know my opinion on the proposed changes at the Garland/Gaston/Grand ("3G") intersection. We would like to inform you of our support of the process (and subsequent result) surrounding the improvement to the 3G intersection. We believe that the public input process was fair, transparent, and that the result ("Option 2") is representative of the feedback provided by the public from those meetings. We further understand the following:

• There were 4 public input meetings dating back to May 2016

- o These meetings were advertised through direct mail campaigns to nearby residents, posted on social media, neighborhood association pages, and covered by the Lakewood Advocate
- o We feel that adequate notice/coverage was provided by the various groups involved

# • "Option 2" was selected by residents who took the time to go to the public input meetings beginning back in 2016

- o 70% (14 of 20) of the tables chose some version of the "Reverse-T" intersection (8 tables chose Option 2, 3 tables chose Option 4, and 3 tables chose Option 5)
- o 25% (5 of 20) of the tables voted for Option 1
- o "Option 1" was among the 5 options presented the first time, but was not selected
- Option 1 would increase the wait time at 3G by 3-4x over Option 2
  - o This will result in people cutting down side streets and overfilling neighborhood streets that were not intended to support the level of traffic
- 70% of the morning traffic currently takes Gaston from Garland
  - o TxDOT has studied Option 1 and Option 2 and does not anticipate any additional traffic being driven onto Gaston from Garland as a result of Option 2 versus Option 1

# We support the decision that has been made by the public and TxDOT through the public input process, which is "Option 2".

Please do not delay this much needed enhancement to the 3G intersection any further and continue the process that was selected by local residents during the public input meetings.

A Texas Department of Transportation (TxDOT) message
Thank you, Greg Norton

From: Lani Marshall <Lani.Marshall@txdot.gov>
Sent: Tuesday, November 13, 2018 9:57 AM

**To:** Gregory Roesler

**Cc:** Christine Polito; Michelle Raglon; Joshua Geyer

**Subject:** RE: GASTON/GARLAND/GRAND INTERSECTION; OPTION #2

Attachments: Fwd GASTONGARLANDGRAND INTERSECTION; OPTION #2; GASTONGARLANDGRAND

INTERSECTION; OPTION #2

Mr. Roesler,

Please note that I have received both your emails this am in regards to the SH 78 intersection project. Thank you for taking the time and providing us with your comment. Please note that it will be included in the official project documentation.

Sincerely,

Lani Marshall



Lani Marshall, P.E., LEED AP Project Delivery Office/Schematics Development Supervisor (214)319-6585 (Direct)

From: Gregory Roesler

Sent: Tuesday, November 13, 2018 8:44 AM

To: Lani Marshall

Subject: Fwd: GASTON/GARLAND/GRAND INTERSECTION; OPTION #2

This email originated from outside of the organization. Do not click links or open attachments unless you recognize the sender and know the content is safe.

Begin forwarded message:

From: Gregory Roesler

Subject: GASTON/GARLAND/GRAND INTERSECTION; OPTION #2

Date: November 13, 2018 at 8:40:50 AM CST

To: Lani.Marshall@txdot.gov

#### Dear TxDOT,

My name is Greg Roesler and I am a local resident impacted by the decisions made relating to the Gaston/Garland/Grand intersection. I am writing you today to let you know my opinion on the proposed changes at the Garland/Gaston/Grand ("3G") intersection. We would like to inform you of our support of the process (and subsequent result) surrounding the improvement to the 3G intersection. We believe that the public input process was fair, transparent, and that the result ("Option 2") is representative of the feedback provided by the public from those meetings. We further understand the following:

# • There were 4 public input meetings dating back to May 2016

- o These meetings were advertised through direct mail campaigns to nearby residents, posted on social media, neighborhood association pages, and covered by the Lakewood Advocate
- o We feel that adequate notice/coverage was provided by the various groups involved

# • "Option 2" was selected by residents who took the time to go to the public input meetings beginning back in 2016

- o 70% (14 of 20) of the tables chose some version of the "Reverse-T" intersection (8 tables chose Option 2, 3 tables chose Option 4, and 3 tables chose Option 5)
- o 25% (5 of 20) of the tables voted for Option 1
- o "Option 1" was among the 5 options presented the first time, but was not selected

# • Option 1 would increase the wait time at 3G by 3-4x over Option 2

- o This will result in people cutting down side streets and overfilling neighborhood streets that were not intended to support the level of traffic
- 70% of the morning traffic currently takes Gaston from Garland
  - o TxDOT has studied Option 1 and Option 2 and does not anticipate any additional traffic being driven onto Gaston from Garland as a result of Option 2 versus Option 1

# We support the decision that has been made by the public and TxDOT through the public input process, which is "Option 2".

Please do not delay this much needed enhancement to the 3G intersection any further and continue the process
that was selected by local residents during the public input meetings.

that was selected by	local residents during	g the public input meeti	ings.	

Greg Roesler

Thank you,

From: Lani Marshall < Lani.Marshall@txdot.gov>
Sent: Tuesday, November 13, 2018 9:33 AM

**To:** Greg Sanders

Cc:Christine Polito; Michelle Raglon; Joshua GeyerSubject:RE: G/G/G Intersection; Option 2 Support Letter

Mr. Sanders,

Thank you for taking the time and providing us with your comment. Please note that it will be included in the official project documentation.

Sincerely,

Lani Marshall



Lani Marshall, P.E., LEED AP Project Delivery Office/Schematics Development Supervisor (214)319-6585 (Direct)

From: Greg Sanders

Sent: Tuesday, November 13, 2018 9:28 AM

To: Lani Marshall

Subject: G/G/G Intersection; Option 2 Support Letter

This email originated from outside of the organization. Do not click links or open attachments unless you recognize the sender and know the content is safe.

# LAND/GRAND INTERSECTION; OPTION #2

o E RS and I am a local resident impacted by the decisions made virand intersection. I am writing you today to let you know my opinion Garland/Gaston/Grand ("3G") intersection. We would like to inform ass (and subsequent result) surrounding the improvement to the 3G public input process was fair, transparent, and that the result ("Option edback provided by the public from those meetings. We further

# out meetings dating back to May 2016

s advertised through direct mail campaigns to nearby residents, posted phborhood association pages, and covered by the Lakewood Advocate

From: Sent:

To: Cc: Subject: Attachments:	Lani.Marshall@txdot.gov Christine.Polito@txdot.gov; Michelle.Raglon@txdot.gov; Joshua Geyer Re: Garland / Gaston image001.jpg
Thank you. Hoong Nan	
On Tue, Nov 13, 2018 at 9:54 AM	Lani Marshall < Lani. Marshall@txdot.gov > wrote:
Mr. Young,	
Thank you for taking the time ar project documentation.	nd providing us with your comment. Please note that it will be included in the official
Sincerely,	
Lani Marshall	
<b>x</b>	
Lani Marshall, P.E., LEED AP	
Project Delivery Office/Schemat	ics Development Supervisor
(214)319-6585 (Direct)	

Hoong Nan Young <hoongnan@gmail.com>

Tuesday, November 13, 2018 10:16 AM

From: Hoong Nan Young

Sent: Tuesday, November 13, 2018 8:51 AM

To: Lani Marshall Cc: Hoong Nan Young Subject: Garland / Gaston

This email originated from outside of the organization. Do not click links or open attachments unless you recognize the sender and know the content is safe.

#### Dear TxDOT,

My name is Hoong Nan Young and I am a local resident (a Forest Hills resident) impacted by the decisions made relating to the Gaston/Garland/Grand intersection. I am writing you today to let you know my opinion on the proposed changes at the Garland/Gaston/Grand ("3G") intersection. We would like to inform you of our support of the process (and subsequent result) surrounding the improvement to the 3G intersection. We believe that the public input process was fair, transparent, and that the result ("Option 2") is representative of the feedback provided by the public from those meetings. We further understand the following:

#### There were 4 public input meetings dating back to May 2016

- o These meetings were advertised through direct mail campaigns to nearby residents, posted on social media, neighborhood association pages, and covered by the Lakewood Advocate
- o We feel that adequate notice/coverage was provided by the various groups involved
- "Option 2" was selected by residents who took the time to go to the public input meetings beginning back in 2016
  - 70% (14 of 20) of the tables chose some version of the "Reverse-T" intersection (8 tables chose Option 2, 3 tables chose Option 4, and 3 tables chose Option 5)
  - o 25% (5 of 20) of the tables voted for Option 1
  - o "Option 1" was among the 5 options presented the first time, but was not selected
- Option 1 would increase the wait time at 3G by 3-4x over Option 2
  - o This will result in people cutting down side streets and overfilling neighborhood streets that were not intended to support the level of traffic
- 70% of the morning traffic currently takes Gaston from Garland
  - TxDOT has studied Option 1 and Option 2 and does not anticipate any additional traffic being driven onto Gaston from Garland as a result of Option 2 versus Option 1

# We support the decision that has been made by the public and TxDOT through the public input process, which is "Option 2".

Please do not delay this much needed enhancement to the 3G intersection any further and continue the process that was selected by local residents during the public input meetings.

Thank you,

**Hoong Nan Young** 

A Texas Department of Transportation (TxDOT) message



From: Lani Marshall < Lani.Marshall@txdot.gov>
Sent: Tuesday, November 13, 2018 2:59 PM

To: Howard Novak

**Cc:** Christine Polito; Michelle Raglon; Joshua Geyer

**Subject:** RE: Option 2

Mr. Novak,

Thank you for taking the time and providing us with your comment. Please note that it will be included in the official project documentation.

Sincerely,

Lani Marshall



Lani Marshall, P.E., LEED AP Project Delivery Office/Schematics Development Supervisor (214)319-6585 (Direct)

From: Howard Novak

Sent: Tuesday, November 13, 2018 2:50 PM

To: Lani Marshall Subject: Option 2

This email originated from outside of the organization. Do not click links or open attachments unless you recognize the sender and know the content is safe.

Dear TxDOT,

My name is \_Howard Novak\_\_\_\_\_ and I am a local resident impacted by the decisions made relating to the Gaston/Garland/Grand intersection. I am writing you today to let you know my opinion on the proposed changes at the Garland/Gaston/Grand ("3G") intersection. We would like to inform you of our support of the process (and subsequent result) surrounding the improvement to the 3G intersection. We believe that the public input process was fair, transparent, and that the result ("Option 2") is representative of the feedback provided by the public from those meetings. We further understand the following:

- There were 4 public input meetings dating back to May 2016
  - These meetings were advertised through direct mail campaigns to nearby residents, posted on social media, neighborhood association pages, and covered by the Lakewood Advocate
  - We feel that adequate notice/coverage was provided by the various groups involved
- "Option 2" was selected by residents who took the time to go to the public input meetings beginning back in 2016

- 70% (14 of 20) of the tables chose some version of the "Reverse-T" intersection (8 tables chose Option 2, 3 tables chose Option 4, and 3 tables chose Option 5)
- 25% (5 of 20) of the tables voted for Option 1
- "Option 1" was among the 5 options presented the first time, but was not selected
- Option 1 would increase the wait time at 3G by 3-4x over Option 2
  - This will result in people cutting down side streets and overfilling neighborhood streets that were not intended to support the level of traffic
- 70% of the morning traffic currently takes Gaston from Garland
  - TxDOT has studied Option 1 and Option 2 and does not anticipate any additional traffic being driven onto Gaston from Garland as a result of Option 2 versus Option 1

# We support the decision that has been made by the public and TxDOT through the public input process, which is "Option 2".

Please do not delay this much needed enhancement to the 3G intersection any further and continue the process that was selected by local residents during the public input meetings.

A Texas Department of Transportation (TxDOT) mess	age
Howard Novak	
Thank you,	

From: Lani Marshall <Lani.Marshall@txdot.gov>
Sent: Tuesday, November 13, 2018 10:01 AM

To: jack annis

**Cc:** Christine Polito; Michelle Raglon; Joshua Geyer

**Subject:** RE: Gaston/Garland: option 2

**Attachments:** 293908-111318.pdf

Mr. Annis,

Thank you for taking the time and providing us with your comment. Please note that it will be included in the official project documentation.

Sincerely,

Lani Marshall



Lani Marshall, P.E., LEED AP Project Delivery Office/Schematics Development Supervisor (214)319-6585 (Direct)

From: jack annis

Sent: Tuesday, November 13, 2018 8:41 AM

To: Lani Marshall

Subject: Gaston/Garland: option 2

This email originated from outside of the organization. Do not click links or open attachments unless you recognize the sender and know the content is safe.

# GASTON/GARLAND/GRAND INTERSECTION; OPTION #2

Dear TxDOT,

My name is Scok Ahnlo and I am a local resident impacted by the decisions made relating to the Gaston/Garland/Grand intersection. I am writing you today to let you know my opinion on the proposed changes at the Garland/Gaston/Grand ("3G") intersection. We would like to inform you of our support of the process (and subsequent result) surrounding the improvement to the 3G intersection. We believe that the public input process was fair, transparent, and that the result ("Option 2") is representative of the feedback provided by the public from those meetings. We further understand the following:

- There were 4 public input meetings dating back to May 2016
  - These meetings were advertised through direct mail campaigns to nearby residents, posted on social media, neighborhood association pages, and covered by the Lakewood Advocate
  - We feel that adequate notice/coverage was provided by the various groups involved
- "Option 2" was selected by residents who took the time to go to the public input meetings beginning back in 2016
  - o 70% (14 of 20) of the tables chose some version of the "Reverse-T" intersection (8 tables chose Option 2, 3 tables chose Option 4, and 3 tables chose Option 5)
  - o 25% (5 of 20) of the tables voted for Option 1
  - o "Option 1" was among the 5 options presented the first time, but was not selected
- Option 1 would increase the wait time at 3G by 3-4x over Option 2
  - This will result in people cutting down side streets and overfilling neighborhood streets that were not intended to support the level of traffic
- 70% of the morning traffic currently takes Goston from Garland
  - TxDOT has studied Option 1 and Option 2 and does not anticipate any additional traffic being driven onto Gaston from Garland as a result of Option 2 versus Option 1

We support the decision that has been made by the public and TxDOT through the public input process, which is "Option 2".

Please do not delay this much needed enhancement to the 3G intersection any further and continue the process that was selected by local residents during the public input meetings.

Thank you,

Email to TxDOT: Lani.Marshall@txdot.gov

Mail to TxDOT: TxDOT Dallas District Office - 4777 East Highway 80, Mesquite, Texas 75150

From: Lani Marshall <Lani.Marshall@txdot.gov>
Sent: Tuesday, November 13, 2018 3:29 PM

To: James Duff

**Cc:** Christine Polito; Michelle Raglon; Joshua Geyer **Subject:** RE: Garland / Gaston / Grand Intersection

Mr. Duff,

Thank you for taking the time and providing us with your comment. Please note that it will be included in the official project documentation.

Sincerely,

Lani Marshall



Lani Marshall, P.E., LEED AP Project Delivery Office/Schematics Development Supervisor (214)319-6585 (Direct)

From: James Duff
Sent: Tuesday, November 13, 2018 12:25 PM

To: Lani Marshall

Subject: Garland / Gaston / Grand Intersection

This email originated from outside of the organization. Do not click links or open attachments unless you recognize the sender and know the content is safe.

Dear TxDOT,

My name is James Duff and I am a local resident (Forest Hills resident) impacted by the decisions made relating to the Gaston/Garland/Grand intersection. I am writing you today to let you know my opinion on the proposed changes at the Garland/Gaston/Grand ("3G") intersection. We would like to inform you of our support of the process (and subsequent result) surrounding the improvement to the 3G intersection. We believe that the public input process was fair, transparent, and that the result ("Option 2") is representative of the feedback provided by the public from those meetings. We further understand the following:

• There were 4 public input meetings dating back to May 2016

- o These meetings were advertised through direct mail campaigns to nearby residents, posted on social media, neighborhood association pages, and covered by the Lakewood Advocate
- o We feel that adequate notice/coverage was provided by the various groups involved
- "Option 2" was selected by residents who took the time to go to the public input meetings beginning back in 2016
  - o 70% (14 of 20) of the tables chose some version of the "Reverse-T" intersection (8 tables chose Option 2, 3 tables chose Option 4, and 3 tables chose Option 5)
  - o 25% (5 of 20) of the tables voted for Option 1
  - o "Option 1" was among the 5 options presented the first time, but was not selected
- Option 1 would increase the wait time at 3G by 3-4x over Option 2
  - o This will result in people cutting down side streets and overfilling neighborhood streets that were not intended to support the level of traffic
- 70% of the morning traffic currently takes Gaston from Garland
  - o TxDOT has studied Option 1 and Option 2 and does not anticipate any additional traffic being driven onto Gaston from Garland as a result of Option 2 versus Option 1

We support the decision that has been made by the public and TxDOT through the public input process, which is "Option 2".

Please do not delay this much needed enhancement to the 3G intersection any further and continue the process that was selected by local residents during the public input meetings.

Thank you, James Duff

From: Lani Marshall <Lani.Marshall@txdot.gov>
Sent: Tuesday, November 13, 2018 2:08 PM

**To:** Jason Cassady

**Cc:** Christine Polito; Michelle Raglon; Joshua Geyer **Subject:** RE: Gaston/Garland/Grand Intersection; Option #2

#### Mr. Cassady,

Thank you for taking the time and providing us with your comment. Please note that it will be included in the official project documentation.

Sincerely,

Lani Marshall



Lani Marshall, P.E., LEED AP Project Delivery Office/Schematics Development Supervisor (214)319-6585 (Direct)

From: Jason Cassady

Sent: Tuesday, November 13, 2018 2:01 PM

To: Lani Marshall Cc: Jason Cassady

Subject: Gaston/Garland/Grand Intersection; Option #2

This email originated from outside of the organization. Do not click links or open attachments unless you recognize the sender and know the content is safe.

# Dear TxDOT,

My name is Jason Cassady and I am a local resident impacted by the decisions made relating to the Gaston/Garland/Grand intersection. I am writing you today to let you know my opinion on the proposed changes at the Garland/Gaston/Grand ("3G") intersection. We would like to inform you of our support of the process (and subsequent result) surrounding the improvement to the 3G intersection. We believe that the public input process was fair, transparent, and that the result ("Option 2") is representative of the feedback provided by the public from those meetings. We further understand the following:

• There were 4 public input meetings dating back to May 2016

o These meetings were advertised through direct mail campaigns to nearby residents, posted on social media, neighborhood association pages, and covered by the Lakewood Advocate

o We feel that adequate notice/coverage was provided by the various groups involved

- "Option 2" was selected by residents who took the time to go to the public input meetings beginning back in 2016
- o 70% (14 of 20) of the tables chose some version of the "Reverse-T" intersection (8 tables chose Option 2, 3 tables chose Option 4, and 3 tables chose Option 5)
- o 25% (5 of 20) of the tables voted for Option 1
- o "Option 1" was among the 5 options presented the first time, but was not selected
- Option 1 would increase the wait time at 3G by 3-4x over Option 2
- o This will result in people cutting down side streets and overfilling neighborhood streets that were not intended to support the level of traffic
- 70% of the morning traffic currently takes Gaston from Garland

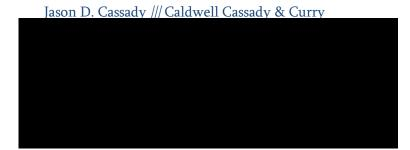
o TxDOT has studied Option 1 and Option 2 and does not anticipate any additional traffic being driven onto Gaston from Garland as a result of Option 2 versus Option 1

We support the decision that has been made by the public and TxDOT through the public input process, which is "Option 2".

Furthermore, we believe that residents in the nearby area are not taking into account the additional car traffic that will occur on side streets if the delays are created by building out option #1. Clearly additional traffic on residential roads is not the solution. Option #2 does not increase traffic on the side residential roads and only keeps the current traffic static on what is already a road where children and neighbors do not play in the front yard. Thank you.

Please do not delay this much needed enhancement to the 3G intersection any further and continue the process that was selected by local residents during the public input meetings.

Thank you,



#### NOTICE OF CONFIDENTIALITY:

The information contained in this e-mail is subject to the ATTORNEY-CLIENT and ATTORNEY WORK PRODUCT PRIVILEGE and is CONFIDENTIAL. It is intended only for the recipient(s) designated above. Any dissemination, distribution, copying, use or reliance upon the information contained in and transmitted with this e-mail by or to anyone other than the recipient(s) designated by the sender is unauthorized and prohibited. If you have received this e-mail in error, please notify the sender by reply immediately. Any e-mail erroneously transmitted to you should be immediately destroyed.

From: Lani Marshall <Lani.Marshall@txdot.gov>
Sent: Tuesday, November 13, 2018 3:34 PM

**To:** Peterson, Jeffrey M.

Cc: Christine Polito; Michelle Raglon; Joshua Geyer

Subject: RE: 3G intersection: Letter in Support of Option #2

**Attachments:** JMP - Option 2 Letter of Support (3G).docx

Mr. Peterson,

Thank you for taking the time and providing us with your comment. Please note that it will be included in the official project documentation.

Sincerely,

Lani Marshall



Lani Marshall, P.E., LEED AP Project Delivery Office/Schematics Development Supervisor (214)319-6585 (Direct)

From: Peterson, Jeffrey M.

Sent: Tuesday, November 13, 2018 12:15 PM

To: Lani Marshall

Subject: 3G intersection: Letter in Support of Option #2

This email originated from outside of the organization. Do not click links or open attachments unless you recognize the sender and know the content is safe.

Please see attached letter. Thanks.

Best regards, Jeff

# Jeffrey M. Peterson

Partner

McGuireWoods LLP



# **McGUIREWOODS**

This e-mail from McGuireWoods may contain confidential or privileged information. If you are not the intended recipient, please advise by return e-mail and delete immediately without reading or forwarding to others.

A Texas Department of Transportation (TxDOT) message



#### LETTER IN SUPPORT OF OPTION #2 GASTON/GARLAND/GRAND INTERSECTION

Dear TxDOT,

My name is Jeffrey M. Peterson, and I live at and unequivocally support Option #2 for the Garland/Gaston/Grand ("3G") intersection. I drive through this intersection multiple times every day. My daily commute takes me down San Rafael Drive where it dead ends into Garland Road, and then south on to Garland Road to the 3G intersection, and onto Gaston. I am definitely impacted by the decisions made relating to the 3G intersection, and I am writing to inform you of my support of the process (and subsequent result) surrounding the improvement to the 3G intersection.

I believe that the public input process was fair and transparent, and that the result ("Option 2") is representative of the feedback provided by the public from those meetings.

I know there have been several public input meetings, dating back to May 2016. I understand that the meetings were advertised through direct mail campaigns to nearby residents, posted on social media, neighborhood association pages, and covered by the Lakewood Advocate. "Option 2" was selected by residents who took the time to go to the public input meetings beginning back in 2016. While I was not at these meetings, I can convey firsthand information about how important this intersection is to hundreds of commuters every day. Gaston Road is the primary east-west route on the south side of White Rock Lake. Dallas has very few natural boundaries (such as rivers, hills, etc.), however White Rock Lake creates such a barrier. Gaston Road, which is a four lane street, was designed to carry traffic from east of the lake through to Lakewood, Lakewood Shopping Center, Baylor Scott & White Hospital, etc.

The goal of residents on Gaston who oppose Option 2 is to send traffic down to I-30. However, this <u>ignores</u> current traffic patterns (with 70% of traffic at that intersection heading onto Gaston rather than down Grand). The residents of Gaston should <u>not</u> be permitted to use TXDOT to change traffic patterns in a manner that solely benefits a small group of residents on Gaston at the price of thousands of commutes. Plus, for many commuters east and north of the 3G intersection (like me), a trip down to I-30 on Grand is not on the way to our destination, let alone convenient.

As the population grows east of White Rock Lake, any action taken by TXDOT or the City of Dallas to impede the traffic flow onto Gaston would create a traffic snarl. I've seen firsthand what happens when there is a lane closed near 3G intersection on Garland Road heading south in the morning. Or when there are red flashing traffic signals at Winstead/Garland. The traffic backs up all the way up San Rafael Drive into Forest Hills, and traffic is backed up heading south on Garland from Garland (the city), Casa Linda, Little Forest Hills, Lake Highlands, etc. The wait times (even as projected) would be ridiculous under Option 1, and many, many commuters would be affected from points north and east of the 3G intersection.

If the "vocal minority" Gaston residents get their way, not only would it put the <u>interests</u> of the very few over the <u>needs</u> of many, it would contravene a fully-vetted process that TXDOT has already been through over a two+ year process. We will not allow this process to be hijacked in such a manner.

I 100% support the decision that has been made by the public and TXDOT through the public input process, which is "Option 2". Please do not delay this much needed enhancement to the 3G intersection any further and continue the process that was selected by local residents during the public input meetings.

Thank you,

Jeffrev M. Peterson

From: Lani Marshall <Lani.Marshall@txdot.gov>
Sent: Tuesday, November 13, 2018 3:26 PM

**To:** Jennifer Warheit

**Cc:** Christine Polito; Michelle Raglon; Joshua Geyer

**Subject:** RE: 3G support

**Attachments:** 3G Letter of Support.pdf

Ms. Warheit,

Thank you for taking the time and providing us with your comment. Please note that it will be included in the official project documentation.

Sincerely,

Lani Marshall



Lani Marshall, P.E., LEED AP Project Delivery Office/Schematics Development Supervisor (214)319-6585 (Direct)

From: Jennifer Warheit

Sent: Tuesday, November 13, 2018 12:38 PM

To: Lani Marshall Subject: 3G support

This email originated from outside of the organization. Do not click links or open attachments unless you recognize the sender and know the content is safe.

Attached, please find my letter of support for option #2.

Jennifer Warheit

# GASTON/GARLAND/GRAND INTERSECTION; OPTION #2

#### Dear TxDOT,

My name is Jennifer Warheit and I am a local resident impacted by the decisions made relating to the Gaston/Garland/Grand intersection. I am writing you today to let you know my opinion on the proposed changes at the Garland/Gaston/Grand ("3G") intersection. We would like to inform you of our support of the process (and subsequent result) surrounding the improvement to the 3G intersection. We believe that the public input process was fair, transparent, and that the result ("Option 2") is representative of the feedback provided by the public from those meetings. We further understand the following:

- There were 4 public input meetings dating back to May 2016
  - o These meetings were advertised through direct mail campaigns to nearby residents, posted on social medio, neighborhood association pages, and covered by the Lokewood Advocate
  - We feel that adequate notice/coverage was provided by the various groups involved
- "Option 2" was selected by residents who took the time to go to the public input meetings beginning back in 2016
  - 70% (14 of 20) of the tables chose some version of the "Reverse-T" intersection (8 tables chose Option 2, 3 tables chose Option 4, and 3 tables chose Option 5)
  - 25% (5 of 20) of the tables voted for Option 1
  - "Option 1" was among the 5 aptions presented the first time, but was not selected
- Option 1 would increase the wait time at 3G by 3-4x aver Option 2
  - o This will result in people cutting down side streets and overfilling neighborhood streets that were not intended to support the level of troffic
- 70% of the morning troffic currently takes Goston from Garland
  - TxDQT has studied Option 1 and Option 2 and does not anticipate any additional traffic being driven onto Gaston from Garland as a result of Option 2 versus Option 1

# We support the decision that has been made by the public and TxDOT through the public input process, which is "Option 2".

Please do not delay this much needed enhancement to the 3G intersection any further and continue the process that was selected by local residents during the public input meetings.

Thank you,

Email to TxDOT: Lani.Marshall@txdot.gov

Mail to TxDOT: TxDOT Dallas District Office - 4777 East Highway 80, Mesquite, Texas 75150

From: Lani Marshall <Lani.Marshall@txdot.gov>
Sent: Tuesday, November 13, 2018 9:52 AM

**To:** Steinberg, Jim

Cc:Christine Polito; Michelle Raglon; Joshua GeyerSubject:RE: 3G\_Letter\_of\_Support\_(Individual).docAttachments:3G\_Letter\_of\_Support\_(Individual).doc

Mr. Steinberg,

Thank you for taking the time and providing us with your comment. Please note that it will be included in the official project documentation.

Sincerely,

Lani Marshall



Lani Marshall, P.E., LEED AP Project Delivery Office/Schematics Development Supervisor (214)319-6585 (Direct)

From: Steinberg, Jim

Sent: Tuesday, November 13, 2018 8:56 AM

To: Lani Marshall

Subject: 3G\_Letter\_of\_Support\_(Individual).doc

This email originated from outside of the organization. Do not click links or open attachments unless you recognize the sender and know the content is safe.

Thank you for your consideration of this issue.

#### Confidentiality Notice:

This communication constitutes an electronic communication within the meaning of the Electronic Communications Privacy Act, 18 U.S.C. Section 2510, and its disclosure is strictly limited to the recipient intended by the sender of this message. This transmission, and any attachments, may contain confidential attorney-client privileged information and attorney work product. If you are not the intended recipient, any disclosure, copying, distribution or use of any of the information contained in or attached to this transmission is STRICTLY PROHIBITED. Please contact us immediately by return e-mail or at 404 815 6500, and destroy the original transmission and its attachments without reading or saving in any manner.

<sup>\*\*\*</sup>DISCLAIMER\*\*\* Per Treasury Department Circular 230: Any U.S. federal tax advice contained in this communication (including any attachments) is not intended or written to be used, and cannot be used, for the purpose of (i) avoiding penalties under the Internal Revenue Code or (ii) promoting, marketing or recommending to another party any transaction or matter addressed herein.

Dear TxDOT,

My name is James Steinberg and my wife and I are local residents impacted by the decisions made relating to the Gaston/Garland/Grand intersection. I am writing you today to let you know my opinion on the proposed changes at the Garland/Gaston/Grand ("3G") intersection. We would like to inform you of our support of the process (and subsequent result) surrounding the improvement to the 3G intersection. We believe that the public input process was fair, transparent, and that the result ("Option 2") is representative of the feedback provided by the public from those meetings. We further understand the following:

### • There were 4 public input meetings dating back to May 2016

- o These meetings were advertised through direct mail campaigns to nearby residents, posted on social media, neighborhood association pages, and covered by the Lakewood Advocate
- o We feel that adequate notice/coverage was provided by the various groups involved

## • "Option 2" was selected by residents who took the time to go to the public input meetings beginning back in 2016

- o 70% (14 of 20) of the tables chose some version of the "Reverse-T" intersection (8 tables chose Option 2, 3 tables chose Option 4, and 3 tables chose Option 5)
- o 25% (5 of 20) of the tables voted for Option 1
- "Option 1" was among the 5 options presented the first time, but was not selected

#### Option 1 would increase the wait time at 3G by 3-4x over Option 2

o This will result in people cutting down side streets and overfilling neighborhood streets that were not intended to support the level of traffic

### 70% of the morning traffic currently takes Gaston from Garland

o TxDOT has studied Option 1 and Option 2 and does not anticipate any additional traffic being driven onto Gaston from Garland as a result of Option 2 versus Option 1

# We support the decision that has been made by the public and TxDOT through the public input process, which is "Option 2".

Please do not delay this much needed enhancement to the 3G intersection any further and continue the process that was selected by local residents during the public input meetings.

mank you,		

Thank you

Email to TxDOT: Lani.Marshall@txdot.gov

From: Johnathon Bingham

Sent: Tuesday, November 13, 2018 2:08 PM

To: Lani Marshall

**Cc:** Christine Polito; Michelle Raglon; Joshua Geyer

**Subject:** Re: 3G\_Letter\_of\_Support\_(Individual)

Thanks. I appreciate everyone taking the time to come out and explain all of this again.

Sent from my iPhone

On Nov 13, 2018, at 2:06 PM, Lani Marshall < Lani.Marshall@txdot.gov > wrote:

Mr. Bingham,

Thank you for taking the time and providing us with your comment. Please note that it will be included in the official project documentation.

Sincerely,

Lani Marshall

<image001.jpg>
Lani Marshall, P.E., LEED AP
Project Delivery Office/Schematics Development Supervisor
(214)319-6585 (Direct)

From: Johnathon Bingham

Sent: Tuesday, November 13, 2018 2:02 PM

To: Lani Marshall

Subject: 3G\_Letter\_of\_Support\_(Individual)

This email originated from outside of the organization. Do not click links or open attachments unless you recognize the sender and know the content is safe.

Please find the attached.

Thanks!
John Bingham

Sent from my iPhone

Dear TxDOT,

My name is Johnathon Bingham, and I am a local resident impacted by the decisions made relating to the Gaston/Garland/Grand intersection. I am writing you today to let you know my opinion on the proposed changes at the Garland/Gaston/Grand ("3G") intersection. We would like to inform you of our support of the process (and subsequent result) surrounding the improvement to the 3G intersection. We believe that the public input process was fair, transparent, and that the result ("Option 2") is representative of the feedback provided by the public from those meetings. We further understand the following:

- There were 4 public input meetings dating back to May 2016
  - These meetings were advertised through direct mail campaigns to nearby residents, posted on social media, neighborhood association pages, and covered by the Lakewood Advocate
  - We feel that adequate notice/coverage was provided by the various groups involved
- "Option 2" was selected by residents who took the time to go to the public input meetings beginning back in 2016
  - 70% (14 of 20) of the tables chose some version of the "Reverse-T" intersection (8 tables chose Option 2, 3 tables chose Option 4, and 3 tables chose Option 5)
  - o 25% (5 of 20) of the tables voted for Option 1
  - "Option 1" was among the 5 options presented the first time, but was not selected
- \* Option 1 would increase the wait time at 3G by 3-4x over Option 2
  - This will result in people cutting down side streets and overfilling neighborhood streets that were not intended to support the level of traffic
- \* 70% of the morning traffic currently takes Gaston from Garland
  - TxDOT has studied Option 1 and Option 2 and does not anticipate any additional traffic being driven onto Gaston from Garland as a result of Option 2 versus Option 1

We support the decision that has been made by the public and TxDOT through the public input process, which is "Option 2".

Please do not delay this much needed enhancement to the 3G intersection any further and continue the process that was selected by local residents during the public input meetings.

Thank you,

Email to TxDOT: Lani.Marshall@txdot.gov

From: Lani Marshall <Lani.Marshall@txdot.gov>
Sent: Tuesday, November 13, 2018 1:50 PM

To:

**Cc:** Christine Polito; Michelle Raglon; Joshua Geyer

**Subject:** RE: 3G Intersection; Option 2

**Attachments:** 3G Intersection Option 2 - K1318.pdf

Mr. & Mrs. Beakley,

Thank you for taking the time and providing us with your comment. Please note that it will be included in the official project documentation.

Sincerely,

Lani Marshall



Lani Marshall, P.E., LEED AP Project Delivery Office/Schematics Development Supervisor (214)319-6585 (Direct)

From: M.J. Beakley

Sent: Tuesday, November 13, 2018 11:17 AM

To: Lani Marshall

Subject: 3G Intersection; Option 2

This email originated from outside of the organization. Do not click links or open attachments unless you recognize the sender and know the content is safe.

Please find attached our signatures indicating our support for Proposition #2 for the Gaston/Garland/Grand Intersection in Dallas. We have been residents of the Forest Hills neighborhood since 2007, and would like to see the problems at this intersection resolved as soon as possible.

We appreciate your efforts and assistance on this project.

Regards,
John & Mary Beakley

Dear TxDOT,

My name is John W Bankley and I am a local resident impacted by the decisions made relating to the Gaston/Garland/Grand intersection. I am writing you today to let you know my opinion on the proposed changes at the Garland/Gaston/Grand ("3G") intersection. We would like to inform you of our support of the process (and subsequent result) surrounding the improvement to the 3G intersection. We believe that the public input process was fair, transparent, and that the result ("Option 2") is representative of the feedback provided by the public from those meetings. We further understand the following:

- There were 4 public input meetings dating back to May 2016
  - These meetings were advertised through direct mail campaigns to nearby residents, posted on social media, neighborhood ossociation pages, and covered by the Lakewood Advocate
  - We feel that adequate notice/coverage was provided by the various groups involved
- "Option 2" was selected by residents who took the time to go to the public input meetings beginning back in 2016
  - 70% (14 of 20) of the tables chose some version of the "Reverse-T" intersection (8 tables chose Option 2, 3 tables chose Option 4, and 3 tables chose Option 5)
  - 25% (5 of 20) of the tables voted for Option 1
  - "Option 1" was among the 5 options presented the first time, but was not selected
- Option 1 would increase the wait time at 3G by 3-4x over Option 2
  - This will result in people cutting down side streets and averfilling neighborhaod streets that were not intended to support the level of traffic
- 70% of the morning traffic currently takes Goston from Gorland
  - TxDOT has studied Option 1 and Option 2 and does not anticipate any additional traffic being driven onto Gaston from Garland as a result of Option 2 versus Option 1

We support the decision that has been made by the public and TxDOT through the public input process, which is "Option 2".

Please do not delay this much needed enhancement to the 3G intersection any further and continue the process that was selected by local residents during the public input meetings.

Thank you,

Email to TxDOT: Lani.Marshall@txdot.gov

Dear TxDOT,

My name is <u>final</u> and I am a local resident impacted by the decisions made relating to the Gaston/Garland/Grand intersection. I am writing you today to let you know my opinion on the proposed changes at the Garland/Gaston/Grand ("3G") intersection. We would like to inform you of our support of the process (and subsequent result) surrounding the improvement to the 3G intersection. We believe that the public input process was fair, transparent, and that the result ("Option 2") is representative of the feedback provided by the public from those meetings. We further understand the following:

- There were 4 public input meetings dating back to May 2016
  - These meetings were advertised through direct mail campaigns to nearby residents, posted on social media, neighborhood association pages, and covered by the Lakewood Advocate
  - We feel that adequate notice/coverage was provided by the various groups involved
- "Option 2" was selected by residents who took the time to go to the public input meetings beginning back in 2016
  - 70% (14 of 20) of the tables chose some version of the "Reverse-T" intersection (8 tables chose Option 2, 3 tables chose Option 4, and 3 tables chose Option 5)
  - o 25% (5 of 20) of the tables voted for Option 1
  - "Option 1" was among the 5 aptions presented the first time, but was not selected
- Option 1 would increase the wait time at 3G by 3-4x over Option 2
  - This will result in people cutting down side streets and overfilling neighborhood streets that were not intended to support the level of traffic
- 70% of the morning traffic currently takes Gaston from Garland
  - TxDOT has studied Option 1 and Option 2 and does not anticipate any additional traffic being driven onto Gaston from Garland as a result of Option 2 versus Option 1

We support the decision that has been made by the public and TxDOT through the public input process, which is "Option 2".

Please do not delay this much needed enhancement to the 3G intersection any further and continue the process that was selected by local residents during the public input meetings.

Thank you

Email to TxDOT: Lani.Marshall@txdot.gov

From: Lani Marshall < Lani.Marshall@txdot.gov>
Sent: Tuesday, November 13, 2018 3:38 PM

To: Jo Kirksey

**Cc:** Christine Polito; Michelle Raglon; Joshua Geyer

**Subject:** RE: Gaston/Garland

**Attachments:** img062.pdf

Ms. Kirksey,

Thank you for taking the time and providing us with your comment. Please note that it will be included in the official project documentation.

Sincerely,

### Lani Marshall



Lani Marshall, P.E., LEED AP Project Delivery Office/Schematics Development Supervisor (214)319-6585 (Direct)

From: Jo Kirksey

Sent: Tuesday, November 13, 2018 11:55 AM

To: Lani Marshall

Subject: Gaston/Garland

This email originated from outside of the organization. Do not click links or open attachments unless you recognize the sender and know the content is safe.

Please find my signed letter to support Option 2 for the Gaston Garland intersection redesign.

Jo Kirksey 8432 San Fernando Way Dallas, TX 75218



Dear	TxDOT,	
	10001	

My name is <u>Jo Kirksey</u> and I am a local resident impacted by the decisions made relating to the Gaston/Garland/Grand intersection. I am writing you today to let you know my opinion on the proposed changes at the Garland/Gaston/Grand ("3G") intersection. We would like to inform you of our support of the process (and subsequent result) surrounding the improvement to the 3G intersection. We believe that the public input process was fair, transparent, and that the result ("Option 2") is representative of the feedback provided by the public from those meetings. We further understand the following:

### There were 4 public input meetings dating back to May 2016

- o These meetings were advertised through direct mail campaigns to nearby residents, posted on social media, neighborhood association pages, and covered by the Lakewood Advocate
- o We feel that adequate notice/coverage was provided by the various groups involved
- "Option 2" was selected by residents who took the time to go to the public input meetings beginning back in 2016
  - o 70% (14 of 20) of the tables chose some version of the "Reverse-T" intersection (8 tables chose Option 2, 3 tables chose Option 4, and 3 tables chose Option 5)
  - o 25% (5 of 20) of the tables voted for Option 1
  - "Option 1" was among the 5 options presented the first time, but was not selected

### Option 1 would increase the wait time at 3G by 3-4x over Option 2

- This will result in people cutting down side streets and overfilling neighborhood streets that were not intended to support the level of traffic
- 70% of the morning traffic currently takes Gaston from Garland
  - TxDOT has studied Option 1 and Option 2 and does not anticipate any odditional traffic being driven onto Gaston from Garland as a result of Option 2 versus Option 1

# We support the decision that has been made by the public and TxDOT through the public input process, which is "Option 2".

Please do not delay this much needed enhancement to the 3G intersection any further and continue the process that was selected by local residents during the public input meetings.

Thank you,

Email to TxDOT: Lani, Marshall@txdot.gov

no Kakay

From: Lani Marshall <Lani.Marshall@txdot.gov>
Sent: Tuesday, November 13, 2018 10:12 AM

**To:** julie koellner

**Cc:** Christine Polito; Michelle Raglon; Joshua Geyer

**Subject:** RE: 3G-in favor of option 2

**Attachments:** 3G\_Letter\_of\_Support\_(Individual).docx

Ms. Koellner,

Thank you for taking the time and providing us with your comment. Please note that it will be included in the official project documentation.

Sincerely,

Lani Marshall



Lani Marshall, P.E., LEED AP Project Delivery Office/Schematics Development Supervisor (214)319-6585 (Direct)

From: julie koellner

Sent: Monday, November 12, 2018 11:19 PM

To: Lani Marshall

Subject: 3G-in favor of option 2

This email originated from outside of the organization. Do not click links or open attachments unless you recognize the sender and know the content is safe.

Hi Lani~

Please see the attached. My family and I support Option 2!

Thank you very much!

Julie Koellner

Dear TxDOT,

My name is Julie Koellner and I am a local resident impacted by the decisions made relating to the Gaston/Garland/Grand intersection. I am writing you today to let you know my opinion on the proposed changes at the Garland/Gaston/Grand ("3G") intersection. We would like to inform you of our support of the process (and subsequent result) surrounding the improvement to the 3G intersection. We believe that the public input process was fair, transparent, and that the result ("Option 2") is representative of the feedback provided by the public from those meetings. We further understand the following:

### There were 4 public input meetings dating back to May 2016

- o These meetings were advertised through direct mail campaigns to nearby residents, posted on social media, neighborhood association pages, and covered by the Lakewood Advocate
- o We feel that adequate notice/coverage was provided by the various groups involved

## • "Option 2" was selected by residents who took the time to go to the public input meetings beginning back in 2016

- o 70% (14 of 20) of the tables chose some version of the "Reverse-T" intersection (8 tables chose Option 2, 3 tables chose Option 4, and 3 tables chose Option 5)
- o 25% (5 of 20) of the tables voted for Option 1
- "Option 1" was among the 5 options presented the first time, but was not selected

#### Option 1 would increase the wait time at 3G by 3-4x over Option 2

• This will result in people cutting down side streets and overfilling neighborhood streets that were not intended to support the level of traffic

### • 70% of the morning traffic currently takes Gaston from Garland

o TxDOT has studied Option 1 and Option 2 and does not anticipate any additional traffic being driven onto Gaston from Garland as a result of Option 2 versus Option 1

# We support the decision that has been made by the public and TxDOT through the public input process, which is "Option 2".

Please do not delay this much needed enhancement to the 3G intersection any further and continue the process that was selected by local residents during the public input meetings.

Thank	you,
-------	------

Julie Koellner

Email to TxDOT: Lani.Marshall@txdot.gov

From: Lani Marshall <Lani.Marshall@txdot.gov>
Sent: Tuesday, November 13, 2018 10:28 AM

**To:** Julie Latchem

Cc:Christine Polito; Michelle Raglon; Joshua GeyerSubject:RE: 3G\_Letter\_of\_Support\_(Individual).docxAttachments:3G\_Letter\_of\_Support\_(Individual).docx

Mrs. & Mr. Latchem,

Thank you for taking the time and providing us with your comment. Please note that it will be included in the official project documentation.

Sincerely,

Lani Marshall



Lani Marshall, P.E., LEED AP Project Delivery Office/Schematics Development Supervisor (214)319-6585 (Direct)

From: Julie Latchem

Sent: Monday, November 12, 2018 8:40 PM

To: Lani Marshall

Subject: 3G\_Letter\_of\_Support\_(Individual).docx

This email originated from outside of the organization. Do not click links or open attachments unless you recognize the sender and know the content is safe.

Please accept this email as our signature for supporting option 2 at the Garland Rd. Grand Ave. intersection.

Sincerely, Julie and Mike Latchem Casa Linda Estates

http://www.foresthillsdallas.org/3G Letter of Support (Individual).docx

Sent from my iPhone

Dear TxDOT,
My name is and I am a local resident impacted by the decisions made relating to the Gaston/Garland/Grand intersection. I am writing you today to let you know my opinion on the proposed changes at the Garland/Gaston/Grand ("3G") intersection. We would like to inform you of our support of the process (and subsequent result) surrounding the improvement to the 3G intersection. We believe that the public input process was fair, transparent, and that the result ("Option 2") is representative of the feedback provided by the public from those meetings. We further understand the following:
There were 4 public input meetings dating back to May 2016
<ul> <li>These meetings were advertised through direct mail campaigns to nearby residents, posted on social media, neighborhood association pages, and covered by the Lakewood Advocate</li> </ul>
<ul> <li>We feel that adequate notice/coverage was provided by the various groups involved</li> </ul>
<ul> <li>"Option 2" was selected by residents who took the time to go to the public input meetings beginning back in 2016</li> </ul>
<ul> <li>70% (14 of 20) of the tables chose some version of the "Reverse-T" intersection (8 tables chose Option 2, 3 tables chose Option 4, and 3 tables chose Option 5)</li> </ul>
o 25% (5 of 20) of the tables voted for Option 1
<ul> <li>"Option 1" was among the 5 options presented the first time, but was not selected</li> </ul>
Option 1 would increase the wait time at 3G by 3-4x over Option 2
<ul> <li>This will result in people cutting down side streets and overfilling neighborhood streets that were not intended to support the level of traffic</li> </ul>
70% of the morning traffic currently takes Gaston from Garland
<ul> <li>TxDOT has studied Option 1 and Option 2 and does not anticipate any additional traffic being driven onto Gaston from Garland as a result of Option 2 versus Option 1</li> </ul>
We support the decision that has been made by the public and TxDOT through the public input process, which is "Option 2".
Please do not delay this much needed enhancement to the 3G intersection any further and continue the process that was selected by local residents during the public input meetings.
Thank you,

Email to TxDOT: Lani.Marshall@txdot.gov

From: Lani Marshall < Lani.Marshall@txdot.gov>
Sent: Tuesday, November 13, 2018 3:30 PM

To: Katie Levy

**Cc:** Christine Polito; Michelle Raglon; Joshua Geyer

**Subject:** RE: Gaston Letter

Ms. Levy,

Thank you for taking the time and providing us with your comment. Please note that it will be included in the official project documentation.

Sincerely,

Lani Marshall



Lani Marshall, P.E., LEED AP Project Delivery Office/Schematics Development Supervisor (214)319-6585 (Direct)

From: Katie Levy

Sent: Tuesday, November 13, 2018 12:17 PM

To: Lani Marshall Subject: Gaston Letter

This email originated from outside of the organization. Do not click links or open attachments unless you recognize the sender and know the content is safe.

Dear TxDOT,

My name is \_\_\_\_\_\_\_ and I am a local resident impacted by the decisions made relating to the Gaston/Garland/Grand intersection. I am writing you today to let you know my opinion on the proposed changes at the Garland/Gaston/Grand ("3G") intersection. We would like to inform you of our support of the process (and subsequent result) surrounding the improvement to the 3G intersection. We believe that the public input process was fair, transparent, and that the result ("Option 2") is representative of the feedback provided by the public from those meetings. We further understand the following:

- There were 4 public input meetings dating back to May 2016
  - o These meetings were advertised through direct mail campaigns to nearby residents, posted on social media, neighborhood association pages, and covered by the Lakewood Advocate
  - o We feel that adequate notice/coverage was provided by the various groups involved

## • "Option 2" was selected by residents who took the time to go to the public input meetings beginning back in 2016

- o 70% (14 of 20) of the tables chose some version of the "Reverse-T" intersection (8 tables chose Option 2, 3 tables chose Option 4, and 3 tables chose Option 5)
- o 25% (5 of 20) of the tables voted for Option 1
- o "Option 1" was among the 5 options presented the first time, but was not selected
- Option 1 would increase the wait time at 3G by 3-4x over Option 2
  - o This will result in people cutting down side streets and overfilling neighborhood streets that were not intended to support the level of traffic
- 70% of the morning traffic currently takes Gaston from Garland
  - o TxDOT has studied Option 1 and Option 2 and does not anticipate any additional traffic being driven onto Gaston from Garland as a result of Option 2 versus Option 1

## We support the decision that has been made by the public and TxDOT through the public input process, which is "Option 2".

Please do not delay this much needed enhancement to the 3G intersection any further and continue the process that was selected by local residents during the public input meetings.

Thank you, Katie Levy	
Sent from my iPhone	
,	***
A Texas Department of Transportation (TxDOT) message	

A Texas Department of Transportation (TXDOT) message



From: Lani Marshall <Lani.Marshall@txdot.gov>
Sent: Tuesday, November 13, 2018 3:29 PM

To: Kellie Everett

**Cc:** Christine Polito; Michelle Raglon; Joshua Geyer **Subject:** RE: Option 2 in east dallas for 3 G road project

Ms. Everett,

Thank you for taking the time and providing us with your comment. Please note that it will be included in the official project documentation.

Sincerely,

Lani Marshall

Lani Marshall, P.E., LEED AP Project Delivery Office/Schematics Development Supervisor (214)319-6585 (Direct)

----Original Message----

From: Kellie Everett

Sent: Tuesday, November 13, 2018 12:27 PM

To: Lani Marshall

Subject: Option 2 in east dallas for 3 G road project

This email originated from outside of the organization. Do not click links or open attachments unless you recognize the sender and know the content is safe.

Gaston/Garland/Grand Intersection; Option #2

#### Dear TxDOT,

My name is Kellie Everett and I am a local resident impacted by the decisions made relating to the Gaston/Garland/Grand intersection. I am writing you today to let you know my opinion on the proposed changes at the Garland/Gaston/Grand ("3G") intersection. We would like to inform you of our support of the process (and subsequent result) surrounding the improvement to the 3G intersection. We believe that the public input process was fair, transparent, and that the result ("Option 2") is representative of the feedback provided by the public from those meetings. We further understand the following:

- There were 4 public input meetings dating back to May 2016
- o These meetings were advertised through direct mail campaigns to nearby residents, posted on social media, neighborhood association pages, and covered by the Lakewood Advocate
- o We feel that adequate notice/coverage was provided by the various groups involved
- "Option 2" was selected by residents who took the time to go to the public input meetings beginning back in 2016 o 70% (14 of 20) of the tables chose some version of the "Reverse-T" intersection (8 tables chose Option 2, 3 tables chose Option 4, and 3 tables chose Option 5)
- o 25% (5 of 20) of the tables voted for Option 1

- o "Option 1" was among the 5 options presented the first time, but was not selected
- Option 1 would increase the wait time at 3G by 3-4x over Option 2
- o This will result in people cutting down side streets and overfilling neighborhood streets that were not intended to support the level of traffic
- 70% of the morning traffic currently takes Gaston from Garland
- o TxDOT has studied Option 1 and Option 2 and does not anticipate any additional traffic being driven onto Gaston from Garland as a result of Option 2 versus Option 1

We support the decision that has been made by the public and TxDOT through the public input process, which is "Option 2".

Please do not delay this much needed enhancement to the 3G intersection any further and continue the process that was selected by local residents during the public input meetings.

Thank you, Kellie Everett

Sent from my iPhone

From: Lani Marshall <Lani.Marshall@txdot.gov>
Sent: Tuesday, November 13, 2018 3:29 PM

To: Kelly Callaway

Cc: Christine Polito; Michelle Raglon; Joshua Geyer

**Subject:** RE: Option 2 Garland/Gaston/Grand Intersection Supporter

**Attachments:** Callaway\_3G\_Letter\_of\_Support.docx

Ms. Callaway,

Thank you for taking the time and providing us with your comment. Please note that it will be included in the official project documentation.

Sincerely,

Lani Marshall



Lani Marshall, P.E., LEED AP Project Delivery Office/Schematics Development Supervisor (214)319-6585 (Direct)

From: Kelly Callaway

Sent: Tuesday, November 13, 2018 12:27 PM

To: Lani Marshall

Cc:

Subject: Option 2 Garland/Gaston/Grand Intersection Supporter

This email originated from outside of the organization. Do not click links or open attachments unless you recognize the sender and know the content is safe.

Dear Ms. Marshall,

My family lives in the Emerald Isles neighborhood next door to the Dallas Arboretum. My wife travels daily to work in the uptown area. As a family we visit Lakewood and lower Greenville often to shop and eat at local restaurants. Option 2 is by the far the best option that would allow us to continue to support local business and travel to work.

Please see the attached, signed letter indicating our support.

### Regards,

Kelly Callaway

.....

A Texas Department of Transportation (TxDOT) message



Dear TxDOT,

My name is <u>Kelly Callaway</u> and I am a local resident impacted by the decisions made relating to the Gaston/Garland/Grand intersection. I am writing you today to let you know my opinion on the proposed changes at the Garland/Gaston/Grand ("3G") intersection. We would like to inform you of our support of the process (and subsequent result) surrounding the improvement to the 3G intersection. We believe that the public input process was fair, transparent, and that the result ("Option 2") is representative of the feedback provided by the public from those meetings. We further understand the following:

### • There were 4 public input meetings dating back to May 2016

- o These meetings were advertised through direct mail campaigns to nearby residents, posted on social media, neighborhood association pages, and covered by the Lakewood Advocate
- We feel that adequate notice/coverage was provided by the various groups involved

## • "Option 2" was selected by residents who took the time to go to the public input meetings beginning back in 2016

- o 70% (14 of 20) of the tables chose some version of the "Reverse-T" intersection (8 tables chose Option 2, 3 tables chose Option 4, and 3 tables chose Option 5)
- o 25% (5 of 20) of the tables voted for Option 1
- o "Option 1" was among the 5 options presented the first time, but was not selected

### Option 1 would increase the wait time at 3G by 3-4x over Option 2

o This will result in people cutting down side streets and overfilling neighborhood streets that were not intended to support the level of traffic

### 70% of the morning traffic currently takes Gaston from Garland

 TxDOT has studied Option 1 and Option 2 and does not anticipate any additional traffic being driven onto Gaston from Garland as a result of Option 2 versus Option 1

# We support the decision that has been made by the public and TxDOT through the public input process, which is "Option 2".

Please do not delay this much needed enhancement to the 3G intersection any further and continue the process that was selected by local residents during the public input meetings.

Thank you,

Email to TxDOT: Lani.Marshall@txdot.gov

1627/1657

From: Lani Marshall < Lani.Marshall@txdot.gov>
Sent: Tuesday, November 13, 2018 10:33 AM

To: Kelly Kemp

**Cc:** Michelle Raglon; Joshua Geyer; Christine Polito

Subject:RE: 3G Letter of support FOR OPTION 2Attachments:3G\_Letter\_of\_Support\_Forest Hills.docx

Kelly,

Thank you for taking the time and providing us with your comment. Please note that it will be included in the official project documentation.

Sincerely,

Lani Marshall



Lani Marshall, P.E., LEED AP Project Delivery Office/Schematics Development Supervisor (214)319-6585 (Direct)

From: Kelly Kemp

Sent: Tuesday, November 13, 2018 10:30 AM

To: Lani Marshall

Subject: 3G Letter of support FOR OPTION 2

This email originated from outside of the organization. Do not click links or open attachments unless you recognize the sender and know the content is safe.

Dear TxDOT,

My name is <u>Kelly Kemp</u> and I am a local resident impacted by the decisions made relating to the Gaston/Garland/Grand intersection. I am writing you today to let you know my opinion on the proposed changes at the Garland/Gaston/Grand ("3G") intersection. We would like to inform you of our support of the process (and subsequent result) surrounding the improvement to the 3G intersection. We believe that the public input process was fair, transparent, and that the result ("Option 2") is representative of the feedback provided by the public from those meetings. We further understand the following:

### There were 4 public input meetings dating back to May 2016

- These meetings were advertised through direct mail campaigns to nearby residents, posted on social media, neighborhood association pages, and covered by the Lakewood Advocate
- o We feel that adequate notice/coverage was provided by the various groups involved

## • "Option 2" was selected by residents who took the time to go to the public input meetings beginning back in 2016

- o 70% (14 of 20) of the tables chose some version of the "Reverse-T" intersection (8 tables chose Option 2, 3 tables chose Option 4, and 3 tables chose Option 5)
- o 25% (5 of 20) of the tables voted for Option 1
- o "Option 1" was among the 5 options presented the first time, but was not selected
- Option 1 would increase the wait time at 3G by 3-4x over Option 2
  - o This will result in people cutting down side streets and overfilling neighborhood streets that were not intended to support the level of traffic
- 70% of the morning traffic currently takes Gaston from Garland
  - TxDOT has studied Option 1 and Option 2 and does not anticipate any additional traffic being driven onto Gaston from Garland as a result of Option 2 versus Option 1

# We support the decision that has been made by the public and TxDOT through the public input process, which is "Option 2".

Please do not delay this much needed enhancement to the 3G intersection any further and continue the process that was selected by local residents during the public input meetings.

Thank you,	
Kelly Kemp	

Dear		

My name is <u>Kelly Kemp</u> and I am a local resident impacted by the decisions made relating to the Gaston/Garland/Grand intersection. I am writing you today to let you know my opinion on the proposed changes at the Garland/Gaston/Grand ("3G") intersection. We would like to inform you of our support of the process (and subsequent result) surrounding the improvement to the 3G intersection. We believe that the public input process was fair, transparent, and that the result ("Option 2") is representative of the feedback provided by the public from those meetings. We further understand the following:

### • There were 4 public input meetings dating back to May 2016

- o These meetings were advertised through direct mail campaigns to nearby residents, posted on social media, neighborhood association pages, and covered by the Lakewood Advocate
- We feel that adequate notice/coverage was provided by the various groups involved

## • "Option 2" was selected by residents who took the time to go to the public input meetings beginning back in 2016

- o 70% (14 of 20) of the tables chose some version of the "Reverse-T" intersection (8 tables chose Option 2, 3 tables chose Option 4, and 3 tables chose Option 5)
- o 25% (5 of 20) of the tables voted for Option 1
- o "Option 1" was among the 5 options presented the first time, but was not selected

### Option 1 would increase the wait time at 3G by 3-4x over Option 2

o This will result in people cutting down side streets and overfilling neighborhood streets that were not intended to support the level of traffic

### 70% of the morning traffic currently takes Gaston from Garland

 TxDOT has studied Option 1 and Option 2 and does not anticipate any additional traffic being driven onto Gaston from Garland as a result of Option 2 versus Option 1

# We support the decision that has been made by the public and TxDOT through the public input process, which is "Option 2".

Please do not delay this much needed enhancement to the 3G intersection any further and continue the process that was selected by local residents during the public input meetings.

Thank you,

Kelly Kemp

Email to TxDOT: Lani.Marshall@txdot.gov

From: Lani Marshall <Lani.Marshall@txdot.gov>
Sent: Tuesday, November 13, 2018 10:22 AM

To: Kelly Lamont

**Cc:** Michelle Raglon; Joshua Geyer; Christine Polito

**Subject:** RE: G3: Support Option 2!!

Ms. Lamont,

Thank you for taking the time and providing us with your comment. Please note that it will be included in the official project documentation.

Sincerely,

Lani Marshall



Lani Marshall, P.E., LEED AP Project Delivery Office/Schematics Development Supervisor (214)319-6585 (Direct)

From: Kelly Lamont

Sent: Monday, November 12, 2018 8:59 PM

To: Lani Marshall

Subject: G3: Support Option 2!!

This email originated from outside of the organization. Do not click links or open attachments unless you recognize the sender and know the content is safe.

### Gaston/Garland/Grand Intersection; Option #2

#### Dear TxDOT.

My name is Kelly Lamont and I am a local resident impacted by the decisions made relating to the Gaston/Garland/Grand intersection. I am writing you today to let you know my opinion on the proposed changes at the Garland/Gaston/Grand ("3G") intersection. We would like to inform you of our support of the process (and subsequent result) surrounding the improvement to the 3G intersection. We believe that the public input process was fair, transparent, and that the result ("Option 2") is representative of the feedback provided by the public from those meetings. We further understand the following:

• There were 4 public input meetings dating back to May 2016

- o These meetings were advertised through direct mail campaigns to nearby residents, posted on social media, neighborhood association pages, and covered by the Lakewood Advocate
- o We feel that adequate notice/coverage was provided by the various groups involved

## • "Option 2" was selected by residents who took the time to go to the public input meetings beginning back in 2016

- o 70% (14 of 20) of the tables chose some version of the "Reverse-T" intersection (8 tables chose Option 2, 3 tables chose Option 4, and 3 tables chose Option 5)
- o 25% (5 of 20) of the tables voted for Option 1
- o "Option 1" was among the 5 options presented the first time, but was not selected
- Option 1 would increase the wait time at 3G by 3-4x over Option 2
  - o This will result in people cutting down side streets and overfilling neighborhood streets that were not intended to support the level of traffic
- 70% of the morning traffic currently takes Gaston from Garland
  - o TxDOT has studied Option 1 and Option 2 and does not anticipate any additional traffic being driven onto Gaston from Garland as a result of Option 2 versus Option 1

# We support the decision that has been made by the public and TxDOT through the public input process, which is "Option 2".

Please do not delay this much needed enhancement to the 3G intersection any further and continue the process that was selected by local residents during the public input meetings.

Thank you, Kelly Lamont

Email to TxDOT: Lani.Marshall@txdot.gov

Mail to TxDOT: TxDOT Dallas District Office - 4777 East Highway 80, Mesquite, Texas 75150

Sent from my iPhone



From: Lani Marshall < Lani.Marshall@txdot.gov>
Sent: Tuesday, November 13, 2018 10:38 AM

To: Korbet Annis

**Cc:** Christine Polito; Michelle Raglon; Joshua Geyer

**Subject:** RE: Gaston intersection; option 2 **Attachments:** Doc - Nov 13 2018 - 10-11 AM.PDF

Mr. Annis,

Thank you for taking the time and providing us with your comment. Please note that it will be included in the official project documentation.

Sincerely,

Lani Marshall



Lani Marshall, P.E., LEED AP Project Delivery Office/Schematics Development Supervisor (214)319-6585 (Direct)

From: Korbet Annis

Sent: Tuesday, November 13, 2018 10:13 AM

To: Lani Marshall

Subject: Gaston intersection; option 2

This email originated from outside of the organization. Do not click links or open attachments unless you recognize the sender and know the content is safe.

Scanned with TurboScan.

Sent from my iPhone

My name is Anni and I am a local resident impacted by the decisions made relating to the Gaston/Garland/Grand intersection. I am writing you today to let you know my opinion on the proposed changes at the Garland/Gaston/Grand ("3G") intersection. We would like to inform you of our support of the process (and subsequent result) surrounding the improvement to the 3G intersection. We believe that the public input process was fair, transparent, and that the result ("Option 2") is representative of the feedback provided by the public from those meetings. We further understand the following:

- There were 4 public input meetings dating back to May 2016
  - These meetings were advertised through direct mail campaigns to nearby residents, posted on social media, neighborhood association pages, and covered by the Lakewood Advocate
  - We feel that adequote notice/coverage was provided by the various groups involved
- "Option 2" was selected by residents who took the time to go to the public input meetings beginning back in 2016
  - 70% (14 of 20) of the tables chose some version of the "Reverse-T" intersection (8 tables chose Option 2, 3 tables chose Option 4, and 3 tables chose Option 5)
  - 25% (5 of 20) of the tables voted for Option 1
  - "Option 1" was among the 5 options presented the first time, but was not selected
- Option 1 would increase the wait time at 3G by 3-4x over Option 2
  - This will result in people cutting down side streets and overfilling neighborhood streets that were not intended to support the level of traffic
- 70% of the morning traffic currently takes Gaston from Garland
  - TxDOT has studied Option 1 and Option 2 and does not onticipate any additional traffic being driven onto Gaston from Garland as a result of Option 2 versus Option 1

We support the decision that has been made by the public and TxDOT through the public input process, which is "Option 2".

Please do not delay this much needed enhancement to the 3G intersection any further and continue the process that was selected by local residents during the public input meetings.

Thank you,

Email to TxDOT: Lani.Marshall@txdot.gov

From: Lani Marshall <Lani.Marshall@txdot.gov>
Sent: Tuesday, November 13, 2018 9:54 AM

To: Kristen N

Cc:Christine Polito; Michelle Raglon; Joshua GeyerSubject:RE: Garland-grand-Gaston. I support option 2

**Attachments:** 2018-11-13 08-50.pdf

Ms. Norton,

Thank you for taking the time and providing us with your comment. Please note that it will be included in the official project documentation.

Sincerely,

Lani Marshall



Lani Marshall, P.E., LEED AP Project Delivery Office/Schematics Development Supervisor (214)319-6585 (Direct)

From: Kristen N

Sent: Tuesday, November 13, 2018 8:53 AM

To: Lani Marshall

Subject: Garland-grand-Gaston. I support option 2

This email originated from outside of the organization. Do not click links or open attachments unless you recognize the sender and know the content is safe.

I support option 2. Please see the note below.

--

Sent from my iPhone

Dear TxDOT.

My name is 15th Model am a local resident impacted by the decisions made relating to the Gaston/Garland/Grand intersection. I am writing you today to let you know my opinion on the proposed changes at the Garland/Gaston/Grand ("3G") intersection. We would like to inform you of our support of the process (and subsequent result) surrounding the improvement to the 3G intersection. We believe that the public input process was fair, transparent, and that the result ("Option 2") is representative of the feedback provided by the public from those meetings. We further understand the following:

- There were 4 public input meetings dating back to May 2016
  - These meetings were advertised through direct mail campaigns to nearby residents, pasted on social media, neighborhood association pages, and covered by the Lakewood Advocate
  - We feel that adequate natice/coverage was provided by the various graups involved
- "Option 2" was selected by residents who took the time to go to the public input meetings beginning back in 2016
  - 70% (14 of 20) of the tables chose some version of the "Reverse-T" intersection (8 tables chose Option 2, 3 tables chose Option 4, and 3 tables chose Option 5)
  - o 25% (5 of 20) of the tables voted for Option 1
  - "Option 1" was among the 5 options presented the first time, but was not selected
- Option 1 would increase the wait time at 3G by 3-4x over Option 2
  - This will result in people cutting down side streets and overfilling neighborhood streets that were not intended to support the level of traffic
- 70% of the morning traffic currently takes Gaston from Garland
  - TxDOT has studied Option 1 and Option 2 and does not anticipate any additional traffic being driven onto Gaston from Garland as a result of Option 2 versus Option 1

We support the decision that has been made by the public and TxDOT through the public input process, which is "Option 2".

Please do not delay this much needed enhancement to the 3G intersection any further and continue the process that was selected by local residents during the public input meetings.

Thank you,

Email to TxDOT: Lani.Marshall@txdot.gov

From: Lani Marshall <Lani.Marshall@txdot.gov>
Sent: Tuesday, November 13, 2018 3:36 PM

**To:** Lance E. Williams

**Cc:** Christine Polito; Michelle Raglon; Joshua Geyer

**Subject:** RE: Gaston/Garland/Grand Intersection; Support of Option #2 **Attachments:** Gaston.Garland.Gran Inter. Option 2 Support Letter.L Williams.pdf

Mr. Williams,

Thank you for taking the time and providing us with your comment. Please note that it will be included in the official project documentation.

Sincerely,

Lani Marshall



Lani Marshall, P.E., LEED AP Project Delivery Office/Schematics Development Supervisor (214)319-6585 (Direct)

From: Lance E. Williams

Sent: Tuesday, November 13, 2018 12:07 PM

To: Lani Marshall

Subject: Gaston/Garland/Grand Intersection; Support of Option #2

This email originated from outside of the organization. Do not click links or open attachments unless you recognize the sender and know the content is safe.

Please see the attached letter in support of Option #2 on this matter. Thank you.

#### -PLEASE VISIT OUR NEW WEBSITE AT RIDDLEANDWILLIAMS.COM-

Lance E. Williams

Riddle & Williams, P.C.

ALITY STATEMENT: This transmission may be: (1) subject to the

Attorney-Client Privilege, (2) an attorney work product, or (3) strictly confidential. If you are not the intended recipient of this message, you may not disclose, print, copy or disseminate this information. If you have received this in error,

please reply and notify the sender (only) and delete the message. Unauthorized interception of this e-mail is a violation of federal criminal law.

......

A Texas Department of Transportation (TxDOT) message



#### Dear TxDOT,

My name is Lance E. Williams and I am a local resident impacted by the decisions made relating to the Gaston/Garland/Grand intersection. I am writing you today to let you know my opinion on the proposed changes at the Garland/Gaston/Grand ("3G") intersection. We would like to inform you of our support of the process (and subsequent result) surrounding the improvement to the 3G intersection. We believe that the public input process was fair, transparent, and that the result ("Option 2") is representative of the feedback provided by the public from those meetings. We further understand the following:

- There were 4 public input meetings dating back to May 2016
  - These meetings were advertised through direct mail campaigns to nearby residents, posted on social media, neighborhood association pages, and covered by the Lakewood Advocate
  - We feel that adequate natice/coverage was provided by the various groups involved
- "Option 2" was selected by residents who took the time to go to the public input meetings beginning back in 2016
  - 70% (14 af 20) of the tables chose some version of the "Reverse-T" intersection (8 tables chose Option 2, 3 tables chose Option 4, and 3 tables chose Option 5)
  - 25% (5 of 20) of the tables voted for Option 1
  - "Option 1" was among the 5 options presented the first time, but was not selected
- Option 1 would Increase the wait time at 3G by 3-4x over Option 2
  - This will result in people cutting down side streets and overfilling neighborhood streets that were not intended to support the level of traffic
- 70% of the morning traffic currently takes Gaston from Garland
  - TxDOT has studied Option 1 and Option 2 and does not anticipate any additional traffic being driven onto Goston from Garland as a result of Option 2 versus Option 1

# We support the decision that has been made by the public and TxDOT through the public input process, which is "Option 2".

Please do not delay this much needed enhancement to the 3G intersection any further and continue the process that was selected by local residents during the public input meetings.

Email to TxDOT: Lani.Marshall@txdot.gov

From: Lani Marshall < Lani.Marshall@txdot.gov>
Sent: Tuesday, November 13, 2018 10:06 AM

**To:** Graham, Laura

**Cc:** Christine Polito; Michelle Raglon; Joshua Geyer **Subject:** RE: In Support of Garland Rd 3G Option 2

Ms. Graham,

Thank you and your husband for taking the time and providing us with your comment. Please note that it will be included in the official project documentation.

Sincerely,

Lani Marshall



Lani Marshall, P.E., LEED AP Project Delivery Office/Schematics Development Supervisor (214)319-6585 (Direct)

From: Graham, Laura

Sent: Tuesday, November 13, 2018 8:09 AM

To: Lani Marshall

Subject: In Support of Garland Rd 3G Option 2

This email originated from outside of the organization. Do not click links or open attachments unless you recognize the sender and know the content is safe.

Hi, Lani,

I'm not able to attend the meeting at the Arboretum this evening, but want to make sure you know that myself and my husband who both live at are in SUPPORT of the 3G OPTION 2.

sincerely, Laura Graham and Kevin Graham

From: Lani Marshall <Lani.Marshall@txdot.gov>
Sent: Tuesday, November 13, 2018 3:19 PM

**To:** Markus, Leigh Ann

Cc:Christine Polito; Michelle Raglon; Joshua GeyerSubject:RE: 3G Letter of Support (Leigh Ann Markus)Attachments:3G\_Letter\_of\_Support\_(Leigh Ann Markus).docx

Ms. Markus,

Thank you for taking the time and providing us with your comment. Please note that it will be included in the official project documentation.

Sincerely,

Lani Marshall



Lani Marshall, P.E., LEED AP Project Delivery Office/Schematics Development Supervisor (214)319-6585 (Direct)

From: Markus, Leigh Ann

Sent: Tuesday, November 13, 2018 1:38 PM

To: Lani Marshall

Subject: 3G Letter of Support (Leigh Ann Markus)

This email originated from outside of the organization. Do not click links or open attachments unless you recognize the sender and know the content is safe.

Cheers,

Leigh Ann Markus

Sr. Manager, Business Development

American Express Global Business Travel

W: amexglobalbusinesstravel.com



Notice: American Express Global Business Travel ("GBT") is a joint venture that is not wholly-owned by American Express Company or any of its subsidiaries ("American Express"). All trademarks and logos of American Express are used under limited license.

Avertissement : American Express Global Business Travel (« GBT ») est une joint-venture qui n'est pas détenue à 100 % par American Express Company ni par l'une de ses filiales (« American Express »). Tous les logos et marques commerciales d'American Express sont soumis à une licence limitée.

.....

A Texas Department of Transportation (TxDOT) message



Dear TxDOT,

My name is Leigh Ann Markus and I am a local resident impacted by the decisions made relating to the Gaston/Garland/Grand intersection. I am writing you today to let you know my opinion on the proposed changes at the Garland/Gaston/Grand ("3G") intersection. We would like to inform you of our support of the process (and subsequent result) surrounding the improvement to the 3G intersection. We believe that the public input process was fair, transparent, and that the result ("Option 2") is representative of the feedback provided by the public from those meetings. We further understand the following:

### • There were 4 public input meetings dating back to May 2016

- o These meetings were advertised through direct mail campaigns to nearby residents, posted on social media, neighborhood association pages, and covered by the Lakewood Advocate
- We feel that adequate notice/coverage was provided by the various groups involved

## • "Option 2" was selected by residents who took the time to go to the public input meetings beginning back in 2016

- o 70% (14 of 20) of the tables chose some version of the "Reverse-T" intersection (8 tables chose Option 2, 3 tables chose Option 4, and 3 tables chose Option 5)
- o 25% (5 of 20) of the tables voted for Option 1
- o "Option 1" was among the 5 options presented the first time, but was not selected

### Option 1 would increase the wait time at 3G by 3-4x over Option 2

 This will result in people cutting down side streets and overfilling neighborhood streets that were not intended to support the level of traffic

### • 70% of the morning traffic currently takes Gaston from Garland

 TxDOT has studied Option 1 and Option 2 and does not anticipate any additional traffic being driven onto Gaston from Garland as a result of Option 2 versus Option 1

# We support the decision that has been made by the public and TxDOT through the public input process, which is "Option 2".

Please do not delay this much needed enhancement to the 3G intersection any further and continue the process that was selected by local residents during the public input meetings.

Thank you,

Lt Markus

Email to TxDOT: Lani.Marshall@txdot.gov

Mail to TxDOT: TxDOT Dallas District Office - 47

From: Lani Marshall <Lani.Marshall@txdot.gov>
Sent: Tuesday, November 13, 2018 10:05 AM

To: Lisa

**Cc:** Christine Polito; Michelle Raglon; Joshua Geyer

**Subject:** RE: Signed letter of support for option #2 Garland/Gaston Rd

Ms. Blount,

Thank you for taking the time and providing us with your comment. Please note that it will be included in the official project documentation.

Sincerely,

Lani Marshall



Lani Marshall, P.E., LEED AP Project Delivery Office/Schematics Development Supervisor (214)319-6585 (Direct)

From: Lisa

Sent: Tuesday, November 13, 2018 8:15 AM

To: Lani Marshall

Subject: Signed letter of support for option #2 Garland/Gaston Rd

This email originated from outside of the organization. Do not click links or open attachments unless you recognize the sender and know the content is safe.

Gaston/Garland/Grand Intersection; Option #2

#### Dear TxDOT,

My name is Lisa A. Blount, and I am a local resident impacted by the decisions made relating to the Gaston/Garland/Grand intersection. I am writing you today to let you know my opinion on the proposed changes at the Garland/Gaston/Grand ("3G") intersection. We would like to inform you of our support of the process (and subsequent result) surrounding the improvement to the 3G intersection. We believe that the public input process was fair, transparent, and that the result ("Option 2") is representative of the feedback provided by the public from those meetings. We further understand the following:

There were 4 public input meetings dating back to May 2016

These meetings were advertised through direct mail campaigns to nearby residents, posted on social media, neighborhood association pages, and covered by the Lakewood Advocate

We feel that adequate notice/coverage was provided by the various groups involved

"Option 2" was selected by residents who took the time to go to the public input meetings beginning back in 2016

70% (14 of 20) of the tables chose some version of the "Reverse-T" intersection (8 tables chose Option 2, 3 tables chose Option 4, and 3 tables chose Option 5)

25% (5 of 20) of the tables voted for Option 1

"Option 1" was among the 5 options presented the first time, but was not selected

Option 1 would increase the wait time at 3G by 3-4x over Option 2

This will result in people cutting down side streets and overfilling neighborhood streets that were not intended to support the level of traffic

70% of the morning traffic currently takes Gaston from Garland

TxDOT has studied Option 1 and Option 2 and does not anticipate any additional traffic being driven onto Gaston from Garland as a result of Option 2 versus Option 1

We support the decision that has been made by the public and TxDOT through the public input process, which is "Option 2".

Please do not delay this much needed enhancement to the 3G intersection any further and continue the process that was selected by local residents during the public input meetings.

Thank you,

A Texas Department of Transportation (TXDOT) message

#EndTheStreakTX

From: Lani Marshall <Lani.Marshall@txdot.gov>
Sent: Tuesday, November 13, 2018 10:24 AM

To: Lisa Fontane

**Cc:** Christine Polito; Michelle Raglon; Joshua Geyer

**Subject:** RE: Option #2

**Attachments:** new doc 2018-11-12 20.52.40.pdf

Ms. Fontane,

Thank you for taking the time and providing us with your comment. Please note that it will be included in the official project documentation.

Sincerely,

Lani Marshall



Lani Marshall, P.E., LEED AP Project Delivery Office/Schematics Development Supervisor (214)319-6585 (Direct)

From: Lisa Fontane

Sent: Monday, November 12, 2018 8:55 PM

To: Lani Marshall Subject: Option #2

This email originated from outside of the organization. Do not click links or open attachments unless you recognize the sender and know the content is safe.

Sent from my iPhone

Dear TxDOT,
Dear TxDOT, My name is Sa ton and I am a loca resident impacted by the decisions made relating to the
resident impacted by the decisions made relating to the
Gaston/Garland/Grand intersection. I am writing you today to
let you know my opinion on the proposed changes at the
Garland/Gaston/Grand ("3G") intersection. We would like to
inform you of our support of the process (and subsequent result
surrounding the improvement to the 3G intersection. We believ
that the public input process was fair, transparent, and that th
result ("Option 2") is representative of the feedback provided b
the public from those meetings. We further understand the
following:

- There were 4 public input meetings dating back to May 2016
  - These meetings were advertised through direct mail campaigns to nearby residents, posted on social media, neighborhood association pages, and covered by the Lakewood Advocate
  - We feel that adequate notice/coverage was provided by the various groups involved
- "Option 2" was selected by residents who took the time to go to the public input meetings beginning back in 2016
  - 70% (14 of 20) of the tables chose some version of the "Reverse-T" intersection (8 tables chose Option 2, 3 tables chose Option 4, and 3 tables chose Option 5)
  - o 25% (5 of 20) of the tables voted for Option 1
  - "Option 1" was among the 5 options presented the first time, but was not selected
- Option 1 would increase the wait time at 3G by 3-4x over Option 2
  - This will result in people cutting down side streets and overfilling neighborhood streets that were not intended to support the level of traffic
- 70% of the morning traffic currently takes Gaston from Garland
  - TxDOT has studied Option 1 and Option 2 and does not anticipate any additional traffic being driven onto Gaston from Garland as a result of Option 2 versus Option 1

We support the decision that has been made by the public and TxDOT through the public input process, which is "Option 2".

Please do not delay this much needed enhancement to the 3G intersection any further and continue the process that was selected by local residents during the public input meetings.

Thank you,

From: Lani Marshall <Lani.Marshall@txdot.gov>
Sent: Tuesday, November 13, 2018 3:24 PM

To: Lisa Leffingwell

**Cc:** Christine Polito; Michelle Raglon; Joshua Geyer

Subject:RE: 3G letterAttachments:0269\_001.pdf

Ms. Leffingwell,

Thank you for taking the time and providing us with your comment. Please note that it will be included in the official project documentation.

Sincerely,

Lani Marshall



Lani Marshall, P.E., LEED AP Project Delivery Office/Schematics Development Supervisor (214)319-6585 (Direct)

From: Lisa Leffingwell

Sent: Tuesday, November 13, 2018 12:52 PM

To: Lani Marshall Subject: RE: 3G letter

This email originated from outside of the organization. Do not click links or open attachments unless you recognize the sender and know the content is safe.

Please see the attached letter for this evening's meeting.

Thanks!

Lisa Leffingwell

### Begin forwarded message:

From:

Subject: Attached Image

**Date:** November 13, 2018 at 12:38:41 PM CST

To: Lisa

......

A Texas Department of Transportation (TxDOT) message



Dear TxDOT.

My name is \_\_\_\_\_\_\_\_ and I am a local resident impacted by the decisions made relating to the Gaston/Garland/Grand intersection. I am writing you today to let you know my opinion on the proposed changes at the Garland/Gaston/Grand ("3G") intersection. We would like to inform you of our support of the process (and subsequent result) surrounding the improvement to the 3G intersection. We believe that the public input process was fair, transparent, and that the result ("Option 2") is representative of the feedback provided by the public from those meetings. We further understand the following:

#### There were 4 public input meetings dating back to May 2016.

- These meetings were advertised through direct mail campaigns to nearby residents, posted
  on social media, neighborhood association pages, and covered by the Lahoused Advecate
- We feel that adequate notice/coverage was provided by the various groups involved

## "Option 2" was selected by residents who took the time to go to the public input meetings beginning back in 2016.

- 70% (14 of 20) of the tables chose some version of the "Reverse-T" intersection (8 tables chose Option 2, 3 tables chose Option 4, and 3 tables chose Option 5)
- 25% (5 of 20) of the tables voted for Option 1
- "Option 1" was among the 5 options presented the first time, but was not selected

### Option 1 would increase the wait time at 3G by 3-4x over Option 2

 This will result in people cutting down side streets and overfilling neighborhood streets that were not intended to support the level of traffic

### 70% of the morning traffic currently drives to Gaston from Garland

 TxDOT has studied Option 1 and Option 2 and does not anticipate any additional traffic being driven onto Gaston from Garland as a result of Option 2 versus Option 1

We support the decision that has been made by the public and TxDOT through the public input process, which is "Option 2". Please do not delay this much needed enhancement to the 3G intersection any further and continue the process that was selected by local residents during the public input meetings.

Thank you,

From: Lani Marshall < Lani.Marshall@txdot.gov>
Sent: Tuesday, November 13, 2018 3:20 PM

To: Marci Novak

**Cc:** Christine Polito; Michelle Raglon; Joshua Geyer

Subject:RE: Gaston/Garland/Grand Intersection: Supporting Option 2Attachments:GastonGarlandGrand Intersection. Supporting Option 2.docx

Ms. Novak,

Thank you for taking the time and providing us with your comment. Please note that it will be included in the official project documentation.

Sincerely,

Lani Marshall



Lani Marshall, P.E., LEED AP Project Delivery Office/Schematics Development Supervisor (214)319-6585 (Direct)

From: Marci Novak

Sent: Tuesday, November 13, 2018 1:35 PM

To: Lani Marshall

Subject: Gaston/Garland/Grand Intersection: Supporting Option 2

This email originated from outside of the organization. Do not click links or open attachments unless you recognize the sender and know the content is safe.

Dear Ms. Marshall,

Attached is my letter in support of Option 2.

Thank you, Marci Novak Forest Hills

Dear TxDOT,

My name is Marci Novak and I am a local resident impacted by the decisions made relating to the Gaston/Garland/Grand intersection. I am writing you today to let you know my opinion on the proposed changes at the Garland/Gaston/Grand ("3G") intersection. We would like to inform you of our support of the process (and subsequent result) surrounding the improvement to the 3G intersection. We believe that the public input process was fair, transparent, and that the result ("Option 2") is representative of the feedback provided by the public from those meetings. We further understand the following:

### • There were 4 public input meetings dating back to May 2016

- o These meetings were advertised through direct mail campaigns to nearby residents, posted on social media, neighborhood association pages, and covered by the Lakewood Advocate
- We feel that adequate notice/coverage was provided by the various groups involved

# • "Option 2" was selected by residents who took the time to go to the public input meetings beginning back in 2016

- o 70% (14 of 20) of the tables chose some version of the "Reverse-T" intersection (8 tables chose Option 2, 3 tables chose Option 4, and 3 tables chose Option 5)
- 25% (5 of 20) of the tables voted for Option 1
- o "Option 1" was among the 5 options presented the first time, but was not selected

### Option 1 would increase the wait time at 3G by 3-4x over Option 2

• This will result in people cutting down side streets and overfilling neighborhood streets that were not intended to support the level of traffic

### • 70% of the morning traffic currently takes Gaston from Garland

 TxDOT has studied Option 1 and Option 2 and does not anticipate any additional traffic being driven onto Gaston from Garland as a result of Option 2 versus Option 1

# We support the decision that has been made by the public and TxDOT through the public input process, which is "Option 2".

Please do not delay this much needed enhancement to the 3G intersection any further and continue the process that was selected by local residents during the public input meetings.

Thank you,

Marci Novak

Email to TxDOT: Lani.Marshall@txdot.gov

From: Lani Marshall <Lani.Marshall@txdot.gov>
Sent: Tuesday, November 13, 2018 10:16 AM

To: Mark Platt

**Cc:** Christine Polito; Michelle Raglon; Joshua Geyer **Subject:** RE: Gaston/Garland/Grand Intersection; Option #2

**Attachments:** 3G Letter of Support -mp.pdf

Mr. Platt,

Thank you for taking the time and providing us with your comment. Please note that it will be included in the official project documentation.

Sincerely,

Lani Marshall



Lani Marshall, P.E., LEED AP Project Delivery Office/Schematics Development Supervisor (214)319-6585 (Direct)

From: Mark Platt

Sent: Monday, November 12, 2018 9:43 PM

To: Lani Marshall

Subject: Gaston/Garland/Grand Intersection; Option #2

This email originated from outside of the organization. Do not click links or open attachments unless you recognize the sender and know the content is safe.

Thanks for spearheading this.

Signed doc attached.

### KENDALL

Mark K. Platt Kendall Creative

design agency

Dear TxDOT,

My name is <u>Mark Platt</u> and I am a local resident impacted by the decisions made relating to the Gaston/Garland/Grand intersection. I am writing you today to let you know my opinion on the proposed changes at the Garland/Gaston/Grand ("3G") intersection. We would like to inform you of our support of the process (and subsequent result) surrounding the improvement to the 3G intersection. We believe that the public input process was fair, transparent, and that the result ("Option 2") is representative of the feedback provided by the public from those meetings. We further understand the following:

### • There were 4 public input meetings dating back to May 2016

- o These meetings were advertised through direct mail campaigns to nearby residents, posted on social media, neighborhood association pages, and covered by the Lakewood Advocate
- o We feel that adequate notice/coverage was provided by the various groups involved

## • "Option 2" was selected by residents who took the time to go to the public input meetings beginning back in 2016

- o 70% (14 of 20) of the tables chose some version of the "Reverse-T" intersection (8 tables chose Option 2, 3 tables chose Option 4, and 3 tables chose Option 5)
- o 25% (5 of 20) of the tables voted for Option 1
- o "Option 1" was among the 5 options presented the first time, but was not selected

### Option 1 would increase the wait time at 3G by 3-4x over Option 2

 This will result in people cutting down side streets and overfilling neighborhood streets that were not intended to support the level of traffic

### • 70% of the morning traffic currently takes Gaston from Garland

 TxDOT has studied Option 1 and Option 2 and does not anticipate any additional traffic being driven onto Gaston from Garland as a result of Option 2 versus Option 1

# We support the decision that has been made by the public and TxDOT through the public input process, which is "Option 2".

Please do not delay this much needed enhancement to the 3G intersection any further and continue the process that was selected by local residents during the public input meetings.

Thank you,

Email to TxDOT: Lani.Marshall@txdot.gov

206

From: Lani Marshall <Lani.Marshall@txdot.gov>
Sent: Tuesday, November 13, 2018 9:50 AM

To: Mary Daniel

**Cc:** Christine Polito; Michelle Raglon; Joshua Geyer

**Subject:** RE: option 2 form from mary daniel

**Attachments:** option2form.pdf

Ms. Daniel,

Thank you for taking the time and providing us with your comment. Please note that it will be included in the official project documentation.

Sincerely,

Lani Marshall



Lani Marshall, P.E., LEED AP Project Delivery Office/Schematics Development Supervisor (214)319-6585 (Direct)

From: Mary Daniel

Sent: Tuesday, November 13, 2018 9:20 AM

To: Lani Marshall; Mary Daniel

Subject: option 2 form from mary daniel

This email originated from outside of the organization. Do not click links or open attachments unless you recognize the sender and know the content is safe.

Dear TxDOT.

My name is Mill and I am a local resident impacted by the decisions made relating to the Gaston/Garland/Grand intersection. I am writing you today to let you know my opinion on the proposed changes at the Garland/Gaston/Grand ("3G") intersection. We would like to inform you of our support of the process (and subsequent result) surrounding the improvement to the 3G intersection. We believe that the public input process was fair, transparent, and that the result ("Option 2") is representative of the feedback provided by the public from those meetings. We further understand the following:

### There were 4 public input meetings dating back ta May 2016

- These meetings were advertised through direct mail campaigns to nearby residents, posted on social media, neighborhood association pages, and covered by the Lakewood Advocate
- o We feel that adequate notice/coverage was provided by the various groups involved

### "Option 2" was selected by residents who took the time to go to the public input meetings beginning back in 2016

- o 70% (14 of 20) of the tobles chose some version of the "Reverse-T" intersection (8 tables chose Option 2, 3 tables chose Option 4, and 3 tables chose Option 5)
- o 25% (5 of 20) of the tables voted for Option 1
- o "Option 1" was among the 5 options presented the first time, but was not selected

#### Option 1 would increase the wait time at 3G by 3-4x over Option 2

 This will result in people cutting down side streets and overfilling neighborhood streets that were not intended to support the level of traffic

### 70% of the morning traffic currently takes Gaston from Garland

o TxDOT has studied Option 1 and Option 2 and does not anticipate any additional traffic being driven onto Gaston from Garland as a result of Option 2 versus Option 1

# We support the decision that has been made by the public and TxDOT through the public input process, which is "Option 2".

Please do not delay this much needed enhancement to the 3G intersection any further and continue the process that was selected by local residents during the public input meetings.

Thank you,

Email to TxDOT: Lani.Marshall@txdot.gov

From: Lani Marshall < Lani.Marshall@txdot.gov>
Sent: Tuesday, November 13, 2018 3:16 PM

**To:** Mary Jane Dietz

**Cc:** Michelle Raglon; Christine Polito; Joshua Geyer

**Subject:** RE: Gaston/Garland/Grand Intersection

Ms. Dietz,

Thank you for taking the time and providing us with your comment. Please note that it will be included in the official project documentation.

Sincerely,

Lani Marshall



Lani Marshall, P.E., LEED AP Project Delivery Office/Schematics Development Supervisor (214)319-6585 (Direct)

From: Mary Jane Dietz

Sent: Tuesday, November 13, 2018 1:55 PM

To: Lani Marshall

Subject: Gaston/Garland/Grand Intersection

This email originated from outside of the organization. Do not click links or open attachments unless you recognize the sender and know the content is safe.

### Gaston/Garland/Grand Intersection; Option #2

Dear TxDOT,

My name is \_Mary Jane Dietz\_\_\_ and I am a local resident impacted by the decisions made relating to the Gaston/Garland/Grand intersection. I am writing you today to let you know my opinion on the proposed changes at the Garland/Gaston/Grand ("3G") intersection. We would like to inform you of our support of the process (and subsequent result) surrounding the improvement to the 3G intersection. We believe that the public input process was fair, transparent, and that the result ("Option 2") is representative of the feedback provided by the public from those meetings. We further understand the following:

• There were 4 public input meetings dating back to May 2016

o These meetings were advertised through direct mail campaigns to nearby residents, posted on social media, neighborhood association pages, and covered by the Lakewood Advocate

o We feel that adequate notice/coverage was provided by the various groups involved

## • "Option 2" was selected by residents who took the time to go to the public input meetings beginning back in 2016

- o 70% (14 of 20) of the tables chose some version of the "Reverse-T" intersection (8 tables chose Option 2, 3 tables chose Option 4, and 3 tables chose Option 5)
- o 25% (5 of 20) of the tables voted for Option 1
- o "Option 1" was among the 5 options presented the first time, but was not selected
- Option 1 would increase the wait time at 3G by 3-4x over Option 2
  - o This will result in people cutting down side streets and overfilling neighborhood streets that were not intended to support the level of traffic
- 70% of the morning traffic currently takes Gaston from Garland
  - o TxDOT has studied Option 1 and Option 2 and does not anticipate any additional traffic being driven onto Gaston from Garland as a result of Option 2 versus Option 1

We support the decision that has been made by the public and TxDOT through the public input process, which is "Option 2".

Please do not delay this much needed enhancement to the 3G intersection any further and continue the process that was selected by local residents during the public input meetings.

Thank you,

Mary Jane Dietz

Sent from my iPhone

A Texas Department of Transportation (TxDOT) message

**#EndTheStreakTX** 

From: Lani Marshall <Lani.Marshall@txdot.gov>
Sent: Tuesday, November 13, 2018 3:21 PM

To: Megan

**Cc:** Christine Polito; Michelle Raglon; Joshua Geyer

**Subject:** RE: 3G area - Option 2

Ms. Fears,

Thank you for taking the time and providing us with your comment. Please note that it will be included in the official project documentation.

Sincerely,

Lani Marshall



Lani Marshall, P.E., LEED AP Project Delivery Office/Schematics Development Supervisor (214)319-6585 (Direct)

From: Megan

Sent: Tuesday, November 13, 2018 1:19 PM

To: Lani Marshall

Subject: 3G area - Option 2

This email originated from outside of the organization. Do not click links or open attachments unless you recognize the sender and know the content is safe.

Dear TxDOT,

My name is Megan Fears and I am a local resident impacted by the decisions made relating to the Gaston/Garland/Grand intersection. I am writing you today to let you know my opinion on the proposed changes at the Garland/Gaston/Grand ("3G") intersection. We would like to inform you of our support of the process (and subsequent result) surrounding the improvement to the 3G intersection. We believe that the public input process was fair, transparent, and that the result ("Option 2") is representative of the feedback provided by the public from those meetings. We further understand the following:

• There were 4 public input meetings dating back to May 2016

o These meetings were advertised through direct mail campaigns to nearby residents, posted on social media, neighborhood association pages, and covered by the Lakewood Advocate

o We feel that adequate notice/coverage was provided by the various groups involved

## • "Option 2" was selected by residents who took the time to go to the public input meetings beginning back in 2016

- o 70% (14 of 20) of the tables chose some version of the "Reverse-T" intersection (8 tables chose Option 2, 3 tables chose Option 4, and 3 tables chose Option 5)
- o 25% (5 of 20) of the tables voted for Option 1
- o "Option 1" was among the 5 options presented the first time, but was not selected
- Option 1 would increase the wait time at 3G by 3-4x over Option 2
  - o This will result in people cutting down side streets and overfilling neighborhood streets that were not intended to support the level of traffic
- 70% of the morning traffic currently takes Gaston from Garland

o TxDOT has studied Option 1 and Option 2 and does not anticipate any additional traffic being driven onto Gaston from Garland as a result of Option 2 versus Option 1

## We support the decision that has been made by the public and TxDOT through the public input process, which is "Option 2".

Please do not delay this much needed enhancement to the 3G intersection any further and continue the process that was selected by local residents during the public input meetings.

Thank you,	
Megan Fears	
Sent from my iPhone	
<b>x</b> ·	

From: Lani Marshall <Lani.Marshall@txdot.gov>
Sent: Tuesday, November 13, 2018 10:29 AM

**To:** Meredith Zapata

**Cc:** Christine Polito; Michelle Raglon; Joshua Geyer

Subject:RE: 3G Letter of SupportAttachments:3GLetterofSupport.pdf

Ms. Zapata,

Thank you for taking the time and providing us with your comment. Please note that it will be included in the official project documentation.

Sincerely,

Lani Marshall



Lani Marshall, P.E., LEED AP Project Delivery Office/Schematics Development Supervisor (214)319-6585 (Direct)

From: Meredith Zapata

Sent: Monday, November 12, 2018 8:26 PM

To: Lani Marshall

Subject: 3G Letter of Support

This email originated from outside of the organization. Do not click links or open attachments unless you recognize the sender and know the content is safe.

I am a resident of Forest Hills near the 3G intersection and am attaching my letter in support of Option 2.

Thank you, Meredith Zapata



Dear TxDOT.

My name is weakly and I am a local resident impacted by the decisions made relating to the Gaston/Garland/Grand intersection. I am writing you today to let you know my opinion on the proposed changes at the Garland/Gaston/Grand ("3G") intersection. We would like to inform you of our support of the process (and subsequent result) surrounding the improvement to the 3G intersection. We believe that the public input process was fair, transparent, and that the result ("Option 2") is representative of the feedback provided by the public from those meetings. We further understand the following:

### There were 4 public input meetings dating back to May 2016

- These meetings were advertised through direct mail campaigns to nearby residents, posted on social media, neighborhood associotion pages, and covered by the Lakewood Advocate
- We feel that adequate notice/coverage was provided by the various groups involved

### "Option 2" was selected by residents who took the time to go to the public input meetings beginning back in 2016

- 70% (14 of 20) of the tables chose same version of the "Reverse-T" intersection (8 tables chose Option 2, 3 tables chose Option 4, and 3 tables chose Option 5)
- 25% (5 of 20) of the tables voted for Option 1
- O "Option 1" was among the 5 options presented the first time, but was not selected

### Option 1 would increase the wait time at 3G by 3-4x over Option 2

 This will result in people cutting down side streets and overfilling neighborhood streets that were not intended to support the level of traffic

### 70% of the morning traffic currently takes Gaston from Garland

 TxDOT has studied Option 1 and Option 2 and does not anticipate any additional traffic being driven onto Gaston from Garland as a result of Option 2 versus Option 1

# We support the decision that has been made by the public and TxDOT through the public input process, which is "Option 2".

Please do not delay this much needed enhancement to the 3G intersection any further and continue the process that was selected by local residents during the public input meetings.

Thank you,

Email to TxDOT: Lani.Marshall@txdot.gov

From: Lani Marshall <Lani.Marshall@txdot.gov>
Sent: Tuesday, November 13, 2018 10:03 AM

To: Hartmann, Michael

Cc:Kimber Hartmann; Christine Polito; Michelle Raglon; Joshua GeyerSubject:RE: Support for Option 2 - Garland/Grand/Gaston intersectionAttachments:Hartmann-Gaston-Garland-Grand-Intersection-Opt2-Support.pdf

Mr. & Mrs. Hartmann,

Thank you for taking the time and providing us with your comment. Please note that it will be included in the official project documentation.

Sincerely,

Lani Marshall



Lani Marshall, P.E., LEED AP Project Delivery Office/Schematics Development Supervisor (214)319-6585 (Direct)

From: Hartmann, Michael

Sent: Tuesday, November 13, 2018 8:27 AM

To: Lani Marshall Cc: Kimber Hartmann

Subject: Support for Option 2 - Garland/Grand/Gaston intersection

This email originated from outside of the organization. Do not click links or open attachments unless you recognize the sender and know the content is safe.

Hello Lani -

Attached are our letters of support for option 2.

Thanks,

Michael and Kimber Hartmann

Dear TxDOT,

My name is Kuplow Hamawa and I am a local resident impacted by the decisions made relating to the Gaston/Garland/Grand intersection. I am writing you today to let you know my opinion on the proposed changes at the Garland/Gaston/Grand ("3G") intersection. We would like to inform you of our support of the process (and subsequent result) surrounding the improvement to the 3G intersection. We believe that the public input process was fair, transparent, and that the result ("Option 2") is representative of the feedback provided by the public from those meetings. We further understand the following:

- There were 4 public input meetings dating back to May 2016
  - These meetings were advertised through direct mail campaigns to nearby residents, posted on social media, neighborhood association pages, and covered by the Lakewood Advocate
  - We feel that adequate notice/coverage was provided by the various groups involved
- "Option 2" was selected by residents who took the time to go to the public input meetings beginning back in 2016
  - o 70% (14 of 20) of the tables chose some version of the "Reverse-T" intersection (8 tables chose Option 2, 3 tables chose Option 4, and 3 tables chose Option 5)
  - o 25% (5 of 20) of the tables voted for Option 1
  - o "Option 1" was among the 5 options presented the first time, but was not selected
- Option 1 would increase the wait time at 3G by 3-4x over Option 2
  - This will result in people cutting down side streets and overfilling neighborhood streets that were not intended to support the level of traffic
- 70% of the morning traffic currently takes Gaston from Garland
  - TxDOT has studied Option 1 and Option 2 and does not anticipate any additional traffic being driven onto Gaston from Garland as a result of Option 2 versus Option 1

We support the decision that has been made by the public and TxDOT through the public input process, which is "Option 2".

Please do not delay this much needed enhancement to the 3G intersection any further and continue the process that was selected by local residents during the public input meetings.

Thank you,

Email to TxDOT: Lani.Marshall@txdot.gov

Dear TxDOT,

My name is Michael Harmand I am a local resident impacted by the decisions made relating to the Gaston/Garland/Grand intersection. I am writing you today to let you know my opinion on the proposed changes at the Garland/Gaston/Grand ("3G") intersection. We would like to inform you of our support of the process (and subsequent result) surrounding the improvement to the 3G intersection. We believe that the public input process was fair, transparent, and that the result ("Option 2") is representative of the feedback provided by the public from those meetings. We further understand the following:

### There were 4 public input meetings dating back to May 2016

- These meetings were advertised through direct mail campaigns to nearby residents, posted on social media, neighborhood association pages, and covered by the Lakewood Advocate
- We feel that adequate notice/coverage was provided by the various groups involved

## • "Option 2" was selected by residents who took the time to go to the public input meetings beginning back in 2016

- o 70% (14 of 20) of the tables chose some version of the "Reverse-T" intersection (8 tables chose Option 2, 3 tables chose Option 4, and 3 tables chose Option 5)
- o 25% (5 of 20) of the tables voted for Option 1
- o "Option 1" was among the 5 options presented the first time, but was not selected

#### Option 1 would increase the wait time at 3G by 3-4x over Option 2

o This will result in people cutting down side streets and overfilling neighborhood streets that were not intended to support the level of traffic

### 70% of the morning traffic currently takes Gaston from Garland

 TxDOT has studied Option 1 and Option 2 and does not anticipate any additional traffic being driven onto Gaston from Garland as a result of Option 2 versus Option 1

# We support the decision that has been made by the public and TxDOT through the public input process, which is "Option 2".

Please do not delay this much needed enhancement to the 3G intersection any further and continue the process that was selected by local residents during the public input meetings.

Thank you,

Email to TxDOT: Lani.Marshall@txdot.gov

Tulul That

From: Lani Marshall < Lani.Marshall@txdot.gov>
Sent: Tuesday, November 13, 2018 10:19 AM

To: Michael Holter

**Cc:** Christine Polito; Michelle Raglon; Joshua Geyer

**Subject:** RE: Letter in support of 3G option 2

Attachments: Doc Nov 12, 2018, 2122.pdf

Mr. Holter,

Thank you for taking the time and providing us with your comment. Please note that it will be included in the official project documentation.

Sincerely,

Lani Marshall



Lani Marshall, P.E., LEED AP Project Delivery Office/Schematics Development Supervisor (214)319-6585 (Direct)

From: Michael Holter

Sent: Monday, November 12, 2018 9:27 PM

To: Lani Marshall

Subject: Letter in support of 3G option 2

This email originated from outside of the organization. Do not click links or open attachments unless you recognize the sender and know the content is safe.

Michael Holter Holter Homes, Inc

Dear TxDOT,
My name is Michael Holt and I am a local resident impacted by the decisions made relating to the Gaston/Garland/Grand intersection. I am writing you today to let you know my opinion on the proposed changes at the Garland/Gaston/Grand ("3G") intersection. We would like to inform you of our support of the process (and subsequent result) surrounding the improvement to the 3G intersection. We believe that the public input process was fair, transparent, and that the result ("Option 2") is representative of the feedback provided by the public from those meetings. We further understand the following:

- There were 4 public input meetings dating back to May 2016
  - These meetings were advertised through direct mail campaigns to nearby residents, posted on social media, neighborhood association pages, and covered by the Lakewood Advocate
  - We feel that adequate notice/coverage was provided by the various groups involved
- "Option 2" was selected by residents who took the time to go to the public input meetings beginning back in 2016
  - 70% (14 of 20) of the tables chose some version of the "Reverse-T" intersection (8 tables chose Option 2, 3 tables chose Option 4, and 3 tables chose Option 5)
  - o 25% (5 of 20) of the tables voted for Option 1
  - "Option 1" was among the 5 options presented the first time, but was not selected
- Option 1 would increase the wait time at 3G by 3-4x over Option 2
  - This will result in people cutting down side streets and overfilling neighborhood streets that were not intended to support the level of traffic
- 70% of the morning traffic currently takes Gaston from Garland
  - TxDOT has studied Option 1 and Option 2 and does not anticipate any additional traffic being driven onto Gaston from Garland as a result of Option 2 versus Option 1

We support the decision that has been made by the public and TxDOT through the public input process, which is "Option 2".

Please do not delay this much needed enhancement to the 3G intersection any further and continue the process that was selected by local residents during the public input meetings.

Thank you,

Email to TxPOT: Lani.Marshall@txdot.gov

Mail to TxDOT: TxDOT Dallas District Office - 4777 East

Highway 80, Mesquite, Texas 75150

From: Lani Marshall <Lani.Marshall@txdot.gov>
Sent: Tuesday, November 13, 2018 10:17 AM

**To:** Austin Summerford

**Cc:** Christine Polito; Michelle Raglon; Joshua Geyer

**Subject:** RE: Gaston/Garland/Grand Intersection

Attachments: Scan TXDOT.PDF

Mr. Summerford,

Thank you for taking the time and providing us with your comment. Please note that it will be included in the official project documentation.

Sincerely,

Lani Marshall



Lani Marshall, P.E., LEED AP Project Delivery Office/Schematics Development Supervisor (214)319-6585 (Direct)

From: Austin Summerford

Sent: Monday, November 12, 2018 9:32 PM

To: Lani Marshall

Subject: Gaston/Garland/Grand Intersection

This email originated from outside of the organization. Do not click links or open attachments unless you recognize the sender and know the content is safe.

Lani:

Please see the attached letter expressing my support for Option 2.

Best regards,

Michael Austin Summerford

#### Dear TxDOT:

My name is <u>Michael Summerford</u> and I am a local resident impacted by the decisions made relating to the Gaston/Garland/Grand intersection. I am writing you today to let you know my opinion on the proposed changes at the Garland/Gaston/Grand ("3G") intersection. I would like to inform you of my support of the process (and subsequent result) surrounding the improvement to the 3G intersection. I believe that the public input process was fair, transparent, and that the result ("Option 2") is representative of the feedback provided by the public from those meetings. We further understand the following:

### • There were 4 public input meetings dating back to May 2016

- These meetings were advertised through direct mail campaigns to nearby residents, posted on social medio, neighborhood association pages, and covered by the Lakewood Advocate
- I feel that adequate notice/coverage was provided by the various groups involved

## • "Option 2" was selected by residents who took the time to go to the public input meetings beginning back in 2016

- 70% (14 of 20) of the tables chose some version of the "Reverse-T" intersection (8 tables chose Option 2, 3 tables chose Option 4, and 3 tables chose Option 5)
- o 25% (5 of 20) of the tables voted for Option 1
- "Option 1" was among the 5 options presented the first time, but was not selected

### Option 1 would increase the wait time at 3G by 3-4x over Option 2

 This will result in people cutting down side streets and overfilling neighborhood streets that were not intended to support the level of traffic

### 70% of the morning traffic currently takes Gaston from Garland

 TxDOT has studied Option 1 and Option 2 and does not anticipate any additional traffic being driven onto Gaston from Garland os a result of Option 2 versus Option 1

# We support the decision that has been made by the public and TxDOT through the public input process, which is "Option 2".

Please do not delay this much needed enhancement to the 3G intersection any further and continue the process that was selected by local residents during the public input meetings.

Best regards,

Email to TxDOT: Lani.Marshall@txdot.gov

From: Lani Marshall <Lani.Marshall@txdot.gov>
Sent: Tuesday, November 13, 2018 1:00 PM

To: Mike Orren

Cc: Crystal Orren; Michelle Raglon; Christine Polito; Joshua Geyer

**Subject:** RE: Support for TXDOT "Option 2"

Mr. Orren,

Thank you for taking the time and providing us with your comment. Please note that it will be included in the official project documentation.

Sincerely,

Lani Marshall



Lani Marshall, P.E., LEED AP Project Delivery Office/Schematics Development Supervisor (214)319-6585 (Direct)

From: Mike Orren

Sent: Tuesday, November 13, 2018 11:03 AM

To: Lani Marshall Cc: Crystal Orren

Subject: Support for TXDOT "Option 2"

This email originated from outside of the organization. Do not click links or open attachments unless you recognize the sender and know the content is safe.

Dear TxDOT,

My name is Mike Orren and I am a local resident impacted by the decisions made relating to the Gaston/Garland/Grand intersection. I am writing you today to let you know my opinion on the proposed changes at the Garland/Gaston/Grand ("3G") intersection. We would like to inform you of our support of the process (and subsequent result) surrounding the

improvement to the 3G intersection. We believe that the public input process was fair, transparent, and that the result ("Option 2") is representative of the feedback provided by the public from those meetings. We further understand the following:

### There were 4 public input meetings dating back to May 2016

- These meetings were advertised through direct mail campaigns to nearby residents, posted on social media, neighborhood association pages, and covered by the Lakewood Advocate
- o We feel that adequate notice/coverage was provided by the various groups involved

## • "Option 2" was selected by residents who took the time to go to the public input meetings beginning back in 2016

- o 70% (14 of 20) of the tables chose some version of the "Reverse-T" intersection (8 tables chose Option 2, 3 tables chose Option 4, and 3 tables chose Option 5)
- o 25% (5 of 20) of the tables voted for Option 1
- o "Option 1" was among the 5 options presented the first time, but was not selected

### Option 1 would increase the wait time at 3G by 3-4x over Option 2

- o This will result in people cutting down side streets and overfilling neighborhood streets that were not intended to support the level of traffic
- 70% of the morning traffic currently takes Gaston from Garland
  - TxDOT has studied Option 1 and Option 2 and does not anticipate any additional traffic being driven onto Gaston from Garland as a result of Option 2 versus Option 1

# We support the decision that has been made by the public and TxDOT through the public input process, which is "Option 2".

Please do not delay this much needed enhancement to the 3G intersection any further and continue the process that was selected by local residents during the public input meetings.

Thank you,		
Mike Orren		

From: Lani Marshall <Lani.Marshall@txdot.gov>
Sent: Tuesday, November 13, 2018 2:08 PM

To: Nancy Gatens

**Cc:** Christine Polito; Michelle Raglon; Joshua Geyer

**Subject:** RE: 3G intersection

**Attachments:** 3G Letter to TXDOT from S&N Gatens 20181113.pdf

Ms. Gatens,

Thank you for taking the time and providing us with your comment. Please note that it will be included in the official project documentation.

Sincerely,

Lani Marshall



Lani Marshall, P.E., LEED AP Project Delivery Office/Schematics Development Supervisor (214)319-6585 (Direct)

From: Nancy Gatens

Sent: Tuesday, November 13, 2018 2:02 PM

To: Lani Marshall

Subject: 3G intersection

This email originated from outside of the organization. Do not click links or open attachments unless you recognize the sender and know the content is safe.

Lani,

Please find attached a letter regarding the proposed changes at 3G.

Thank you,

Nancy and Steve Gatens

## GASTON/GARLAND/GRAND INTERSECTION; SUPPORT FOR OPTION #2

November 13, 2018

Dear TxDOT,

We are local (Forest Hills) residents impacted by the decisions made relating to the Gaston/Garland/Grand intersection. We're writing to you today to let you know our opinion on the proposed changes at the Garland/Gaston/Grand ("3G") intersection.

We are in favor of reconfiguring the intersection to increase safety and traffic flow. We are opposed to any option that would result in a longer wait time at 3G relative to the other options. It is our understanding that Option 1 would increase the wait time at 3G by 3-4 times compared to Option 2. This will undoubtedly result in drivers cutting down side streets to avoid the long backup at 3G, which is not in anyone's best interest.

We support the decision that has been made by the public and TxDOT through the public input process, which is "Option 2".

Please do not delay this much needed enhancement to the 3G intersection any further and continue the process that was selected by local residents during the public input meetings.

Thank you,

Mint

Nancy and Steve Gatens

Email to TxDOT: Lani.Marshall@txdot.gov

From: Lani Marshall <Lani.Marshall@txdot.gov>
Sent: Tuesday, November 13, 2018 10:41 AM

To: Nicole Ross

Cc: Christine Polito; Michelle Raglon; Joshua Geyer Subject: RE: TurboScan: Document - Nov 13, 2018

**Attachments:** Doc - Nov 13 2018 - 9-45 AM.PDF; Doc - Nov 13 2018 - 9-42 AM.PDF

Mrs. & Mr. Ross,

Thank you for taking the time and providing us with your comments. Please note that it will be included in the official project documentation.

Sincerely,

Lani Marshall



Lani Marshall, P.E., LEED AP Project Delivery Office/Schematics Development Supervisor (214)319-6585 (Direct)

From: Nicole Ross

Sent: Tuesday, November 13, 2018 9:49 AM

To: Lani Marshall

Subject: Fw: TurboScan: Document - Nov 13, 2018

This email originated from outside of the organization. Do not click links or open attachments unless you recognize the sender and know the content is safe.

Lani,

Please find in attachment my signed support of TXDot option 2 for Gaston/Garland/Grand Intersection.

**Brandon Ross** 

### There were 4 public input meetings dating back to May 2016

- These meetings were advertised through direct mail campaigns to nearby residents, posted on social media, neighborhood association pages, and covered by the Lakewood Advocate
- We feel that adequate notice/caverage was provided by the various groups involved
- "Option 2" was selected by residents who took the time to go to the public input meetings beginning back in 2016
  - 70% (14 of 20) of the tables chose some version of the "Reverse-T" intersection (8 tables chose Option 2, 3 tables chose Option 4, and 3 tables chose Option 5)
  - 25% (5 of 20) of the tables voted for Option 1
  - "Option 1" was among the 5 options presented the first time, but was not selected
- Option 1 would increase the wait time at 3G by 3-4x over Option 2
  - This will result in people cutting down side streets and overfilling neighborhood streets that were not intended to support the level of traffic
- \*70% of the morning traffic currently takes Gaston from Garland
  - TxDOT has studied Option 1 and Option 2 and does not anticipote any additional traffic being driven onto Gaston from Garland as a result of Option 2 versus Option 1

We support the decision that has been made by the public and TxDOT through the public input process, which is "Option 2".

Please do not delay this much needed enhancement to the 3G intersection any further and continue the process that was selected by local residents during the public input meetings.

Thank you,

Email to TxDOT: Lani.Marshall@txdot.gov

Dear TxDOT.

### \*There were 4 public input meetings dating back to May 2016

- These meetings were advertised through direct mail campaigns to nearby residents, posted on social media, neighborhood association pages, and covered by the Lakewood Advocate
- We feel that adequate notice/coverage was provided by the various groups involved

## "Option 2" was selected by residents who took the time to go to the public input meetings beginning back in 2016

- 70% (14 of 20) of the tables chose some version of the "Reverse-T" intersection (8 tables chose Option 2, 3 tables chose Option 4, and 3 tables chose Option 5)
- 25% (5 of 20) of the tables voted for Option 1
- "Option 1" was among the 5 options presented the first time, but was not selected

### \*Option 1 would increase the wait time at 3G by 3-4x over Option 2

 This will result in people cutting down side streets and overfilling neighborhood streets that were not intended to support the level of traffic

### \*70% of the morning traffic currently takes Gaston from Garland

 TxDOT has studied Option 1 and Option 2 and does not anticipate any additional traffic being driven onto Gaston from Garland as a result of Option 2 versus Option 1

# We support the decision that has been made by the public and TxDOT through the public input process, which is "Option 2".

Please do not delay this much needed enhancement to the 3G intersection any further and continue the process that was selected by local residents during the public input meetings.

Thank you.

Email to TxDOT: Lani.Marshall@txdot.gov

From: Lani Marshall < Lani.Marshall@txdot.gov>
Sent: Tuesday, November 13, 2018 3:23 PM

**To:** Paige Watkins

**Cc:** Christine Polito; Michelle Raglon; Joshua Geyer **Subject:** RE: Gaston/Garland/Grand Intersection; Option #2

Ms. Watkins,

Thank you for taking the time and providing us with your comment. Please note that it will be included in the official project documentation.

Sincerely,

Lani Marshall



Lani Marshall, P.E., LEED AP Project Delivery Office/Schematics Development Supervisor (214)319-6585 (Direct)

From: Paige Watkins

Sent: Tuesday, November 13, 2018 1:03 PM

To: Lani Marshall

Subject: Gaston/Garland/Grand Intersection; Option #2

This email originated from outside of the organization. Do not click links or open attachments unless you recognize the sender and know the content is safe.

Gaston/Garland/Grand Intersection; Option #2

### Dear TxDOT,

My name is Paige Watkins and I am a local resident impacted by the decisions made relating to the Gaston/Garland/Grand intersection. I am writing you today to let you know my opinion on the proposed changes at the Garland/Gaston/Grand ("3G") intersection. We would like to inform you of our support of the process (and subsequent result) surrounding the improvement to the 3G intersection. We believe that the public input process was fair, transparent, and that the result ("Option 2") is representative of the feedback provided by the public from those meetings. We further understand the following:

- There were 4 public input meetings dating back to May 2016
- o These meetings were advertised through direct mail campaigns to nearby residents, posted on social media, neighborhood association pages, and covered by the Lakewood Advocate
- o We feel that adequate notice/coverage was provided by the various groups involved
- "Option 2" was selected by residents who took the time to go to the public input meetings beginning back in 2016
- o 70% (14 of 20) of the tables chose some version of the "Reverse-T" intersection (8 tables chose Option 2, 3 tables chose Option 4, and 3 tables chose Option 5)
- o 25% (5 of 20) of the tables voted for Option 1
- o "Option 1" was among the 5 options presented the first time, but was not selected
- Option 1 would increase the wait time at 3G by 3-4x over Option 2
- o This will result in people cutting down side streets and overfilling neighborhood streets that were not intended to support the level of traffic
- 70% of the morning traffic currently takes Gaston from Garland
- o TxDOT has studied Option 1 and Option 2 and does not anticipate any additional traffic being driven onto Gaston from Garland as a result of Option 2 versus Option 1

We support the decision that has been made by the public and TxDOT through the public input process, which is "Option 2".

Please do not delay this much needed enhancement to the 3G intersection any further and continue the process that was selected by local residents during the public input meetings.

Thank you,

Get Outlook for iOS

......

A Texas Department of Transportation (TxDOT) message

#EndTheStreakTX

From: Lani Marshall < Lani.Marshall@txdot.gov>
Sent: Tuesday, November 13, 2018 9:53 AM

**To:** Pamela Quarterman

**Cc:** Christine Polito; Michelle Raglon; Joshua Geyer

**Subject:** RE: Gaston/Garland Intersection **Attachments:** GastonGarland Intersection

Ms. Quarterman,

Thank you for taking the time and providing us with your comment. Please note that it will be included in the official project documentation.

Sincerely,

Lani Marshall

Lani Marshall, P.E., LEED AP Project Delivery Office/Schematics Development Supervisor (214)319-6585 (Direct)

----Original Message-----

From: Pamela Quarterman

Sent: Tuesday, November 13, 2018 8:54 AM

To: Lani Marshall

Subject: Gaston/Garland Intersection

This email originated from outside of the organization. Do not click links or open attachments unless you recognize the sender and know the content is safe.

 $[A\ Texas\ Department\ of\ Transportation\ (TxDOT)\ message] < https://urldefense.proofpoint.com/v2/url?u=https-3A\__www.txdot.gov_inside-2Dtxdot_media-2Dcenter_featured.html&d=DwlFAg&c=euGZstcaTDllvimEN8b7jXrwqOf-v5A\_CdpgnVfiiMM&r=b0-Wwo3M8yvw1djstz2Wtg&m=Amyr5CeKJo3oV-$ 

P2wW 9OOedmF5IPdDpbGdFmL5RGiM&s=ijcrwSacG6YKZ37p7fNajdv1of9FxYnJkPP2YER0dDQ&e=>

Dear TxDOT,

My name is <u>Panels Quarterna</u> and I am a local resident impacted by the decisions made relating to the Gaston/Garland/Grand intersection. I am writing you today to let you know my opinion on the proposed changes at the Garland/Gaston/Grand ("3G") intersection. We would like to inform you of our support of the process (and subsequent result) surrounding the improvement to the 3G intersection. We believe that the public input process was fair, transparent, and that the result ("Option 2") is representative of the feedback provided by the public from those meetings. We further understand the following:

- There were 4 public input meetings dating back to May 2016
  - These meetings were advertised through direct mail campaigns to nearby residents, posted on social media, neighborhood association pages, and cavered by the Lakewood Advocate
  - We feel that adequate notice/coverage was provided by the various groups involved
- "Option 2" was selected by residents who took the time to go to the public input meetings beginning back in 2016
  - 70% (14 of 20) of the tables chose some version of the "Reverse-T" intersection (8 tables chose Option 2, 3 tables chose Option 4, and 3 tables chose Option 5)
  - o 25% (5 of 20) of the tables voted for Option 1
  - o "Option 1" was among the 5 options presented the first time, but was not selected
- Option 1 would increase the wait time at 3G by 3-4x over Option 2
  - This will result in people cutting down side streets and overfilling neighborhood streets that were not intended to support the level of traffic
- 70% of the morning traffic currently takes Gaston from Garland
  - TxDOT hos studied Option 1 and Option 2 and does not anticipate any additional traffic being driven onto Gaston from Garland os a result of Option 2 versus Option 1

We support the decision that has been made by the public and TxDOT through the public input process, which is "Option 2".

Please do not delay this much needed enhancement to the 3G intersection any further and continue the process that was selected by local residents during the public input meetings.

Thank you,

Pamele Quartuman 11-11-18

Email to TxDOT: Lani.Marshall@txdot.gov

From: Lani Marshall < Lani.Marshall@txdot.gov>
Sent: Tuesday, November 13, 2018 3:15 PM

To:

**Cc:** Christine Polito; Michelle Raglon; Joshua Geyer

**Subject:** RE: 3 G Intersection

#### Mr. Fernandez,

Thank you for taking the time and providing us with your comment. Please note that it will be included in the official project documentation.

Sincerely,

Lani Marshall



Lani Marshall, P.E., LEED AP Project Delivery Office/Schematics Development Supervisor (214)319-6585 (Direct)

From:

Sent: Tuesday, November 13, 2018 2:00 PM

To: Lani Marshall

Subject: 3 G Intersection

This email originated from outside of the organization. Do not click links or open attachments unless you recognize the sender and know the content is safe.

#### Dear TxDOT,

My name is Rafael Fernandez and I am a local resident impacted by the decisions made relating to the Gaston/Garland/Grand intersection. I am writing you today to let you know my opinion on the proposed changes at the Garland/Gaston/Grand ("3G") intersection. We would like to inform you of our support of the process (and subsequent result) surrounding the improvement to the 3G intersection. We believe that the public input process was fair, transparent, and that the result ("Option 2") is representative of the feedback provided by the public from those meetings. We further understand the following:

#### There were 4 public input meetings dating back to May 2016

 These meetings were advertised through direct mail campaigns to nearby residents, posted on social media, neighborhood association pages, and covered by the Lakewood Advocate

- We feel that adequate notice/coverage was provided by the various groups involved
- "Option 2" was selected by residents who took the time to go to the public input meetings beginning back in 2016
  - o 70% (14 of 20) of the tables chose some version of the "Reverse-T" intersection (8 tables chose Option 2, 3 tables chose Option 4, and 3 tables chose Option 5)
  - o 25% (5 of 20) of the tables voted for Option 1
  - o "Option 1" was among the 5 options presented the first time, but was not selected
- Option 1 would increase the wait time at 3G by 3-4x over Option 2
  - This will result in people cutting down side streets and overfilling neighborhood streets that were not intended to support the level of traffic
- 70% of the morning traffic currently takes Gaston from Garland
  - o TxDOT has studied Option 1 and Option 2 and does not anticipate any additional traffic being driven onto Gaston from Garland as a result of Option 2 versus Option 1

We support the decision that has been made by the public and TxDOT through the public input process, which is "Option 2".

Please do not delay this much needed enhancement to the 3G intersection any further and continue the process that was selected by local residents during the public input meetings.

Thank you, Rafael Fernandez	

A Texas Department of Transportation (TxDOT) message



From: Lani Marshall <Lani.Marshall@txdot.gov>
Sent: Tuesday, November 13, 2018 2:04 PM

To: Rebecca McKinney

Cc: Michelle Raglon; Christine Polito; Joshua Geyer

**Subject:** RE: Option 2

**Attachments:** Gaston Option 2.pdf

#### Good Afternoon Ms. McKinney,

Thank you for taking the time and providing us with your comments. Please note that we are currently not taking votes on the different option layouts, however, we are taking all comments on the project and including them in our official project documentation. If you plan to attend the public hearing tonight, I encourage you to give either a verbal comment or written comment. All comments once again will be included in our project documentation. I look forward to meeting you in person.

Sincerely,

Lani Marshall



Lani Marshall, P.E., LEED AP Project Delivery Office/Schematics Development Supervisor (214)319-6585 (Direct)

From: Rebecca McKinney

Sent: Tuesday, November 13, 2018 1:49 PM

To: Lani Marshall

Subject: Option 2

This email originated from outside of the organization. Do not click links or open attachments unless you recognize the sender and know the content is safe.

Hello,

Please find my attached vote on the Gaston Road Option 2.

Sincerely,

Rebecca McKinney

Dear TxDOT,

My name is hereca I am a local resident impacted by the decisions made relating to the Gaston/Garland/Grand intersection. I am writing you today to let you know my opinion on the proposed changes at the Garland/Gaston/Grand ("3G") intersection. We would like to inform you of our support of the process (and subsequent result) surrounding the improvement to the 3G intersection. We believe that the public input process was fair, transparent, and that the result ("Option 2") is representative of the feedback provided by the public from those meetings. We further understand the following:

#### There were 4 public input meetings dating back to May 2016

- These meetings were advertised through direct mail campaigns to nearby residents, posted on social media, neighborhood association pages, and covered by the Lakewood Advocate
- We feel that adequate notice/coverage was provided by the various groups involved
- "Option 2" was selected by residents who took the time to go to the public input meetings beginning back in 2016
  - 70% (14 of 20) of the tables chose some version of the "Reverse-T" intersection (8 tables chose Option 2, 3 tables chose Option 4, and 3 tables chose Option 5)
  - o 25% (5 of 20) of the tables voted for Option 1
  - "Option 1" was among the 5 options presented the first time, but was not selected

#### Option 1 would increase the wait time at 3G by 3-4x over Option 2

 This will result in people cutting down side streets and overfilling neighborhood streets that were not intended to support the level of traffic

#### 70% of the morning traffic currently takes Gaston from Garland

 TxDOT has studied Option 1 and Option 2 and does not anticipate any additional traffic being driven onto Gaston from Garland as a result of Option 2 versus Option 1

We support the decision that has been made by the public and TxDOT through the public input process, which is "Option 2".

Please do not delay this much needed enhancement to the 3G intersection any further and continue the process that was selected by local residents during the public input meetings.

Thank you,

Email to TxDOT: Lani.Marshall@txdot.gov

From: Lani Marshall < Lani.Marshall@txdot.gov>
Sent: Tuesday, November 13, 2018 2:59 PM

To: Gina Novak

**Cc:** Christine Polito; Michelle Raglon; Joshua Geyer

**Subject:** RE: Option 2

Ms. Novak,

Thank you for taking the time and providing us with your comment. Please note that it will be included in the official project documentation.

Sincerely,

Lani Marshall



Lani Marshall, P.E., LEED AP Project Delivery Office/Schematics Development Supervisor (214)319-6585 (Direct)

From: Gina Novak

Sent: Tuesday, November 13, 2018 2:51 PM

To: Lani Marshall Subject: Option 2

This email originated from outside of the organization. Do not click links or open attachments unless you recognize the sender and know the content is safe.

Dear TxDOT,

My name is Regina Novak\_\_\_\_\_ and I am a local resident impacted by the decisions made relating to the Gaston/Garland/Grand intersection. I am writing you today to let you know my opinion on the proposed changes at the Garland/Gaston/Grand ("3G") intersection. We would like to inform you of our support of the process (and subsequent result) surrounding the improvement to the 3G intersection. We believe that the public input process was fair, transparent, and that the result ("Option 2") is representative of the feedback provided by the public from those meetings. We further understand the following:

- There were 4 public input meetings dating back to May 2016
  - These meetings were advertised through direct mail campaigns to nearby residents, posted on social media, neighborhood association pages, and covered by the Lakewood Advocate
  - We feel that adequate notice/coverage was provided by the various groups involved
- "Option 2" was selected by residents who took the time to go to the public input meetings beginning back in 2016

- 70% (14 of 20) of the tables chose some version of the "Reverse-T" intersection (8 tables chose Option 2, 3 tables chose Option 4, and 3 tables chose Option 5)
- 25% (5 of 20) of the tables voted for Option 1
- "Option 1" was among the 5 options presented the first time, but was not selected
- Option 1 would increase the wait time at 3G by 3-4x over Option 2
  - This will result in people cutting down side streets and overfilling neighborhood streets that were not intended to support the level of traffic
- 70% of the morning traffic currently takes Gaston from Garland
  - TxDOT has studied Option 1 and Option 2 and does not anticipate any additional traffic being driven onto Gaston from Garland as a result of Option 2 versus Option 1

## We support the decision that has been made by the public and TxDOT through the public input process, which is "Option 2".

Please do not delay this much needed enhancement to the 3G intersection any further and continue the process that was selected by local residents during the public input meetings.

#EndTheStreakTX	
A Texas Department of Transportation (TxDOT) message	
Regina Novak	
Thank you,	

From: Lani Marshall < Lani.Marshall@txdot.gov>
Sent: Tuesday, November 13, 2018 10:37 AM

**To:** Robert and Katherine

Cc: Michelle Raglon; Christine Polito; Joshua Geyer

**Subject:** RE: 3G Letter of Support

**Attachments:** 3G Letter of Support (Individual).docx

Mr. Elrich,

Thank you for taking the time and providing us with your comment. Please note that it will be included in the official project documentation.

Sincerely,

Lani Marshall



Lani Marshall, P.E., LEED AP Project Delivery Office/Schematics Development Supervisor (214)319-6585 (Direct)

From: Robert and Katherine

Sent: Tuesday, November 13, 2018 10:13 AM

To: Lani Marshall

Subject: 3G Letter of Support

This email originated from outside of the organization. Do not click links or open attachments unless you recognize the sender and know the content is safe.

Good morning,

Attached is my letter of support for Option 2 for the Gaston Garland Road intersection redesign.

Thank you and have a great day!

Robert Elrich

Dear TxDOT,
My name is <u>Robert Elrich</u> and I am a local resident impacted by the decisions made relating to the Gaston/Garland/Grand intersection. I am writing you today to let you know my opinion on the proposed changes at the Garland/Gaston/Grand ("3G") intersection. We would like to inform you of our support of the process (and subsequent result) surrounding the improvement to the 3G intersection. We believe that the public input process was fair, transparent, and that the result ("Option 2") is representative of the feedback provided by the public from those meetings. We further understand the following:
There were 4 public input meetings dating back to May 2016
<ul> <li>These meetings were advertised through direct mail campaigns to nearby residents, posted on social media, neighborhood association pages, and covered by the Lakewood Advocate</li> </ul>
<ul> <li>We feel that adequate notice/coverage was provided by the various groups involved</li> </ul>
<ul> <li>"Option 2" was selected by residents who took the time to go to the public input meetings beginning back in 2016</li> </ul>
<ul> <li>70% (14 of 20) of the tables chose some version of the "Reverse-T" intersection (8 tables chose Option 2, 3 tables chose Option 4, and 3 tables chose Option 5)</li> </ul>
o 25% (5 of 20) of the tables voted for Option 1
<ul> <li>"Option 1" was among the 5 options presented the first time, but was not selected</li> </ul>
<ul> <li>Option 1 would increase the wait time at 3G by 3-4x over Option 2</li> </ul>
<ul> <li>This will result in people cutting down side streets and overfilling neighborhood streets that were not intended to support the level of traffic</li> </ul>
70% of the morning traffic currently takes Gaston from Garland
<ul> <li>TxDOT has studied Option 1 and Option 2 and does not anticipate any additional traffic being driven onto Gaston from Garland as a result of Option 2 versus Option 1</li> </ul>
We support the decision that has been made by the public and TxDOT through the public input process, which is "Option 2".
Please do not delay this much needed enhancement to the 3G intersection any further and continue the process that was selected by local residents during the public input meetings.
Thank you,
/s/ Robert Elrich

**Email to TxDOT:** <u>Lani.Marshall@txdot.gov</u>

From: Lani Marshall <Lani.Marshall@txdot.gov>
Sent: Tuesday, November 13, 2018 2:58 PM

To: Hoover, Sally

**Cc:** Michelle Raglon; Christine Polito; Joshua Geyer

**Subject:** RE: Support Letter

Attachments: LETTER.PDF

Ms. Hoover,

Thank you for taking the time and providing us with your comment. Please note that it will be included in the official project documentation.

Sincerely,

Lani Marshall



Lani Marshall, P.E., LEED AP Project Delivery Office/Schematics Development Supervisor (214)319-6585 (Direct)

From: Hoover, Sally

Sent: Tuesday, November 13, 2018 2:55 PM

To: Lani Marshall Subject: Support Letter

This email originated from outside of the organization. Do not click links or open attachments unless you recognize the sender and know the content is safe.

Sally

Sally Hoover
ILL
Bridwell Library
Perkins School of Theology
Southern Methodist University
Dallas TX 75275

"This will be our reply to violence: to make music more intensely, more beautifully, more devotedly than ever before." -Leonard Berstein

A Texas Department of Transportation (TxDOT) message

#EndTheStreakTX

Dear TxDOT,
My name is and 1 am a local resident impacted by the decision made relating to the Gaston/Garland/Grand intersection. I am writing you today to let you know mopinion on the proposed changes at the Garland/Gaston/Grand ("3G") intersection. We would like to inform you of our support of the process (and subsequent result) surrounding the improvement to the 3G intersection. We believe that the public input process was fair, transparent, and that the result ("Option 2") is representative of the feedback provided by the public from those meetings. We further understand the following:
There were 4 public input meetings dating back to May 2016
<ul> <li>These meetings were advertised through direct mail campaigns to nearby residents, posted on social media, neighborhood associotion pages, and covered by the Lakewood Advocate</li> </ul>
<ul> <li>We feel that adequate notice/coverage was provided by the various groups involved</li> </ul>
<ul> <li>"Option 2" was selected by residents who took the time to go to the public input meetings beginning back in 2016</li> </ul>
<ul> <li>70% (14 of 20) of the tobles chose some version of the "Reverse-T" intersection (8 tables chose Option 2, 3 tables chose Option 4, and 3 tables chose Option 5)</li> </ul>
o 25% (5 of 20) of the tables voted for Option 1
<ul> <li>"Option 1" was among the 5 options presented the first time, but was not selected</li> </ul>
Option 1 wauld increase the wait time ot 3G by 3-4x over Option 2
<ul> <li>This will result in people cutting down side streets and overfilling neighborhood streets that were not intended to support the level of traffic</li> </ul>
70% of the morning traffic currently takes Gaston from Garland
<ul> <li>TxDOT has studied Option 1 and Option 2 and does not anticipate any additional traffic being driven onto Gaston from Garland as a result of Option 2 versus Option 1</li> </ul>
We support the decision that has been made by the public and TxDOT through the public input process, which is "Option 2".
Please do not delay this much needed enhancement to the 3G intersection any further and continue the process that was selected by local residents during the public input meetings.
Thank you,

Email to TxDOT: Lani.Marshall@txdot.gov

Mail to TxDOT: TxDOT Dallas District Office - 4777 East Highway 80, Mesquite, Texas 75150

\_\_Sally Hoover\_\_\_\_

From: Lani Marshall < Lani.Marshall@txdot.gov>
Sent: Tuesday, November 13, 2018 12:57 PM

**To:** Sandra Hicks McCullum

**Cc:** Christine Polito; Michelle Raglon; Joshua Geyer

**Subject:** RE: Gaston/Grand Intersection

Ms. Hicks,

Thank you for taking the time and providing us with your comment. Please note that it will be included in the official project documentation.

Sincerely,

Lani Marshall



Lani Marshall, P.E., LEED AP Project Delivery Office/Schematics Development Supervisor (214)319-6585 (Direct)

From: Sandra Hicks McCullum

Sent: Tuesday, November 13, 2018 10:53 AM

To: Lani Marshall

Subject: Gaston/Grand Intersection

This email originated from outside of the organization. Do not click links or open attachments unless you recognize the sender and know the content is safe.

#### Dear TxDOT,

Our names are Sandra Hicks McCullum and George McCullum, and we are a local resident impacted by the decisions made relating to the Gaston/Garland/Grand intersection. I am writing you today to let you know my opinion on the proposed changes at the Garland/Gaston/Grand ("3G") intersection. We would like to inform you of our support of the process (and subsequent result) surrounding the improvement to the 3G intersection. We believe that the public input process was fair, transparent, and that the result ("Option 2") is representative of the feedback provided by the public from those meetings. We further understand the following:

#### There were 4 public input meetings dating back to May 2016

o These meetings were advertised through direct mail campaigns to nearby residents, posted on social media, neighborhood association pages, and covered by the Lakewood Advocate

- o We feel that adequate notice/coverage was provided by the various groups involved
- "Option 2" was selected by residents who took the time to go to the public input meetings beginning back in 2016
  - o 70% (14 of 20) of the tables chose some version of the "Reverse-T" intersection (8 tables chose Option 2, 3 tables chose Option 4, and 3 tables chose Option 5)
  - o 25% (5 of 20) of the tables voted for Option 1
  - o "Option 1" was among the 5 options presented the first time, but was not selected
- Option 1 would increase the wait time at 3G by 3-4x over Option 2
  - o This will result in people cutting down side streets and overfilling neighborhood streets that were not intended to support the level of traffic
- 70% of the morning traffic currently takes Gaston from Garland
  - o TxDOT has studied Option 1 and Option 2 and does not anticipate any additional traffic being driven onto Gaston from Garland as a result of Option 2 versus Option 1

We support the decision that has been made by the public and TxDOT through the public input process, which is "Option 2".

Please do not delay this much needed enhancement to the 3G intersection any further and continue the process that was selected by local residents during the public input meetings.

Thank you,
Sandra J. Hicks McCullum, George A. McCullum
A Texas Department of Transportation (TxDOT) message



From: Lani Marshall <Lani.Marshall@txdot.gov>
Sent: Tuesday, November 13, 2018 3:23 PM

**To:** Shelley Crist

**Cc:** Christine Polito; Michelle Raglon; Joshua Geyer

**Subject:** RE: 3G intersection

Ms. Crist,

Thank you for taking the time and providing us with your comment. Please note that it will be included in the official project documentation.

Sincerely,

Lani Marshall



Lani Marshall, P.E., LEED AP Project Delivery Office/Schematics Development Supervisor (214)319-6585 (Direct)

From: Shelley Crist

Sent: Tuesday, November 13, 2018 12:58 PM

To: Lani Marshall

Subject: 3G intersection

This email originated from outside of the organization. Do not click links or open attachments unless you recognize the sender and know the content is safe.

#### Dear TxDOT,

My name is Shelley Crist and I am a local resident impacted by the decisions made relating to the Gaston/Garland/Grand intersection. I am writing to you today to let you know my opinion on the proposed changes at the 3G intersection. I would like to inform you of my support of the process surrounding the improvement of the intersections. I believe that it was fair, transparent, overdue, and that the result of Option 2 is not only representative of the feedback, but also the best option.

I go through this intersection at least two to four times a day, often more. I live in the Enclave at White Rock off of Highland Road. Each day I take my children to Lakehill Preparatory School in Lakewood. If another option is chosen for the 3G intersection, I will be forced to take Winsted and travel through the very residential streets of Lakewood to get my children to and from school. This is not desirable for me or my friends and neighbors in Lakewood.

My husband also travels this intersection one to two times a day on his commute to work downtown. One of the reasons we chose our home eighteen years ago was for the easy commute to work. While our household is down to one worker, this commute still saves valuable time and allows more time to be spent with our family and at local businesses. Option 2 should not change his commute, but Option 1 threatens to do so. If Option 1 does indeed increase wait times at the intersection, he may very well choose to take Ferguson to 30. If that happens, Lakewood's local businesses will lose out because he won't be stopping on his way for breakfast or lunch, or dry cleaning, or any of the things he normally does.

**Option 2 is THE option**. My guess is that traffic within Lakewood will greatly improve when we quit cutting through the neighborhood to avoid Gaston or Abrams. What Gaston really needs is a ban on the Starbucks drive-thru and a ban on left turns out of the shopping centers except at the light, but that is a topic for another day.

-Shelley Crist	
A Texas Department of Transportation (TxDO)	) message
#EndTheStrea	

From: Lani Marshall <Lani.Marshall@txdot.gov>
Sent: Tuesday, November 13, 2018 3:24 PM

**To:** Stacie Dowler Silvas

**Cc:** Christine Polito; Michelle Raglon; Joshua Geyer **Subject:** FW: Support for Option 2 at 3G Intersection

**Attachments:** 3G\_Letter\_of\_Support\_Silvas.docx

Ms. Silvas,

Thank you for taking the time and providing us with your comment. Please note that it will be included in the official project documentation.

Sincerely,

Lani Marshall



Lani Marshall, P.E., LEED AP Project Delivery Office/Schematics Development Supervisor (214)319-6585 (Direct)

From: Stacie Dowler Silvas

Sent: Tuesday, November 13, 2018 12:55 PM

To: Lani Marshall

Subject: Support for Option 2 at 3G Intersection

This email originated from outside of the organization. Do not click links or open attachments unless you recognize the sender and know the content is safe.

Hello,

I am writing in support of Option 2 at the "3G" intersection. Please see the letter I have attached to this email. As a local resident who commutes through this intersection daily, I will be impacted by this decision and want my opinion to be counted.

Thank you,

Stacie Silvas

Sent from Mail for Windows 10

Dear TxDOT,

My name is Stacie Silvas and I am a local resident in Forrest Hills. I am impacted by the decisions made relating to the Gaston/Garland/Grand intersection. I am writing you today to let you know my support for Option 2 at the Garland/Gaston/Grand ("3G") intersection. I would like to inform you of my support of the process (and subsequent result) surrounding the improvement to the 3G intersection. I believe that the public input process was fair, transparent, and that the result ("Option 2") is representative of the feedback provided by the public from those meetings. I further understand the following:

#### • There were 4 public input meetings dating back to May 2016

- o These meetings were advertised through direct mail campaigns to nearby residents, posted on social media, neighborhood association pages, and covered by the Lakewood Advocate
- We feel that adequate notice/coverage was provided by the various groups involved

## • "Option 2" was selected by residents who took the time to go to the public input meetings beginning back in 2016

- o 70% (14 of 20) of the tables chose some version of the "Reverse-T" intersection (8 tables chose Option 2, 3 tables chose Option 4, and 3 tables chose Option 5)
- 25% (5 of 20) of the tables voted for Option 1
- o "Option 1" was among the 5 options presented the first time, but was not selected

#### Option 1 would increase the wait time at 3G by 3-4x over Option 2

o This will result in people cutting down side streets and overfilling neighborhood streets that were not intended to support the level of traffic

#### • 70% of the morning traffic currently takes Gaston from Garland

 TxDOT has studied Option 1 and Option 2 and does not anticipate any additional traffic being driven onto Gaston from Garland as a result of Option 2 versus Option 1

# <u>I support the decision that has been made by the public and TxDOT through the public input process, which is "Option 2".</u>

Please do not delay this much needed enhancement to the 3G intersection any further and continue the process that was selected by local residents during the public input meetings.

Thank you,

Stacie Silvas

From: Lani Marshall <Lani.Marshall@txdot.gov>
Sent: Tuesday, November 13, 2018 12:58 PM

**To:** Stephen Lohr

**Cc:** Christine Polito; Michelle Raglon; Joshua Geyer

**Subject:** RE: My support for Option 2 at the Gaston Garland Grand intersection

Attachments: Gaston\_Garland Option 2 support.pdf

Mr. Lohr,

Thank you for taking the time and providing us with your comment. Please note that it will be included in the official project documentation.

Sincerely,

Lani Marshall



Lani Marshall, P.E., LEED AP Project Delivery Office/Schematics Development Supervisor (214)319-6585 (Direct)

From: Stephen Lohr

Sent: Tuesday, November 13, 2018 10:47 AM

To: Lani Marshall

Subject: My support for Option 2 at the Gaston Garland Grand intersection

This email originated from outside of the organization. Do not click links or open attachments unless you recognize the sender and know the content is safe.

Please see the attached letter voicing my support for Option 2 at the 3G intersection.

I have been a resident of the area for many years.

I fully support TXDOT and Option #2.

Thank you Stephen

Stephen Lohr, Assoc. AIA





A Texas Department of Transportation (TxDOT) message

## **#EndTheStreakTX**

Dear TxDOT,

My name is \_\_\_\_\_\_\_ and I am a local resident impacted by the\_decisions made relating to the Gaston/Garland/Grand intersection. I am writing you today to let you know my opinion on the proposed changes at the Garland/Gaston/Grand ("3G") intersection. We would like to inform you of our support of the process (and subsequent result) surrounding the improvement to the 3G intersection. We believe that the public input process was fair, transparent, and that the result ("Option 2") is representative of the feedback provided by the public from those meetings. We further understand the following:

#### • There were 4 public input meetings dating back to May 2016

- o These meetings were advertised through direct mail campaigns to nearby residents, posted on social media, neighborhood association pages, and covered by the Lakewood Advocate
- We feel that adequate notice/coverage was provided by the various groups involved

## • "Option 2" was selected by residents who took the time to go to the public input meetings beginning back in 2016

- o 70% (14 of 20) af the tables chose some version of the "Reverse-T" intersection (8 tables chose Option 2, 3 tables chose Option 4, and 3 tables chose Option 5)
- o 25% (5 of 20) of the tables voted for Option 1
- o "Option 1" was among the 5 options presented the first time, but was not selected

#### Option 1 would increase the wait time at 3G by 3-4x over Option 2

 This will result in people cutting down side streets and overfilling neighborhood streets that were not intended to support the level of traffic

#### • 70% of the morning traffic currently takes Gaston from Garland

 TxDOT has studied Option 1 and Option 2 and does not anticipate any additional traffic being driven onto Gaston from Garland as a result of Option 2 versus Option 1

# We support the decision that has been made by the public and TxDOT through the public input process, which is "Option 2".

Please do not delay this much needed enhancement to the 3G intersection any further and continue the process that was selected by local residents during the public input meetings.

Thank you, Stephon Lehr

Email to TxDOT: Lani.Marshall@txdot.gov

From: Lani Marshall < Lani.Marshall@txdot.gov>
Sent: Tuesday, November 13, 2018 3:33 PM

To: Susan Erlbacher

**Cc:** Christine Polito; Michelle Raglon; Joshua Geyer

Subject:RE: Support option 2Attachments:Document\_018826.pdf

Ms. Erlbacher,

Thank you for taking the time and providing us with your comment. Please note that it will be included in the official project documentation.

Sincerely,

#### Lani Marshall



Lani Marshall, P.E., LEED AP Project Delivery Office/Schematics Development Supervisor (214)319-6585 (Direct)

From: Susan Erlbacher

Sent: Tuesday, November 13, 2018 12:16 PM

To: Lani Marshall

Subject: Support option 2

This email originated from outside of the organization. Do not click links or open attachments unless you recognize the sender and know the content is safe.

Lani,

I support option 2

Susan Erlbacher

Sent from my iPhone

Dear TxDOT.

My name is Susan Ecloscher— and I am a local resident impacted by the decisions made relating to the Gaston/Garland/Grand intersection. I am writing you today to let you know my opinion on the proposed changes at the Garland/Gaston/Grand ("3G") intersection. We would like to inform you of our support of the process (and subsequent result) surrounding the improvement to the 3G intersection. We believe that the public input process was fair, transparent, and that the result ("Option 2") is representative of the feedback provided by the public from those meetings. We further understand the following:

#### There were 4 public input meetings dating back to May 2016

These meetings were advertised through direct mail campaigns to nearby residents, posted on social media, neighborhood association pages, and covered by the Lakewood Advocate

We feel that adequate notice/coverage was provided by the various groups involved

# "Option 2" was selected by residents who took the time to go to the public input meetings beginning back in 2016

70% (14 of 20) of the tables chose some version of the "Reverse-T" intersection (8 tables chose Option 2, 3 tables chose Option 4, and 3 tables chose Option 5)

25% (5 of 20) of the tables voted for Option 1

"Option 1" was among the 5 options presented the first time, but was not selected

# Option 1 would increase the wait time at 3G by 3-4x over Option 2

This will result in people cutting down side streets and overfilling neighborhood streets that were not intended to support the level of traffic

## 70% of the morning traffic currently takes Gaston from Garland

TxDOT has studied Option 1 and Option 2 and does not anticipate any additional traffic being driven onto Gaston from Garland as a result of Option 2 versus Option 1

Email to TxDOT: Lani Marshall@txdot.gov

Mail to TxDOT: TxDOT Dallas District Office - 4777 East Highway 80, Mesquite,

Texas 75150

We support the decision that has been made by the public and TxDOT through the public input process, which is "Option 2".

Please do not delay this much needed enhancement to the 3G intersection any further and continue the process that was selected by local residents during the public input meetings.

Thank you,

Susan En

Email to TxDOT: Lan Marshandets let ap.

Mail to TxDOT: TxDOT Dallas District Office - 4777 East Highway 80, Mesquite.

Texas 75150

From: Lani Marshall <Lani.Marshall@txdot.gov>
Sent: Tuesday, November 13, 2018 10:15 AM

To:

**Cc:** Christine Polito; Michelle Raglon; Joshua Geyer

**Subject:** RE: Option 2

**Attachments:** Forest Hills yes to Option 2.pdf

Mr. Simmonds,

Thank you for taking the time and providing us with your comment. Please note that it will be included in the official project documentation.

Sincerely,

Lani Marshall



Lani Marshall, P.E., LEED AP Project Delivery Office/Schematics Development Supervisor (214)319-6585 (Direct)

From:

Sent: Monday, November 12, 2018 9:41 PM

To: Lani Marshall Subject: Option 2

This email originated from outside of the organization. Do not click links or open attachments unless you recognize the sender and know the content is safe.

H Lani, here is me signed letter of support for option 2. I live at directly affects me. Thanks, Tim Simmonds

, so this issue

Dear TxDOT,

My name is Time LSimmon and I am a local resident impacted by the decisions made relating to the Gaston/Garland/Grand intersection. I am writing you today to let you know my opinion on the proposed changes at the Garland/Gaston/Grand ("3G") intersection. We would like to inform you of our support of the process (and subsequent result) surrounding the improvement to the 3G intersection. We believe that the public input process was fair, transparent, and that the result ("Option 2") is representative of the feedback provided by the public from those meetings. We further understand the following:

#### There were 4 public input meetings dating back to May 2016

- These meetings were advertised through direct mail campaigns to neorby residents, posted on social media, neighborhood ossociation pages, and covered by the Lakewood Advocate
- We feel that adequate notice/coverage was provided by the vorious groups involved

## • "Option 2" was selected by residents who took the time to go to the public input meetings beginning back in 2016

- o 70% (14 of 20) of the tables chose some version of the "Reverse-T" intersection (8 tables chose Option 2, 3 tables chose Option 4, and 3 tables chose Option 5)
- o 25% (5 of 20) of the tables voted for Option 1
- o "Option 1" was among the 5 options presented the first time, but was not selected

#### Option 1 would increase the wait time at 3G by 3-4x over Option 2

 This will result in people cutting down side streets and overfilling neighborhood streets that were not intended to support the level of traffic

#### • 70% of the morning traffic currently takes Gaston from Garland

 TxDOT has studied Option 1 and Option 2 and does not anticipate any additional traffic being driven onto Gaston from Garland as a result of Option 2 versus Option 1

# We support the decision that has been made by the public and TxDOT through the public input process, which is "Option 2".

Please do not delay this much needed enhancement to the 3G intersection any further and continue the process that was selected by local residents during the public input meetings.

Thank you,

Email to TxDOT: Lani.Marshall@txdot.gov

From: Lani Marshall < Lani.Marshall@txdot.gov>
Sent: Tuesday, November 13, 2018 10:32 AM

To: Todd Hart

**Cc:** Christine Polito; Michelle Raglon; Joshua Geyer

**Subject:** RE: 3G Intersection

Mr. Hart,

Thank you for taking the time and providing us with your comment. Please note that it will be included in the official project documentation.

Sincerely,

Lani Marshall



Lani Marshall, P.E., LEED AP
Project Delivery Office/Schematics Development Supervisor
(214)319-6585 (Direct)

From: Todd Hart

Sent: Tuesday, November 13, 2018 10:30 AM

To: Lani Marshall

Subject: 3G Intersection

This email originated from outside of the organization. Do not click links or open attachments unless you recognize the sender and know the content is safe.

I believe the Option 2 solution for the proposed 3G intersection is best option for our entire community to reduce the terrible traffic congestion at the Gaston/Garland Rd. intersection. Please do the right thing, and not change the decision to Option 1.



TODD HART TODD HART DESIGN

here you go. attached.

thanks, todd

From: Sent: To: Cc: Subject: Attachments:	Lani Marshall <lani.marshall@txdot.gov> Tuesday, November 13, 2018 10:18 AM Todd Kirby; Lee Lamont Christine Polito; Michelle Raglon; Joshua Geyer RE: Gaston/Garland Option #2 support 3G Letter of Support (Individual).pdf</lani.marshall@txdot.gov>
Mr. Kirby,	
Thank you for taking the time and project documentation.	d providing us with your comment. Please note that it will be included in the official
Sincerely,	
Lani Marshall	
Texas Department of Lani Marshall, P.E., LEED AP Project Delivery Office/Schematic (214)319-6585 (Direct)	
From: Todd Kirby Sent: Monday, November 12, 20 To: Lee Lamont Cc: Lani Marshall Subject: Re: Gaston/Garland Op	
This email originated from outside o know the content is safe.	f the organization. Do not click links or open attachments unless you recognize the sender and
lani,	

On Mon, Nov 12, 2018 at 9:18 PM, Lee Lamont  $<\!\!\underline{\text{lee@lamontrealestate.com}}\!\!>$  wrote: Thx Todd

Can you forward to the guy above? Sent from my iPhone Lee Lamont On Nov 12, 2018, at 9:15 PM, Todd Kirby > wrote: Todd W Kirby Todd W Kirby A Texas Department of Transportation (TxDOT) message #EndTheStreakTX

Dear TxDOT,

My name is <u>Todd W. Kirby</u> and I am a local resident impacted by the decisions made relating to the Gaston/Garland/Grand intersection. I am writing you today to let you know my opinion on the proposed changes at the Garland/Gaston/Grand ("3G") intersection. We would like to inform you of our support of the process (and subsequent result) surrounding the improvement to the 3G intersection. We believe that the public input process was fair, transparent, and that the result ("Option 2") is representative of the feedback provided by the public from those meetings. We further understand the following:

#### There were 4 public input meetings dating back to May 2016

- These meetings were advertised through direct mail campaigns to nearby residents, posted on social media, neighborhood association pages, and covered by the Lakewood Advocate
- We feel that adequate notice/coverage was provided by the various groups involved

## • "Option 2" was selected by residents who took the time to go to the public input meetings beginning back in 2016

- 70% (14 of 20) of the tables chose some version of the "Reverse-T" intersection (8 tables chose Option 2, 3 tables chose Option 4, and 3 tables chose Option 5)
- o 25% (5 of 20) of the tables voted for Option 1
- o "Option 1" was among the 5 options presented the first time, but was not selected

#### • Option 1 would increase the wait time at 3G by 3-4x over Option 2

• This will result in people cutting down side streets and overfilling neighborhood streets that were not intended to support the level of traffic

#### • 70% of the morning traffic currently takes Gaston from Garland

 TxDOT has studied Option 1 and Option 2 and does not anticipate any additional traffic being driven onto Gaston from Garland as a result of Option 2 versus Option 1

# We support the decision that has been made by the public and TxDOT through the public input process, which is "Option 2".

Please do not delay this much needed enhancement to the 3G intersection any further and continue the process that was selected by local residents during the public input meetings.

Thank you,

Email to TxDOT: Lani.Marshall@txdot.gov

From: Lani Marshall < Lani.Marshall@txdot.gov>
Sent: Tuesday, November 13, 2018 10:18 AM

**To:** Tom Williamson

**Cc:** Christine Polito; Michelle Raglon; Joshua Geyer

**Subject:** RE: 3G Intersection - Support Option 2

**Attachments:** 3G Letter of Support .docx

Mr. Williamson,

Thank you for taking the time and providing us with your comment. Please note that it will be included in the official project documentation.

Sincerely,

Lani Marshall



Lani Marshall, P.E., LEED AP Project Delivery Office/Schematics Development Supervisor (214)319-6585 (Direct)

From: Tom Williamson

Sent: Monday, November 12, 2018 9:30 PM

To: Lani Marshall

Subject: 3G Intersection - Support Option 2

This email originated from outside of the organization. Do not click links or open attachments unless you recognize the sender and know the content is safe.

Please see the attached letter.

Tom

Dear TxDOT,

My name is Thomas Williamson and I am a local resident impacted by the decisions made relating to the Gaston/Garland/Grand intersection. I am writing you today to let you know my opinion on the proposed changes at the Garland/Gaston/Grand ("3G") intersection. We would like to inform you of our support of the process (and subsequent result) surrounding the improvement to the 3G intersection. We believe that the public input process was fair, transparent, and that the result ("Option 2") is representative of the feedback provided by the public from those meetings. We further understand the following:

#### • There were 4 public input meetings dating back to May 2016

- o These meetings were advertised through direct mail campaigns to nearby residents, posted on social media, neighborhood association pages, and covered by the Lakewood Advocate
- We feel that adequate notice/coverage was provided by the various groups involved

## • "Option 2" was selected by residents who took the time to go to the public input meetings beginning back in 2016

- o 70% (14 of 20) of the tables chose some version of the "Reverse-T" intersection (8 tables chose Option 2, 3 tables chose Option 4, and 3 tables chose Option 5)
- o 25% (5 of 20) of the tables voted for Option 1
- o "Option 1" was among the 5 options presented the first time, but was not selected

#### Option 1 would increase the wait time at 3G by 3-4x over Option 2

• This will result in people cutting down side streets and overfilling neighborhood streets that were not intended to support the level of traffic

#### • 70% of the morning traffic currently takes Gaston from Garland

 TxDOT has studied Option 1 and Option 2 and does not anticipate any additional traffic being driven onto Gaston from Garland as a result of Option 2 versus Option 1

# We support the decision that has been made by the public and TxDOT through the public input process, which is "Option 2".

Please do not delay this much needed enhancement to the 3G intersection any further and continue the process that was selected by local residents during the public input meetings.

Thank you,

Thomas Williamson

Email to TxDOT: Lani.Marshall@txdot.gov

From: Lani Marshall <Lani.Marshall@txdot.gov>
Sent: Tuesday, November 13, 2018 10:15 AM

**To:** jml205

Cc:Christine Polito; Joshua Geyer; Michelle RaglonSubject:RE: Letter of Support Option 2 3G Intersection

**Attachments:** 3G\_Letter\_of\_Support\_(Individual).docx

3G Resident,

Thank you for taking the time and providing us with your comment. Please note that it will be included in the official project documentation.

Sincerely,

Lani Marshall



Lani Marshall, P.E., LEED AP Project Delivery Office/Schematics Development Supervisor (214)319-6585 (Direct)

From: jml205

Sent: Monday, November 12, 2018 9:56 PM

To: Lani Marshall

Subject: Letter of Support Option 2 3G Intersection

This email originated from outside of the organization. Do not click links or open attachments unless you recognize the sender and know the content is safe.



Dear TxDOT,
My name is and I am a local resident impacted by the decisions made relating to the Gaston/Garland/Grand intersection. I am writing you today to let you know my opinion on the proposed changes at the Garland/Gaston/Grand ("3G") intersection. We would like to inform you of our support of the process (and subsequent result) surrounding the improvement to the 3G intersection. We believe that the public input process was fair, transparent, and that the result ("Option 2") is representative of the feedback provided by the public from those meetings. We further understand the following:
There were 4 public input meetings dating back to May 2016
<ul> <li>These meetings were advertised through direct mail campaigns to nearby residents, posted on social media, neighborhood association pages, and covered by the Lakewood Advocate</li> </ul>
<ul> <li>We feel that adequate notice/coverage was provided by the various groups involved</li> </ul>
<ul> <li>"Option 2" was selected by residents who took the time to go to the public input meetings beginning back in 2016</li> </ul>
<ul> <li>70% (14 of 20) of the tables chose some version of the "Reverse-T" intersection (8 tables chose Option 2, 3 tables chose Option 4, and 3 tables chose Option 5)</li> </ul>
o 25% (5 of 20) of the tables voted for Option 1
<ul> <li>"Option 1" was among the 5 options presented the first time, but was not selected</li> </ul>
Option 1 would increase the wait time at 3G by 3-4x over Option 2
<ul> <li>This will result in people cutting down side streets and overfilling neighborhood streets that were not intended to support the level of traffic</li> </ul>
70% of the morning traffic currently takes Gaston from Garland
<ul> <li>TxDOT has studied Option 1 and Option 2 and does not anticipate any additional traffic being driven onto Gaston from Garland as a result of Option 2 versus Option 1</li> </ul>
We support the decision that has been made by the public and TxDOT through the public input process, which is "Option 2".
Please do not delay this much needed enhancement to the 3G intersection any further and continue the process that was selected by local residents during the public input meetings.
Thank you,

Email to TxDOT: Lani.Marshall@txdot.gov

#### Joshua Geyer

From: Lani Marshall <Lani.Marshall@txdot.gov>
Sent: Tuesday, November 13, 2018 10:39 AM

To: Claudia Magee

**Cc:** Christine Polito; Michelle Raglon; Joshua Geyer

**Subject:** RE: Gaston/Garland intersection

Mrs. & Mr. Magee,

Thank you for taking the time and providing us with your comment. Please note that it will be included in the official project documentation.

Sincerely,

Lani Marshall



Lani Marshall, P.E., LEED AP Project Delivery Office/Schematics Development Supervisor (214)319-6585 (Direct)

From: Claudia Magee

Sent: Tuesday, November 13, 2018 10:08 AM

To: Lani Marshall

Subject: Gaston/Garland intersection

This email originated from outside of the organization. Do not click links or open attachments unless you recognize the sender and know the content is safe.


Ms. Marshall,


The proponents of option 1 haven't fully evaluated, nor understood the very real possibility of significant traffic through the neighborhoods of Lakewood (via Winsted) and Hollywood heights (via La Vista) if the Gaston/Garland intersection becomes traffic clogged due to only one lane from Garland Rd to Gaston! Please see below signed forms from me and my husband in favor of option 2.

Regards,

Claudia and Ryan Magee

a local to the





From: Lani Marshall <Lani.Marshall@txdot.gov>
Sent: Tuesday, November 13, 2018 3:36 PM

**To:** jconnally

Cc:Christine Polito; Michelle Raglon; Joshua GeyerSubject:RE: Gaston/Garland/Grand - In favor of Option 2

**Attachments:** OPTION2.pdf

Ms. Connally,

Thank you for taking the time and providing us with your comment. Please note that it will be included in the official project documentation.

Sincerely,

Lani Marshall



Lani Marshall, P.E., LEED AP Project Delivery Office/Schematics Development Supervisor (214)319-6585 (Direct)

From: jconnally

Sent: Tuesday, November 13, 2018 12:07 PM

To: Lani Marshall

Subject: Gaston/Garland/Grand - In favor of Option 2

This email originated from outside of the organization. Do not click links or open attachments unless you recognize the sender and know the content is safe.

A Texas Department of Transportation (TxDOT) message

**#EndTheStreakTX** 

Dear TxDOT,

My name is VIRGINIA CONNALLY and I am a local resident impacted by the decisions made relating to the Gaston/Garland/Grand intersection. I am writing you today to let you know my opinion on the proposed changes at the Garland/Gaston/Grand ("3G") intersection. We would like to inform you of our support of the process (and subsequent result) surrounding the improvement to the 3G intersection. We believe that the public input process was fair, transparent, and that the result ("Option 2") is representative of the feedback provided by the public from those meetings. We further understand the following:

- There were 4 public input meetings dating back to May 2016
  - These meetings were advertised through direct mail campaigns to nearby residents, posted on social media, neighborhood association pages, and covered by the Lakewood Advocate
  - We feel that adequate notice/coverage was provided by the various groups involved
- "Option 2" was selected by residents who took the time to go to the public input meetings beginning back in 2016
  - 70% (14 of 20) of the tables chose some version of the "Reverse-T" intersection (8 tables chose Option 2, 3 tables chose Option 4, and 3 tables chose Option 5)
  - o 25% (5 of 20) of the tables voted for Option 1
  - "Option 1" was among the 5 options presented the first time, but was not selected
- Option 1 would increase the wait time at 3G by 3-4x over Option 2
  - This will result in people cutting down side streets and overfilling neighborhood streets that were not intended to support the level of traffic
- 70% of the morning traffic currently takes Gaston from Garland
  - TxDOT has studied Option 1 and Option 2 and does not anticipate any additional traffic being driven onto Gaston from Garland as a result of Option 2 versus Option 1

We support the decision that has been made by the public and TxDOT through the public input process, which is "Option 2".

Please do not delay this much needed enhancement to the 3G intersection any further and continue the process that was selected by local residents during the public input meetings.

Thank you,

VIRGINIA CONNALLY

Email to TxDOT: Lani, Marshall@txdot.gov

From: Lani Marshall < Lani.Marshall@txdot.gov>
Sent: Tuesday, November 13, 2018 3:21 PM

To: Wendy Habicht

**Cc:** Christine Polito; Michelle Raglon; Joshua Geyer

**Subject:** RE: 3G Intersection - Option 2 support **Attachments:** 3G Intersection - Option 2 support

Ms. Habicht,

Thank you for taking the time and providing us with your comment. Please note that it will be included in the official project documentation.

Sincerely,

Lani Marshall

Lani Marshall, P.E., LEED AP Project Delivery Office/Schematics Development Supervisor (214)319-6585 (Direct)

----Original Message-----

From: Wendy Habicht

Sent: Tuesday, November 13, 2018 1:34 PM

To: Lani Marshall

Subject: 3G Intersection - Option 2 support

This email originated from outside of the organization. Do not click links or open attachments unless you recognize the sender and know the content is safe.

[A Texas Department of Transportation (TxDOT) message]<a href="https://urldefense.proofpoint.com/v2/url?u=https-34\_\_www.txdot.gov\_inside-2Dtxdot\_media-2Dcenter\_featured.html&d=DwlFAg&c=euGZstcaTDllvimEN8b7jXrwqOf-v5A\_CdpgnVfiiMM&r=b0-Wwo3M8yvw1djstz2Wtg&m=oVeXrkv6RKQUTn7u7XYDEYCRi6n3HyVxQ8QO9K-1itw&s=L6y\_zXSDWUc9y2qlOqVa0JAOG2KiG8eQE2wqP2kLj8o&e=>

Dear TxDOT,

My name is Wendy Habicht and I am a local resident impacted by the decisions made relating to the Gaston/Garland/Grand intersection. I am writing you today to let you know my opinion on the proposed changes at the Garland/Gaston/Grand ("3G") intersection. We would like to inform you of our support of the process (and subsequent result) surrounding the improvement to the 3G intersection. We believe that the public input process was fair, transparent, and that the result ("Option 2") is representative of the feedback provided by the public from those meetings. We further understand the following:

# There were 4 public input meetings dating back to May 2016

- These meetings were advertised through direct mail campaigns to nearby residents, posted on social media, neighborhood association pages, and covered by the Lakewood Advocate
- We feel that adequate notice/coverage was provided by the various groups involved

# "Option 2" was selected by residents who took the time to go to the public input meetings beginning back in 2016

- 70% (14 of 20) of the tables chose some version of the "Reverse-T" intersection (8 tables chose Option 2, 3 tobles chose Option 4, and 3 tables chose Option 5)
- o 25% (5 of 20) of the tables voted for Option 1
- "Option 1" was among the 5 options presented the first time, but was not selected

#### Option 1 would increase the wait time at 3G by 3-4x over Option 2

 This will result in people cutting down side streets and overfilling neighborhood streets that were not intended to support the level of traffic

# 70% of the morning traffic currently takes Gaston from Garland

 TxDOT has studied Option 1 and Option 2 and does not anticipate any additional traffic being driven onto Gaston from Garland as a result of Option 2 versus Option 1

# We support the decision that has been made by the public and TxDOT through the public input process, which is "Option 2".

Please do not delay this much needed enhancement to the 3G intersection any further and continue the process that was selected by local residents during the public input meetings.

Thank you,

Email to TxDOT: Lani.Marshall@txdot.gov

Wendy Habicht

From: Lani Marshall <Lani.Marshall@txdot.gov>
Sent: Wednesday, November 14, 2018 5:33 PM

**To:** Amy Gregory

**Cc:** Christine Polito; Michelle Raglon; Joshua Geyer

**Subject:** RE: 3G

Ms. Gregory,

We appreciate your kind words. Thank you for taking the time and providing us with your comment. Please note that it will be included in the official project documentation.

Sincerely,

Lani Marshall

Lani Marshall, P.E., LEED AP Project Delivery Office/Schematics Development Supervisor (214)319-6585 (Direct)

----Original Message-----

From: Amy Gregory

Sent: Tuesday, November 13, 2018 11:37 AM

To: Lani Marshall Subject: 3G

This email originated from outside of the organization. Do not click links or open attachments unless you recognize the sender and know the content is safe.

Lani,

I'm sure your exhausted at this point from all this 3G stuff! I live in Lakewood proper (Bob O Link) and I have lived here for 20 years. The small contingent of folks supporting Option 1 do not speak for the entirety of the neighborhood. I say let the professionals decide what is needed at the intersection. We support Option 2!

Thanks for your hard work on this issue!

Sincerely, Amy Gregory

Sent from my iPhone

[A Texas Department of Transportation (TxDOT) message]<a href="https://urldefense.proofpoint.com/v2/url?u=https-34">https://urldefense.proofpoint.com/v2/url?u=https-34</a>\_www.txdot.gov\_inside-2Dtxdot\_media-2Dcenter\_featured.html&d=DwIGaQ&c=euGZstcaTDllvimEN8b7jXrwqOf-

 $v5A\_CdpgnVfiiMM\&r=b0-Wwo3M8yvw1djstz2Wtg\&m=wm3cl8Q1eKVJlDf41Y4CKkfGPDazP7wKd8SeFdkD-B8\&s=GlGjY6S9qxgVSX5ThNRNXvNeYMciEGxyU\_6v9NJZP4s\&e=>$ 

From: Lani Marshall <Lani.Marshall@txdot.gov>
Sent: Wednesday, November 14, 2018 5:05 PM

**To:** Anne Maurer

**Cc:** Joshua Geyer; Christine Polito; Michelle Raglon **Subject:** RE: Public meeting results on Garland-Gaston-Grand

Good Afternoon Ms. Maurer,

We had a great turnout from the residents, almost 400 interested party/residents showed up on a cold night. We are in the process of posting the presentation as well as the exhibits that were shown at the public hearing will be posted on the <a href="keepitmovingdallas.com">keepitmovingdallas.com</a> website by the end of the week. I went ahead and took the liberty to send you the link to take you directly to the public hearing site for your convenience.

http://www.keepitmovingdallas.com/public-hearings/2018/sh-78-at-gaston-avenue-public-hearing

Thank you for your comment, it will be incorporated into official project documentation.

Please feel free to e-mail or call me directly if you have any additional questions.

Lani



Lani Marshall, P.E., LEED AP Project Delivery Office/Schematics Development Supervisor (214)319-6585 (Direct)

From: Michelle Raglon

Sent: Tuesday, November 13, 2018 10:54 PM

To: Anne Maurer

**Cc:** lani-marshall@txdot.gov; Lani Marshall; jgeyer@cpyi.com **Subject:** Re: Public meeting results on Garland-Gaston-Grand

Thank you and Maurer. Your comments have been added to the official hearing record. Sent from my iPhone

On Nov 13, 2018, at 10:48 PM, Anne Maurer

> wrote:

This email originated from outside of the organization. Do not click links or open attachments unless you recognize the sender and know the content is safe.

Hello,

I was unable to attend the evening meeting on November 13th for the Garland-Gaston-Grand project. Your emails were supplied in the Lakewood Advocate magazine (link here: <a href="https://lakewood.advocatemag.com/2018/11/12/garland-gaston-grand">https://lakewood.advocatemag.com/2018/11/12/garland-gaston-grand</a>) and I am taking the opportunity to send you both a note.

First and foremost, I would like to thank everyone who has spent so much time on this project. I understand the proposed changes to the 3G intersection have been long forthcoming. Changing the intersection is not only appreciable, it is imperative in order to reconstruct and navigate traffic in a healthier and more efficient way in this area of East Dallas.

However, I especially want to thank a member of the public, John Botefuhr, for investing his time and energy defending the public's better interests and underscoring the benefits of Option 2 in his community. Although many individuals are "pro Option 2" and this remains by-and-large the preferred choice, John's dedication to Option 2 and his community participation stands out as a testimonial for the betterment of East Dallas. It's been a shame watching a group of well-intended, but misguided, "say no" community members attempt to derail TXDOT's proposed plan to better the intersection, but seeing citizens of East Dallas stand up for what's best for their community is the epitome of what Texas is all about.

Here's to hoping Option 2, the public's choice, wins out. It's certainly my choice too.

Have a great rest of your week! Thank you for reading.

Sincerely, Anne Maurer

A Texas Department of Transportation (TxDOT) message

#EndTheStreakTX

From: Lani Marshall <Lani.Marshall@txdot.gov>
Sent: Wednesday, November 14, 2018 12:02 PM

**To:** Barbara Anderson

**Cc:** Christine Polito; Michelle Raglon; Joshua Geyer

**Subject:** RE: Another letter in support of Option #2 for the 3G intersection

**Attachments:** Letter in support of Option 2 for 3G intersection\_1.pdf

Mrs. Anderson,

Thank you for taking the time and providing us with your comment. Please note that it will be included in the official project documentation.

Sincerely,

# Lani Marshall



Lani Marshall, P.E., LEED AP Project Delivery Office/Schematics Development Supervisor (214)319-6585 (Direct)

From: Barbara Anderson

Sent: Wednesday, November 14, 2018 11:43 AM

To: Lani Marshall

Subject: Another letter in support of Option #2 for the 3G intersection

This email originated from outside of the organization. Do not click links or open attachments unless you recognize the sender and know the content is safe.

Attached is our letter in support of Option #2.

Barbara Anderson

Dear TxDOT,

My name is Barbara Anderson. My husband and I have lived in Forest Hills since 1983 and have experienced the increasing problems with the Gaston/Garland/Grand intersection as East Dallas has grown in population and popularity. I am writing you today to let you know my opinion on the proposed changes at the Garland/Gaston/Grand ("3G") intersection. My husband and I would like to inform you of our support of the process and subsequent result surrounding the improvement to the 3G intersection. We believe that the public input process was fair, transparent, and that the result ("Option 2") is representative of the feedback provided by the public from those meetings. We further understand the following:

# There were 4 public input meetings dating back to May 2016

- These meetings were advertised through direct mail campaigns to nearby residents, posted on social media, neighborhood association pages, and covered by the Lakewood Advocate
- We feel that adequate notice/caverage was provided by the various groups involved

# "Option 2" was selected by residents who took the time to go to the public input meetings beginning back in 2016

- 70% (14 of 20) of the tables chose some version of the "Reverse-T" intersection (8 tables chose Option 2, 3 tables chose Option 4, and 3 tables chose Option 5)
- 25% (5 of 20) of the tables voted for Option 1
- o "Option 1" was among the 5 options presented the first time, but was not selected

# Option 1 would increase the wait time at 3G by 3-4x over Option 2

 This will result in people cutting down side streets and overfilling neighborhood streets that were not intended to support the level of traffic

# 70% of the morning traffic currently takes Gastan from Garland

 TxDOT has studied Option 1 and Option 2 and daes not anticipate any additional troffic being driven onto Gaston fram Garland as a result of Option 2 versus Option 1

# We support the decision that has been made by the public and TxDOT through the public input process, which is "Option 2".

Please do not delay this much needed enhancement to the 3G intersection any further and continue the process that was selected by local residents during the public input meetings.

Barbara Anderson

Email to TxDOT: Lani.Marshall@txdot.gov

From: Lani Marshall <Lani.Marshall@txdot.gov>
Sent: Wednesday, November 14, 2018 4:18 PM

To: Betty Dunagan

**Cc:** Christine Polito; Michelle Raglon; Joshua Geyer

Subject:RE: Garland Gaston Grand projectAttachments:TxDOT letter of support.PDF

Ms. Dunagan,

Thank you for taking the time and providing us with your comment. Please note that it will be included in the official project documentation.

Sincerely,

Lani Marshall



Lani Marshall, P.E., LEED AP Project Delivery Office/Schematics Development Supervisor (214)319-6585 (Direct)

From: Betty Dunagan

Sent: Wednesday, November 14, 2018 1:08 PM

To: Lani Marshall

Subject: Garland Gaston Grand project

This email originated from outside of the organization. Do not click links or open attachments unless you recognize the sender and know the content is safe.

Please see my letter of support for Option 2 attached.

Dear TxDOT,

My name is Betty Dunagan and I am a local resident impacted by the decisions made relating to the Gaston/Garland/Grand intersection. I am writing you today to let you know my opinion on the proposed changes at the Garland/Gaston/Grand ("3G") intersection. We would like to inform you of our support of the process (and subsequent result) surrounding the improvement to the 3G intersection. We believe that the public input process was fair, transparent, and that the result ("Option 2") is representative of the feedback provided by the public from those meetings. We further understand the following:

# There were 4 public input meetings dating back to May 2016

- These meetings were advertised through direct mail campaigns to nearby residents, posted on social media, neighborhood association pages, and covered by the Lakewood Advocate
- We feel that adequate notice/coverage was provided by the various groups involved

# "Option 2" was selected by residents who took the time to go to the public input meetings beginning back in 2016

- 70% (14 of 20) of the tables chase some version of the "Reverse-T" intersection (8 tables chose Option 2, 3 tables chose Option 4, and 3 tables chose Option 5)
- 25% (5 of 20) af the tables voted for Option 1
- "Option 1" was among the 5 options presented the first time, but was not selected

# Option 1 would increase the wait time at 3G by 3-4x over Option 2

 This will result in people cutting down side streets and overfilling neighborhood streets that were not intended to support the level of traffic

#### 70% of the morning traffic currently takes Gaston fram Garland

 TxDOT has studied Option 1 and Option 2 and does not anticipate any additional traffic being driven onto Goston from Garland as a result of Option 2 versus Option 1

# We support the decision that has been made by the public and TxDOT through the public input process, which is "Option 2".

Please do not delay this much needed enhancement to the 3G intersection any further and continue the process that was selected by local residents during the public input meetings.

Thank you,

Email to TxDOT: Lani.Marshall@txdot.gov

From: Lani Marshall <Lani.Marshall@txdot.gov>
Sent: Wednesday, November 14, 2018 4:59 PM

To: Bill Garrett

**Cc:** Christine Polito; Michelle Raglon; Joshua Geyer

**Subject:** RE: Garland/Gaston - Option 2

Good Afternoon Mr. Garrett,

We had a great turnout from the residents, almost 400 interested party/residents showed up on a cold night. We are in the process of posting the presentation as well as the exhibits that were shown at the public hearing will be posted on the https://urldefense.proofpoint.com/v2/url?u=http-

3A\_\_keepitmovingdallas.com&d=DwIFAg&c=euGZstcaTDllvimEN8b7jXrwqOf-v5A\_CdpgnVfiiMM&r=b0-Wwo3M8yvw1djstz2Wtg&m=TTYmupzruI\_CeD0jb2aFCt0lw4q3c1yqigW9wjTeE3Y&s=GORBtxUEigUvv9-qhFkOz1Y06kyrT3yKjdMBHIPg1As&e= website by the end of the week. I went ahead and took the liberty to send you the link to take you directly to the public hearing site for your convenience.

https://urldefense.proofpoint.com/v2/url?u=http-3A\_\_www.keepitmovingdallas.com\_public-2Dhearings\_2018\_sh-2D78-2Dat-2Dgaston-2Davenue-2Dpublic-2Dhearing&d=DwIFAg&c=euGZstcaTDllvimEN8b7jXrwqOf-v5A\_CdpgnVfiiMM&r=b0-

Wwo3M8yvw1djstz2Wtg&m=TTYmupzrul\_CeD0jb2aFCt0lw4q3c1yqigW9wjTeE3Y&s=0odNXDbLFzW2ayZaLaMHAKv-FJ J5QhQW1WXrIKUVR8&e=

Thank you for your comment, it will be incorporated into official project documentation.

Please feel free to e-mail or call me directly if you have any additional questions.

Lani

Lani Marshall, P.E., LEED AP Project Delivery Office/Schematics Development Supervisor (214)319-6585 (Direct)

----Original Message-----

From: Bill Garrett

Sent: Wednesday, November 14, 2018 8:46 AM

To: Lani Marshall

Subject: Garland/Gaston - Option 2

This email originated from outside of the organization. Do not click links or open attachments unless you recognize the sender and know the content is safe.

Good Morning,

Sorry I missed the meeting at the Arboretum last evening but wanted to lend my support to Option 2 as proposed.	It is
the common sense option and benefits the majority of our community in East Dallas. I am in the Enclave At White F	Rock
Creek and appreciate the benefits of Option 2!	

Thanks,

Bill Garrett

Sent from my iPad

 $Wwo3M8yvw1djstz2Wtg\&m=TTYmupzrul\_CeD0jb2aFCt0lw4q3c1yqigW9wjTeE3Y\&s=RQgSz8p1k96OAxK-GkFTvuKw5n5mcuV\_wbjFXo8PaHU\&e=>$ 

From: Lani Marshall <Lani.Marshall@txdot.gov>
Sent: Wednesday, November 14, 2018 5:26 PM

To: BRAD BOLING

**Cc:** Christine Polito; Michelle Raglon; Joshua Geyer

**Subject:** RE: Support of Option 2

Mr. Boling,

Thank you for taking the time and providing us with your comment. Please note that it will be included in the official project documentation.

Sincerely,

Lani Marshall



Lani Marshall, P.E., LEED AP Project Delivery Office/Schematics Development Supervisor (214)319-6585 (Direct)

From: BRAD BOLING

Sent: Tuesday, November 13, 2018 4:37 PM

To: Lani Marshall

Subject: Support of Option 2

This email originated from outside of the organization. Do not click links or open attachments unless you recognize the sender and know the content is safe.

Lani Marshall,

I have attached my signed letter in support of Option 2 for the 3G's intersection.

Regards,

Brad Boling President, Alger Park-Ash Creek N.A. Treasurer, Greater Casa View Alliance

# GARLAND/GASTON/GRAND ("3G") INTERSE( Support for Preferred Option 2

We support the process (and subsequent result) surrounding the improvement to the Gaston/Garland/Grand ("3G") intersection in East Dallas. We believe that the public inpu fair, transparent, and that the result "Option 2" is representative of the feedback provide from those meetings. We further understand the following:

- Option 2 has the largest green space to enhance beautification of the gateway to whereas the LCFRT is advocating for smaller green space at 3G.
- Option 2 has the shortest crosswalks thus making pedestrian/cyclist navigation le while the option 1 creates "islands" in the middle of the intersection where peopl stranded during the 5 traffic light cycles.
- Option 2 has fewer traffic light cycles (3 compared to 5 with LCRFT's option 1), the more efficient for automobiles AND safer for pedestrians. MORE traffic lights mal complicated for everyone!
- Option 2 has less waiting time for drivers [5.3 seconds as opposed to 30.5 second option 1 (8.1 seconds currently)]. Once more, with a 30.5 second delay (over 3 tin what it is now!) that the LCFRT advocates, it will inevitably force traffic from Gark start using Winsted as a reliever route. Thereby increasing traffic on Loving, Whit Lakeshore, and the entire Lakewood neighborhood near White Rock Lake.
- Option 2 is ½ million dollars cheaper than what the LCFRT (distracting yard sign of advocating).
- Option 2 was selected by residents, businesses, and stakeholders who took the till
  public input meetings beginning back in 2016
- 70% (14 of 20) of the tables at the public meetings chose some version of the "Re
  intersection (8 tables chose Option 2, 3 tables chose Option 4, and 3 tables chose
- · The natural flow shows that 70% of current morning traffic takes Gaston from Ga
- TxDOT has studied Option 1 and Option 2 and does not anticipate any additional driven onto Gaston from Garland as a result of Option 2 versus Option 1.

Please do not delay this much needed enhancement to the 3G intersection any further ar to continue the process that was selected by your constituents during the public input me

We support the process that led to the decision that was made by the public and TxDO1 public input process (also known as "Option 2").

From: Lani Marshall <Lani.Marshall@txdot.gov>
Sent: Wednesday, November 14, 2018 5:07 PM

To: Brenda Dunklau

Cc:Christine Polito; Michelle Raglon; Joshua GeyerSubject:RE: Gaston/Garland/Grand Intersection; Option #2Attachments:GastonGarlandGrandIntersectionOption#2.pdf

Ms. Dunklau,

Thank you for taking the time and providing us with your comment. Please note that it will be included in the official project documentation.

Sincerely,

Lani Marshall



Lani Marshall, P.E., LEED AP Project Delivery Office/Schematics Development Supervisor (214)319-6585 (Direct)

From: Brenda Dunklau

Sent: Tuesday, November 13, 2018 9:22 PM

To: Lani Marshall

Subject: Gaston/Garland/Grand Intersection; Option #2

This email originated from outside of the organization. Do not click links or open attachments unless you recognize the sender and know the content is safe.

Attached is the signed document: Gaston/Garland/Grand Intersection; Option #2

Brenda Dunklau

Dear TxDOT,

My name is <u>Brenda Dunklau</u> and I am a local resident impacted by the decisions made relating to the Gaston/Garland/Grand intersection. I am writing you today to let you know my opinion on the proposed changes at the Garland/Gaston/Grand ("3G") intersection. We would like to inform you of our support of the process (and subsequent result) surrounding the improvement to the 3G intersection. We believe that the public input process was fair, transparent, and that the result ("Option 2") is representative of the feedback provided by the public from those meetings. We further understand the following:

- There were 4 public input meetings dating back to May 2016
  - These meetings were advertised through direct mail campaigns to nearby residents, posted on social media, neighborhood association pages, and covered by the Lakewood Advocate
  - We feel that adequate notice/coverage was provided by the various groups involved
- "Option 2" was selected by residents who took the time to go to the public input meetings beginning back in 2016
  - 70% (14 of 20) of the tables chose some version of the "Reverse-T" intersection (8 tables chose Option 2, 3 tables chose Option 4, and 3 tables chose Option 5)
  - o 25% (5 of 20) of the tables voted for Option 1
  - "Option 1" was among the 5 options presented the first time, but was not selected
- Option 1 would increase the wait time at 3G by 3-4x over Option 2
  - This will result in people cutting down side streets and overfilling neighborhood streets that were not intended to support the level of troffic
- 70% of the morning traffic currently takes Gaston from Garland
  - TxDOT has studied Option 1 and Option 2 and does not anticipate any additional traffic being driven onto Gaston from Garland as a result of Option 2 versus Option 1.

We support the decision that has been made by the public and TxDOT through the public input process, which is "Option 2".

Please do not delay this much needed enhancement to the 3G intersection any further and continue the process that was selected by local residents during the public input meetings.

Thank you,

Email to TxDOT: Lani.Marshall@txdot.gov

From: Lani Marshall < Lani.Marshall@txdot.gov>
Sent: Wednesday, November 14, 2018 5:20 PM

To: Brian Powell

**Cc:** Michelle Raglon; Christine Polito; Joshua Geyer **Subject:** RE: Support for Option 2 at 3 Gs intersection

Mr. Powell,

Thank you for taking the time and providing us with your comment. Please note that it will be included in the official project documentation.

Sincerely,

Lani Marshall



Lani Marshall, P.E., LEED AP Project Delivery Office/Schematics Development Supervisor (214)319-6585 (Direct)

From: Brian Powell

Sent: Tuesday, November 13, 2018 5:49 PM

To: Lani Marshall

Subject: Support for Option 2 at 3 Gs intersection

This email originated from outside of the organization. Do not click links or open attachments unless you recognize the sender and know the content is safe.

Hello I'm a resident of Forest Hills neighborhood and the decision of what to do at 3 Gs intersection will directly affect my family's daily life, literally.

There is a lot of misinformation out there as I'm sure you're aware. To be clear I and most of the members of the surrounding communities are in favor of option 2 which is already been formally adopted. Those people creating this mis- information and uproar are not the majority of us that will be impacted.

Please don't Allow them to jeopardize what has already been decided and is best for everyone in the area.

I support the decision that has been made by the public and TxDOT through the public input process, which is "Option 2".

bp

# Handcrafted by Brian Powell Managing Partner

A Texas Department of Transportation (TxDOT) message

#EndTheStreakTX

From: Lani Marshall <Lani.Marshall@txdot.gov>
Sent: Wednesday, November 14, 2018 5:35 PM

**To:** Brian Progar

**Cc:** Christine Polito; Michelle Raglon; Joshua Geyer

**Subject:** RE: Gaston/Garland/Grand Intersection **Attachments:** Scan Nov 13, 2018 at 11.24 AM.pdf

Mr. Progar,

Thank you for taking the time and providing us with your comment. Please note that it will be included in the official project documentation.

Sincerely,

Lani Marshall



Lani Marshall, P.E., LEED AP Project Delivery Office/Schematics Development Supervisor (214)319-6585 (Direct)

From: Brian Progar

Sent: Tuesday, November 13, 2018 11:29 AM

To: Lani Marshall

Subject: Gaston/Garland/Grand Intersection

This email originated from outside of the organization. Do not click links or open attachments unless you recognize the sender and know the content is safe.

Ms. Marshall,

Please find the attached regarding the 3G project. As a resident of the area I am concerned that the wrong choice would negatively affect neighborhood. I support remaining with Choice #2.

Regards,

Brian Progar



Dear TxDOT.

My name is Riad Progate and I am a local resident impacted by the decisions made relating to the Gaston/Garland/Grand intersection. I am writing you today to let you know my opinion on the proposed changes at the Garland/Gaston/Grand ("3G") intersection. We would like to inform you of our support of the process (and subsequent result) surrounding the improvement to the 3G intersection. We believe that the public input process was fair, transparent, and that the result ("Option 2") is representative of the feedback provided by the public from those meetings. We further understand the following:

- There were 4 public input meetings dating back to May 2016
  - These meetings were advertised through direct mail compaigns to nearby residents, posted on social media, neighborhood association pages, and covered by the Lokewood Advocate
  - We feel that adequate notice/coverage was provided by the various groups involved
- "Option 2" was selected by residents who took the time to go to the public input meetings beginning back in 2016
  - 70% (14 of 20) of the tables chose some version of the "Reverse-T" intersection (8 tables chose Option 2, 3 tables chose Option 4, and 3 tables chose Option 5)
  - o 25% (5 of 20) of the tables voted for Option 1
  - "Option 1" was among the 5 options presented the first time, but was not selected
- Option 1 would increase the wait time at 3G by 3-4x over Option 2
  - This will result in people cutting down side streets and overfilling neighborhood streets that were not intended to support the level of traffic
- 70% of the morning traffic currently takes Gaston from Gorland
  - TxDOT has studied Option 1 and Option 2 and does not anticipate any additional troffic being driven onto Goston from Garland as a result of Option 2 versus Option 1

We support the decision that hos been made by the public and TxDOT through the public input process, which is "Option 2".

Please do not delay this much needed enhancement to the 3G intersection any further and continue the process that was selected by local residents during the public input meetings.

Thank you,

Email to TxDOT: Lani.Marshall@txdot.gov

From: Lani Marshall <Lani.Marshall@txdot.gov>
Sent: Wednesday, November 14, 2018 11:32 AM

To: Carol

**Cc:** Christine Polito; Michelle Raglon; Joshua Geyer

**Subject:** RE: Prop 2

Good Morning Ms. Lander,

Thank you for taking the time and providing us with your comment as well as attend last night's hearing. Please note that it will be included in the official project documentation.

Sincerely,

Lani Marshall

Lani Marshall, P.E., LEED AP Project Delivery Office/Schematics Development Supervisor (214)319-6585 (Direct)

----Original Message-----

From: Carol

Sent: Wednesday, November 14, 2018 11:26 AM

To: Lani Marshall Subject: Prop 2

This email originated from outside of the organization. Do not click links or open attachments unless you recognize the sender and know the content is safe.

Please add my name to those supporting prop 2. Good strong points from Chris Mac Cayley. I was attending the meeting last night.

Thank you. Carol Lander

Sent from my iPad

[A Texas Department of Transportation (TxDOT) message]<a href="https://urldefense.proofpoint.com/v2/url?u=https-3A\_\_www.txdot.gov\_inside-2Dtxdot\_media-2Dcenter\_featured.html&d=DwlFAg&c=euGZstcaTDllvimEN8b7jXrwqOf-v5A\_CdpgnVfiiMM&r=b0-Wwo3M8yvw1djstz2Wtg&m=eV\_A5AAWxu3aF5jMUPiCz9kojg8qAyhnxBV-lmYG-Tw&s=OfvdlgUwgJnzb8tMqtKb mhZhsEuDMMXFh6Zb4VNKrY&e=>

From: Lani Marshall <Lani.Marshall@txdot.gov>
Sent: Wednesday, November 14, 2018 11:23 AM

**To:** Courtney Van Zandt

**Cc:** Michelle Raglon; Christine Polito; Joshua Geyer

**Subject:** RE: Garland/Gaston/Grand 3G intersection in Dallas, TX

#### Ms.Panatier,

Thank you for taking the time and providing us with your comment. Please note that it will be included in the official project documentation.

Sincerely,

Lani Marshall



Lani Marshall, P.E., LEED AP Project Delivery Office/Schematics Development Supervisor (214)319-6585 (Direct)

From: Courtney Van Zandt

Sent: Wednesday, November 14, 2018 10:09 AM

To: Lani Marshall

Subject: Garland/Gaston/Grand 3G intersection in Dallas, TX

This email originated from outside of the organization. Do not click links or open attachments unless you recognize the sender and know the content is safe.

#### Dear TxDOT.

My name is Courtney Panatier and I am a local resident impacted by the decisions made relating to the Gaston/Garland/Grand intersection. I am writing you today to let you know my opinion on the proposed changes at the Garland/Gaston/Grand ("3G") intersection. We would like to inform you of our support of the process (and subsequent result) surrounding the improvement to the 3G intersection. We believe that the public input process was fair, transparent, and that the result ("Option 2") is representative of the feedback provided by the public from those meetings. We further understand the following: • There were 4 public input meetings dating back to May 2016 o These meetings were advertised through direct mail campaigns to nearby residents, posted on social media, neighborhood association pages, and covered by the Lakewood Advocate o We feel that adequate notice/coverage was provided by the various groups involved • "Option 2" was selected by residents who took the time to go to the public input meetings beginning back in 2016 o 70% (14 of 20) of the tables chose some version of the "Reverse-T" intersection (8 tables chose Option 2, 3 tables chose Option 4, and 3 tables chose Option 5) o 25% (5 of 20) of the tables voted for Option 1 o "Option 1"

was among the 5 options presented the first time, but was not selected • Option 1 would increase the wait time at 3G by 3-4x over Option 2 o This will result in people cutting down side streets and overfilling neighborhood streets that were not intended to support the level of traffic • 70% of the morning traffic currently takes Gaston from Garland o TxDOT has studied Option 1 and Option 2 and does not anticipate any additional traffic being driven onto Gaston from Garland as a result of Option 2 versus Option 1

We support the decision that has been made by the public and TxDOT through the public input process, which is "Option 2". Please do not delay this much needed enhancement to the 3G intersection any further and continue the process that was selected by local residents during the public input meetings. Thank you,

Courtney Panatier
,
A Texas Department of Transportation (TxDOT) message
#EndTheStreakTX
"Enamedicarix

From: Lani Marshall <Lani.Marshall@txdot.gov>
Sent: Wednesday, November 14, 2018 3:20 PM

**To:** Crystal Androvett

**Cc:** Christine Polito; Michelle Raglon; Joshua Geyer

Subject:RE: 3G Option #2 Letter of SupportAttachments:3G\_Letter\_of\_Support\_(Individual).docx

#### Ms. Androvett,

Thank you for taking the time and providing us with your comment. Please note that it will be included in the official project documentation.

Sincerely,

# Lani Marshall



Lani Marshall, P.E., LEED AP Project Delivery Office/Schematics Development Supervisor (214)319-6585 (Direct)

From: Crystal Androvett

Sent: Wednesday, November 14, 2018 1:54 PM

To: Lani Marshall

Subject: 3G Option #2 Letter of Support

This email originated from outside of the organization. Do not click links or open attachments unless you recognize the sender and know the content is safe.

# Crystal Androvett Business Manager ANDROVETT LEGAL MEDIA & MARKETING DALLAS | HOUSTON androvett.com Voted 2018's Best PR Firm

Dear TxDOT,

My name is Crystal Androvett and I am a local resident impacted by the decisions made relating to the Gaston/Garland/Grand intersection. I am writing you today to let you know my opinion on the proposed changes at the Garland/Gaston/Grand ("3G") intersection. We would like to inform you of our support of the process (and subsequent result) surrounding the improvement to the 3G intersection. We believe that the public input process was fair, transparent, and that the result ("Option 2") is representative of the feedback provided by the public from those meetings. We further understand the following:

# • There were 4 public input meetings dating back to May 2016

- o These meetings were advertised through direct mail campaigns to nearby residents, posted on social media, neighborhood association pages, and covered by the Lakewood Advocate
- o We feel that adequate notice/coverage was provided by the various groups involved

# "Option 2" was selected by residents who took the time to go to the public input meetings beginning back in 2016

- o 70% (14 of 20) of the tables chose some version of the "Reverse-T" intersection (8 tables chose Option 2, 3 tables chose Option 4, and 3 tables chose Option 5)
- o 25% (5 of 20) of the tables voted for Option 1
- "Option 1" was among the 5 options presented the first time, but was not selected

#### Option 1 would increase the wait time at 3G by 3-4x over Option 2

o This will result in people cutting down side streets and overfilling neighborhood streets that were not intended to support the level of traffic

# 70% of the morning traffic currently takes Gaston from Garland

 TxDOT has studied Option 1 and Option 2 and does not anticipate any additional traffic being driven onto Gaston from Garland as a result of Option 2 versus Option 1

# We support the decision that has been made by the public and TxDOT through the public input process, which is "Option 2".

Please do not delay this much needed enhancement to the 3G intersection any further and continue the process that was selected by local residents during the public input meetings.

Thank you,

**Crystal Androvett** 

Email to TxDOT: Lani.Marshall@txdot.gov

From: Lani Marshall <Lani.Marshall@txdot.gov>
Sent: Wednesday, November 14, 2018 5:21 PM

**To:** Cynthia Wielgosz Elliott

; Michelle Raglon; Christine Polito; Joshua Geyer

**Subject:** RE: Garland Grand option 2

**Attachments:** 3G Letter of Support Individual.pdf

Ms. Elliott,

Thank you for taking the time and providing us with your comment. Please note that it will be included in the official project documentation.

Sincerely,

Lani Marshall



Lani Marshall, P.E., LEED AP Project Delivery Office/Schematics Development Supervisor (214)319-6585 (Direct)

From: Cynthia Wielgosz Elliott

Sent: Tuesday, November 13, 2018 5:49 PM

To: Lani Marshall

Cc:

Subject: Garland Grand option 2

This email originated from outside of the organization. Do not click links or open attachments unless you recognize the sender and know the content is safe.

Cynthia Wielgosz Elliott

Dear TxDOT,
My name is and I am a local resident impacted by the decisions made relating to the Gaston/Garland/Grand intersection. I am writing you today to let you know my opinion on the proposed changes at the Garland/Gaston/Grand ("3G") intersection. We would like to inform you of our support of the process (and subsequent result) surrounding the improvement to the 3G intersection. We believe that the public input process was fair, transparent, and that the result ("Option 2") is representative of the feedback provided by the public from those meetings. We furthe understand the following:
There were 4 public input meetings dating back to May 2016
<ul> <li>These meetings were advertised through direct mail campaigns to nearby residents, posted on social media, neighborhood association pages, and covered by the Lakewood Advocate</li> </ul>
<ul> <li>We feel that adequate notice/coverage was provided by the various groups involved</li> </ul>
<ul> <li>"Option 2" was selected by residents who took the time to go to the public input meetings beginning back in 2016</li> </ul>
<ul> <li>70% (14 of 20) of the tables chose some version of the "Reverse-T" intersection (8 tables chose Option 2, 3 tables chose Option 4, and 3 tables chose Option 5)</li> </ul>
o 25% (5 of 20) of the tables voted for Option 1
<ul> <li>"Option 1" was among the 5 options presented the first time, but was not selected</li> </ul>
<ul> <li>Option 1 would increase the wait time at 3G by 3-4x over Option 2</li> </ul>
<ul> <li>This will result in people cutting down side streets and overfilling neighborhood streets that were not intended to support the level of traffic</li> </ul>
70% of the morning traffic currently takes Gaston from Garland
<ul> <li>TxDOT has studied Option 1 and Option 2 and does not anticipate any additional traffic being driven onto Gaston from Garland as a result of Option 2 versus Option 1</li> </ul>
We support the decision that has been made by the public and TxDOT through the public input process, which is "Option 2".
Please do not delay this much needed enhancement to the 3G intersection any further and continue the process that was selected by local residents during the public input meetings.
Thank you,

**Email to TxDOT:** <u>Lani.Marshall@txdot.gov</u>

From: Lani Marshall <Lani.Marshall@txdot.gov>
Sent: Wednesday, November 14, 2018 5:03 PM

To: David LaBrec

**Cc:** Christine Polito; Michelle Raglon; Joshua Geyer

**Subject:** RE: 3G intersection in Dallas

Mr. LaBrec,

Thank you for attending our public hearing last night, we appreciate you taking the time and providing us with your comment. Please note that it will be included in the official project documentation.

Sincerely,

Lani Marshall

Lani Marshall, P.E., LEED AP Project Delivery Office/Schematics Development Supervisor (214)319-6585 (Direct)

----Original Message----

From: David LaBrec

Sent: Wednesday, November 14, 2018 4:58 AM

To: Lani Marshall

Subject: 3G intersection in Dallas

This email originated from outside of the organization. Do not click links or open attachments unless you recognize the sender and know the content is safe.

Ms. Marshall,

I wish to follow up on the hearing held last night regarding this matter.

I was a Dallas City Attorney for a number of years in the 80's and represented the DFW airport in many matters related to noise complaints from citizens living next to the airport.

I analogize the Gaston Avenue thoroughfare traffic complaints to that of people who bought homes next to DFW airport. They have no right to complain about the airplane noise because they knew about it when they built or bought the house. Airplanes make noise.


Here, the Gaston owners knew when they bought or built their homes that there would be heavy traffic at times along the Gaston roadway. They also should have known that it is the only four lane roadway connecting east Dallas, other than I30, with uptown, downtown, Baylor medical center among other parts of the city. I30 is a traffic jam during rush hour making Gaston the only alternative other than narrow two lane residential streets. Option 2 is the only feasible option.

Secondly, the argument that children are endangered when they play in their front yards along Gaston is spurious, disingenuous and totally false.

Children don't do it. In all of the years that I have traveled Gaston Avenue I have NEVER observed children-not even one-playing in a front yard.

Please continue with option 2 and thank you for your consideration of this message.

#### Dave LaBrec



 $[A\ Texas\ Department\ of\ Transportation\ (TxDOT)\ message] < https://urldefense.proofpoint.com/v2/url?u=https-3A__www.txdot.gov_inside-2Dtxdot_media-2Dcenter_featured.html&d=DwIGaQ&c=euGZstcaTDllvimEN8b7jXrwqOf-v5A_CdpgnVfiiMM&r=b0-Wwo3M8yvw1djstz2Wtg&m=yeTClQKqSDqekBqeocV5si2-XkisWGC6vi1BVyQOufw&s=bgfjN_Z7Zz4KdAGHsDUY1RcBD0LXQmXi6PJwugTwew8&e=>$ 

From: Lani Marshall <Lani.Marshall@txdot.gov>
Sent: Wednesday, November 14, 2018 5:00 PM

**To:** Dawn Cleaves

**Cc:** Christine Polito; Michelle Raglon; Joshua Geyer

**Subject:** RE: YES for 3 G Option 2

Ms. Cleaves,

Thank you for taking the time and providing us with your comment. Please note that it will be included in the official project documentation.

Sincerely,

Lani Marshall



Lani Marshall, P.E., LEED AP Project Delivery Office/Schematics Development Supervisor (214)319-6585 (Direct)

From: Dawn Cleaves

Sent: Wednesday, November 14, 2018 7:50 AM

To: Lani Marshall

Subject: YES for 3 G Option 2

This email originated from outside of the organization. Do not click links or open attachments unless you recognize the sender and know the content is safe.

Dude! You're the professionals!

You have done due diligence. You made a plan. Now follow through.

You do not need to listen or give audience to some loud mouth rich people who aren't smart enough to figure out that they bought a house on the only feeder connecting east and west south of the lake.

Your responsibility is to the safety of all traveling the intersection.


Continue on with Option 2 please.

I live in Casa Linda and use 3G weekly.

--

# Dawn Cleaves

A Texas Department of Transportation (TxDOT) message



From: Lani Marshall <Lani.Marshall@txdot.gov>
Sent: Wednesday, November 14, 2018 5:09 PM

To: Cheryl Dowler

Cc:Christine Polito; Michelle Raglon; Joshua GeyerSubject:RE: Option 2 @ Gaston/Garland/Grand Intersection

Mrs. & Mr. Dowler,

Thank you for taking the time and providing us with your comment. Please note that it will be included in the official project documentation.

Sincerely,

Lani Marshall



Lani Marshall, P.E., LEED AP Project Delivery Office/Schematics Development Supervisor (214)319-6585 (Direct)

From: Cheryl Dowler

Sent: Tuesday, November 13, 2018 6:26 PM

To: Lani Marshall

Subject: Option 2 @ Gaston/Garland/Grand Intersection

This email originated from outside of the organization. Do not click links or open attachments unless you recognize the sender and know the content is safe.

### Gaston/Garland/Grand Intersection; Option #2

### Dear TxDOT,

Our names are Cheryl and Charles Dowler. We are local residents impacted by the decisions made relating to the Gaston/Garland/Grand intersection. We are writing you today to let you know my opinion on the proposed changes at the Garland/Gaston/Grand ("3G") intersection. We would like to inform you of our support of the process (and subsequent result) surrounding the improvement to the 3G intersection. We believe that the public input process was fair, transparent, and that the result ("Option 2") is representative of the feedback provided by the public from those meetings. We further understand the following:

• There were 4 public input meetings dating back to May 2016

o These meetings were advertised through direct mail campaigns to nearby residents, posted on social media, neighborhood association pages, and covered by the Lakewood Advocate

o We feel that adequate notice/coverage was provided by the various groups involved

## • "Option 2" was selected by residents who took the time to go to the public input meetings beginning back in 2016

- o 70% (14 of 20) of the tables chose some version of the "Reverse-T" intersection (8 tables chose Option 2, 3 tables chose Option 4, and 3 tables chose Option 5)
- o 25% (5 of 20) of the tables voted for Option 1
- o "Option 1" was among the 5 options presented the first time, but was not selected
- Option 1 would increase the wait time at 3G by 3-4x over Option 2
  - o This will result in people cutting down side streets and overfilling neighborhood streets that were not intended to support the level of traffic
- 70% of the morning traffic currently takes Gaston from Garland
  - o TxDOT has studied Option 1 and Option 2 and does not anticipate any additional traffic being driven onto Gaston from Garland as a result of Option 2 versus Option 1

## We support the decision that has been made by the public and TxDOT through the public input process, which is "Option 2".

Please do not delay this much needed enhancement to the 3G intersection any further and continue the process that was selected by local residents during the public input meetings.

Thank you,
Linda and Charles Dowler
Elitar and Charles Bowler
Sent from my iPad
bolk from my fr dd
A Tayon Danarimant of Transportation (Typoc) massage
A Texas Department of Transportation (TxDOT) message
#EndThoCtroal/TV
#EndTheStreakTX
The state of the s

From: Lani Marshall <Lani.Marshall@txdot.gov>
Sent: Wednesday, November 14, 2018 5:06 PM

To: Doctrek

**Cc:** Christine Polito; Michelle Raglon; Joshua Geyer

**Subject:** RE: Option #2

**Attachments:** 3G\_Letter\_of\_Support\_(Individual).pdf

### Dr. Kummer,

Thank you for taking the time and providing us with your comment. Please note that it will be included in the official project documentation.

Sincerely,

### Lani Marshall



Lani Marshall, P.E., LEED AP Project Delivery Office/Schematics Development Supervisor (214)319-6585 (Direct)

From: Doctrek Sent: Tuesday, November 13, 2018 9:48 PM

To: Lani Marshall Subject: Option #2

This email originated from outside of the organization. Do not click links or open attachments unless you recognize the sender and know the content is safe.

Eenclosed is my letter of support. Thank you

Elizabeth A. Kummer MD

"Sometimes, flying feels too godlike to be attained by man. " ~ Charles A. Lindbergh

### GASTON/GARLAND/GRAND INTERSECTION; OPTION #2

Dear TxDOT,

My name is Elizabeth Kummer MD and I am a local resident impacted by the decisions made relating to the Gaston/Garland/Grand intersection. I am writing you today to let you know my opinion on the proposed changes at the Garland/Gaston/Grand ("3G") intersection. We would like to inform you of our support of the process (and subsequent result) surrounding the improvement to the 3G intersection. We believe that the public input process was fair, transparent, and that the result ("Option 2") is representative of the feedback provided by the public from those meetings. We further understand the following:

- There were 4 public input meetings dating back to May 2016
  - These meetings were advertised through direct mail campaigns to nearby residents, posted on social media, neighborhood association pages, and covered by the Lakewood Advocate
  - We feel that adequate notice/coverage was provided by the various groups involved
- "Option 2" was selected by residents who took the time to go to the public input meetings beginning back in 2016
  - 70% (14 of 20) of the tables chose some version of the "Reverse-T" intersection (8 tables chose Option 2, 3 tables chose Option 4, and 3 tables chose Option 5)
  - o 25% (5 of 20) of the tables voted for Option 1
  - "Option 1" was among the 5 options presented the first time, but was not selected
- \* Option 1 would increase the wait time at 3G by 3-4x over Option 2
  - This will result in people cutting down side streets and overfilling neighborhood streets that were not intended to support the level of traffic
- \* 70% of the morning traffic currently takes Gaston from Garland
  - TxDOT has studied Option 1 and Option 2 and does not anticipate any additional traffic being driven onto Gaston from Garland as a result of Option 2 versus Option 1

We support the decision that has been made by the public and TxDOT through the public input process, which is "Option 2".

Please do not delay this much needed enhancement to the 3G intersection any further and continue the process that was selected by local residents during the public input meetings.

Thank you,

Email to TxDOT: Lani.Marshall@txdot.gov

Mail to TxDOT: TxDOT Dallas District Office - 4777 East Highway 80, Mesquite, Texas 75150

From: Lani Marshall < Lani.Marshall@txdot.gov>
Sent: Wednesday, November 14, 2018 5:28 PM

To: MGriggs

**Cc:** Christine Polito; Michelle Raglon; Joshua Geyer

**Subject:** RE: GASTON / GARLAND / EAST GRAND INTERSECTION OPTION 2

Mr. & Mrs. Griggs,

Thank you for taking the time and providing us with your comment. Please note that it will be included in the official project documentation.

Sincerely,

Lani Marshall



Lani Marshall, P.E., LEED AP Project Delivery Office/Schematics Development Supervisor (214)319-6585 (Direct)

From: MGriggs

Sent: Tuesday, November 13, 2018 3:53 PM

To: Lani Marshall

Subject: GASTON / GARLAND / EAST GRAND INTERSECTION OPTION 2

This email originated from outside of the organization. Do not click links or open attachments unless you recognize the sender and know the content is safe.

### GASTON / GARLAND / EAST GRAND INTERSECTION OPTION 2

Dear TxDOT,

My name is \_\_Mary Griggs\_& Michael Griggs\_\_\_\_ and we are local residents impacted by the decisions made relating to the Gaston/Garland/Grand intersection. I am writing you today to let you know my opinion on the proposed changes at the Garland/Gaston/Grand ("3G") intersection. We would like to inform you of our support of the process (and subsequent result) surrounding the improvement to the 3G intersection. We believe that the public input process was fair, transparent, and that the result ("Option 2") is representative of the feedback provided by the public from those meetings. We further understand the following:

### There were 4 public input meetings dating back to May 2016

- These meetings were advertised through direct mail campaigns to nearby residents, posted on social media, neighborhood association pages, and covered by the Lakewood Advocate
- o We feel that adequate notice/coverage was provided by the various groups involved

### "Option 2" was selected by residents who took the time to go to the public input meetings beginning back in 2016

- o 70% (14 of 20) of the tables chose some version of the "Reverse-T" intersection (8 tables chose Option 2, 3 tables chose Option 4, and 3 tables chose Option 5)
- o 25% (5 of 20) of the tables voted for Option 1
- "Option 1" was among the 5 options presented the first time, but was not selected

### Option 1 would increase the wait time at 3G by 3-4x over Option 2

- o This will result in people cutting down side streets and overfilling neighborhood streets that were not intended to support the level of traffic
- 70% of the morning traffic currently takes Gaston from Garland
  - o TxDOT has studied Option 1 and Option 2 and does not anticipate any additional traffic being driven onto Gaston from Garland as a result of Option 2 versus Option 1

# We support the decision that has been made by the public and TxDOT through the public input process, which is "Option 2".

Please do not delay this much needed enhancement to the 3G intersection any further and continue the process that was selected by local residents during the public input meetings.

Thank you,	
Mary E. Griggs &	Michael Griggs

From: Lani Marshall <Lani.Marshall@txdot.gov>
Sent: Wednesday, November 14, 2018 4:52 PM

**To:** Joanie Dickson

**Cc:** Christine Polito; Michelle Raglon; Joshua Geyer

**Subject:** RE: 3G--I support Option 2

Attachments: 3g.pdf

Ms. Dickson,

Thank you for taking the time and providing us with your comment. Please note that it will be included in the official project documentation.

Sincerely,

Lani Marshall



Lani Marshall, P.E., LEED AP
Project Delivery Office/Schematics Development Supervisor
(214)319-6585 (Direct)

From: Joanie Dickson

Sent: Wednesday, November 14, 2018 12:58 PM

To: Lani Marshall

Subject: 3G--I support Option 2

This email originated from outside of the organization. Do not click links or open attachments unless you recognize the sender and know the content is safe.

I have lived on both sides of the lake and currently live on Bryan Parkway in the Swiss Ave Historic District. I travel through the 3G intersection 3 or 4 times a day. I will absolutely cut through the neighborhood if there is only one lane available to turn from southbound Garland to Gaston. The traffic disruption under a one lane plan will be horrific and never ending and the neighbors on all sides of the intersection will feel the pain of the traffic in their front yards.

Folks on Gaston Ave. knew the traffic patterns when they purchased their houses. Property values on Gaston have always been less on Gaston due to the traffic. I passed up purchasing a house on Gaston because I didn't want to deal with the traffic and the lower cost wasn't worth it. That being said, it's no surprise that people travel from one neighborhood to another along Gaston as that has always been the case in the 52 years I've lived in the neighborhood.

The thousands of us who live in the area and travel these roads will be greatly inconvenienced if there is only one lane turning from Garland to Gaston. Businesses will see fewer customers (I'll choose to shop and eat somewhere I can get to).

My family uses all the resources available in the area. We have a child at Woodrow Wilson and a child at Bishop Lynch High School. We ride our bikes from home around White Rock 3 or 4 times a week. I run the trails the other days. I would welcome better sidewalks and crosswalks at the intersection. I support businesses in both Casa Linda and Lakewood.

Please don't opt for a plan that serves the interests of the few who live on Gaston over the vitality of the rest of East Dallas.

Thank you.

Joanie Dickson

A Texas Department of Transportation (TxDOT) message



### GASTON/GARLAND/GRAND INTERSECTION; OPTION #2

- There were 4 public input meetings dating back to May 2016
  - These meetings were advertised through direct mail campaigns to nearby residents, posted on social media, neighborhood association pages, and covered by the Lakewood Advocate
  - We feel that adequate notice/coverage was provided by the various groups involved
- "Option 2" was selected by residents who took the time to go to the public input meetings beginning back in 2016
  - o 70% (14 of 20) of the tables chose some version of the "Reverse-T" intersection (8 tables chose Option 2, 3 tables chose Option 4, and 3 tables chose Option 5)
  - o 25% (5 of 20) of the tables voted for Option 1
  - "Option 1" was among the 5 options presented the first time, but was not selected
- · Option 1 would increase the wait time at 3G by 3-4x over Option 2
  - This will result in people cutting down side streets and overfilling neighborhood streets that were not intended to support the level of traffic
- 70% of the morning traffic currently takes Gaston from Garland
  - TxDOT has studied Option 1 and Option 2 and does not anticipate any additional traffic being driven onto Gaston from Garland as a result of Option 2 versus Option 1

We support the decision that has been made by the public and TxDOT through the public input process, which is "Option 2".

Please do not delay this much needed enhancement to the 3G intersection any further and continue the process that was selected by local residents during the public input meetings.

Thank you,

Email to TxDOT: Lani Marshall@txdot.gov

Dran Bricks

Mail to TxDOT: TxDOT Dallas District Office - 4777 East

Highway 80, Mesquite, Texas 75150

I have lived on both sides of the lake and I travel through the 36 intersection 3-4 times a day travelling from Lakewood to Casa Linda. I will absolutely but through the neighborhood if there is only I lane available to turn from southbound Garland to Gaston.

There are only 2 ways around the lake, Gaston has always been a Monara way to Lahewood the road has been there longer than virtually all residents. Corners of homes on Gaston knew the traffic patterns when they bought their houses as it has never been different. Please don't penulize the http://www.foresthillsdallas.org/3G Letter of Support (Individual) dock businesses for the benefit of the Page 2 of 2 few who live on Gaston

From: Lani Marshall <Lani.Marshall@txdot.gov>
Sent: Wednesday, November 14, 2018 5:35 PM

**To:** Jennifer Lerom-Cooper

**Cc:** Christine Polito; Michelle Raglon; Joshua Geyer

**Subject:** RE: Letter of support: Option 2

Ms. Cooper,

Thank you for taking the time and providing us with your comment. Please note that it will be included in the official project documentation.

Sincerely,

Lani Marshall



Lani Marshall, P.E., LEED AP Project Delivery Office/Schematics Development Supervisor (214)319-6585 (Direct)

Sent: Tuesday, November 13, 2018 11:29 AM

To: Lani Marshall

Subject: Letter of support: Option 2

This email originated from outside of the organization. Do not click links or open attachments unless you recognize the sender and know the content is safe.

### Gaston/Garland/Grand Intersection; Option #2

Dear TxDOT,

My name is Jennifer Cooper and I am a local resident impacted by the decisions made relating to the Gaston/Garland/Grand intersection. I am writing you today to let you know my opinion on the proposed changes at the Garland/Gaston/Grand ("3G") intersection. I would like to inform you of our support of the process (and subsequent result) surrounding the improvement to the 3G intersection. We believe that the public input process was fair, transparent, and that the result ("Option 2") is representative of the feedback provided by the public from those meetings. I further understand the following:

### • There were 4 public input meetings dating back to May 2016

- o These meetings were advertised through direct mail campaigns to nearby residents, posted on social media, neighborhood association pages, and covered by the Lakewood Advocate
- o We feel that adequate notice/coverage was provided by the various groups involved

## • "Option 2" was selected by residents who took the time to go to the public input meetings beginning back in 2016

- o 70% (14 of 20) of the tables chose some version of the "Reverse-T" intersection (8 tables chose Option 2, 3 tables chose Option 4, and 3 tables chose Option 5)
- o 25% (5 of 20) of the tables voted for Option 1
- o "Option 1" was among the 5 options presented the first time, but was not selected
- Option 1 would increase the wait time at 3G by 3-4x over Option 2
  - o This will result in people cutting down side streets and overfilling neighborhood streets that were not intended to support the level of traffic
- 70% of the morning traffic currently takes Gaston from Garland
  - o TxDOT has studied Option 1 and Option 2 and does not anticipate any additional traffic being driven onto Gaston from Garland as a result of Option 2 v

## We support the decision that has been made by the public and TxDOT through the public input process, which is "Option 2".

Please do not delay this much needed enhancement to the 3G intersection any further and continue the process that was selected by local residents during the public input meetings.

#EndTheStreakTX
A Texas Department of Transportation (TxDOT) message
Jennifer Cooper (Forest Hill's resident)
Thank you,

From: Lani Marshall <Lani.Marshall@txdot.gov>
Sent: Wednesday, November 14, 2018 11:50 AM

To: Joan ROSE

**Cc:** Christine Polito; Michelle Raglon; Joshua Geyer

**Subject:** RE: Letter in favor of Option #2, Garland/Gaston/Grand intersection

Good Morning Ms. Rose,

I apologize that you weren't able to find a parking spot! We had a great turnout from the residents, almost 400 interested party/residents showed up on a cold night. We are in the process of posting the presentation as well as the exhibits that were shown at the public hearing will be posted on the <u>keepitmovingdallas.com</u> website by the end of the week. I went ahead and took the liberty to send you the link to take you directly to the public hearing site for your convenience.

http://www.keepitmovingdallas.com/public-hearings/2018/sh-78-at-gaston-avenue-public-hearing

Please feel free to e-mail or call me directly if you have any additional questions.

Lani



Lani Marshall, P.E., LEED AP Project Delivery Office/Schematics Development Supervisor (214)319-6585 (Direct)

From:

Sent: Wednesday, November 14, 2018 11:42 AM

To: Lani Marshall

Subject: Re: Letter in favor of Option #2, Garland/Gaston/Grand intersection

This email originated from outside of the organization. Do not click links or open attachments unless you recognize the sender and know the content is safe.

How was last evening's event? I tried to go, but couldn't find a parking space!!!!

On Nov 9, 2018, at 2:21 PM, Lani Marshall < Lani.Marshall@txdot.gov> wrote:

Ms. Rose,

Thank you for taking the time and providing us with your comment. Please note that it will be included in the official project documentation.

Sincerely,

### Lani Marshall

<image001.jpg>
Lani Marshall, P.E., LEED AP
Project Delivery Office/Schematics Development Supervisor
(214)319-6585 (Direct)

From: Joan ROSE

Sent: Thursday, November 08, 2018 4:55 PM

To: Lani Marshall

Subject: Letter in favor of Option #2, Garland/Gaston/Grand intersection

This email originated from outside of the organization. Do not click links or open attachments unless you recognize the sender and know the content is safe.

Please see the attached letter. Thank you for your time.

Joan Rose

A Texas Department of Transportation (TxDOT) message



<3G\_Letter\_of\_Support\_(Individual).docx>

A Texas Department of Transportation (TxDOT) message

#EndTheStreakTX

From: Lani Marshall <Lani.Marshall@txdot.gov>
Sent: Wednesday, November 14, 2018 11:37 AM

**To:** john botefuhr; Michelle Raglon **Cc:** Joshua Geyer; Christine Polito

**Subject:** RE: Thank you!

Good Morning John,

It was so nice to meet you in person last night. Thank you for your kind words.

As of the exhibits, hang tight for me, we are in the process of posting the schematics on line today. I will let you know when that happens.

Hope you have a great week!

Lani



Lani Marshall, P.E., LEED AP Project Delivery Office/Schematics Development Supervisor (214)319-6585 (Direct)

From: john botefuhr

Sent: Wednesday, November 14, 2018 11:32 AM

To: Lani Marshall; Michelle Raglon

Subject: Thank you!

This email originated from outside of the organization. Do not click links or open attachments unless you recognize the sender and know the content is safe.

Thank you for putting up with us. I know this is a strenuous process. Is there a .pdf or picture of the design presented on the tables from last night? My neighborhood Association would like to see.

Thank you.

--

With every good wish,

John Botefuhr

### Adjust Chiropractic

http://www.adjustchiropracticdallas.com/

### Typos subject to dictation and auto correct errors.

The information contained in this message and any attachments is intended only for the use of the individual or entity to which it is addressed, and may contain information that is PRIVILEGED, CONFIDENTIAL, and exempt from disclosure under applicable law. If you are not the intended recipient, you are prohibited from copying, distributing, or using the information. Please contact the sender immediately by return e-mail and delete the original message from your system. Typos subject to voice dictation errors.

A Texas Department of Transportation (TxDOT) message



From: Lani Marshall < Lani.Marshall@txdot.gov>
Sent: Wednesday, November 14, 2018 12:11 PM

**To:** John Phillips

**Cc:** Christine Polito; Michelle Raglon; Joshua Geyer

**Subject:** RE: Garland, Grand, Gaston intersection

### Good Afternoon Mr. Phillips,

We had a great turnout from the residents, almost 400 interested party/residents showed up on a cold night. We are in the process of posting the presentation as well as the exhibits that were shown at the public hearing will be posted on the <a href="https://example.com/keepitmovingdallas.com">keepitmovingdallas.com</a> website by the end of the week. I went ahead and took the liberty to send you the link to take you directly to the public hearing site for your convenience.

http://www.keepitmovingdallas.com/public-hearings/2018/sh-78-at-gaston-avenue-public-hearing

Thank you for your comment, it will be incorporated into official project documentation.

Please feel free to e-mail or call me directly if you have any additional questions.

Lani



Lani Marshall, P.E., LEED AP Project Delivery Office/Schematics Development Supervisor (214)319-6585 (Direct)

From: John Phillips

Sent: Wednesday, November 14, 2018 9:10 AM

To: Lani Marshall

Subject: Garland, Grand, Gaston intersection

This email originated from outside of the organization. Do not click links or open attachments unless you recognize the sender and know the content is safe.

Hello,

I was unable to attend the meeting last night. I live in Little Forest Hills and support option 2.

Thank you, John Phillips

From: Lani Marshall < Lani.Marshall@txdot.gov>
Sent: Wednesday, November 14, 2018 5:21 PM

**To:** Joe Bevers

**Cc:** Christine Polito; Michelle Raglon; Joshua Geyer

**Subject:** RE: Option #2

Mr. Bevers,

Thank you for taking the time and providing us with your comment. Please note that it will be included in the official project documentation.

Sincerely,

Lani Marshall



Lani Marshall, P.E., LEED AP Project Delivery Office/Schematics Development Supervisor (214)319-6585 (Direct)

From: Joe Bevers

Sent: Tuesday, November 13, 2018 5:48 PM

To: Lani Marshall Subject: Option #2

This email originated from outside of the organization. Do not click links or open attachments unless you recognize the sender and know the content is safe.

### Gaston/Garland/Grand Intersection; Option #2

### Dear TxDOT,

My name is Joseph Bevers and I am a local resident impacted by the decisions made relating to the Gaston/Garland/Grand intersection. I am writing you today to let you know my opinion on the proposed changes at the Garland/Gaston/Grand ("3G") intersection. We would like to inform you of our support of the process (and subsequent result) surrounding the improvement to the 3G intersection. We believe that the public input process was fair, transparent, and that the result ("Option 2") is representative of the feedback provided by the public from those meetings. We further understand the following:

• There were 4 public input meetings dating back to May 2016

o These meetings were advertised through direct mail campaigns to nearby residents, posted on social media, neighborhood association pages, and covered by the Lakewood Advocate

o We feel that adequate notice/coverage was provided by the various groups involved


## • "Option 2" was selected by residents who took the time to go to the public input meetings beginning back in 2016

- o 70% (14 of 20) of the tables chose some version of the "Reverse-T" intersection (8 tables chose Option 2, 3 tables chose Option 4, and 3 tables chose Option 5)
- o 25% (5 of 20) of the tables voted for Option 1
- o "Option 1" was among the 5 options presented the first time, but was not selected
- Option 1 would increase the wait time at 3G by 3-4x over Option 2
  - o This will result in people cutting down side streets and overfilling neighborhood streets that were not intended to support the level of traffic
- 70% of the morning traffic currently takes Gaston from Garland
  - o TxDOT has studied Option 1 and Option 2 and does not anticipate any additional traffic being driven onto Gaston from Garland as a result of Option 2 versus Option 1

## We support the decision that has been made by the public and TxDOT through the public input process, which is "Option 2".

Please do not delay this much needed enhancement to the 3G intersection any further and continue the process that was selected by local residents during the public input meetings.

Thank you,



From: Lani Marshall <Lani.Marshall@txdot.gov>
Sent: Wednesday, November 14, 2018 5:18 PM

**To:** Josh Theodore

**Cc:** chris.mccauley1@yahoo.com;

mark.clayton@dallascityhall.com; Michelle Raglon; Christine Polito; Joshua Geyer

**Subject:** RE: 3G Feedback

Good Afternoon Mr. Theodore,

We had a great turnout from the residents, almost 400 interested party/residents showed up on a cold night. We are in the process of posting the presentation as well as the exhibits that were shown at the public hearing will be posted on the <a href="keepitmovingdallas.com">keepitmovingdallas.com</a> website by the end of the week. I went ahead and took the liberty to send you the link to take you directly to the public hearing site for your convenience.

http://www.keepitmovingdallas.com/public-hearings/2018/sh-78-at-gaston-avenue-public-hearing

Thank you for your comment, it will be incorporated into official project documentation.

Please feel free to e-mail or call me directly if you have any additional questions.

Lani



Lani Marshall, P.E., LEED AP Project Delivery Office/Schematics Development Supervisor (214)319-6585 (Direct)

From: Josh Theodore

Sent: Tuesday, November 13, 2018 6:01 PM

To: Lani Marshall

Cc: ; mark.clayton@dallascityhall.com

Subject: 3G Feedback

This email originated from outside of the organization. Do not click links or open attachments unless you recognize the sender and know the content is safe.

#### Dear Lani

I am a neighbor and architect in Lake Park Estates (LPENA) near Casa Linda. We have lived in our East Dallas home for over 20-years and are very accustomed to the dangers of 3G.

I have attended many of the prior meetings on the intersection improvements, but unfortunately am traveling back to Dallas from Phoenix and will not be able to attend the meeting tonight. I wanted to share some thoughts below with you that could even further improve the traffic - for cars, pedestrians and cyclists - as a potential Option 2 improvement.

One of the opportunities that could clean up the intersection requires purchase of a portion the SW corner property. To my knowledge, this option really hasn't been explored. At least, I haven't recalled seeing it in the 5 previous studies.





This purchase should generate enough land to adjust the grading of the roads and allow for the creation of a better T-intersection. With this option, smooth, but not as sweeping, double right turn lanes onto Gaston from Garland Rd. could be created. These less sweeping turn lanes would help slow the traffic a bit moving from Garland to Grand, but would not require the "hard right" for which opponents to Option 2 have lobbied. Similarly, better right turns feeding from Gaston on to Garland could be created. This straighter T might even give some land back to Canes to improve their parking lot. And it would allow for a controlled access to/from The Lot by better aligning the T with their parking lot.

I'm not sure why if land acquisition was ever considered. Perhaps it was looked at by Kimley Horn but never presented to the public. Perhaps it's not as viable as it appears to me. Perhaps the seller doesn't want to sell, or TxDOT or the City of Dallas haven't wanted to buy it. That parcel has been vacant for decades, is a relative eyesore and is difficult to develop commercially given the parking and access issues.

Overall, I am strongly in favor of Option 2, but I do think with some additional creativity and a few more dollars, we can make it even better.

I can be reached by email

I look forward to hearing the outcomes.

Respectfully,

Josh Theodore

A Texas Department of Transportation (TxDOT) message

#EndTheStreakTX

From: Lani Marshall <Lani.Marshall@txdot.gov>
Sent: Wednesday, November 14, 2018 5:20 PM

To: Kimberly Reister

Cc:Christine Polito; Michelle Raglon; Joshua GeyerSubject:RE: 3G\_Letter\_of\_Support\_(Individual).docxAttachments:3G\_Letter\_of\_Support\_(Individual).docx

Ms. Reister,

Thank you for taking the time and providing us with your comment. Please note that it will be included in the official project documentation.

Sincerely,

Lani Marshall



Lani Marshall, P.E., LEED AP Project Delivery Office/Schematics Development Supervisor (214)319-6585 (Direct)

From: Kimberly Reister

Sent: Tuesday, November 13, 2018 5:49 PM

To: Lani Marshall

Subject: 3G\_Letter\_of\_Support\_(Individual).docx

This email originated from outside of the organization. Do not click links or open attachments unless you recognize the sender and know the content is safe.

Hi. My name is Kimberly Reister and I live at phone. I'm hoping this will suffice for Supporting the decision of TxDOT.

http://www.foresthillsdallas.org/3G Letter of Support (Individual).docx

Thanks, Kimberly

### GASTON/GARLAND/GRAND INTERSECTION; OPTION #2

Dear TxDOT,
My name is and I am a local resident impacted by the decisions made relating to the Gaston/Garland/Grand intersection. I am writing you today to let you know my opinion on the proposed changes at the Garland/Gaston/Grand ("3G") intersection. We would like to inform you of our support of the process (and subsequent result) surrounding the improvement to the 3G intersection. We believe that the public input process was fair, transparent, and that the result ("Option 2") is representative of the feedback provided by the public from those meetings. We further understand the following:
There were 4 public input meetings dating back to May 2016
<ul> <li>These meetings were advertised through direct mail campaigns to nearby residents, posted on social media, neighborhood association pages, and covered by the Lakewood Advocate</li> </ul>
<ul> <li>We feel that adequate notice/coverage was provided by the various groups involved</li> </ul>
<ul> <li>"Option 2" was selected by residents who took the time to go to the public input meetings beginning back in 2016</li> </ul>
<ul> <li>70% (14 of 20) of the tables chose some version of the "Reverse-T" intersection (8 tables chose Option 2, 3 tables chose Option 4, and 3 tables chose Option 5)</li> </ul>
o 25% (5 of 20) of the tables voted for Option 1
<ul> <li>"Option 1" was among the 5 options presented the first time, but was not selected</li> </ul>
<ul> <li>Option 1 would increase the wait time at 3G by 3-4x over Option 2</li> </ul>
<ul> <li>This will result in people cutting down side streets and overfilling neighborhood streets that were not intended to support the level of traffic</li> </ul>
70% of the morning traffic currently takes Gaston from Garland
<ul> <li>TxDOT has studied Option 1 and Option 2 and does not anticipate any additional traffic being driven onto Gaston from Garland as a result of Option 2 versus Option 1</li> </ul>
We support the decision that has been made by the public and TxDOT through the public input process, which is "Option 2".
Please do not delay this much needed enhancement to the 3G intersection any further and continue the process that was selected by local residents during the public input meetings.
Thank you,

Email to TxDOT: Lani.Marshall@txdot.gov

Mail to TxDOT: TxDOT Dallas District Office - 4777 East Highway 80, Mesquite, Texas 75150

From: Lani Marshall <Lani.Marshall@txdot.gov>
Sent: Wednesday, November 14, 2018 4:11 PM

To: Kirk DeCardenas

**Cc:** Christine Polito; Michelle Raglon; Joshua Geyer

**Subject:** RE: Gaston/Garland/Grand Intersection

### Mr. DeCardenas,

Thank you for taking the time and providing us with your comment. Please note that it will be included in the official project documentation.

Sincerely,

### Lani Marshall



Lani Marshall, P.E., LEED AP Project Delivery Office/Schematics Development Supervisor (214)319-6585 (Direct)

From: Kirk DeCardenas

Sent: Wednesday, November 14, 2018 1:19 PM

To: Lani Marshall

Subject: Gaston/Garland/Grand Intersection

This email originated from outside of the organization. Do not click links or open attachments unless you recognize the sender and know the content is safe.

Ms Marshall,

### I support Option 2.

My name is Kirk DeCardenas and I am a local resident impacted by the decisions made relating to the Gaston/Garland/Grand intersection. Specifically, my family and I live in the Hollywood/Santa Monica neighborhood at 7005 Hammond. I'm writing to let you know we support all of the work and process that happened to get us to this point. Having

reviewed the options and the findings and recommendations of TxDOT, my opinion is that Option 2 clearly provides the most advantageous solution to the majority of effected neighborhoods.

I don't understand the argument that this option will create more Garland->Gaston traffic. I've been an east dallas resident for almost 59 years and I can't imagine a destination where, if I were coming from the lake, my decision to take Gaston or Grand would be influenced by the ease of turning onto Gaston.

I drive through that intersection often and can attest to the lack of safety going from Grand to Gaston. My wife loves the tacos at La Banqueta (check them out) so I'm often driving there after dark. We need to get this intersection improved.

Thanks for your time and effort to improve our neighborhood.

Regards,

Kirk DeCardenas

P.S. If I can do anything to support you or your office, please let me know.

A Texas Department of Transportation (TxDOT) message



From: Lani Marshall <Lani.Marshall@txdot.gov>
Sent: Wednesday, November 14, 2018 5:27 PM

To: Lauren Wallace

**Cc:** Christine Polito; Michelle Raglon; Joshua Geyer

**Subject:** RE: 3G

Ms. Wallace,

Thank you for taking the time and providing us with your comment. Please note that it will be included in the official project documentation.

Sincerely,

### Lani Marshall



Lani Marshall, P.E., LEED AP Project Delivery Office/Schematics Development Supervisor (214)319-6585 (Direct)

From: Lauren Wallace

Sent: Tuesday, November 13, 2018 4:02 PM

To: Lani Marshall

Cc: Philip.Kingston@dallascityhall.com

Subject: 3G

This email originated from outside of the organization. Do not click links or open attachments unless you recognize the sender and know the content is safe.

Dear TxDOT,

My name is Lauren Wallace and I am a local resident impacted by the decisions made relating to the Gaston/Garland/Grand intersection. I am writing you today to let you know my opinion on the proposed changes at the Garland/Gaston/Grand ("3G") intersection. We would like to inform you of our support of the process (and subsequent result) surrounding the improvement to the 3G intersection. We believe that the public input process was fair, transparent, and that the result ("Option 2") is representative of the feedback provided by the public from those meetings. We further understand the following:

• There were 4 public input meetings dating back to May 2016

o These meetings were advertised through direct mail campaigns to nearby residents, posted on social media, neighborhood association pages, and covered by the Lakewood Advocate

o We feel that adequate notice/coverage was provided by the various groups involved

## • "Option 2" was selected by residents who took the time to go to the public input meetings beginning back in 2016

- o 70% (14 of 20) of the tables chose some version of the "Reverse-T" intersection (8 tables chose Option 2, 3 tables chose Option 4, and 3 tables chose Option 5)
- o 25% (5 of 20) of the tables voted for Option 1
- o "Option 1" was among the 5 options presented the first time, but was not selected
- Option 1 would increase the wait time at 3G by 3-4x over Option 2
  - o This will result in people cutting down side streets and overfilling neighborhood streets that were not intended to support the level of traffic
- 70% of the morning traffic currently takes Gaston from Garland
  - o TxDOT has studied Option 1 and Option 2 and does not anticipate any additional traffic being driven onto Gaston from Garland as a result of Option 2 versus Option 1

## We support the decision that has been made by the public and TxDOT through the public input process, which is "Option 2".

Please do not delay this much needed enhancement to the 3G intersection any further and continue the process that was selected by local residents during the public input meetings.

Lauren Wallace

A Texas Department of Transportation (TxDOT) message

#EndTheStreakTX

Thank you,

From: Lani Marshall <Lani.Marshall@txdot.gov>
Sent: Wednesday, November 14, 2018 5:23 PM

To: MARY SUE HAYWARD

Cc:Christine Polito; Michelle Raglon; Joshua GeyerSubject:RE: Gaston/Garland/Grand Intersection, Option #2

**Attachments:** 3G\_Letter\_of\_Support\_(Individual).docx

Ms. Hayward,

Thank you for taking the time and providing us with your comment. Please note that it will be included in the official project documentation.

Sincerely,

Lani Marshall



Lani Marshall, P.E., LEED AP Project Delivery Office/Schematics Development Supervisor (214)319-6585 (Direct)

From: MARY SUE HAYWARD

Sent: Tuesday, November 13, 2018 4:58 PM

To: Lani Marshall

Subject: Gaston/Garland/Grand Intersection, Option #2

This email originated from outside of the organization. Do not click links or open attachments unless you recognize the sender and know the content is safe.

\*\*\*The attached form is a printer friendly version of the email below\*\*\*\*

Dear TxDOT,

My name is Mary Sue Hayward and I am a local resident impacted by the decisions made relating to the Gaston/Garland/Grand intersection. I am writing you today to let you know my opinion on the proposed changes at the Garland/Gaston/Grand ("3G") intersection. We would like to inform you of our support of the process (and subsequent result) surrounding the improvement to the 3G intersection. We believe that the public input process

was fair, transparent, and that the result ("Option 2") is representative of the feedback provided by the public from those meetings. We further understand the following:

### • There were 4 public input meetings dating back to May 2016

- o These meetings were advertised through direct mail campaigns to nearby residents, posted on social media, neighborhood association pages, and covered by the Lakewood Advocate
- o We feel that adequate notice/coverage was provided by the various groups involved

## • "Option 2" was selected by residents who took the time to go to the public input meetings beginning back in 2016

- o 70% (14 of 20) of the tables chose some version of the "Reverse-T" intersection (8 tables chose Option 2, 3 tables chose Option 4, and 3 tables chose Option 5)
- o 25% (5 of 20) of the tables voted for Option 1
- o "Option 1" was among the 5 options presented the first time, but was not selected

### • Option 1 would increase the wait time at 3G by 3-4x over Option 2

- This will result in people cutting down side streets and overfilling neighborhood streets that were not intended to support the level of traffic
- 70% of the morning traffic currently takes Gaston from Garland
  - TxDOT has studied Option 1 and Option 2 and does not anticipate any additional traffic being driven onto Gaston from Garland as a result of Option 2 versus Option 1

# We support the decision that has been made by the public and TxDOT through the public input process, which is "Option 2".

Please do not delay this much needed enhancement to the 3G intersection any further and continue the process that was selected by local residents during the public input meetings.

Thank you,		
Mary Sue Hayward		



### GASTON/GARLAND/GRAND INTERSECTION; OPTION #2

Dear TxDOT,

My name is Mary Sue Hayward and I am a local resident impacted by the decisions made relating to the Gaston/Garland/Grand intersection. I am writing you today to let you know my opinion on the proposed changes at the Garland/Gaston/Grand ("3G") intersection. We would like to inform you of our support of the process (and subsequent result) surrounding the improvement to the 3G intersection. We believe that the public input process was fair, transparent, and that the result ("Option 2") is representative of the feedback provided by the public from those meetings. We further understand the following:

### There were 4 public input meetings dating back to May 2016

- o These meetings were advertised through direct mail campaigns to nearby residents, posted on social media, neighborhood association pages, and covered by the Lakewood Advocate
- o We feel that adequate notice/coverage was provided by the various groups involved

### "Option 2" was selected by residents who took the time to go to the public input meetings beginning back in 2016

- o 70% (14 of 20) of the tables chose some version of the "Reverse-T" intersection (8 tables chose Option 2, 3 tables chose Option 4, and 3 tables chose Option 5)
- o 25% (5 of 20) of the tables voted for Option 1
- "Option 1" was among the 5 options presented the first time, but was not selected

### Option 1 would increase the wait time at 3G by 3-4x over Option 2

o This will result in people cutting down side streets and overfilling neighborhood streets that were not intended to support the level of traffic

### 70% of the morning traffic currently takes Gaston from Garland

 TxDOT has studied Option 1 and Option 2 and does not anticipate any additional traffic being driven onto Gaston from Garland as a result of Option 2 versus Option 1

# We support the decision that has been made by the public and TxDOT through the public input process, which is "Option 2".

Please do not delay this much needed enhancement to the 3G intersection any further and continue the process that was selected by local residents during the public input meetings.

Thank you,

Mary Sue Hayward

Email to TxDOT: Lani.Marshall@txdot.gov

Mail to TxDOT: TxDOT Dallas District Office - 4777 East Highway 80, Mesquite, Texas 75150

From: Lani Marshall <Lani.Marshall@txdot.gov>
Sent: Wednesday, November 14, 2018 5:32 PM

**To:** Matthew Shipley

**Cc:** Christine Polito; Michelle Raglon; Joshua Geyer

**Subject:** RE: Support for Option 2 SG

**Attachments:** 3G\_Letter\_of\_Support\_(Individual).pdf

Mr. Shipley,

Thank you for taking the time and providing us with your comment. Please note that it will be included in the official project documentation.

Sincerely,

Lani Marshall



Lani Marshall, P.E., LEED AP Project Delivery Office/Schematics Development Supervisor (214)319-6585 (Direct)

From: Matthew Shipley

Sent: Tuesday, November 13, 2018 11:37 AM

To: Lani Marshall

Subject: Support for Option 2 SG

This email originated from outside of the organization. Do not click links or open attachments unless you recognize the sender and know the content is safe.

### GASTON/GARLAND/GRAND INTERSECTION; OPTION #2

Dear TxDOT,

My name is Matthew Shipley and I am a local resident impacted by the decisions made relating to the Gaston/Garland/Grand intersection. I am writing you today to let you know my opinion on the proposed changes at the Garland/Gaston/Grand ("3G") intersection. We would like to inform you of our support of the process (and subsequent result) surrounding the improvement to the 3G intersection. We believe that the public input process was fair, transparent, and that the result ("Option 2") is representative of the feedback provided by the public from those meetings. We further understand the following:

### There were 4 public input meetings dating back to May 2016

- o These meetings were advertised through direct mail campaigns to nearby residents, posted on social media, neighborhood association pages, and covered by the Lakewood Advocate
- o We feel that adequate notice/coverage was provided by the various groups involved

## • "Option 2" was selected by residents who took the time to go to the public input meetings beginning back in 2016

- o 70% (14 of 20) of the tables chose some version of the "Reverse-T" intersection (8 tables chose Option 2, 3 tables chose Option 4, and 3 tables chose Option 5)
- o 25% (5 of 20) of the tables voted for Option 1
- o "Option 1" was among the 5 options presented the first time, but was not selected

### Option 1 would increase the wait time at 3G by 3-4x over Option 2

• This will result in people cutting down side streets and overfilling neighborhood streets that were not intended to support the level of traffic

### 70% of the morning traffic currently takes Gaston from Garland

o TxDOT has studied Option 1 and Option 2 and does not anticipate any additional traffic being driven onto Gaston from Garland as a result of Option 2 versus Option 1

# We support the decision that has been made by the public and TxDOT through the public input process, which is "Option 2".

Please do not delay this much needed enhancement to the 3G intersection any further and continue the process that was selected by local residents during the public input meetings.

Thank you,

\_\_\_\_\_

Email to TxDOT: Lani.Marshall@txdot.gov

Mail to TxDOT: TxDOT Dallas District Office - 4777 East Highway 80, Mesquite, Texas 75150

From: Lani Marshall <Lani.Marshall@txdot.gov>
Sent: Wednesday, November 14, 2018 5:22 PM

To: Maureen Mann

**Cc:** Christine Polito; Michelle Raglon; Joshua Geyer

**Subject:** RE: 3G intersection

Ms. Mann,

Thank you for taking the time and providing us with your comment. Please note that it will be included in the official project documentation.

Sincerely,

Lani Marshall



Lani Marshall, P.E., LEED AP Project Delivery Office/Schematics Development Supervisor (214)319-6585 (Direct)

From: Maureen Mann

Sent: Tuesday, November 13, 2018 5:14 PM

To: Lani Marshall

Subject: 3G intersection

This email originated from outside of the organization. Do not click links or open attachments unless you recognize the sender and know the content is safe.

### Dear TxDOT,

My name is Maureen Mann and I am a local resident impacted by the decisions made relating to the Gaston/Garland/Grand intersection. I am writing you today to let you know my opinion on the proposed changes at the Garland/Gaston/Grand ("3G") intersection. We would like to inform you of our support of the process (and subsequent result) surrounding the improvement to the 3G intersection. We believe that the public input process was fair, transparent, and that the result ("Option 2") is representative of the feedback provided by the public from those meetings. We further understand the following:

• There were 4 public input meetings dating back to May 2016

- o These meetings were advertised through direct mail campaigns to nearby residents, posted on social media, neighborhood association pages, and covered by the Lakewood Advocate
- o We feel that adequate notice/coverage was provided by the various groups involved

## • "Option 2" was selected by residents who took the time to go to the public input meetings beginning back in 2016

- o 70% (14 of 20) of the tables chose some version of the "Reverse-T" intersection (8 tables chose Option 2, 3 tables chose Option 4, and 3 tables chose Option 5)
- o 25% (5 of 20) of the tables voted for Option 1
- o "Option 1" was among the 5 options presented the first time, but was not selected
- Option 1 would increase the wait time at 3G by 3-4x over Option 2
  - o This will result in people cutting down side streets and overfilling neighborhood streets that were not intended to support the level of traffic
- 70% of the morning traffic currently takes Gaston from Garland
  - o TxDOT has studied Option 1 and Option 2 and does not anticipate any additional traffic being driven onto Gaston from Garland as a result of Option 2 versus Option 1

# We support the decision that has been made by the public and TxDOT through the public input process, which is "Option 2".

Please do not delay this much needed enhancement to the 3G intersection any further and continue the process that was selected by local residents during the public input meetings.

mank you,		
Maureen Mann		

Th and -----

From: Lani Marshall <Lani.Marshall@txdot.gov>
Sent: Wednesday, November 14, 2018 5:34 PM

To: Lucy McCauley

**Cc:** Christine Polito; Michelle Raglon; Joshua Geyer

**Subject:** RE: 3G Option #2

**Attachments:** 3G\_Letter\_of\_Support\_(Individual).docx

Ms. McCauley & Mr. Bambach,

Thank you for taking the time and providing us with your comment. Please note that it will be included in the official project documentation.

Sincerely,

Lani Marshall



Lani Marshall, P.E., LEED AP Project Delivery Office/Schematics Development Supervisor (214)319-6585 (Direct)

From: Lucy McCauley

Sent: Tuesday, November 13, 2018 11:35 AM

To: Lani Marshall Subject: 3G Option #2

This email originated from outside of the organization. Do not click links or open attachments unless you recognize the sender and know the content is safe.

Ms. Marshall,

Please see our letter supporting Option #2 attached.

many thanks,

Lucy McCauley and Charles Bambach (Hollywood Heights)

Dear TxDOT,

My name is LUCY McCAULEY and CHARLES BAMBACH and we are local residents impacted by the decisions made relating to the Gaston/Garland/Grand intersection. We write you today to let you know our opinion on the proposed changes at the Garland/Gaston/Grand ("3G") intersection. We would like to inform you of our support of the process (and subsequent result) surrounding the improvement to the 3G intersection. We believe that the public input process was fair, transparent, and that the result ("Option 2") is representative of the feedback provided by the public from those meetings. We further understand the following:

#### • There were 4 public input meetings dating back to May 2016

- o These meetings were advertised through direct mail campaigns to nearby residents, posted on social media, neighborhood association pages, and covered by the Lakewood Advocate
- o We feel that adequate notice/coverage was provided by the various groups involved

## • "Option 2" was selected by residents who took the time to go to the public input meetings beginning back in 2016

- o 70% (14 of 20) of the tables chose some version of the "Reverse-T" intersection (8 tables chose Option 2, 3 tables chose Option 4, and 3 tables chose Option 5)
- o 25% (5 of 20) of the tables voted for Option 1
- "Option 1" was among the 5 options presented the first time, but was not selected

#### Option 1 would increase the wait time at 3G by 3-4x over Option 2

o This will result in people cutting down side streets and overfilling neighborhood streets that were not intended to support the level of traffic

#### 70% of the morning traffic currently takes Gaston from Garland

o TxDOT has studied Option 1 and Option 2 and does not anticipate any additional traffic being driven onto Gaston from Garland as a result of Option 2 versus Option 1

## We support the decision that has been made by the public and TxDOT through the public input process, which is "Option 2".

Please do not delay this much needed enhancement to the 3G intersection any further and continue the process that was selected by local residents during the public input meetings.

Thank you,	
LUCY McCauley & Charles BAMBACH,	I

Email to TxDOT: Lani.Marshall@txdot.gov

From: Lani Marshall < Lani.Marshall@txdot.gov>
Sent: Friday, November 16, 2018 5:53 PM

To: Meghan Zuraw

**Cc:** Michelle Raglon; Christine Polito; Joshua Geyer

**Subject:** RE: Option 2 - Gaston-Garland-Grand

**Attachments:** 45129541\_761769217516853\_5200348957502341120\_n.pdf

Ms. Zuraw,

Thank you for taking the time and providing us with your comment. Please note that it will be included in the official project documentation.

Sincerely,

Lani Marshall



Lani Marshall, P.E., LEED AP Project Delivery Office/Schematics Development Supervisor (214)319-6585 (Direct)

From: Meghan Zuraw

Sent: Wednesday, November 14, 2018 9:01 PM

To: Lani Marshall

Subject: Option 2 - Gaston-Garland-Grand

This email originated from outside of the organization. Do not click links or open attachments unless you recognize the sender and know the content is safe.

Please accept this letter in support of Option 2 as originally planned.

--

Meghan C. Zuraw Creighton University, B.A. '05 The University of Texas School of Law, J.D. with honors '09 Texas Super Lawyers Rising Star 2013-2018

# GARLAND/GASTON/GRAND ("3G") INTERSECTION Support for Preferred Option 2

We support the process (and subsequent result) surrounding the improvement to the Gaston/Garland/Grand ("3G") intersection in East Dallas. We believe that the public input process was fair, transparent, and that the result "Option 2" is representative of the feedback provided by the public from those meetings. We further understand the following:

- Option 2 has the largest green space to enhance beautification of the gateway to our area whereas the LCFRT is advocating for smaller green space at 3G.
- Option 2 has the shortest crosswalks thus making pedestrian/cyclist navigation less dangerous
  while the option 1 creates "islands" in the middle of the intersection where people will be
  stranded during the 5 traffic light cycles.
- Option 2 has fewer traffic light cycles (3 compared to 5 with LCRFT's option 1), thus making it
  more efficient for automobiles AND safer for pedestrians. MORE traffic lights make it MORE
  complicated for everyone!
- Option 2 has less waiting time for drivers [5.3 seconds as opposed to 30.5 seconds with LCRFT's option 1 (8.1 seconds currently)]. Once more, with a 30.5 second delay (over 3 times more than what it is now!) that the LCFRT advocates, it will inevitably force traffic from Garland Road to start using Winsted as a reliever route. Thereby increasing traffic on Loving, White Rock Road, Lakeshore, and the entire Lakewood neighborhood near White Rock Lake.
- Option 2 is ½ million dollars cheaper than what the LCFRT (distracting yard sign campaign) is advocating.
- Option 2 was selected by residents, businesses, and stakeholders who took the time to go to the public input meetings beginning back in 2016
- 70% (14 of 20) of the tables at the public meetings chose some version of the "Reverse-T" intersection (8 tables chose Option 2, 3 tables chose Option 4, and 3 tables chose Option 5)
- The natural flow shows that 70% of current morning traffic takes Gaston from Garland
- TxDOT has studied Option 1 and Option 2 and does not anticipate any additional traffic being driven onto Gaston from Garland as a result of Option 2 versus Option 1.

Please do not delay this much needed enhancement to the 3G intersection any further and allow TxDOT to continue the process that was selected by your constituents during the public input meetings.

We support the process that led to the decision that was made by the public and TxDOT through the public input process (also known as "Option 2").

Signed: Moghan Zuraw	
Address:	

Thank you

From: Lani Marshall <Lani.Marshall@txdot.gov>
Sent: Wednesday, November 14, 2018 12:07 PM

To: Nellie Gerard

**Cc:** Christine Polito; Michelle Raglon; Joshua Geyer

**Subject:** RE: SUPPORT IN FAVOR OF OPTION 2 FOR 3G INTERSECTION

**Attachments:** 3G Public Hearing Comment Nov 14 2018.pdf

#### Ms.Gerard,

Thank you for taking the time to attend the project public hearing last night, as well as providing us with your comment. Please note that it will be included in the official project documentation.

Sincerely,

#### Lani Marshall



Lani Marshall, P.E., LEED AP Project Delivery Office/Schematics Development Supervisor (214)319-6585 (Direct)

From: Nellie Gerard

Sent: Wednesday, November 14, 2018 9:50 AM

To: Lani Marshall

Subject: SUPPORT IN FAVOR OF OPTION 2 FOR 3G INTERSECTION

This email originated from outside of the organization. Do not click links or open attachments unless you recognize the sender and know the content is safe.

Attached is a pdf of my public hearing comment form. Thank you for your consideration.

Nellie J Gerard



#### PUBLIC HEARING COMMENT FORM

Proposed Intersection Improvement
State Highway (SH) 78 (Garland Road/East Grand Avenue) at Gaston Avenue
Dallas County, Texas
CSJ: 0009-02-067
November 13, 2018

The Texas Department of Transportation is seeking your comments on the proposed project. All written comments are welcome. All written comments must be postmarked by November 28, 2018.

#### Please Print

My name is Nellie Gerard, and I have lived at my home in Forest Hills for more than 40 years. I attended the November 13<sup>th</sup> public hearing on the 3G intersection last night. I previously submitted a letter in support of Option 2 to <a href="mailto:lani.marshall@txdot.gov">lani.marshall@txdot.gov</a>. After hearing "against Option 2" speakers last night, I am sympathetic; however, I still believe Option 2 is the best solution to the 3G intersection problems. I grew up north of Love Field. From time to time factions calling for Love Field's closure would develop, citing disruption of homes & neighborhoods. But as my mother would point out, Love Field was there first; homes were subsequently built nearby. If people didn't want to be near Love Field air traffic, they should not have built homes near. All this is to say that Gaston has for many years been a good non-freeway route to Lakewood, Abrams, Hillside, and downtown Dallas. People should not have built/bought homes on Gaston if they did not want to live on the Gaston thoroughfare. I do not believe Option 2 improvements to the 3G intersection will encourage more traffic to take Gaston. Traffic is already on Gaston.

Please do not delay implementation of Option 2 and its improvements to the safety and flow of the 3G intersection.

(Per Texas Transportation Code, §201.811(a)(5)): check each of the following boxes that apply to you:

☐ I am employed by TxDOT
 ☐ I do business with TxDOT
 ☐ I could benefit monetarily from the project or other item about which I am commenting
 The environmental review, consultation, and other actions required by applicable Federal environmental laws for this

The environmental review, consultation, and other actions required by applicable Federal environmental laws for this project are being, or have been, carried-out by TxDOT pursuant to 23 U.S.C. 327 and a Memorandum of Understanding dated December 16, 2014, and executed by FHWA and TxDOT.

NAME: Nellie J. Gerard

Address:

City:

From: Lani Marshall <Lani.Marshall@txdot.gov>
Sent: Wednesday, November 14, 2018 5:23 PM

**To:** Nguyen, Justyne

Cc: Ryan McCollum; Michelle Raglon; Christine Polito; Joshua Geyer

**Subject:** RE: Support for 3G Option 2

**Attachments:** img-Y13165937-0001.tif; img-Y13165937-0002.tif

Ms. Nguyen,

Thank you for taking the time and providing us with your comment and Mr. McCollum's comment. Please note that they will be included in the official project documentation.

Sincerely,

Lani Marshall



Lani Marshall, P.E., LEED AP Project Delivery Office/Schematics Development Supervisor (214)319-6585 (Direct)

From: Nguyen, Justyne

Sent: Tuesday, November 13, 2018 5:03 PM

To: Lani Marshall Cc: Ryan McCollum

Subject: Support for 3G Option 2

This email originated from outside of the organization. Do not click links or open attachments unless you recognize the sender and know the content is safe.

Hello,

Please see attached support letters for Option #2. Thank you for your consideration!

Justyne Nguyen
Sr Rusiness Anglyst Rusine

Sr Business Analyst, Business Integration

Mortgage Finance

Dear TxDOT,

My name is <u>BYAN MCOWM</u> and I am a local resident impacted by the decisions made relating to the Gaston/Garland/Grand intersection. I am writing you today to let you know my opinion on the proposed changes at the Garland/Gaston/Grand ("3G") intersection. We would like to inform you of our support of the process (and subsequent result) surrounding the improvement to the 3G intersection. We believe that the public input process was fair, transparent, and that the result ("Option 2") is representative of the feedback provided by the public from those meetings. We further understand the following:

#### There were 4 public input meetings dating back to May 2016

- o These meetings were advertised through direct mail campaigns to nearby residents, posted on social media, neighborhood association pages, and covered by the Lakewood Advocate
- We feel that adequate notice/coverage was provided by the various groups involved

#### "Option 2" was selected by residents who took the time to go to the public input meetings beginning back in 2016

- 70% (14 of 20) of the tables chose some version of the "Reverse-T" intersection (8 tables chose Option 2, 3 tables chose Option 4, and 3 tables chose Option 5)
- o 25% (5 of 20) of the tables voted for Option 1
- "Option 1" was among the 5 options presented the first time, but was not selected

#### Option 1 would increase the wait time at 3G by 3-4x over Option 2

 This will result in people cutting down side streets and overfilling neighborhood streets that were not intended to support the level of traffic

#### 70% of the morning traffic currently takes Gaston from Garland

 TxDOT has studied Option 1 and Option 2 and does not anticipate any additional traffic being driven onto Gaston from Garland as a result of Option 2 versus Option 1

## We support the decision that has been made by the public and TxDOT through the public input process, which is "Option 2".

Please do not delay this much needed enhancement to the 3G intersection any further and continue the process that was selected by local residents during the public input meetings.

Thank you,

Email to TxDOT: Lani.Marshall@txdot.gov

Dear TxDOT,

My name is <u>Tustyne Nguyen</u> and I am a local resident impacted by the decisions made relating to the Gaston/Garland/Grand intersection. I am writing you today to let you know my opinion on the proposed changes at the Garland/Gaston/Grand ("3G") intersection. We would like to inform you of our support of the process (and subsequent result) surrounding the improvement to the 3G intersection. We believe that the public input process was fair, transparent, and that the result ("Option 2") is representative of the feedback provided by the public from those meetings. We further understand the following:

#### There were 4 public input meetings dating back to May 2016

- o These meetings were advertised through direct mail campaigns to nearby residents, posted on social media, neighborhood association pages, and covered by the Lakewood Advocate
- We feel that adequate notice/coverage was provided by the various groups involved

#### "Option 2" was selected by residents who took the time to go to the public input meetings beginning back in 2016

- 70% (14 of 20) of the tables chose some version of the "Reverse-T" intersection (8 tables chose Option 2, 3 tables chose Option 4, and 3 tables chose Option 5)
- o 25% (5 of 20) of the tables voted for Option 1
- o "Option 1" was among the 5 options presented the first time, but was not selected

#### Option 1 would increase the wait time at 3G by 3-4x over Option 2

o This will result in people cutting down side streets and overfilling neighborhood streets that were not intended to support the level of traffic

#### 70% of the morning traffic currently takes Gaston from Garland

 TxDOT has studied Option 1 and Option 2 and does not anticipate any additional traffic being driven onto Gaston from Garland as a result of Option 2 versus Option 1

## We support the decision that has been made by the public and TxDOT through the public input process, which is "Option 2".

Please do not delay this much needed enhancement to the 3G intersection any further and continue the process that was selected by local residents during the public input meetings.

Thank you,

Email to TxDOT: Lani.Marshall@txdot.gov

#### **Christine Polito**

From: Rebecca McKinney

Sent: Wednesday, November 14, 2018 5:50 PM

To: Lani Marshall

Cc: Christine Polito; Michelle Raglon; Joshua Geyer (jqeyer@cpyi.com)

**Subject:** Re: Option 2

This email originated from outside of the organization. Do not click links or open attachments unless you recognize the sender and know the content is safe.

Awesome! Thank you.

From: Lani Marshall < Lani.Marshall@txdot.gov > Sent: Wednesday, November 14, 2018 5:37 PM

To: Rebecca McKinney

Cc: Christine Polito; Michelle Raglon; Joshua Geyer (jgeyer@cpyi.com)

Subject: RE: Option 2

Good Afternoon Ms. McKinney,

We had a great turnout from the residents, almost 400 interested party/residents showed up on a cold night. We are in the process of posting the presentation as well as the exhibits that were shown at the public hearing will be posted on the keepitmovingdallas.com website by the end of the week. I went ahead and took the liberty to send you the link to take you directly to the public hearing site for your convenience.

http://www.keepitmovingdallas.com/public-hearings/2018/sh-78-at-gaston-avenue-public-hearing

Once again, thank you for your comment, it will be incorporated into official project documentation.

Please feel free to e-mail or call me directly if you have any additional questions.

Lani



Lani Marshall, P.E., LEED AP Project Delivery Office/Schematics Development Supervisor (214)319-6585 (Direct)

From: Rebecca McKinney

Sent: Wednesday, November 14, 2018 3:52 PM

To: Lani Marshall Subject: Re: Option 2 This email originated from outside of the organization. Do not click links or open attachments unless you recognize the sender and know the content is safe.

Ms. Marshall,

I appreciate your response.

My choice of the word 'vote' in my email was an unfortunate one.

I could not attend the public hearing last night, and wanted to send my written comment via email.

I hope my opinion will be noted. We in the Forest Hills neighborhoods use the route to/from Garland Road & Gaston on a daily basis. It would be disastrous for us if traffic were curtailed on Gaston Ave.

In addition, we would necessarily limit our shopping, dining and other business activities in the Lakewood area if the opposition to the Option 2 movement prevails and it becomes harder to reach Lakewood. Access to White Rock Lake and the Arboretum would also be negatively affected by such a change.

Our area of East Dallas is a great place to live, but it is not the easiest part of town to reach. Such a change would hinder the flow of traffic and make our neighborhoods even more isolated.

Thank you again for your response.

Rebecca McKinney

From: Lani Marshall < Lani.Marshall@txdot.gov > Sent: Tuesday, November 13, 2018 2:03 PM

To: Rebecca McKinney

; Michelle Raglon; Christine Polito; Joshua Geyer (jgeyer@cpyi.com)

Subject: RE: Option 2

Good Afternoon Ms. McKinney,

Thank you for taking the time and providing us with your comments. Please note that we are currently not taking votes on the different option layouts, however, we are taking all comments on the project and including them in our official project documentation. If you plan to attend the public hearing tonight, I encourage you to give either a verbal comment or written comment. All comments once again will be included in our project documentation. I look forward to meeting you in person.

Sincerely,

Lani Marshall



Lani Marshall, P.E., LEED AP

Project Delivery Office/Schematics Development Supervisor

#### (214)319-6585 (Direct)

From: Rebecca McKinney

Sent: Tuesday, November 13, 2018 1:49 PM

To: Lani Marshall

Cc:

Subject: Option 2

This email originated from outside of the organization. Do not click links or open attachments unless you recognize the sender and know the content is safe.

Hello,

Please find my attached vote on the Gaston Road Option 2.

Sincerely, Rebecca McKinney









Dear TxDOT,

My name is hereca I am a local resident impacted by the decisions made relating to the Gaston/Garland/Grand intersection. I am writing you today to let you know my opinion on the proposed changes at the Garland/Gaston/Grand ("3G") intersection. We would like to inform you of our support of the process (and subsequent result) surrounding the improvement to the 3G intersection. We believe that the public input process was fair, transparent, and that the result ("Option 2") is representative of the feedback provided by the public from those meetings. We further understand the following:

#### There were 4 public input meetings dating back to May 2016

- These meetings were advertised through direct mail campaigns to nearby residents, posted on social media, neighborhood association pages, and covered by the Lakewood Advocate
- We feel that adequate notice/coverage was provided by the various groups involved
- "Option 2" was selected by residents who took the time to go to the public input meetings beginning back in 2016
  - 70% (14 of 20) of the tables chose some version of the "Reverse-T" intersection (8 tables chose Option 2, 3 tables chose Option 4, and 3 tables chose Option 5)
  - o 25% (5 of 20) of the tables voted for Option 1
  - "Option 1" was among the 5 options presented the first time, but was not selected

#### Option 1 would increase the wait time at 3G by 3-4x over Option 2

 This will result in people cutting down side streets and overfilling neighborhood streets that were not intended to support the level of traffic

#### 70% of the morning traffic currently takes Gaston from Garland

 TxDOT has studied Option 1 and Option 2 and does not anticipate any additional traffic being driven onto Gaston from Garland as a result of Option 2 versus Option 1

We support the decision that has been made by the public and TxDOT through the public input process, which is "Option 2".

Please do not delay this much needed enhancement to the 3G intersection any further and continue the process that was selected by local residents during the public input meetings.

Thank you,

Email to TxDOT: Lani.Marshall@txdot.gov

From: Lani Marshall <Lani.Marshall@txdot.gov>
Sent: Wednesday, November 14, 2018 4:54 PM

**To:** Sahba Moshtagh; Meitra Doty

**Cc:** Michelle Raglon; Christine Polito; Joshua Geyer

Subject:RE: Supporting Option 2Attachments:Petition For Option 2.pdf

Mr. & Mrs. Moshtagh,

Thank you for taking the time and providing us with your comment. Please note that it will be included in the official project documentation.

Sincerely,

Lani Marshall



Lani Marshall, P.E., LEED AP Project Delivery Office/Schematics Development Supervisor (214)319-6585 (Direct)

From: Sahba Moshtagh

Sent: Wednesday, November 14, 2018 12:49 PM

To: Lani Marshall; Meitra Doty Subject: Fwd: Supporting Option 2

This email originated from outside of the organization. Do not click links or open attachments unless you recognize the sender and know the content is safe.

Hi Lani.

I attended the discussion last night at the Dallas Arboretum and wanted to provide you a signed note from my wife and I.

Thank you,

Sahba

Dear TxDOT,

My name is ANDAMOSHIALH and I am a local resident impacted by the decisions made relating to the Gaston/Garland/Grand intersection. I am writing you today to let you know my opinion on the proposed changes at the Garland/Gaston/Grand ("3G") intersection. We would like to inform you of our support of the process (and subsequent result) surrounding the improvement to the 3G intersection. We believe that the public input process was fair, transparent, and that the result ("Option 2") is representative of the feedback provided by the public from those meetings. We further understand the following:

- There were 4 public input meetings dating back to May 2016
  - These meetings were advertised through direct mail campoigns to nearby residents, posted on social media, neighborhood association pages, ond covered by the Lakewaod Advocate
  - We feel that adequate notice/coverage was provided by the various groups involved
- "Option 2" was selected by residents who took the time to go to the public input meetings beginning back in 2016
  - o 70% (14 of 20) of the tobles chose some version of the "Reverse-T" intersection (8 tables chose Option 2, 3 tables chose Option 4, and 3 tables chose Option 5)
  - o 25% (5 of 20) of the tobles voted for Option 1
  - o "Option 1" was among the 5 options presented the first time, but was not selected
- Option 1 would increase the wait time at 3G by 3-4x over Option 2
  - This will result in people cutting down side streets and overfilling neighborhood streets that were not intended to support the level of traffic
- 70% of the morning traffic currently takes Gaston from Garland
  - TxDOT has studied Option 1 and Option 2 and does not onticipate ony additional traffic being driven onto Gaston from Garland as a result of Option 2 versus Option 1

We support the decision that has been made by the public and TxDOT through the public input process, which is "Option 2".

Please do not delay this much needed enhancement to the 3G intersection any further and continue the process that was selected by local residents during the public input meetings.

Thank you,

Email to TxDOT: Lani.Marshall@txdot.gov

AHBD MOSMTACH

Dear TxDOT,

My name is <u>Neitra Doty</u>, <u>MD</u> and I am a local resident impacted by the decisions made relating to the Gaston/Garland/Grand intersection. I am writing you today to let you know my opinion on the proposed changes at the Garland/Gaston/Grand ("3G") intersection. We would like to inform you of our support of the process (and subsequent result) surrounding the improvement to the 3G intersection. We believe that the public input process was fair, transparent, and that the result ("Option 2") is representative of the feedback provided by the public from those meetings. We further understand the following:

- There were 4 public input meetings dating back to May 2016
  - These meetings were advertised through direct mail campaigns to nearby residents, posted on social media, neighborhood association pages, and covered by the Lakewood Advocate
  - We feel that adequate notice/coverage was provided by the various groups involved
- "Option 2" was selected by residents who took the time to go to the public input meetings beginning back in 2016
  - 5 70% (14 of 20) of the tables chose some version of the "Reverse-T" intersection (8 tables chose Option 2, 3 tables chose Option 4, and 3 tables chose Option 5)
  - 25% (5 af 20) of the tables voted for Option 1
  - "Option 1" was among the 5 options presented the first time, but was not selected
- Option 1 would increase the woit time at 3G by 3-4x over Option 2
  - This will result in people cutting down side streets and overfilling neighborhood streets that were not intended to support the level of troffic
- 70% of the morning traffic currently takes Gaston from Gorland
  - TxDOT has studied Option 1 and Option 2 and does not anticipate any additional traffic being driven onto Gaston from Garland as a result of Option 2 versus Option 1

We support the decision that has been made by the public and TxDOT through the public input process, which is "Option 2".

Please do not delay this much needed enhancement to the 3G intersection any further and continue the process that was selected by local residents during the public input meetings.

Thank you,

Email to TxDOT: Lani.Marshai@txdot.gov

From: Lani Marshall <Lani.Marshall@txdot.gov>
Sent: Wednesday, November 14, 2018 5:24 PM

**To:** Sara Winwood

Cc: Christine Polito; Michelle Raglon; Joshua Geyer

**Subject:** RE: In Support of Option #2

Ms. Winwood.

Thank you for taking the time and providing us with your comment. Please note that it will be included in the official project documentation.

Sincerely,

Lani Marshall



Lani Marshall, P.E., LEED AP Project Delivery Office/Schematics Development Supervisor (214)319-6585 (Direct)

From: Sara Winwood

Sent: Tuesday, November 13, 2018 4:50 PM

To: Lani Marshall

Subject: In Support of Option #2

This email originated from outside of the organization. Do not click links or open attachments unless you recognize the sender and know the content is safe.

#### Dear TxDOT,

My name is Sara Winwood and I am a local resident impacted by the decisions made relating to the Gaston/Garland/Grand intersection. I am writing you today, November 13, 2018, to let you know my opinion on the proposed changes at the Garland/Gaston/Grand ("3G") intersection. We would like to inform you of our support of the process (and subsequent result) surrounding the improvement to the 3G intersection. We believe that the public input process was fair, transparent, and that the result ("Option 2") is representative of the feedback provided by the public from those meetings. We further understand the following:

- There were 4 public input meetings dating back to May 2016
  - These meetings were advertised through direct mail campaigns to nearby residents, posted on social media, neighborhood association pages, and covered by the Lakewood Advocate
  - We feel that adequate notice/coverage was provided by the various groups involved

- "Option 2" was selected by residents who took the time to go to the public input meetings beginning back in 2016
  - o 70% (14 of 20) of the tables chose some version of the "Reverse-T" intersection (8 tables chose Option 2, 3 tables chose Option 4, and 3 tables chose Option 5)
  - o 25% (5 of 20) of the tables voted for Option 1
  - o "Option 1" was among the 5 options presented the first time, but was not selected
- Option 1 would increase the wait time at 3G by 3-4x over Option 2
  - o This will result in people cutting down side streets and overfilling neighborhood streets that were not intended to support the level of traffic
- 70% of the morning traffic currently takes Gaston from Garland
  - TxDOT has studied Option 1 and Option 2 and does not anticipate any additional traffic being driven onto Gaston from Garland as a result of Option 2 versus Option 1

We support the decision that has been made by the public and TxDOT through the public input process, which is "Option 2".

Please do not delay this much needed enhancement to the 3G intersection any further and continue the process that was selected by local residents during the public input meetings.

Thank you, Sara Winwood



From: Lani Marshall <Lani.Marshall@txdot.gov>
Sent: Wednesday, November 14, 2018 5:25 PM

To: Scott Robson

**Cc:** Christine Polito; Michelle Raglon; Joshua Geyer

**Subject:** RE: 3G attached signature

**Attachments:** 3G\_Letter\_of\_Support\_(Individual).docx

Mr. Robson,

Thank you for taking the time and providing us with your comment. Please note that it will be included in the official project documentation.

Sincerely,

Lani Marshall



Lani Marshall, P.E., LEED AP Project Delivery Office/Schematics Development Supervisor (214)319-6585 (Direct)

From: Scott Robson

Sent: Tuesday, November 13, 2018 4:42 PM

To: Lani Marshall

Subject: 3G attached signature

This email originated from outside of the organization. Do not click links or open attachments unless you recognize the sender and know the content is safe.

Kindest Regards,

Scott Robson
Search Consultant



Dear TxDOT,

My name is Scott Robson and I am a local resident impacted by the decisions made relating to the Gaston/Garland/Grand intersection. I am writing you today to let you know my opinion on the proposed changes at the Garland/Gaston/Grand ("3G") intersection. We would like to inform you of our support of the process (and subsequent result) surrounding the improvement to the 3G intersection. We believe that the public input process was fair, transparent, and that the result ("Option 2") is representative of the feedback provided by the public from those meetings. We further understand the following:

#### • There were 4 public input meetings dating back to May 2016

- o These meetings were advertised through direct mail campaigns to nearby residents, posted on social media, neighborhood association pages, and covered by the Lakewood Advocate
- o We feel that adequate notice/coverage was provided by the various groups involved

#### "Option 2" was selected by residents who took the time to go to the public input meetings beginning back in 2016

- o 70% (14 of 20) of the tables chose some version of the "Reverse-T" intersection (8 tables chose Option 2, 3 tables chose Option 4, and 3 tables chose Option 5)
- o 25% (5 of 20) of the tables voted for Option 1
- "Option 1" was among the 5 options presented the first time, but was not selected

#### Option 1 would increase the wait time at 3G by 3-4x over Option 2

o This will result in people cutting down side streets and overfilling neighborhood streets that were not intended to support the level of traffic

#### 70% of the morning traffic currently takes Gaston from Garland

 TxDOT has studied Option 1 and Option 2 and does not anticipate any additional traffic being driven onto Gaston from Garland as a result of Option 2 versus Option 1

## We support the decision that has been made by the public and TxDOT through the public input process, which is "Option 2".

Please do not delay this much needed enhancement to the 3G intersection any further and continue the process that was selected by local residents during the public input meetings.

Thank you,

Scott Robson

Email to TxDOT: Lani.Marshall@txdot.gov

From: Lani Marshall <Lani.Marshall@txdot.gov>
Sent: Wednesday, November 14, 2018 5:29 PM

**To:** Sharon Douglas

**Cc:** Christine Polito; Michelle Raglon; Joshua Geyer

**Subject:** RE: Grand/Gaston/Garland Intersection

Ms. Douglas,

Thank you for taking the time and providing us with your comment. Please note that it will be included in the official project documentation.

Sincerely,

Lani Marshall



Lani Marshall, P.E., LEED AP Project Delivery Office/Schematics Development Supervisor (214)319-6585 (Direct)

From: Sharon Douglas

Sent: Tuesday, November 13, 2018 3:30 PM

To: Lani Marshall

Subject: Grand/Gaston/Garland Intersection

This email originated from outside of the organization. Do not click links or open attachments unless you recognize the sender and know the content is safe.

As a homeowner in the Hollywood Heights area I support **Option 2** for the 3G Intersection. I feel that Option 1 will not only cause an increase in traffic on Grand but will have a negative, and potentially severe, impact on our neighborhood.

Please support OPTION 2!!

Thanks Sharon\

From: Lani Marshall <Lani.Marshall@txdot.gov>
Sent: Wednesday, November 14, 2018 5:30 PM

**To:** Jessica Short

Cc: David Short; Christine Polito; Michelle Raglon; Joshua Geyer

**Subject:** RE: Letters of Support - 3G

Attachments: 3G\_Letter\_of\_Support\_David Short.docx; 3G\_Letter\_of\_Support\_Jessica Short.docx

Mrs. Short,

Thank you for taking the time and providing us with your comments. Please note that it will be included in the official project documentation.

Sincerely,

Lani Marshall



Lani Marshall, P.E., LEED AP Project Delivery Office/Schematics Development Supervisor (214)319-6585 (Direct)

From: Jessica Short

Sent: Tuesday, November 13, 2018 3:29 PM

To: Lani Marshall Cc: David Short

Subject: Letters of Support - 3G

This email originated from outside of the organization. Do not click links or open attachments unless you recognize the sender and know the content is safe.

Please see attached.

Thank you! Jessica Short



Dear TxDOT,

My name is David Short and I am a local resident impacted by the decisions made relating to the Gaston/Garland/Grand intersection. I am writing you today to let you know my opinion on the proposed changes at the Garland/Gaston/Grand ("3G") intersection. We would like to inform you of our support of the process (and subsequent result) surrounding the improvement to the 3G intersection. We believe that the public input process was fair, transparent, and that the result ("Option 2") is representative of the feedback provided by the public from those meetings. We further understand the following:

#### There were 4 public input meetings dating back to May 2016

- o These meetings were advertised through direct mail campaigns to nearby residents, posted on social media, neighborhood association pages, and covered by the Lakewood Advocate
- We feel that adequate notice/coverage was provided by the various groups involved

#### "Option 2" was selected by residents who took the time to go to the public input meetings beginning back in 2016

- o 70% (14 of 20) of the tables chose some version of the "Reverse-T" intersection (8 tables chose Option 2, 3 tables chose Option 4, and 3 tables chose Option 5)
- o 25% (5 of 20) of the tables voted for Option 1
- o "Option 1" was among the 5 options presented the first time, but was not selected

#### Option 1 would increase the wait time at 3G by 3-4x over Option 2

o This will result in people cutting down side streets and overfilling neighborhood streets that were not intended to support the level of traffic

#### • 70% of the morning traffic currently takes Gaston from Garland

 TxDOT has studied Option 1 and Option 2 and does not anticipate any additional traffic being driven onto Gaston from Garland as a result of Option 2 versus Option 1

We support the decision that has been made by the public and TxDOT through the public input process, which is "Option 2".

Please do not delay this much needed enhancement to the 3G intersection any further and continue the process that was selected by local residents during the public input meetings.

Thank you,
------------

**David Short** 

Email to TxDOT: Lani.Marshall@txdot.gov

Dear TxDOT,

My name is Jessica Short and I am a local resident impacted by the decisions made relating to the Gaston/Garland/Grand intersection. I am writing you today to let you know my opinion on the proposed changes at the Garland/Gaston/Grand ("3G") intersection. We would like to inform you of our support of the process (and subsequent result) surrounding the improvement to the 3G intersection. We believe that the public input process was fair, transparent, and that the result ("Option 2") is representative of the feedback provided by the public from those meetings. We further understand the following:

#### There were 4 public input meetings dating back to May 2016

- o These meetings were advertised through direct mail campaigns to nearby residents, posted on social media, neighborhood association pages, and covered by the Lakewood Advocate
- We feel that adequate notice/coverage was provided by the various groups involved

#### "Option 2" was selected by residents who took the time to go to the public input meetings beginning back in 2016

- o 70% (14 of 20) of the tables chose some version of the "Reverse-T" intersection (8 tables chose Option 2, 3 tables chose Option 4, and 3 tables chose Option 5)
- o 25% (5 of 20) of the tables voted for Option 1
- o "Option 1" was among the 5 options presented the first time, but was not selected

#### Option 1 would increase the wait time at 3G by 3-4x over Option 2

• This will result in people cutting down side streets and overfilling neighborhood streets that were not intended to support the level of traffic

#### • 70% of the morning traffic currently takes Gaston from Garland

 TxDOT has studied Option 1 and Option 2 and does not anticipate any additional traffic being driven onto Gaston from Garland as a result of Option 2 versus Option 1

We support the decision that has been made by the public and TxDOT through the public input process, which is "Option 2".

Please do not delay this much needed enhancement to the 3G intersection any further and continue the process that was selected by local residents during the public input meetings.

Thank you,

Jessica Short

Email to TxDOT: Lani.Marshall@txdot.gov

From: Lani Marshall <Lani.Marshall@txdot.gov>
Sent: Wednesday, November 14, 2018 4:10 PM

To: Sioux Sinnott

**Cc:** Christine Polito; Michelle Raglon; Joshua Geyer

**Subject:** RE: 3G - Option 2 support

Good Afternoon Mr. Sinnott,

We had a great turnout from the residents, almost 400 interested party/residents showed up on a cold night. We are in the process of posting the presentation as well as the exhibits that were shown at the public hearing will be posted on the https://urldefense.proofpoint.com/v2/url?u=http-

 $3A\_\_keepitmoving dallas.com\&d=DwIFAg\&c=euGZstcaTDIlvimEN8b7jXrwqOf-v5A\_CdpgnVfiiMM\&r=b0-Wwo3M8yvw1djstz2Wtg\&m=Nien059dFoLF6PosLGOb6t1iBJ-ZeG-$ 

qj2nLjJHG170&s=ZJTzxDARlUqXv\_08\_\_\_ZK6pfmbYYvaOnupO\_PZ1Fn6l&e= website by the end of the week. I went ahead and took the liberty to send you the link to take you directly to the public hearing site for your convenience.

 $https://urldefense.proofpoint.com/v2/url?u=http-3A\__www.keepitmovingdallas.com\_public-2Dhearings\_2018\_sh-2D78-2Dat-2Dgaston-2Davenue-2Dpublic-2Dhearing\&d=DwlFAg\&c=euGZstcaTDllvimEN8b7jXrwqOf-v5A\_CdpgnVfiiMM&r=b0-Wwo3M8yvw1djstz2Wtg&m=Nien059dFoLF6PosLGOb6t1iBJ-ZeG-qj2nLjJHG170&s=n7UPCgigBtapSy4YzZV6DSr1fSqP1fGtcqjFPQQ33a8&e=$ 

Thank you for your comment, it will be incorporated into official project documentation.

Please feel free to e-mail or call me directly if you have any additional questions.

Lani

Lani Marshall, P.E., LEED AP Project Delivery Office/Schematics Development Supervisor (214)319-6585 (Direct)

----Original Message-----

From: Sioux Sinnott

Sent: Wednesday, November 14, 2018 1:31 PM

To: Lani Marshall

Subject: 3G - Option 2 support

This email originated from outside of the organization. Do not click links or open attachments unless you recognize the sender and know the content is safe.

I cannot attend tonight meeting but want to cast my voice for option 2. I am a long time resident of the Forest Hills area.

Vote Yes for Option 2.

Regards,

S. E. Sinnott



From: Lani Marshall <Lani.Marshall@txdot.gov>
Sent: Wednesday, November 14, 2018 4:54 PM

**To:** Stacy Hanson

**Cc:** Christine Polito; Michelle Raglon; Joshua Geyer

Subject: RE: GASTON/GARLAND/GRAND INTERSECTION; OPTION #2 Support

Ms. Hanson,

Thank you for taking the time and providing us with your comment. Please note that it will be included in the official project documentation.

Sincerely,

Lani Marshall



Lani Marshall, P.E., LEED AP Project Delivery Office/Schematics Development Supervisor (214)319-6585 (Direct)

From: Stacy Hanson

Sent: Wednesday, November 14, 2018 12:40 PM

To: Lani Marshall

Subject: GASTON/GARLAND/GRAND INTERSECTION; OPTION #2 Support

This email originated from outside of the organization. Do not click links or open attachments unless you recognize the sender and know the content is safe.

Dear TxDOT,

My name is Stacy Hanson and I am a local resident impacted by the decisions made relating to the Gaston/Garland/Grand intersection. I am writing you today to let you know my opinion on the proposed changes at the Garland/Gaston/Grand ("3G") intersection. We would like to inform you of our support of the process (and subsequent result) surrounding the improvement to the 3G intersection. We believe that the public input process was fair, transparent, and that the result ("Option 2") is representative of the feedback provided by the public from those meetings. We further understand the following:

#### There were 4 public input meetings dating back to May 2016

- o These meetings were advertised through direct mail campaigns to nearby residents, posted on social media, neighborhood association pages, and covered by the Lakewood Advocate
- We feel that adequate notice/coverage was provided by the various groups involved

- "Option 2" was selected by residents who took the time to go to the public input meetings beginning back in 2016
  - o 70% (14 of 20) of the tables chose some version of the "Reverse-T" intersection (8 tables chose Option 2, 3 tables chose Option 4, and 3 tables chose Option 5)
  - o 25% (5 of 20) of the tables voted for Option 1
  - o "Option 1" was among the 5 options presented the first time, but was not selected
- Option 1 would increase the wait time at 3G by 3-4x over Option 2
  - o This will result in people cutting down side streets and overfilling neighborhood streets that were not intended to support the level of traffic
- 70% of the morning traffic currently takes Gaston from Garland
  - TxDOT has studied Option 1 and Option 2 and does not anticipate any additional traffic being driven onto
     Gaston from Garland as a result of Option 2 versus Option 1

## We support the decision that has been made by the public and TxDOT through the public input process, which is "Option 2".

Please do not delay this much needed enhancement to the 3G intersection any further and continue the process that was selected by local residents during the public input meetings.

Thank you,

Stacy Hanson

A Texas Department of Transportation (TxDOT) message

#EndTheStreakTX

From: Lani Marshall <Lani.Marshall@txdot.gov>
Sent: Wednesday, November 14, 2018 4:17 PM

**To:** Suzanne Sheaffer

Cc: Hogue Trish; Christine Polito; Michelle Raglon; Joshua Geyer

**Subject:** RE: Garland Road / US 78 / Gaston Intersection

Ms. Scheaffer,

Thank you for taking the time and providing us with your comment and suggestions on possible schematics adjustment. Please note that it will be included in the official project documentation.

Sincerely,

Lani Marshall



Lani Marshall, P.E., LEED AP Project Delivery Office/Schematics Development Supervisor (214)319-6585 (Direct)

From: Suzanne Sheaffer

Sent: Wednesday, November 14, 2018 1:09 PM To: Lani Marshall; michelle.ragion@txdot.gov

Cc: Hogue Trish

Subject: Garland Road / US 78 / Gaston Intersection

This email originated from outside of the organization. Do not click links or open attachments unless you recognize the sender and know the content is safe.

TO: Lani Marshall, TxDOT Project Manager

Michelle Ragion, Dallas Public Works Information Officer

RE: US 78 at Gaston Avenue Intersection Improvements

Thank you for the public hearing yesterday.

I am in favor of the project moving forward as is (with no changes and no delays) to improve this dangerous intersection. However, I have a concern about the left two turn lanes from Garland Road onto Grand Avenue. This needs to be fixed by the City and TxDOT.

My main concern is this is a REDUCTION from what is EXISTING (as shown on the enclosed graphics). This is a problem that will not be fully mitigated by signal light timing (which IS important to the function of this intersection, but not a solution).

Obviously, the city can work to remove traffic from this route through promoting ride share or DART rail line use. This should be a goal to reduce traffic volume. But with development happening it is much more likely traffic volumes will remain the same or increase.

RIGHT NOW there is traffic backed up on Garland Road every afternoon. By adding a light for Garland to Gaston, this will only increase wait times, and then DECREASING the lane "area" for cars waiting to turn onto Grand will only impact this traffic more.

In closing, thank you for the opportunity to express my concerns.

- 1) I hope the traffic light construction is NOT delayed in any way.
- 2) I am not concerned with the two lanes turning from Garland to Grand, I only wish the lanes were longer to accommodate cars waiting for the light.
- 3) \*\*\*\* It would be cheaper to run the traffic study NOW since they are familiar with the models and can add that scenario. Even if you don't release that to the public, the planners will have the information about how extending those lanes would impact the traffic. It's an important piece of the puzzle, and would be a LOW COST to do it now.
- 4) An analysis should be done now on how much it would cost to replace the pedestrian bridge (possibly as a Phase 2 separate project). The replacement of the bridge is necessary for the turn lanes to be extended.


I hope the enclosed visuals help you understand.

#### Southbound Garland (towards Grand Avenue)



3 Existing Lanes ~100' in length

PROPOSED



2 Proposed (left turn) Lanes ~100' in length

3

Southbound Garland (towards Grand Avenue)



- 3 Existing Lanes
- ~100' in length



BLOCKS TRAFFIC

Solution: Extend length of lanes another 50 - 100 feet

- 2 Proposed (left turn) Lanes
- ~100' in length

#### Southbound Garland (towards Grand Avenue)



PROPOSED

#### 3 Existing Lanes

-100' in length

#### **BLOCKS TRAFFIC**

Solution: Extend length of lanes

another 50 - 100 feet

Constraint: Pedestrian Bridge

Suggest as Phase 2 (future fix) once funding can be obtained

The existing project should NOT be delayed

Suggest run traffic analysis NOW

(low cost)

2 Proposed (left turn) Lanes

~100' in length

Traffic Volumes (per TxDOT)

Garland to Grand: peak AM - 868 \* peak PM - 808 \*

\* represents # of cars/trucks in one hour

A Texas Department of Transportation (TxDOT) message

#EndTheStreakTX

**From:** Tiffany Davis

Sent: Wednesday, November 14, 2018 9:56 PM

To: Lani Marshall

**Cc:** Michelle Raglon; Christine Polito; Joshua Geyer

**Subject:** Re: 3G intersection

I'm just pasting into email, let me know if you need something different!

## GASTON/GARLAND/GRAND INTERSECTION; OPTION #2 Dear TxDOT.

My name is Tiffany Davis and I am a local resident impacted by the decisions made relating to the Gaston/Garland/Grand intersection. I am writing you today to let you know my opinion on the proposed changes at the Garland/Gaston/Grand ("3G") intersection. We would like to inform you of our support of the process (and subsequent result) surrounding the improvement to the 3G intersection. We believe that the public input process was fair, transparent, and that the result ("Option 2") is representative of the feedback provided by the public from those meetings. We further understand the following:

- There were 4 public input meetings dating back to May 2016
- o These meetings were advertised through direct mail campaigns to nearby residents, posted on social media, neighborhood association pages, and covered by the Lakewood Advocate
- o We feel that adequate notice/coverage was provided by the various groups involved
- "Option 2" was selected by residents who took the time to go to the public input meetings beginning back in 2016
- o 70% (14 of 20) of the tables chose some version of the "Reverse-T" intersection (8 tables chose Option 2, 3 tables chose Option 4, and 3 tables chose Option 5)
- o 25% (5 of 20) of the tables voted for Option 1
- o "Option 1" was among the 5 options presented the first time, but was not selected
- Option 1 would increase the wait time at 3G by 3-4x over Option 2
- o This will result in people cutting down side streets and overfilling neighborhood streets that were not intended to support the level of traffic
- 70% of the morning traffic currently takes Gaston from Garland
- o TxDOT has studied Option 1 and Option 2 and does not anticipate any additional traffic being driven onto Gaston from Garland as a result of Option 2 versus Option 1

We support the decision that has been made by the public and TxDOT

through the public input process, which is "Option 2".

Please do not delay this much needed enhancement to the 3G intersection any further and continue the process that was selected by local residents during the public input meetings.

Thank you,

Tiffany Davis

On Nov 13, 2018, at 3:27 PM, Lani Marshall < Lani.Marshall@txdot.gov > wrote:

Ms. Davis,

My apologies, but it appears that I am having trouble opening your attachment, could you mind mailing us a paper copy or email PDF copy of the file?

#### Thanks!

Lani

<image001.jpg>
Lani Marshall, P.E., LEED AP
Project Delivery Office/Schematics Development Supervisor
(214)319-6585 (Direct)

From: Tiffany Davis

Sent: Tuesday, November 13, 2018 12:35 PM

To: Lani Marshall

**Subject**: 3G intersection

This email originated from outside of the organization. Do not click links or open attachments unless you recognize the sender and know the content is safe.

> Attached please find a letter in support of option 2 for the 3G intersection.

Regards,

Tiffany Davis
>
>
>
A Texas Department of Transportation (TxDOT) message
#EndTheStreakTX
# FILLINGSUCEAN IA

From: Lani Marshall <Lani.Marshall@txdot.gov>
Sent: Wednesday, November 14, 2018 5:29 PM

To: Tim Mack

**Cc:** Christine Polito; Michelle Raglon; Joshua Geyer

**Subject:** RE: Gaston/Garland/Grand Intersection

**Attachments:** scan0074.pdf

Mr. Mack,

Thank you for taking the time and providing us with your comment. Please note that it will be included in the official project documentation.

Sincerely,

Lani Marshall



Lani Marshall, P.E., LEED AP Project Delivery Office/Schematics Development Supervisor (214)319-6585 (Direct)

From: Tim Mack

Sent: Tuesday, November 13, 2018 3:49 PM

To: Lani Marshall

Subject: Gaston/Garland/Grand Intersection

This email originated from outside of the organization. Do not click links or open attachments unless you recognize the sender and know the content is safe.

Attached is our letter in support of "Option 2" to improve the 3G intersection.

Thanks to Tx DOT for their work on this important project.

Regards,

Tim

Tim Mack

# Tim & Reth Mack

November 13, 2018

Via email to Lani.Marshall@txdot.gov Texas Dept. of Transportation Attn: Lani Marshall Dallas District Office 4777 East Highway 80 Mesquite, TX 75150

RE: Gaston/Garland/Grand Intersection

#### Dear TxDOT:

We are local residents impacted by the decisions made relating to the Gaston/Garland/Grand ("3G") intersection. We are writing you today to inform you of our strong support for both the process and subsequent result surrounding the improvement to the 3G intersection. We believe that the public input process was fair, transparent, and that the result --Option 2 -- is representative of the feedback provided by the public from those meetings.

We strongly support Option 2 and hope that TxDOT will continue to pursue this course to improve the 3G intersection.

This improvement is badly needed, and we hope that TxDOT will not delay this much needed improvement.

Very truly yours

Jun Mell Tim Mack B.H. Mr.K

Beth Mack

# **Christine Polito**

From: Lani Marshall

Sent: Wednesday, December 12, 2018 2:23 PM

To: Tim Smith

**Cc:** Christine Polito; Michelle Raglon

**Subject:** RE: Gaston/Grand

Tim,

My sincere apologies for the delay in response. I had to check with upper management on some items that you have requested.

Below is a link to the schematics that was presented at the public hearing in November.

http://www.keepitmovingdallas.com/sites/default/files/docs/78LSPP SCHEMATIC.PDF

I also wanted to let you know that we will not purchase anything by way of easement if our roadway facility/sidewalk/utilities/boarder widths are in it.

There might be minor adjustments made during the detail PS&E design, but it will happened at a later date.

Lani



Lani Marshall, P.E., LEED AP Project Delivery Office/Schematics Development Supervisor (214)319-6585 (Direct)

From: Tim Smith

Sent: Tuesday, December 11, 2018 12:55 PM

To: Lani Marshall

Cc: Christine Polito; Michelle Raglon; Joshua Geyer (jgeyer@cpyi.com)

Subject: RE: Gaston/Grand

This email originated from outside of the organization. Do not click links or open attachments unless you recognize the sender and know the content is safe.

Lani,

Wanted to follow up with you on this request again. Please let me know regarding the easement and the PDF file.

Thanks,

## **Tim Smith**

Lincoln Property Company | Project Manager

From: Tim Smith

**Sent:** Tuesday, November 27, 2018 11:52 AM **To:** 'Lani Marshall' <Lani.Marshall@txdot.gov>

Cc: Christine Polito <Christine.Polito@txdot.gov>; Michelle Raglon <Michelle.Raglon@txdot.gov>; Joshua Geyer

(jgeyer@cpyi.com) <jgeyer@cpyi.com>

Subject: RE: Gaston/Grand

Lani,

We received notification of the appraisal for the right-of-way acquisition. Have you been able to discuss with your team regarding the granting of an easement in lieu of the land acquisition? If TxDOT proceeds with the right-of-way, then our Calloway's site plan will not work due to the subsequent set backs required and not being able to place a retaining wall on top of the easement. Please advise.

Also, please send me a PDF or CAD file showing the proposed land acquisition.

Thanks,

#### **Tim Smith**

Lincoln Property Company | Project Manager

From: Lani Marshall < Lani.Marshall@txdot.gov > Sent: Wednesday, November 14, 2018 4:05 PM

To: Tim Smit

Cc: Christine Polito <Christine.Polito@txdot.gov>; Michelle Raglon <Michelle.Raglon@txdot.gov>; Joshua Geyer

(jgeyer@cpyi.com) <jgeyer@cpyi.com>

Subject: RE: Gaston/Grand

Good Afternoon Tim,

It was nice to meet you yesterday as well! Thanks for the site plan for the nursery. I will keep this in mind, we are currently trying to vet through all the comments before we will look at schematics design. I will keep you posted on things. Please note that I will circle back before the new year to keep you posted on our efforts.

Thanks!

Lani



Lani Marshall, P.E., LEED AP Project Delivery Office/Schematics Development Supervisor (214)319-6585 (Direct) From: Tim Smith

Sent: Wednesday, November 14, 2018 3:44 PM

To: Lani Marshall

Subject: RE: Gaston/Grand

This email originated from outside of the organization. Do not click links or open attachments unless you recognize the sender and know the content is safe.

Lani,

Great meeting you last night. I'm sure you have a ton of emails and information to process from the locals now! As discussed, attached is our current site plan for the Calloway's Nursery. The current amount of right-of-way take is much larger than we anticipated and will negatively impact this site going forward for development. Please let me know if it would be possible to keep our property line where it currently is or closely to it, and then grant an easement for whatever utilities need to run through there. With our site plan, we already plan to have our driveway set back several feet in order to make the grading work, so an easement would be a very viable option from our perspective.

Please discuss this with your team, and I would be glad to meet with the utility and engineering team to discuss options for this corner. Also, please send me a site plan showing the adjusted property lines.

Thank you,

#### **Tim Smith**

Lincoln Property Company | Project Manager

From: Lani Marshall < Lani.Marshall@txdot.gov > Sent: Wednesday, September 12, 2018 3:00 PM

To: Tim Smith

**Cc:** Charles Tapp < <a href="mailto:Charles.Tapp@txdot.gov">: Travis Owens <a href="mailto:Travis.Owens@txdot.gov">: Travis Owens <a href="mailto:Travis.Owens@txdot.gov">: Travis Owens@txdot.gov</a>>

Subject: FW: Gaston/Grand

Good Afternoon Tim,

My sincere apologies for the delay to get back with you. First of all, thank you for your interest and concern about the SH 78/Garland/Gaston/Grand road improvement project. Travis Owens has transferred out of the Dallas District, and I am the current Project Manager on the project.

Secondly, TxDOT will hold a formal public hearing on this project in the fall/winter of 2018. I hope you will be able to participate. Staff will make the best engineering decision on the project with the least amount of impacts on the community.

Finally, I will also have our team to add your e-mail to the database for updates.

Thank you!

Lani



Lani Marshall, P.E., LEED AP Project Delivery Office/Schematics Design Supervisor 4777 U.S. Highway 80 Mesquite, Texas 75150-6643 (214)319-6585 (Direct)

From: Travis Owens

Sent: Tuesday, September 11, 2018 4:07 PM

To: Lani Marshall Cc: Travis Campbell

Subject: FW: Gaston/Grand

FYI.

From: Tim Smith

Sent: Tuesday, September 11, 2018 10:53 AM

To: Travis Owens; Charles Tapp

Cc: Phillips, Tessa

Subject: RE: Gaston/Grand

This email originated from outside of the organization. Do not click links or open attachments unless you recognize the sender and know the content is safe.

Travis and Charles,

Do you have any updates on this intersection? Are there any upcoming meetings or info on the site plans available? We are close to signing a lease for the vacant northwest corner and would like to keep in contact with your team on further designs.

Thanks,

#### **Tim Smith**

Lincoln Property Company | Project Manager

From: Travis Owens < <a href="mailto:Travis.Owens@txdot.gov">Travis.Owens@txdot.gov</a>>
Sent: Wednesday, February 07, 2018 9:44 AM

To: Tim Smith Cc: Phillips, Tessa

**Subject:** RE: Gaston/Grand

Thank you for this information. As discussed, we will provide you with our draft design in a few weeks and then we can meet to discuss further.

# **Travis**

From: Tim Smith Sent: Wednesday, February 07, 2018 9:39 AM To: Travis Owens Cc: Phillips, Tessa Subject: Gaston/Grand
Travis,
As discussed, attached is our latest site plan that we're working towards. We will not need the two drive cuts that are on Gaston, and will direct traffic to the shared/existing drive with the Lakeview Center. I could see us needing to increase the width of this drive and increase the curb radius (this is shown on the site plan). And we would need the drive as shown on Grand.
Please do not share this site plan with the public.
Thanks,
Tim Smith Lincoln Property Company   Project Manager

From: Lani Marshall <Lani.Marshall@txdot.gov>
Sent: Wednesday, November 14, 2018 4:53 PM

**To:** Todd Krumholz

**Cc:** Christine Polito; Michelle Raglon; Joshua Geyer

**Subject:** RE: Modified option 2

Mr. Krumholz,

Thank you for taking the time and providing us with your comment. Please note that it will be included in the official project documentation.

Sincerely,

Lani Marshall

Lani Marshall, P.E., LEED AP Project Delivery Office/Schematics Development Supervisor (214)319-6585 (Direct)

----Original Message-----

From: Todd Krumholz

Sent: Wednesday, November 14, 2018 12:51 PM

To: Lani Marshall

Subject: Modified option 2

This email originated from outside of the organization. Do not click links or open attachments unless you recognize the sender and know the content is safe.

I support a modified version of option 2.

Option 2 as it stands will add too much traffic to an already dangerous and over crowded Gaston Road into Lakewood.

**Todd Krumholz** 

[A Texas Department of Transportation (TxDOT) message]<a href="https://urldefense.proofpoint.com/v2/url?u=https-3A\_\_www.txdot.gov\_inside-2Dtxdot\_media-2Dcenter\_featured.html&d=DwlFAg&c=euGZstcaTDllvimEN8b7jXrwqOf-v5A\_CdpgnVfiiMM&r=b0-Wwo3M8yvw1djstz2Wtg&m=M2pTlyD8TqqNhUPVF-OgcwlvAoEbq6tiil1qGMn40zQ&s=Obr0yWJZlzkuLTsdGY5EerflOuxsGCYr3m79-xBy\_6w&e=>

From: Lani Marshall < Lani.Marshall@txdot.gov>
Sent: Wednesday, November 14, 2018 3:13 PM

**To:** Aubrey, Tom

**Cc:** Christine Polito; Michelle Raglon; Joshua Geyer

**Subject:** RE: 3G

Mr. Aubrey,

Thank you for taking the time and providing us with your comment. Please note that it will be included in the official project documentation.

Sincerely,

Lani Marshall



Lani Marshall, P.E., LEED AP Project Delivery Office/Schematics Development Supervisor (214)319-6585 (Direct)

From: Aubrey, Tom

Sent: Wednesday, November 14, 2018 2:39 PM

To: Lani Marshall Subject: 3G

This email originated from outside of the organization. Do not click links or open attachments unless you recognize the sender and know the content is safe.

Hello Lani,

I live at in Lakewood Heights. I agree with many last night that Option 2 appears to be a done deal and I felt the same after the January meeting. I hope you're not just going through the motions. It has not been a collaborative process.

I hope TXDOT will slow down and listen to the neighborhood. I support two turn lanes from southbound Garland to westbound Gaston but I do not support deconstructing Highway 78 in the process. I cannot imagine why the early groups thought that was a good idea but the state highway right of way should definitely be preserved.

Option 2 does nothing to slow down the flow of traffic from Garland to Gaston. That's the main concern: traffic speed and accidents. Instead of giving drivers a nice looping curve that you can still drive at a high speed, the turn needs to be a little more extreme so the cars have to slow down naturally.

Look at the southbound service road on 75 making a left hand turn onto eastbound Mockingbird. We have two turn lanes but you have to slow down to make this turn because it's sharper than what we have in Option 2.



Hopefully the compromise Philip Kingston and Mark Clayton are working on will be something you can embrace. Please consider a compromise and I bet 95% of the entire neighborhood will embrace it.

Tom

# **Tom Aubrey**

DIRECTOR OF OPERATIONS, SSDC AND SBS

CONFIDENTIALITY NOTICE: This e-mail communication and any attachments may contain proprietary and privileged information for the use of the designated recipients named above. Any unauthorized review, use, disclosure or distribution is prohibited. If you are not the intended recipient, please contact the sender by reply e-mail and destroy all copies of the original message.

A Texas Department of Transportation (TxDOT) message

#EndTheStreakTX

From: Lani Marshall <Lani.Marshall@txdot.gov>
Sent: Wednesday, November 14, 2018 5:31 PM

To: Tom Barnett

**Cc:** Christine Polito; Michelle Raglon; Joshua Geyer

**Subject:** RE: Gaston Rd project

**Attachments:** 3G\_Letter\_of\_Support\_(Individual).doc

Mr. Barnett,

Thank you for taking the time and providing us with your comment. Please note that it will be included in the official project documentation.

Sincerely,

Lani Marshall



Lani Marshall, P.E., LEED AP Project Delivery Office/Schematics Development Supervisor (214)319-6585 (Direct)

From: Tom Barnett

Sent: Tuesday, November 13, 2018 2:56 PM

To: Lani Marshall

Subject: Gaston Rd project

This email originated from outside of the organization. Do not click links or open attachments unless you recognize the sender and know the content is safe.



CONFIDENTIALITY NOTICE: The information in this email is confidential and intended for use only by the individual or organization listed as a recipient. If you are not the intended recipient, you are hereby notified that any review, dissemination or copying of this email or its attachments is prohibited. Transmission of this email to anyone other than a listed recipient is permissible only with express consent from the sender. Any unauthorized interception of this transmission is illegal. If you have received this email in error, please immediately notify the sender by return email, and destroy all copies of this transmission. Thank you.

A Texas Department of Transportation (TxDOT) message

**#EndTheStreakTX** 

# GASTON/GARLAND/GRAND INTERSECTION; OPTION #2

Dear TxDOT,
My name isTommy Barnett and I am a local resident impacted by the decisions made relating to the Gaston/Garland/Grand intersection. I am writing you today to let you know my opinion on the proposed changes at the Garland/Gaston/Grand ("3G") intersection. We would like to inform you of our support of the process (and subsequent result) surrounding the improvement to the 3G intersection. We believe that the public input process was fair, transparent, and that the result ("Option 2") is representative of the feedback provided by the public from those meetings. We further understand the following:
There were 4 public input meetings dating back to May 2016
<ul> <li>These meetings were advertised through direct mail campaigns to nearby residents, posted on social media, neighborhood association pages, and covered by the Lakewood Advocate</li> </ul>
<ul> <li>We feel that adequate notice/coverage was provided by the various groups involved</li> </ul>
<ul> <li>"Option 2" was selected by residents who took the time to go to the public input meetings beginning back in 2016</li> </ul>
<ul> <li>70% (14 of 20) of the tables chose some version of the "Reverse-T" intersection (8 tables chose Option 2, 3 tables chose Option 4, and 3 tables chose Option 5)</li> </ul>
o 25% (5 of 20) of the tables voted for Option 1
<ul> <li>"Option 1" was among the 5 options presented the first time, but was not selected</li> </ul>
<ul> <li>Option 1 would increase the wait time at 3G by 3-4x over Option 2</li> </ul>
<ul> <li>This will result in people cutting down side streets and overfilling neighborhood streets that were not intended to support the level of traffic</li> </ul>
70% of the morning traffic currently takes Gaston from Garland
<ul> <li>TxDOT has studied Option 1 and Option 2 and does not anticipate any additional traffic being driven onto Gaston from Garland as a result of Option 2 versus Option 1</li> </ul>
We support the decision that has been made by the public and TxDOT through the public input process, which is "Option 2".
Please do not delay this much needed enhancement to the 3G intersection any further and continue the process that was selected by local residents during the public input meetings.
Thank you,

**Email to TxDOT:** <u>Lani.Marshall@txdot.gov</u>

Mail to TxDOT: TxDOT Dallas District Office - 4777 East Highway 80, Mesquite, Texas 75150

From: Lani Marshall <Lani.Marshall@txdot.gov>
Sent: Wednesday, November 14, 2018 4:06 PM

**To:** Greg & Debbie Wynne

**Cc:** Christine Polito; Michelle Raglon; Joshua Geyer

**Subject:** RE: Letter in Support of Option 2 at the Gaston, Garland and Grand intersection

**Attachments:** Doc Nov 14, 2018, 1511.pdf

Mr. & Mrs. Wynne,

Thank you for taking the time and providing us with your comment. Please note that it will be included in the official project documentation.

Sincerely,

Lani Marshall



Lani Marshall, P.E., LEED AP Project Delivery Office/Schematics Development Supervisor (214)319-6585 (Direct)

From: Greq & Debbie Wynne

Sent: Wednesday, November 14, 2018 3:22 PM

To: Lani Marshall

Subject: Letter in Support of Option 2 at the Gaston, Garland and Grand intersection

This email originated from outside of the organization. Do not click links or open attachments unless you recognize the sender and know the content is safe.

Dear TXxDot,

Please find attached, our letter in support of the Option 2 proposal for the Gaston, Garland, Grand intersection in Dallas.

We live in the Highland on the Creek neighborhood at intersection, and regularly use this intersection.

We have attended most of the public meetings and have appreciated the opportunity to provide feedback.

We appreciate all the work the City of Dallas has done to connect with our community and develop this new plan.

We look forward to the next steps forward in updating this intersection.

Best Regards, Greg and Debbie Wynne We are Greg and Debbie Wynne and we are local residents of Highland on the Creek on Waterside Drive, impacted by the decisions made relating to the Gaston/Garland/Grand intersection. I am writing you today to let you know my opinion on the proposed changes at the Garland/Gaston/Grand ("3G") intersection. We would like to inform you of our support of the process (and subsequent result) surrounding the improvement to the 3G intersection. We believe that the public input process was fair, transparent, and that the result ("Option 2") is representative of the feedback provided by the public from those meetings. We further understand the following:

- There were 4 public input meetings dating back to May 2016
  - These meetings were advertised through direct mail campaigns to nearby residents, posted on social media, neighborhood association pages, and covered by the Lakewood Advocate
  - We feel that adequate notice/coverage was provided by the various groups involved
- "Option 2" was selected by residents who took the time to go to the public input meetings beginning back in 2016
  - 70% (14 of 20) of the tables chose some version of the "Reverse-T" intersection (8 tables chose Option 2, 3 tables chose Option 4, and 3 tables chose Option 5)
  - 25% (5 of 20) of the tables voted for Option 1
  - "Option 1" was among the 5 options presented the first time, but was not selected
- Option I would increase the wait time at 3G by 3-4x over Option 2
  - This will result in people cutting down side streets and overfilling neighborhood streets that were not intended to support the level of traffic
- 70% of the morning traffic currently takes Gaston from Garland
  - TxDOT has studied Option 1 and Option 2 and does not anticipate any additional traffic being driven onto Gaston from Garland as a result of Option 2 versus Option 1

We support the decision that has been made by the public and TxDOT through the public input process, which is "Option 2".

Please do not delay this much needed enhancement to the 3G intersection any further and continue the process that was selected by local residents during the public input meetings.

Thank you for your consideration,

Greg and Debbie Wynne,

From: Lani Marshall < Lani.Marshall@txdot.gov>
Sent: Friday, November 16, 2018 5:45 PM

**To:** Angela Scheuerle

Cc: Christine Polito; Michelle Raglon; Joshua Geyer

Subject: RE: 3G intersection Dallas - support for "Option 2"

## Ms. Scheuerle,

Thank you for taking the time and providing us with your comment. Please note that it will be included in the official project documentation.

Sincerely,

### Lani Marshall



Lani Marshall, P.E., LEED AP Project Delivery Office/Schematics Development Supervisor (214)319-6585 (Direct)

From: Angela Scheuerle

Sent: Wednesday, November 14, 2018 10:45 PM

To: Lani Marshall

Subject: 3G intersection Dallas - support for "Option 2"

This email originated from outside of the organization. Do not click links or open attachments unless you recognize the sender and know the content is safe.

# Good morning,

I'm writing to express my support for the "Option 2" plan for the Gaston/Garland/Grand intersection in Dallas. I am local resident and drive through this intersection multiple times a week. As it currently exists, it has dangerous points both directions and the light cycles are poorly coordinated.

Thank you.

Angela Scheuerle

From: Lani Marshall <Lani.Marshall@txdot.gov>
Sent: Friday, November 16, 2018 5:20 PM

**To:** Barbara Pittman

**Cc:** Christine Polito; Michelle Raglon; Joshua Geyer

**Subject:** RE: TX DOT 3G

#### Ms. Pittman,

Thank you for taking the time and providing us with your comment. Please note that it will be included in the official project documentation.

Sincerely,

### Lani Marshall



Lani Marshall, P.E., LEED AP Project Delivery Office/Schematics Development Supervisor (214)319-6585 (Direct)

From: Barbara Pittman

Sent: Thursday, November 15, 2018 9:32 PM

To: Lani Marshall

Subject: Fw: TX DOT 3G

This email originated from outside of the organization. Do not click links or open attachments unless you recognize the sender and know the content is safe.

# Sent from Yahoo Mail for iPhone

Begin forwarded message:

On Wednesday, November 14, 2018, 9:42 PM, Barbara Pittman <dbarbarapit@sbcglobal.net> wrote:

# Support for Preferred Option 2

We support the process (and subsequent result) surrounding the improvement to the Gaston/Garland/Grand ("3G") intersection in East Dallas. We believe that the public input process was fair, transparent, and that the result "Option 2" is representative of the feedback provided by the public from those meetings. We further understand the

# following:

- -Option 2 has the largest green space to enhance beautification of the gateway to our area whereas the LCFRT is advocating for smaller green space at 3G.
- -Option 2 has the shortest crosswalks thus making pedestrian/cyclist navigation less dangerous while the option 1 creates "islands" in the middle of the intersection where people will be stranded during the 5 traffic light cycles.
- Option 2 has fewer traffic light cycles (3 compared to 5 with LCRFT's option 1), thus making it more efficient for automobiles AND safer for pedestrians. MORE traffic lights make it MORE complicated for everyone!
- Option 2 has less waiting time for drivers [5.3 seconds as opposed to 30.5 seconds with LCRFT's option 1 (8.1 seconds currently)]. Once more, with a 30.5 second delay (over 3 times more than what it is now!) that the LCFRT advocates, it will inevitably force traffic from Garland Road to start using Winsted as a reliever route. Thereby increasing traffic on Loving, White Rock Road, Lakeshore, and the entire Lakewood neighborhood near White Rock Lake.
- -Option 2 is ½ million dollars cheaper than what the LCFRT (distracting yard sign campaign) is advocating.
- -Option 2 was selected by residents, businesses, and stakeholders who took the time to go to the public input meetings beginning back in 2016
- 70% (14 of 20) of the tables at the public meetings chose some version of the "Reverse-T" intersection (8 tables chose Option 2, 3 tables chose Option 4, and 3 tables chose Option 5)
- The natural flow shows that 70% of current morning traffic takes Gaston from Garland
- •-TxDOT has studied Option 1 and Option 2 and does not anticipate any additional traffic being driven onto Gaston from Garland as a result of Option 2 versus Option 1. Please do not delay this much needed enhancement to the 3G intersection any further and allow TxDOT to continue the process that was selected by your constituents during the public input meetings.

We support the process that led to the decision that was made by the public and TxDOT through the public input process (also known as "Option 2").

Thank you

Signed:Barbara M PIttman_		
Address:_		

A Texas Department of Transportation (TxDOT) message

#EndTheStreakTX

From: Lani Marshall <Lani.Marshall@txdot.gov>
Sent: Friday, November 16, 2018 5:08 PM

**To:** Cathy Pherigo

Cc: Christine Polito; Michelle Raglon; Joshua Geyer

**Subject:** RE: 3G Intersection Changes

## Ms. Pherigo,

Thank you for taking the time and providing us with your comment. Please note that it will be included in the official project documentation.

Sincerely,

Lani Marshall



Lani Marshall, P.E., LEED AP Project Delivery Office/Schematics Development Supervisor (214)319-6585 (Direct)

From: Cathy Pherigo

Sent: Friday, November 16, 2018 2:25 PM

To: Lani Marshall

Subject: 3G Intersection Changes

This email originated from outside of the organization. Do not click links or open attachments unless you recognize the sender and know the content is safe.

# GASTON/GARLAND/GRAND INTERSECTION; OPTION #2

Dear TxDOT,

My name is **Catherine S. Pherigo** and I am a resident of Dallas County with relatives in the White Rock Lake area, and I and my relatives are impacted by the decisions made relating to the Gaston/Garland/Grand intersection. I am writing you today to let you know my opinion on the proposed changes at the Garland/Gaston/Grand ("3G") intersection. We would like to inform you of our support of the process (and subsequent result) surrounding the improvement to the 3G intersection. We believe that the public input process was fair, transparent, and that the result ("Option 2") is representative of the feedback provided by the public from those meetings. We further understand the following:

There were 4 public input meetings dating back to May 2016

- o These meetings were advertised through direct mail campaigns to nearby residents, posted on social media, neighborhood association pages, and covered by the Lakewood Advocate
- o We feel that adequate notice/coverage was provided by the various groups involved

# • "Option 2" was selected by residents who took the time to go to the public input meetings beginning back in 2016

- o 70% (14 of 20) of the tables chose some version of the "Reverse-T" intersection (8 tables chose Option 2, 3 tables chose Option 4, and 3 tables chose Option 5)
- o 25% (5 of 20) of the tables voted for Option 1
- "Option 1" was among the 5 options presented the first time, but was not selected
- Option 1 would increase the wait time at 3G by 3-4x over Option 2
  - o This will result in people cutting down side streets and overfilling neighborhood streets that were not intended to support the level of traffic
- 70% of the morning traffic currently takes Gaston from Garland
  - TxDOT has studied Option 1 and Option 2 and does not anticipate any additional traffic being driven onto
     Gaston from Garland as a result of Option 2 versus Option 1

We support the decision that has been made by the public and TxDOT through the public input process, which is "Option 2".

Please do not delay this much needed enhancement to the 3G intersection any further and continue the process that was selected by local residents during the public input meetings.

Thank you,

Catherine S. Pherigo

.....

A Texas Department of Transportation (TxDOT) message



From: Lani Marshall < Lani.Marshall@txdot.gov>
Sent: Friday, November 16, 2018 5:21 PM

**To:** Becky conley

**Cc:** Christine Polito; Michelle Raglon; Joshua Geyer

**Subject:** RE: Support for OPTION 2

**Attachments:** 1688\_001.pdf

Mr. Conley,

Thank you for taking the time and providing us with your comment. Please note that it will be included in the official project documentation.

Sincerely,

Lani Marshall

Lani Marshall, P.E., LEED AP Project Delivery Office/Schematics Development Supervisor (214)319-6585 (Direct)

----Original Message-----

From: Becky conley

Sent: Thursday, November 15, 2018 5:15 PM

To: Lani Marshall

Subject: Support for OPTION 2

This email originated from outside of the organization. Do not click links or open attachments unless you recognize the sender and know the content is safe.

[A Texas Department of Transportation (TxDOT) message]<a href="https://urldefense.proofpoint.com/v2/url?u=https-3A\_\_www.txdot.gov\_inside-2Dtxdot\_media-2Dcenter\_featured.html&d=DwlFAg&c=euGZstcaTDllvimEN8b7jXrwqOf-v5A\_CdpgnVfiiMM&r=b0-Wwo3M8yvw1djstz2Wtg&m=nMeQ-uPvzntw5gKQFbuVfoo\_dpTRMuH\_pi\_7H7ux9j0&s=ahL5j0-Ld3V3KisnNbmSGtEoWdCtTfcVh9qa62JrOqs&e=>

# **Support for OPTION 2**

We support the process (and subsequent result) surrounding the improvement to the Gaston/Garland/Grand ("3G") intersection in East Dallas. We believe that the public input process was fair, transparent, and that the result "Option 2" is representative of the feedback provided by the public from those meetings. We further understand the following:

- -Option 2 has the largest green space to enhance beautification of the gateway to our area whereas the LCFRT is advocating for smaller green space at 3G.
- -Option 2 has the shortest crosswalks thus making pedestrian/cyclist navigation less dangerous while the option 1 creates "islands" in the middle of the intersection where people will be stranded during the 5 traffic light cycles.
- Option 2 has fewer traffic light cycles (3 compared to 5 with LCRFT's option 1), thus making it more efficient for automobiles AND safer for pedestrians. MORE traffic lights make it MORE complicated for everyone!
- Option 2 has less waiting time for drivers [5.3 seconds as opposed to 30.5 seconds with LCRFT's option 1 (8.1 seconds currently)]. Once more, with a 30.5 second delay (over 3 times more than what it is now!) that the LCFRT advocates, it will inevitably force traffic from Garland Road to start using Winsted as a retiever route. Thereby increasing traffic on Loving, White Rock Road, Lakeshore, and the entire Lakewood neighborhood near White Rock Lake.
- -Option 2 is ½ million dollars cheaper than what the LCFRT (distracting yard sign campaign) is advocating.
- -Option 2 was selected by residents, businesses, and stakeholders who took the time to go to the public input meetings beginning back in 2016
- 70% (14 of 20) of the tables at the public meetings chose some version of the "Reverse-T" intersection (8 tables chose Option 2, 3 tables chose Option 4, and 3 tables chose Option 5)
- The natural flow shows that 70% of current morning traffic takes Gaston from Garland
- •-TxDOT has studied Option 1 and Option 2 and does not anticipate any additional traffic being driven onto Gaston from Garland as a result of Option 2 versus Option 1.

Please do not delay this much needed enhancement to the 3G intersection any further and allow TxDOT to continue the process that was selected by your constituents during the public input meetings.

We support the process that led to the decision that was made by the public and TxDOT through the public input process (also known as "Option 2").

Thank you

Signed: \_\_Gerald and Becky Oliver Conley

Address:

From: Lani Marshall < Lani.Marshall@txdot.gov>
Sent: Friday, November 16, 2018 5:43 PM

To: Yahoo

Cc:Michelle Raglon; Joshua Geyer; Christine PolitoSubject:RE: LH Residents In Support of 3G Option 2

Ms. Marquez,

Thank you for taking the time and providing us with your comment. Please note that it will be included in the official project documentation.

Sincerely,

Lani Marshall

Lani Marshall, P.E., LEED AP Project Delivery Office/Schematics Development Supervisor (214)319-6585 (Direct)

----Original Message-----

From: Yahoo

Sent: Thursday, November 15, 2018 8:41 AM

To: Lani Marshall

Subject: LH Residents In Support of 3G Option 2

This email originated from outside of the organization. Do not click links or open attachments unless you recognize the sender and know the content is safe.

Dear, TxDOT.

Good morning. My name is Dana Marquez and I am a local resident impacted by the decisions made relating to the Gaston/Garland/Grand intersection. I am writing you today to let you know my opinion on the proposed changes at the Garland/Gaston/Grand ("3G") intersection.

I am also writing to inform you of my support of the process (and subsequent result) surrounding the improvement to the 3G intersection. We believe that the public input process was fair, transparent, and that the result ("Option 2") is representative of the feedback provided by the public from those meetings. I further understand the following:

- There were 4 public input meetings dating back to May 2016
- o These meetings were advertised through direct mail campaigns to nearby residents, posted on social media, neighborhood association pages, and covered by the Lakewood Advocate
- o We feel that adequate notice/coverage was provided by the various groups involved

- "Option 2" was selected by residents who took the time to go to the public input meetings beginning back in 2016
- o 70% (14 of 20) of the tables chose some version of the "Reverse-T" intersection (8 tables chose Option 2, 3 tables chose Option 4, and 3 tables chose Option 5)
- o 25% (5 of 20) of the tables voted for Option 1
- o "Option 1" was among the 5 options presented the first time, but was not selected
- Option 1 would increase the wait time at 3G by 3-4x over Option 2
- o This will result in people cutting down side streets and overfilling neighborhood streets that were not intended to support the level of traffic
- 70% of the morning traffic currently takes Gaston from Garland
- o TxDOT has studied Option 1 and Option 2 and does not anticipate any additional traffic being driven onto Gaston from Garland as a result of Option 2 versus Option 1

We support the decision that has been made by the public and TxDOT through the public input process, which is "Option 2".

Please do not delay this much needed enhancement to the 3G intersection any further and continue the process that was selected by local residents during the public input meetings.

I am writing on behalf of myself, my husband and our family. We use 3G multiple times per day in our commutes to school, work, extra curricular practices and events, and to carry out business within our community. We absolutely need an enhancement such as "Option 2" to help facilitate our needs and the needs of so many more families for years to come. Thank you for your time.

Thank you, Dana Marquez

 $[A\ Texas\ Department\ of\ Transportation\ (TxDOT)\ message] < https://urldefense.proofpoint.com/v2/url?u=https-3A\__www.txdot.gov_inside-2Dtxdot_media-2Dcenter_featured.html&d=DwIGaQ&c=euGZstcaTDllvimEN8b7jXrwqOf-v5A\_CdpgnVfiiMM&r=b0-Wwo3M8yvw1djstz2Wtg&m=3QwxZd5NRvm-$ 

7iLX5QFXgCdOGqwl4KsWbF6jXjFlwO4&s=RXOyVHGnQ4-MDiWlorArrTtVjxeliOkBd2UbDl7aVQ4&e=>

From: Lani Marshall <Lani.Marshall@txdot.gov>
Sent: Friday, November 16, 2018 5:39 PM

To: d w

**Cc:** Christine Polito; Michelle Raglon; Joshua Geyer

**Subject:** RE: GGG Intersection

**Attachments:** 3G\_Letter\_of\_Support\_(Individual).docx

Ms. Wortman,

Thank you for taking the time and providing us with your comment. Please note that it will be included in the official project documentation.

Sincerely,

Lani Marshall



Lani Marshall, P.E., LEED AP Project Delivery Office/Schematics Development Supervisor (214)319-6585 (Direct)

From: d w

Sent: Thursday, November 15, 2018 10:29 AM

To: Lani Marshall

Subject: GGG Intersection

This email originated from outside of the organization. Do not click links or open attachments unless you recognize the sender and know the content is safe.

Please see attached letter.

Thank you.

Donna Wortman

# GASTON/GARLAND/GRAND INTERSECTION; OPTION #2

Dear TxDOT,

My name is Donna Wortman and I am a local resident impacted by the decisions made relating to the Gaston/Garland/Grand intersection. I am writing you today to let you know my opinion on the proposed changes at the Garland/Gaston/Grand ("3G") intersection. We would like to inform you of our support of the process (and subsequent result) surrounding the improvement to the 3G intersection. We believe that the public input process was fair, transparent, and that the result ("Option 2") is representative of the feedback provided by the public from those meetings. We further understand the following:

# There were 4 public input meetings dating back to May 2016

- o These meetings were advertised through direct mail campaigns to nearby residents, posted on social media, neighborhood association pages, and covered by the Lakewood Advocate
- We feel that adequate notice/coverage was provided by the various groups involved

# • "Option 2" was selected by residents who took the time to go to the public input meetings beginning back in 2016

- o 70% (14 of 20) of the tables chose some version of the "Reverse-T" intersection (8 tables chose Option 2, 3 tables chose Option 4, and 3 tables chose Option 5)
- o 25% (5 of 20) of the tables voted for Option 1
- o "Option 1" was among the 5 options presented the first time, but was not selected

# Option 1 would increase the wait time at 3G by 3-4x over Option 2

 This will result in people cutting down side streets and overfilling neighborhood streets that were not intended to support the level of traffic

# • 70% of the morning traffic currently takes Gaston from Garland

o TxDOT has studied Option 1 and Option 2 and does not anticipate any additional traffic being driven onto Gaston from Garland as a result of Option 2 versus Option 1

# We support the decision that has been made by the public and TxDOT through the public input process, which is "Option 2".

Please do not delay this much needed enhancement to the 3G intersection any further and continue the process that was selected by local residents during the public input meetings.

I	hani	Κ'	yo	u,

Donna Wortman

Email to TxDOT: Lani.Marshall@txdot.gov

Mail to TxDOT: TxDOT Dallas District Office - 4777 East Highway 80, Mesquite, Texas 75150

Linda Reeves

Accounting

SVP, Regulatory Reporting

From: Sent: To: Cc: Subject:	Lani Marshall <lani.marshall@txdot.gov> Friday, November 16, 2018 5:55 PM Reeves, Linda Christine Polito; Michelle Raglon; Joshua Geyer RE: Scanned from MKYPR8087</lani.marshall@txdot.gov>
Ms. Reeves,	
Thank you for your kind words. C found it helpful.	Our team worked very hard and diligently on this project. We are glad to hear that you
Happy Thanksgiving!	
Lani	
Lani Marshall, P.E., LEED AP Project Delivery Office/Schematic (214)319-6585 (Direct)	s Development Supervisor
Original Message From: Reeves, Linda Sent: Wednesday, November 14, To: Lani Marshall Cc: Christine Polito; Michelle Ragl Subject: RE: Scanned from MKYPF	lon; Joshua Geyer (jgeyer@cpyi.com)
This email originated from outside sender and know the content is se	e of the organization. Do not click links or open attachments unless you recognize the afe.
_	las Arboretum last night and thought it was well organized and provided a great forun hope a compromise is approved to please all concerned.
•	orest Hills 30 years and Hollywood Heights 9 years, so we are very familiar with the 3G c to finally have a safer intersection after all these years.
Thanks again!	
Linda Reeves	

1



If you are not the addressee and have received this email in error, please notify me immediately. This email is confidential and may contain privileged or proprietary information that is unlawful for you to read, copy, distribute, disclose or otherwise use in any way.

----Original Message-----

From: Lani Marshall [mailto:Lani.Marshall@txdot.gov] Sent: Wednesday, November 14, 2018 5:08 PM

To: Reeves, Linda

Cc: Christine Polito; Michelle Raglon; Joshua Geyer (jgeyer@cpyi.com)

Subject: RE: Scanned from MKYPR8087

Ms. Reeves,

Thank you for taking the time and providing us with your comment. Please note that it will be included in the official project documentation.

Sincerely,

Lani Marshall

Lani Marshall, P.E., LEED AP Project Delivery Office/Schematics Development Supervisor (214)319-6585 (Direct)

----Original Message-----

From: Reeves, Linda

Sent: Tuesday, November 13, 2018 6:57 PM

To: Lani Marshall

Subject: Fwd: Scanned from MKYPR8087

This email originated from outside of the organization. Do not click links or open attachments unless you recognize the sender and know the content is safe.

Thank you for your consideration!

Linda Reeves

# GASTON/GARLAND/GRAND INTERSECTION; OPTION #2

Dear TxDOT.

My name is <u>Linda Recues</u> and I am a local resident impacted by the decisions made relating to the Gaston/Garland/Grand intersection. I am writing you today to let you know my opinion on the proposed changes at the Garland/Gaston/Grand ("3G") intersection. We would like to inform you of our support of the process (and subsequent result) surrounding the improvement to the 3G intersection. We believe that the public input process was fair, transparent, and that the result ("Option 2") is representative of the feedback provided by the public from those meetings. We further understand the following:

- There were 4 public input meetings dating back to May 2016
  - These meetings were advertised through direct mail campaigns to neorby residents, posted on social media, neighborhood association pages, and covered by the Lakewood Advocate
  - We feel that adequate notice/coverage was provided by the various groups involved
- "Option 2" was selected by residents who took the time to go to the public input meetings beginning back in 2016
  - o 70% (14 of 20) of the tables chose some version of the "Reverse-T" intersection (8 tables chose Option 2, 3 tables chose Option 4, and 3 tables chose Option 5)
  - 25% (5 of 20) of the tables voted for Option 1
  - "Option 1" was among the 5 options presented the first time, but was not selected
- Option 1 would increase the woit time at 3G by 3-4x over Option 2
  - This will result in people cutting down side streets and overfilling neighborhood streets that were not intended to support the level of traffic
- 70% of the morning traffic currently takes Gaston from Garland
  - TxDOT has studied Option 1 and Option 2 and does not anticipate any additional traffic being driven onto Gaston from Gorland as a result of Option 2 versus Option 1

We support the decision that has been made by the public and TxDOT through the public Input process, which is "Option 2".

Please do not delay this much needed enhancement to the 3G intersection any further and continue the process that was selected by local residents during the public input meetings.

Thank you,

Email to TxDOT: Lani.Marshall@txdot.gov

Mail to TxDOT: TxDOT Dallas District Office - 4777 East Highway 80, Mesquite, Texas 75150

Sent from my iPhone

Begin forwarded message:

om:

Date: November 13, 2018 at 5:08:47 PM CST

To: > "

https://wrldefence.preefneint.com/v2/wrl2u=http.2A. Linda Ros d=DwlEAgs.c=ou/CrteaTDllvimENS

 $< https://urldefense.proofpoint.com/v2/url?u=http-3A\_\_Linda.Re\&d=DwIFAg\&c=euGZstcaTDllvimEN8b7jXrwqOf-v5A\_CdpgnVfiiMM\&r=b0-$ 

 $Wwo3M8yvw1djstz2Wtg\&m=NPM74ApojpJheH7bdDdt22S4xm2bkQybEX0TYb79aqA\&s=IIZZtkUIO8pyHuVXCOI6Qw8DE1VF\_68Y6BEXDTbEazE\&e=eves@texascapitalbank.com<mailto:Linda.Reeves@texascapitalbank.com>>$ 

Subject: Scanned from MKYPR8087

Reply-To:

Please open the attached document. It was sent to you using a Xerox multifunction printer.

Attachment File Type: pdf, Multi-Page

Multifunction Printer Location: machine location not set Device Name: XRX9C934E94F8D2

For more information on Xerox products and solutions, please visit https://urldefense.proofpoint.com/v2/url?u=http-3A www.xerox.com&d=DwIFAg&c=oF-

 $If JEmc jph Fkpn fAXYy\_096 wV1CmxQdh JP3Ea5TqQ\&r=utNrVH1hCUFedAf0kjXyFKjC\_PmK\_P3DHkNMP22WTJwVcl-scs5FxlQ\_w-lgNVp6\&m=oCtoCKl3Zs59l\_r1qcTKVGbjWusNSvqi1-$ 

4adcsQ5xc&s=fZcI366iXzEfnFJI jjnW80ze2ZmWYsqPCh8Kxa9ORo&e=

[A Texas Department of Transportation (TxDOT) message]<a href="https://urldefense.proofpoint.com/v2/url?u=https-34\_\_www.txdot.gov\_inside-2Dtxdot\_media-2Dcenter\_featured.html&d=DwIFAg&c=oF-IfJEmcjphFkpnfAXYy\_096wV1CmxQdhJP3Ea5TqQ&r=utNrVH1hCUFedAf0kjXyFKjC\_PmK\_P3DHkNMP22WTJwVcl-scs5FxlQ\_w-lgNVp6&m=oCtoCKl3Zs59I\_r1qcTKVGbjWusNSvqi1-4adcsQ5xc&s=RN5uUZAmYLZc5qpYuXyWGXAas2tb4xY5a8xX-P0gWOc&e=>

[A Texas Department of Transportation (TxDOT) message] <a href="https://urldefense.proofpoint.com/v2/url?u=https-3A\_\_www.txdot.gov\_inside-2Dtxdot\_media-2Dcenter\_featured.html&d=DwIFAg&c=euGZstcaTDllvimEN8b7jXrwqOf-v5A\_CdpgnVfiiMM&r=b0-department of Transportation (TxDOT) message] <a href="https://urldefense.proofpoint.com/v2/url?u=https-3A\_\_www.txdot.gov\_inside-2Dtxdot\_media-2Dcenter\_featured.html&d=DwIFAg&c=euGZstcaTDllvimEN8b7jXrwqOf-v5A\_CdpgnVfiiMM&r=b0-department of Transportation (TxDOT) message] <a href="https://urldefense.proofpoint.com/v2/url?u=https-3A\_\_www.txdot.gov\_inside-2Dtxdot\_media-2Dcenter\_featured.html&d=DwIFAg&c=euGZstcaTDllvimEN8b7jXrwqOf-v5A\_CdpgnVfiiMM&r=b0-department of TxDOT) message] <a href="https://urldefense.proofpoint.com/v2/url?u=https-3A\_\_www.txdot.gov\_inside-2Dtxdot\_media-2Dcenter\_featured.html&d=DwIFAg&c=euGZstcaTDllvimEN8b7jXrwqOf-v5A\_CdpgnVfiiMM&r=b0-department of TxDOT) message] <a href="https://urldefense.proofpoint.com/v2/url?u=https://urldefense.proofpoint.com/

 $Wwo3M8yvw1djstz2Wtg\&m=NPM74ApojpJheH7bdDdt22S4xm2bkQybEX0TYb79aqA\&s=O7R2SBocMDMaCMS5wv\_WCpSY0l18gZtcHevsvH10fW4\&e=>$ 

From: Lani Marshall <Lani.Marshall@txdot.gov>
Sent: Friday, November 16, 2018 5:08 PM

To: Lynne Connelly

**Cc:** Michelle Raglon; Christine Polito; Joshua Geyer **Subject:** RE: [Tiny Scanner] Doc Nov 16, 2018, 15:06

Attachments: Doc Nov 16, 2018, 1506.pdf

# Ms. Connelly,

Thank you for taking the time and providing us with your comment. Please note that it will be included in the official project documentation.

Sincerely,

Lani Marshall



Lani Marshall, P.E., LEED AP Project Delivery Office/Schematics Development Supervisor (214)319-6585 (Direct)

From: Lynne Connelly

Sent: Friday, November 16, 2018 3:08 PM

To: Lani Marshall

Subject: [Tiny Scanner] Doc Nov 16, 2018, 15:06

This email originated from outside of the organization. Do not click links or open attachments unless you recognize the sender and know the content is safe.

Garland/grand/east grand option 2

Thank u

Sent from my iPhone

# Garland/Gaston/East Grand Intersection Option 2

Dear TxDOT,

My name is Lywel Lowell and I am a local resident impacted by the decisions made relating to the Gaston/Garland/Grand intersection. I am writing you today to let you know my opinion on the proposed changes at the Garland/Gaston/Grand ("3G") intersection. We would like to inform you of our support of the process (and subsequent result) surrounding the improvement to the 3G intersection. We believe that the public input process was fair, transparent, and that the result ("Option 2") is representative of the feedback provided by the public from those meetings. We further understand the following:

- There were 4 public input meetings dating back to May 2016
  - These meetings were advertised through direct mail campaigns to nearby residents, posted on social media, neighborhood association pages, and covered by the Lakewood Advocate
  - We feel that adequate notice/coverage was provided by the various groups involved
- •"Option 2" was selected by residents who took the time to go to the public input meetings beginning back in 2016
  - •70% (14 of 20) of the tables chose some version of the "Reverse-T" intersection (8 tables chose Option 2, 3 tables chose Option 4, and 3 tables chose Option 5)
  - •25% (5 of 20) of the tables voted for Option 1
  - "Option 1" was among the 5 options presented the first time, but was not selected
- Option 1 would increase the wait time at 3G by 3-4x over Option 2
  - This will result in people cutting down side streets and overfilling neighborhood streets that were not intended to support the level of traffic
- 70% of the morning traffic currently drives to Gaston from Garland
  - ullet TxDOT has studied Option 1 and Option 2 and does not anticipate any additional traffic being driven onto Gaston from Garland as a result of Option 2 versus Option 1

We support the decision that has been made by the public and TxDOT through the public input process, which is "Option 2". Please do not delay this much needed enhancement to the 3G intersection any further and continue the process that was selected by local residents during the public input meetings.

Thank you,

Email to TxDOT: Lani.Marshall@txdot.gov

Mail to TxDOT: TxDOT Dallas District Office - 4777 East Highway 80, Mesquite, Texas 75150

(hyune bonnely)

From: Lani Marshall <Lani.Marshall@txdot.gov>
Sent: Friday, November 16, 2018 5:46 PM

To:

Christine Polito; Michelle Raglon; Joshua Geyer

Subject:RE: Garland/Gaston/GrandAttachments:FB\_IMG\_1542243742264.jpg

Mr. Shivar,

Thank you for taking the time and providing us with your comment. Please note that it will be included in the official project documentation.

Sincerely,

Lani Marshall



Lani Marshall, P.E., LEED AP Project Delivery Office/Schematics Development Supervisor (214)319-6585 (Direct)

From: Matthew Shivar

Sent: Wednesday, November 14, 2018 10:04 PM

To: Lani Marshall

Subject: Garland/Gaston/Grand

This email originated from outside of the organization. Do not click links or open attachments unless you recognize the sender and know the content is safe.

Matthew Shivar

Sent from Yahoo Mail on Android

# GARLAND/GASTON/GRAND ("3G") INTERSECTION Support for Preferred Option 2

We support the process (and subsequent result) surrounding the improvement to the Gaston/Garland/Grand ("3G") intersection in East Dallas. We believe that the public input process was fair, transparent, and that the result "Option 2" is representative of the feedback provided by the public from those meetings. We further understand the following:

- Option 2 has the largest green space to enhance beautification of the gateway to our area whereas the LCFRT is advocating for smaller green space at 3G.
- Option 2 has the shortest crosswalks thus making pedestrian/cyclist navigation less dangerous while the option 1 creates "islands" in the middle of the intersection where people will be stranded during the 5 traffic light cycles.
- Option 2 has fewer traffic light cycles (3 compared to 5 with LCRFT's option 1), thus making it more efficient for automobiles AND safer for pedestrians. MORE traffic lights make it MORE complicated for everyone!
- Option 2 has less waiting time for drivers [5.3 seconds as opposed to 30.5 seconds with LCRFT's option 1 (8.1 seconds currently)]. Once more, with a 30.5 second delay (over 3 times more than what it is now!) that the LCFRT advocates, it will inevitably force traffic from Garland Road to start using Winsted as a reliever route. Thereby increasing traffic on Loving, White Rock Road, Lakeshore, and the entire Lakewood neighborhood near White Rock Lake.
- Option 2 is ½ million dollars cheaper than what the LCFRT (distracting yard sign campaign) is advocating.
- Option 2 was selected by residents, businesses, and stakeholders who took the time to go to the
  public input meetings beginning back in 2016
- 70% (14 of 20) of the tables at the public meetings chose some version of the "Reverse-T" intersection (8 tables chose Option 2, 3 tables chose Option 4, and 3 tables chose Option 5)
- The natural flow shows that 70% of current morning traffic takes Gaston from Garland
- TxDOT has studied Option 1 and Option 2 and does not anticipate any additional traffic being driven onto Gaston from Garland as a result of Option 2 versus Option 1.

Please do not delay this much needed enhancement to the 3G intersection any further and allow TxDOT to continue the process that was selected by your constituents during the public input meetings.

We support the process that led to the decision that was made by the public and TxDOT through the public input process (also known as "Option 2").

i nank you		
Signed:		
Address:	Zip:	

From: Lani Marshall <Lani.Marshall@txdot.gov>
Sent: Friday, November 16, 2018 5:53 PM

To: Meghan Zuraw

**Cc:** Michelle Raglon; Christine Polito; Joshua Geyer

**Subject:** RE: Option 2 - Gaston-Garland-Grand

**Attachments:** 45129541\_761769217516853\_5200348957502341120\_n.pdf

Ms. Zuraw,

Thank you for taking the time and providing us with your comment. Please note that it will be included in the official project documentation.

Sincerely,

Lani Marshall



Lani Marshall, P.E., LEED AP Project Delivery Office/Schematics Development Supervisor (214)319-6585 (Direct)

From: Meghan Zuraw

Sent: Wednesday, November 14, 2018 9:01 PM

To: Lani Marshall

Subject: Option 2 - Gaston-Garland-Grand

This email originated from outside of the organization. Do not click links or open attachments unless you recognize the sender and know the content is safe.

Please accept this letter in support of Option 2 as originally planned.

--

Meghan C. Zuraw Creighton University, B.A. '05 The University of Texas School of Law, J.D. with honors '09 Texas Super Lawyers Rising Star 2013-2018

# GARLAND/GASTON/GRAND ("3G") INTERSECTION Support for Preferred Option 2

We support the process (and subsequent result) surrounding the improvement to the Gaston/Garland/Grand ("3G") intersection in East Dallas. We believe that the public input process was fair, transparent, and that the result "Option 2" is representative of the feedback provided by the public from those meetings. We further understand the following:

- Option 2 has the largest green space to enhance beautification of the gateway to our area whereas the LCFRT is advocating for smaller green space at 3G.
- Option 2 has the shortest crosswalks thus making pedestrian/cyclist navigation less dangerous while the option 1 creates "islands" in the middle of the intersection where people will be stranded during the 5 traffic light cycles.
- Option 2 has fewer traffic light cycles (3 compared to 5 with LCRFT's option 1), thus making it
  more efficient for automobiles AND safer for pedestrians. MORE traffic lights make it MORE
  complicated for everyone!
- Option 2 has less waiting time for drivers [5.3 seconds as opposed to 30.5 seconds with LCRFT's option 1 (8.1 seconds currently)]. Once more, with a 30.5 second delay (over 3 times more than what it is now!) that the LCFRT advocates, it will inevitably force traffic from Garland Road to start using Winsted as a reliever route. Thereby increasing traffic on Loving, White Rock Road, Lakeshore, and the entire Lakewood neighborhood near White Rock Lake.
- Option 2 is ½ million dollars cheaper than what the LCFRT (distracting yard sign campaign) is advocating.
- Option 2 was selected by residents, businesses, and stakeholders who took the time to go to the public input meetings beginning back in 2016
- 70% (14 of 20) of the tables at the public meetings chose some version of the "Reverse-T" intersection (8 tables chose Option 2, 3 tables chose Option 4, and 3 tables chose Option 5)
- · The natural flow shows that 70% of current morning traffic takes Gaston from Garland
- TxDOT has studied Option 1 and Option 2 and does not anticipate any additional traffic being driven onto Gaston from Garland as a result of Option 2 versus Option 1.

Please do not delay this much needed enhancement to the 3G intersection any further and allow TxDOT to continue the process that was selected by your constituents during the public input meetings.

We support the process that led to the decision that was made by the public and TxDOT through the public input process (also known as "Option 2").

Thank you		
signed. Meahan Zuraw		

Address

From: Lani Marshall <Lani.Marshall@txdot.gov>
Sent: Friday, November 16, 2018 5:19 PM

**To:** miles zitmore

**Cc:** Christine Polito; Michelle Raglon; Joshua Geyer **Subject:** RE: Garland/Gaston intersection/ favor option 2

Mr. Zitmore,

Thank you for taking the time and providing us with your comment. Please note that it will be included in the official project documentation.

Sincerely,

Lani Marshall



Lani Marshall, P.E., LEED AP Project Delivery Office/Schematics Development Supervisor (214)319-6585 (Direct)

From: miles zitmore

Sent: Friday, November 16, 2018 9:14 AM

To: Lani Marshall

Subject: Garland/Gaston intersection/ favor option 2

This email originated from outside of the organization. Do not click links or open attachments unless you recognize the sender and know the content is safe.

I'm a resident of Casa Linda neighborhood in East Dallas and must navigate this intersection twice a day as I drive to work.

Option 2 appears to be the best solution for that intersection. I urge you to adopt that plan and proceed. It's a dangerous out of date intersection .

thankyou Miles Zitmore

From: Lani Marshall <Lani.Marshall@txdot.gov>
Sent: Friday, November 16, 2018 5:56 PM

To: Joseph Laakman

**Cc:** Christine Polito; Michelle Raglon; Joshua Geyer

**Subject:** RE: Garland Grand Gaston

**Attachments:** 3G\_Letter\_of\_Support\_(Individual) (1).docx

Ms. Laakman,

Thank you for taking the time and providing us with your comment. Please note that it will be included in the official project documentation.

Sincerely,

Lani Marshall



Lani Marshall, P.E., LEED AP Project Delivery Office/Schematics Development Supervisor (214)319-6585 (Direct)

From: Joseph Laakman

Sent: Wednesday, November 14, 2018 7:00 PM

To: Lani Marshall

Subject: Garland Grand Gaston

This email originated from outside of the organization. Do not click links or open attachments unless you recognize the sender and know the content is safe.

I support Option #2.

Thank you,

Patty Laakman

### GASTON/GARLAND/GRAND INTERSECTION; OPTION #2

Dear TxDOT,
My name isPatty Laakman and I am a local resident impacted by the decisions made relating to the Gaston/Garland/Grand intersection. I am writing you today to let you know my opinion on the proposed changes at the Garland/Gaston/Grand ("3G") intersection. We would like to inform you of our support of the process (and subsequent result) surrounding the improvement to the 3G intersection. We believe that the public input process was fair, transparent, and that the result ("Option 2") is representative of the feedback provided by the public from those meetings. We further understand the following:
There were 4 public input meetings dating back to May 2016
<ul> <li>These meetings were advertised through direct mail campaigns to nearby residents, posted on social media, neighborhood association pages, and covered by the Lakewood Advocate</li> </ul>
<ul> <li>We feel that adequate notice/coverage was provided by the various groups involved</li> </ul>
<ul> <li>"Option 2" was selected by residents who took the time to go to the public input meetings beginning back in 2016</li> </ul>
<ul> <li>70% (14 of 20) of the tables chose some version of the "Reverse-T" intersection (8 tables chose Option 2, 3 tables chose Option 4, and 3 tables chose Option 5)</li> </ul>
o 25% (5 of 20) of the tables voted for Option 1
<ul> <li>"Option 1" was among the 5 options presented the first time, but was not selected</li> </ul>
<ul> <li>Option 1 would increase the wait time at 3G by 3-4x over Option 2</li> </ul>
<ul> <li>This will result in people cutting down side streets and overfilling neighborhood streets that were not intended to support the level of traffic</li> </ul>
70% of the morning traffic currently takes Gaston from Garland
<ul> <li>TxDOT has studied Option 1 and Option 2 and does not anticipate any additional traffic being driven onto Gaston from Garland as a result of Option 2 versus Option 1</li> </ul>
We support the decision that has been made by the public and TxDOT through the public input process, which is "Option 2".
Please do not delay this much needed enhancement to the 3G intersection any further and continue the process that was selected by local residents during the public input meetings.
Thank you,

Email to TxDOT: Lani.Marshall@txdot.gov

\_\_\_\_\_Patty Laakman\_\_\_\_\_

Mail to TxDOT: TxDOT Dallas District Office - 4777 East Highway 80, Mesquite, Texas 75150

From: Lani Marshall <Lani.Marshall@txdot.gov>
Sent: Friday, November 16, 2018 5:47 PM

**To:** Tiffany Davis

**Cc:** Michelle Raglon; Christine Polito; Joshua Geyer

**Subject:** RE: 3G intersection

Ms. Davis,

Thank you for taking the time and providing us with your comment. Please note that it will be included in the official project documentation.

Sincerely,

Lani Marshall



Lani Marshall, P.E., LEED AP Project Delivery Office/Schematics Development Supervisor (214)319-6585 (Direct)

From: Tiffany Davis

Sent: Wednesday, November 14, 2018 9:56 PM

To: Lani Marshall

Cc: Michelle Raglon; Christine Polito; Joshua Geyer (jgeyer@cpyi.com)

Subject: Re: 3G intersection

This email originated from outside of the organization. Do not click links or open attachments unless you recognize the sender and know the content is safe.

I'm just pasting into email, let me know if you need something different!

### GASTON/GARLAND/GRAND INTERSECTION; OPTION #2 Dear TxDOT.

My name is Tiffany Davis and I am a local resident impacted by the decisions made relating to the Gaston/Garland/Grand intersection. I am writing you today to let you know my opinion on the proposed changes at the Garland/Gaston/Grand ("3G") intersection. We would like to inform you of our support of the process (and subsequent result) surrounding the improvement to the 3G intersection. We believe that the public input process was fair, transparent, and that the result ("Option 2") is representative of the feedback provided by the public from those meetings. We further understand the following:

• There were 4 public input meetings dating back to May 2016

o These meetings were advertised through direct mail campaigns to nearby residents, posted on social media, neighborhood association pages, and covered by the Lakewood Advocate

- o We feel that adequate notice/coverage was provided by the various groups involved
- "Option 2" was selected by residents who took the time to go to the public input meetings beginning back in 2016
- o 70% (14 of 20) of the tables chose some version of the "Reverse-T" intersection (8 tables chose Option 2, 3 tables chose Option 4, and 3 tables chose Option 5)
- o 25% (5 of 20) of the tables voted for Option 1
- o "Option 1" was among the 5 options presented the first time, but was not selected
- Option 1 would increase the wait time at 3G by 3-4x over Option 2
- o This will result in people cutting down side streets and overfilling neighborhood streets that were not intended to support the level of traffic
- 70% of the morning traffic currently takes Gaston from Garland
- o TxDOT has studied Option 1 and Option 2 and does not anticipate any additional traffic being driven onto Gaston from Garland as a result of Option 2 versus Option 1

We support the decision that has been made by the public and TxDOT

through the public input process, which is "Option 2".

Please do not delay this much needed enhancement to the 3G intersection any further and continue the process that was selected by local residents during the public input meetings.

Thank you,

Tiffany Davis

On Nov 13, 2018, at 3:27 PM, Lani Marshall < <u>Lani.Marshall@txdot.gov</u>> wrote:

Ms. Davis,

My apologies, but it appears that I am having trouble opening your attachment, could you mind mailing us a paper copy or email PDF copy of the file?

Thanks!

Lani

<image001.jpg>
Lani Marshall, P.E., LEED AP
Project Delivery Office/Schematics Development Supervisor
(214)319-6585 (Direct)

From: Tiffany Davis

Sent: Tuesday, November 13, 2018 12:35 PM

To: Lani Marshall Subject: 3G intersection

This email originated from outside of the organization. Do not click links or open attachments unless you recognize the sender and know the content is safe.

> Attached please find a letter in support of option 2 for the 3G intersection.

Regards,

Tiffany Davis

>

>

>

,.....

A Texas Department of Transportation (TxDOT) message



A Texas Department of Transportation (TxDOT) message

#EndTheStreakTX

#### **Christine Polito**

From: Trish Sent: Friday, November 16, 2018 7:49 PM

To: Lani Marshall

Cc: Christine Polito; Michelle Raglon; Joshua Geyer (jgeyer@cpyi.com)

**Subject:** Re: Slides from 11-13-18 SH 78

This email originated from outside of the organization. Do not click links or open attachments unless you recognize the sender and know the content is safe.

Lani,

Thank you for the two links.

I looked there before contacting you, but did not see the PowerPoint.

Do you mind sending it in advance of the public posting?

Thank you and best regards,

#### Trish Gaffney

On Nov 16, 2018, at 5:52 PM, Lani Marshall < Lani.Marshall@txdot.gov > wrote:

Good Afternoon Ms. Gaffney,

We are in the process of posting the presentation as well as the exhibits that were shown at the public hearing will be posted on the keepitmovingdallas.com website by sometime early next week, I just double check the site, and it appears that the public hearing information hasn't been posted just yet. I went ahead and took the liberty to send you the link to take you directly to the public hearing site for your convenience.

http://www.keepitmovingdallas.com/public-hearings/2018/sh-78-at-gaston-avenue-public-hearing

Please feel free to e-mail or call me directly if you have any additional questions.

Lani

<image001.jpg> Lani Marshall, P.E., LEED AP Project Delivery Office/Schematics Development Supervisor (214)319-6585 (Direct)

From: Trish

Sent: Wednesday, November 14, 2018 9:08 PM

To: Lani Marshall

Subject: Slides from 11-13-18 SH 78

This email originated from outside of the organization. Do not click links or open attachments unless you recognize the sender and know the content is safe.

Dear Lani,

Thank you for arranging the public hearing yesterday evening for SH 78.

Would you please send me the slides so I can share them through the Lake Park Estates Neighborhood Association?

Thank you and best regards,

#### Trish Gaffney





From: <u>Lani Marshall</u>
To: <u>Holly Schymik</u>

Cc: William Tucker; Christine Polito; Michelle Raglon; Joshua Geyer

Subject: RE: Garland/Gaston Option 2

Date: Friday, November 16, 2018 5:41:54 PM

Attachments: image001.jpg

<u>image001.jpg</u> 2018 11 15 08 57 33.pdf

Ms. Schymik & Mr. Tucker,

Thank you for taking the time and providing us with your comment. Please note that it will be included in the official project documentation.

Sincerely,

Lani Marshall

Description: txdot



Lani Marshall, P.E., LEED AP

Project Delivery Office/Schematics Development Supervisor (214)319-6585 (Direct)

From: Holly Schymik

Sent: Thursday, November 15, 2018 9:42 AM

To: Lani Marshall Cc: William Tucker

Subject: Garland/Gaston Option 2

This email originated from outside of the organization. Do not click links or open attachments unless you recognize the sender and know the content is safe.

Letter attached.

Holly Schymik

LAW OFFICES OF HOLLY SCHYMIK attorney, mediator & collaborative lawyer Board Certified Family Law Texas Board of Legal Specialization



## Garland/Gaston/East Grand Intersection Option 2

Dear TxDOT,

My name is Holly A-Schmic and I am a local resident impacted by the decisions made relating to the Gaston/Garland/Grand intersection. I am writing you today to let you know my opinion on the proposed changes at the Garland/Gaston/Grand ("3G") intersection. We would like to inform you of our support of the process (and subsequent result) surrounding the improvement to the 3G intersection. We believe that the public input process was fair, transparent, and that the result ("Option 2") is representative of the feedback provided by the public from those meetings. We further understand the following:

- There were 4 public input meetings dating back to May 2016
  - These meetings were advertised through direct mail campaigns to nearby residents, posted on social media, neighborhood association pages, and covered by the Lakewood Advocate
  - We feel that adequate notice/coverage was provided by the various groups involved
- •"Option 2" was selected by residents who took the time to go to the public input meetings beginning back in 2016
  - •70% (14 of 20) of the tables chose some version of the "Reverse-T" intersection (8 tables chose Option 2, 3 tables chose Option 4, and 3 tables chose Option 5)
  - •25% (5 of 20) of the tables voted for Option 1
  - "Option 1" was among the 5 options presented the first time, but was not selected
- Option 1 would increase the wait time at 3G by 3-4x over Option 2
  - This will result in people cutting down side streets and overfilling neighborhood streets that were not intended to support the level of traffic
- 70% of the morning traffic currently drives to Gaston from Garland
  - TxDOT has studied Option 1 and Option 2 and does not anticipate any additional traffic being driven onto
     Gaston from Garland as a result of Option 2 versus Option 1

We support the decision that has been made by the public and TxDOT through the public input process, which is "Option 2". Please do not delay this much needed enhancement to the 3G intersection any further and continue the process that was selected by local residents during the public input meetings.

Thank you,

Name

Email to TxDOT: Lani.Marshall@txdot.gov

Mail to TxDOT: TxDOT Dallas District Office - 4777 East Highway 80, Mesquite, Texas 75150

From: Lani Marshall <Lani.Marshall@txdot.gov>
Sent: Friday, November 16, 2018 5:54 PM

To:

Cc: Christine Polito; Michelle Raglon; Joshua Geyer

**Subject:** RE: Garland/Gaston/Grand Intersection

**Attachments:** FB\_IMG\_1542243742264.jpg

Mr. Haynes,

Thank you for taking the time and providing us with your comment. Please note that it will be included in the official project documentation.

Sincerely,

Lani Marshall



Lani Marshall, P.E., LEED AP Project Delivery Office/Schematics Development Supervisor (214)319-6585 (Direct)

From: WELDON HAYNES

Sent: Wednesday, November 14, 2018 7:17 PM

To: Lani Marshall

Subject: Garland/Gaston/Grand Intersection

This email originated from outside of the organization. Do not click links or open attachments unless you recognize the sender and know the content is safe.

Please accept this email as my support for Option 2 of this project.

Weldon Haynes

Sent from Yahoo Mail on Android

# GARLAND/GASTON/GRAND ("3G") INTERSECTION Support for Preferred Option 2

We support the process (and subsequent result) surrounding the improvement to the Gaston/Garland/Grand ("3G") intersection in East Dallas. We believe that the public input process was fair, transparent, and that the result "Option 2" is representative of the feedback provided by the public from those meetings. We further understand the following:

- Option 2 has the largest green space to enhance beautification of the gateway to our area whereas the LCFRT is advocating for smaller green space at 3G.
- Option 2 has the shortest crosswalks thus making pedestrian/cyclist navigation less dangerous while the option 1 creates "islands" in the middle of the intersection where people will be stranded during the 5 traffic light cycles.
- Option 2 has fewer traffic light cycles (3 compared to 5 with LCRFT's option 1), thus making it more efficient for automobiles AND safer for pedestrians. MORE traffic lights make it MORE complicated for everyone!
- Option 2 has less waiting time for drivers [5.3 seconds as opposed to 30.5 seconds with LCRFT's option 1 (8.1 seconds currently)]. Once more, with a 30.5 second delay (over 3 times more than what it is now!) that the LCFRT advocates, it will inevitably force traffic from Garland Road to start using Winsted as a reliever route. Thereby increasing traffic on Loving, White Rock Road, Lakeshore, and the entire Lakewood neighborhood near White Rock Lake.
- Option 2 is ½ million dollars cheaper than what the LCFRT (distracting yard sign campaign) is advocating.
- Option 2 was selected by residents, businesses, and stakeholders who took the time to go to the
  public input meetings beginning back in 2016
- 70% (14 of 20) of the tables at the public meetings chose some version of the "Reverse-T" intersection (8 tables chose Option 2, 3 tables chose Option 4, and 3 tables chose Option 5)
- The natural flow shows that 70% of current morning traffic takes Gaston from Garland
- TxDOT has studied Option 1 and Option 2 and does not anticipate any additional traffic being driven onto Gaston from Garland as a result of Option 2 versus Option 1.

Please do not delay this much needed enhancement to the 3G intersection any further and allow TxDOT to continue the process that was selected by your constituents during the public input meetings.

We support the process that led to the decision that was made by the public and TxDOT through the public input process (also known as "Option 2").

i nank you		
Signed:		
Address:	Zip:	

From: Lani Marshall <Lani.Marshall@txdot.gov>
Sent: Saturday, November 24, 2018 10:08 PM

To:

**Cc:** Michelle Raglon; Christine Polito; Joshua Geyer

**Subject:** RE: Letter Of Support for 3G Option #2

**Attachments:** SKonica153-18112106310.pdf

Lee,

Thank you for taking the time and providing us with Ms. Salazar's comment. Please note that it will be included in the official project documentation.

Sincerely,

Lani Marshall



Lani Marshall, P.E., LEED AP Project Delivery Office/Schematics Development Supervisor (214)319-6585 (Direct)

From:

Sent: Wednesday, November 21, 2018 6:32 AM

To: Lani Marshall

Subject: Letter Of Support for 3G Option #2

This email originated from outside of the organization. Do not click links or open attachments unless you recognize the sender and know the content is safe.

Here is my letter from my wife in support for 3G Option #2.

#### Lee Barron

Greater Casa View Alliance - Co-Chairman

borhood Association - VIP Coordinator

#### GASTON/GARLAND/GRAND INTERSECTION; OPTION #2

Dear TxDOT,

My name is <u>Yvonne C. Salazar</u> and I am a local resident impacted by the decisions made relating to the Gaston/Garland/Grand intersection. I am writing you today to let you know my opinion on the proposed changes at the Garland/Gaston/Grand ("3G") intersection. We would like to inform you of our support of the process (and subsequent result) surrounding the improvement to the 3G intersection. We believe that the public input process was fair, transparent, and that the result ("Option 2") is representative of the feedback provided by the public from those meetings. We further understand the following:

- There were 4 public input meetings dating back to May 2016
  - These meetings were advertised through direct mail campaigns to nearby residents, posted on social media, neighborhood association pages, and covered by the Lakewood Advocate
  - We feel that adequate notice/coverage was provided by the various groups involved
- "Option 2" was selected by residents who took the time to go to the public input meetings beginning back in 2016
  - 70% (14 of 20) of the tables chose some version of the "Reverse-T" intersection (8 tobles chose Option 2, 3 tables chose Option 4, and 3 tables chose Option 5)
  - o 25% (5 of 20) of the tables voted for Option 1
  - "Option 1" was among the 5 options presented the first time, but was not selected
- Option 1 would increase the walt time at 3G by 3-4x over Option 2
  - This will result in people cutting down side streets and overfilling neighborhood streets that were not intended to support the level of traffic
- 70% of the morning traffic currently takes Gaston from Garland
  - TxDOT has studied Option 1 and Option 2 and does not anticipate ony additional traffic being driven anto Gaston from Garland as a result of Option 2 versus Option 1

We support the decision that has been made by the public and TxDOT through the public input process, which is "Option 2".

Please do not delay this much needed enhancement to the 3G intersection any further and continue the process that was selected by local residents during the public input meetings.

Thank you,

Email to TxDOT: Leni.Marshall@txdot.gov

Mail to TxDOT: TxDOT Dallas District Office - 4777 East Highway 80, Mesquite, Texas 75150

From: Lani Marshall < Lani.Marshall@txdot.gov>
Sent: Saturday, November 24, 2018 10:37 PM

To: Brian Noble

**Cc:** Michelle Raglon; Christine Polito; Joshua Geyer **Subject:** RE: Gaston/Garland/Grand Intersection; Option #2

#### Mr. Noble,

Thank you for taking the time and providing us with your comment. Please note that it will be included in the official project documentation.

Sincerely,

Lani Marshall



Lani Marshall, P.E., LEED AP Project Delivery Office/Schematics Development Supervisor (214)319-6585 (Direct)

From: Brian Noble

Sent: Tuesday, November 20, 2018 6:56 AM

To: Lani Marshall Cc: Brian Noble

Subject: Gaston/Garland/Grand Intersection; Option #2

This email originated from outside of the organization. Do not click links or open attachments unless you recognize the sender and know the content is safe.

#### Dear TxDOT,

My name is Brian Noble and I am a local resident impacted by the decisions made relating to the Gaston/Garland/Grand intersection. I am writing you today to let you know my opinion on the proposed changes at the Garland/Gaston/Grand ("3G") intersection. We would like to inform you of our support of the process (and subsequent result) surrounding the improvement to the 3G intersection. We believe that the public input process was fair, transparent, and that the result ("Option 2") is representative of the feedback provided by the public from those meetings. We further understand the following:

• There were 4 public input meetings dating back to May 2016

o These meetings were advertised through direct mail campaigns to nearby residents, posted on social media, neighborhood association pages, and covered by the Lakewood Advocate

o We feel that adequate notice/coverage was provided by the various groups involved

## • "Option 2" was selected by residents who took the time to go to the public input meetings beginning back in 2016

- o 70% (14 of 20) of the tables chose some version of the "Reverse-T" intersection (8 tables chose Option 2, 3 tables chose Option 4, and 3 tables chose Option 5)
- o 25% (5 of 20) of the tables voted for Option 1
- o "Option 1" was among the 5 options presented the first time, but was not selected
- Option 1 would increase the wait time at 3G by 3-4x over Option 2
  - o This will result in people cutting down side streets and overfilling neighborhood streets that were not intended to support the level of traffic
- 70% of the morning traffic currently takes Gaston from Garland

o TxDOT has studied Option 1 and Option 2 and does not anticipate any additional traffic being driven onto Gaston from Garland as a result of Option 2 versus Option 1

## We support the decision that has been made by the public and TxDOT through the public input process, which is "Option 2".

Please do not delay this much needed enhancement to the 3G intersection any further and continue the process that was selected by local residents during the public input meetings.

Thank you, Brian Noble



From: Lani Marshall <Lani.Marshall@txdot.gov>
Sent: Saturday, November 24, 2018 9:56 PM

To: Cathi Chambers

**Cc:** Christine Polito; Michelle Raglon; Joshua Geyer

**Subject:** RE: Garland/Gaston/East Grand Intersection Option 2 Letters of Support

Attachments: GastonRdIntersection\_CC.pdf; GastonRdIntersection\_RC.pdf

Mr. & Mrs. Chambers,

Thank you for taking the time and providing us with your comments. Please note that it will be included in the official project documentation.

Sincerely,

Lani Marshall



Lani Marshall, P.E., LEED AP Project Delivery Office/Schematics Development Supervisor (214)319-6585 (Direct)

From: Cathi Chambers

Sent: Saturday, November 24, 2018 11:27 AM

To: Lani Marshall

Subject: Garland/Gaston/East Grand Intersection Option 2 Letters of Support

This email originated from outside of the organization. Do not click links or open attachments unless you recognize the sender and know the content is safe.

Attached are two letters of support for Option 2 which was systematically and fairly approved for use. We fully support Option 2 and strongly oppose Option 1.

Thank you,

Cathi and Ron Chambers

## Garland/Gaston/East Grand Intersection Option 2

Dear TxDOT,

My name is Chamber and I am a local resident impacted by the decisions made relating to the Gaston/Garland/Grand intersection. I am writing you today to let you know my opinion on the proposed changes at the Garland/Gaston/Grand ("3G") intersection. We would like to inform you of our support of the process (and subsequent result) surrounding the improvement to the 3G intersection. We believe that the public input process was fair, transparent, and that the result ("Option 2") is representative of the feedback provided by the public from those meetings. We further understand the following:

- There were 4 public input meetings dating back to May 2016
  - These meetings were advertised through direct mail campaigns to nearby residents, posted on social media, neighborhood association pages, and covered by the Lakewood Advocate
  - · We feel that adequate notice/coverage was provided by the various groups involved
- •"Option 2" was selected by residents who took the time to go to the public input meetings beginning back in 2016
  - •70% (14 of 20) of the tables chose some version of the "Reverse-T" intersection (8 tables chose Option 2, 3 tables chose Option 4, and 3 tables chose Option 5)
  - •25% (5 of 20) of the tables voted for Option 1
  - "Option 1" was among the 5 options presented the first time, but was not selected
- Option 1 would increase the wait time at 3G by 3-4x over Option 2
  - This will result in people cutting down side streets and overfilling neighborhood streets that were not intended to support the level of traffic
- 70% of the morning traffic currently drives to Gaston from Garland

hambers

 TxDOT has studied Option 1 and Option 2 and does not anticipate any additional traffic being driven onto Gaston from Garland as a result of Option 2 versus Option 1

We support the decision that has been made by the public and TxDOT through the public input process, which is "Option 2". Please do not delay this much needed enhancement to the 3G intersection any further and continue the process that was selected by local residents during the public input meetings.

Thank you,

Email to TxDOT: Lani.Marshall@txdot.gov

Mail to TxDOT: TxDOT Dallas District Office - 4777 East Highway 80, Mesquite, Texas 75150

## Garland/Gaston/East Grand Intersection Option 2

Dear TxDOT,

My name is Ron Chambers and I am a local resident impacted by the decisions made relating to the Gaston/Garland/Grand intersection. I am writing you today to let you know my opinion on the proposed changes at the Garland/Gaston/Grand ("3G") intersection. We would like to inform you of our support of the process (and subsequent result) surrounding the improvement to the 3G intersection. We believe that the public input process was fair, transparent, and that the result ("Option 2") is representative of the feedback provided by the public from those meetings. We further understand the following:

#### There were 4 public input meetings dating back to May 2016

- These meetings were advertised through direct mail campaigns to nearby residents, posted on social media, neighborhood association pages, and covered by the Lakewood Advocate
- · We feel that adequate notice/coverage was provided by the various groups involved

## •"Option 2" was selected by residents who took the time to go to the public input meetings beginning back in 2016

- •70% (14 of 20) of the tables chose some version of the "Reverse-T" intersection (8 tables chose Option 2, 3 tables chose Option 4, and 3 tables chose Option 5)
- •25% (5 of 20) of the tables voted for Option 1
- . "Option 1" was among the 5 options presented the first time, but was not selected

#### Option 1 would increase the wait time at 3G by 3-4x over Option 2

• This will result in people cutting down side streets and overfilling neighborhood streets that were not intended to support the level of traffic

#### 70% of the morning traffic currently drives to Gaston from Garland

Chamleur

TxDOT has studied Option 1 and Option 2 and does not anticipate any additional traffic being driven onto
 Gaston from Garland as a result of Option 2 versus Option 1

We support the decision that has been made by the public and TxDOT through the public input process, which is "Option 2". Please do not delay this much needed enhancement to the 3G intersection any further and continue the process that was selected by local residents during the public input meetings.

Thank you,

Name

Email to TxDOT: Lani.Marshall@txdot.gov

Mail to TxDOT: TxDOT Dallas District Office - 4777 East Highway 80, Mesquite, Texas 75150

From: Lani Marshall <Lani.Marshall@txdot.gov>
Sent: Saturday, November 24, 2018 10:33 PM

**To:** Amanda Camille Crawford

**Cc:** Christine Polito; Michelle Raglon; Joshua Geyer

**Subject:** RE: GGG Intersection Option 2

**Attachments:** GGG Option 2.pdf

Mr. & Mrs. Crawford,

Thank you for taking the time and providing us with your comments. Please note that it will be included in the official project documentation.

Sincerely,

Lani Marshall



Lani Marshall, P.E., LEED AP Project Delivery Office/Schematics Development Supervisor (214)319-6585 (Direct)

From: Amanda Camille Crawford

Sent: Tuesday, November 20, 2018 10:13 AM

To: Lani Marshall

Subject: GGG Intersection Option 2

This email originated from outside of the organization. Do not click links or open attachments unless you recognize the sender and know the content is safe.

Hi,

Here's a link to "GGG Option 2.pdf" in my Dropbox:

https://www.dropbox.com/s/y9rx90v4qcfvgrg/GGG%20Option%202.pdf?dl=0

With Sincere Delivery,

Amanda Crawford

#### GASTON/GARLAND/GRAND INTERSECTION; OPTION #2

Dear TxDOT,
My name is Brow Gawood and I am a local resident impacted by the decisions made relating to the Gaston/Garland/Grand intersection. I am writing you today to let you know my opinion on the proposed changes at the Garland/Gaston/Grand ("3G") intersection. We would like to inform you of our support of the process (and subsequent result) surrounding the improvement to the 3G intersection. We believe that the public input process was fair, transparent, and that the result ("Option 2") is representative of the feedback provided by the public from those meetings. We further understand the following:

- There were 4 public input meetings dating back to May 2016
  - These meetings were advertised through direct mail campaigns to nearby residents, posted on social media, neighborhood association pages, and covered by the Lakewood Advocate
  - We feel that adequate notice/coverage was provided by the various groups involved
- "Option 2" was selected by residents who took the time to go to the public input meetings beginning back in 2016
  - 70% (14 of 20) of the tables chose some version of the "Reverse-T" intersection (8 tables chose Option 2, 3 tables chose Option 4, and 3 tables chose Option 5)
  - o 25% (5 of 20) of the tables voted for Option 1
  - "Option 1" was among the 5 options presented the first time, but was not selected
- Option 1 would increase the wait time at 3G by 3-4x over Option 2
  - This will result in people cutting down side streets and overfilling neighborhood streets that were not intended to support the level of traffic
- · 70% of the morning traffic currently takes Gaston from Garland
  - TxDOT has studied Option 1 and Option 2 and does not anticipate any additional traffic being driven onto Gaston from Garland as a result of Option 2 versus Option 1

We support the decision that has been made by the public and TxDOT through the public input process, which is "Option 2".

Please do not delay this much needed enhancement to the 3G intersection any further and continue the process that was

selected by local residents during the public input meetings.

Thank you. mm 11/20/18 Email to TxDOT: Lani.Marshall@txdot.gov Mail to TxDOT: TxDOT Dallas District Office - 4777 East Highway 80, Mesquite, Texas 75150

#### GASTON/GARLAND/GRAND INTERSECTION; OPTION #2

· There were 4 public input meetings dating back to May 2016

- These meetings were advertised through direct mail campaigns to nearby residents, posted on social media, neighborhood association pages, and covered by the Lakewood Advocate
- We feel that adequate notice/coverage was provided by the various groups involved

 "Option 2" was selected by residents who took the time to go to the public input meetings beginning back in 2016

- o 70% (14 of 20) of the tables chose some version of the "Reverse-T" intersection (8 tables chose Option 2, 3 tables chose Option 4, and 3 tables chose Option 5)
- o 25% (5 of 20) of the tables voted for Option 1
- "Option 1" was among the 5 options presented the first time, but was not selected

· Option I would increase the wait time at 3G by 3-4x over Option 2

 This will result in people cutting down side streets and overfilling neighborhood streets that were not intended to support the level of traffic

• 70% of the morning traffic currently takes Gaston from Garland

 TxDOT has studied Option 1 and Option 2 and does not anticipate any additional traffic being driven onto Gaston from Garland as a result of Option 2 versus Option 1

We support the decision that has been made by the public and TxDOT through the public input process, which is "Option 2".

Please do not delay this much needed enhancement to the 3G intersection any further and continue the process that was

selected by local residents during the public input meetings.

Thank you,

Email to TxDOT: Lani.Marshall@txdot.gov

Mail to TxDOT: TxDOT Dallas District Office - 4777 East

11.20.18

Highway 80, Mesquite, Texas 75150

From: Sent: To: Cc: Subject:	Lani Marshall <lani.marshall@txdot.gov> Saturday, November 24, 2018 10:10 PM Dirk Ebel Christine Polito; Joshua Geyer; Michelle Raglon RE: Gaston/Garland/Grand Intersection; Option #2</lani.marshall@txdot.gov>
Mr. Ebel,	
Thank you for taking the time and project documentation.	I providing us with your comment. Please note that it will be included in the official
Sincerely,	
Lani Marshall	
Lani Marshall, P.E., LEED AP Project Delivery Office/Schematic (214)319-6585 (Direct)	s Development Supervisor
Original Message From: Dirk Ebel Sent: Tuesday, November 20, 201 To: Lani Marshall Subject: Gaston/Garland/Grand In	
This email originated from outside sender and know the content is sa	e of the organization. Do not click links or open attachments unless you recognize the afe.
My name is Dirk and I am for Opti	ion 2.
My address is	
Thank you.	
-Dirk Ebel	
3Awww.txdot.gov_inside-2Dtxd	tation (TxDOT) message] <https: url?u="https-dot_media-2Dcenter_featured.html&amp;d=DwIFAg&amp;c=euGZstcaTDllvimEN8b7jXrwqOf-&lt;br" urldefense.proofpoint.com="" v2="">M8yvw1djstz2Wtg&amp;m=VLPhncmOHKUzSTnQ2yG4jOqFz9H8GG7FK8FcrWZ0tqo&amp;s=XRJ5 DINIVnACVG0&amp;e=&gt;</https:>

From: Lani Marshall <Lani.Marshall@txdot.gov>
Sent: Saturday, November 24, 2018 10:39 PM

**To:** Jerri Ann Drake

**Cc:** Christine Polito; Michelle Raglon; Joshua Geyer

**Subject:** RE: Garland road option 2 support from Dallas Resident Jerri Ann Drake at 606 Clermont

St. Dallas, TX 75223

**Attachments:** 3G\_Letter\_of\_Support Option 2.pdf

Ms. Drake,

Thank you for taking the time and providing us with your comment. Please note that it will be included in the official project documentation.

Sincerely,

Lani Marshall



Lani Marshall, P.E., LEED AP Project Delivery Office/Schematics Development Supervisor (214)319-6585 (Direct)

From: Jerri Ann Drake

Sent: Monday, November 19, 2018 10:34 PM

To: Lani Marshall

Subject: Garland road option 2 support from Dallas Resident Jerri Ann Drake at 606 Clermont St. Dallas, TX 75223

This email originated from outside of the organization. Do not click links or open attachments unless you recognize the sender and know the content is safe.

Jerri Ann Drake

Sent from my iPhone

#### GASTON/GARLAND/GRAND INTERSECTION; OPTION #2

Dear IXDOI,					
My name is	Jerri Ann Drake	_ and I am a lo	ocal resident imp	pacted by the d	lecisions made
relating to the	e Gaston/Garland/Grand i	ntersection. I an	n writing you too	lay to let you kno	ow my opinion
on the propo	sed changes at the Garlai	nd/Gaston/Grand	l ("3G") intersec	tion. We would	like to inform
you of our su	upport of the process (an	d subsequent re	sult) surroundin	g the improvem	ent to the 3G
intersection.	We believe that the public	input process w	as fair, transpare	nt, and that the	result ("Option
2") is repres	sentative of the feedbac	k provided by t	the public from	those meeting	s. We further
understand th	ne following:				

- There were 4 public input meetings dating back to May 2016
  - o These meetings were advertised through direct mail campaigns to nearby residents, posted on social media, neighborhood association pages, and covered by the Lakewood Advocate
  - o We feel that adequate notice/coverage was provided by the various groups involved
- "Option 2" was selected by residents who took the time to go to the public input meetings beginning back in 2016
  - o 70% (14 of 20) of the tables chose some version of the "Reverse-T" intersection (8 tables chose Option 2, 3 tables chose Option 4, and 3 tables chose Option 5)
  - o 25% (5 of 20) of the tables voted for Option 1
  - "Option 1" was among the 5 options presented the first time, but was not selected
- Option 1 would increase the wait time at 3G by 3-4x over Option 2
  - o This will result in people cutting down side streets and overfilling neighborhood streets that were not intended to support the level of traffic
- 70% of the morning traffic currently takes Gaston from Garland
  - TxDOT has studied Option 1 and Option 2 and does not anticipate any additional traffic being driven onto Gaston from Garland as a result of Option 2 versus Option 1

## We support the decision that has been made by the public and TxDOT through the public input process, which is "Option 2".

Please do not delay this much needed enhancement to the 3G intersection any further and continue the process that was selected by local residents during the public input meetings.

тпапк уоц,	
Jem ann Druke	

Email to TxDOT: Lani.Marshall@txdot.gov

Thank you

Mail to TxDOT: TxDOT Dallas District Office - 4777 East Highway 80, Mesquite, Texas 75150

From: Lani Marshall < Lani.Marshall@txdot.gov>
Sent: Saturday, November 24, 2018 10:37 PM

**To:** Greg White & Willa Henigman

**Cc:** Christine Polito; Michelle Raglon; Joshua Geyer

**Subject:** RE: Support 3G option 2

Mr. White,

Thank you for taking the time and providing us with your comment. Please note that it will be included in the official project documentation.

Sincerely,

Lani Marshall



Lani Marshall, P.E., LEED AP Project Delivery Office/Schematics Development Supervisor (214)319-6585 (Direct)

From: Greg White & Willa Henigman

Sent: Tuesday, November 20, 2018 7:35 AM

To: Lani Marshall

Subject: Support 3G option 2

This email originated from outside of the organization. Do not click links or open attachments unless you recognize the sender and know the content is safe.

Dear Ms. Marshall,

My name is Gregory White and I am a local resident impacted by the decisions made relating to the Gaston/Garland/Grand intersection. I am writing to inform you of my opinion on the proposed changes at the Garland/ Gaston/Grand ("3G") intersection. I support the process and results surrounding the improvement to the 3G intersection. I believe that the public input process was fair, transparent, and that the result ("Option 2") is representative of the feedback provided by the public from those meetings. I further understand the following:

- A) There were 4 public input meetings, the first of which was held in May 2016
- 1. These meetings were advertised through direct mail campaigns to nearby residents, posted on social media, neighborhood association pages, and covered by the Lakewood Advocate magazine.
- 2. I feel that adequate notice/coverage was provided by the various groups involved.
- B) "Option 2" was selected by residents who took the time to go to the public input meetings beginning in 2016, over two years ago

- 1. 70% (14 of 20) of the tables chose some version of the "Reverse-T" intersection (8 tables chose Option 2, 3 tables chose Option 4, and 3 tables chose Option 5)
- 2. 25% (5 of 20) of the tables voted for Option 1
- 3. "Option 1" was among the 5 options presented the first time, but was not selected
- C) Option 1 would increase the wait time at 3G by three to four times over Option 2
- -- This will result in people cutting down side streets and overfilling neighborhood streets that were not intended to support that level of increased traffic
- D) 70% of the morning traffic currently takes Gaston from Garland
- -- TxDOT has studied Option 1 and Option 2 and does not anticipate any additional traffic being driven onto Gaston from Garland as a result of Option 2 versus Option 1

I support the decision that has been made by the public and TxDOT through the public input process, which is "Option 2."

Please do not delay this much-needed enhancement to the 3G intersection any further and continue the process that was selected by local residents during the public input meetings.

#EndTheStreakTX
A Texas Department of Transportation (TxDOT) message
A
Thank you, Gregory White

From: Lani Marshall <Lani.Marshall@txdot.gov>
Sent: Saturday, November 24, 2018 10:35 PM

To:

**Cc:** Christine Polito; Michelle Raglon; Joshua Geyer

**Subject:** RE: Support for Option 2 at Gaston-Garland-Grand intersection

Ms. Eisenstein,

Thank you for taking the time and providing us with your comment. Please note that it will be included in the official project documentation.

Sincerely,

Lani Marshall



Lani Marshall, P.E., LEED AP Project Delivery Office/Schematics Development Supervisor (214)319-6585 (Direct)

From:

Sent: Tuesday, November 20, 2018 9:39 AM

To: Lani Marshall

Subject: Support for Option 2 at Gaston-Garland-Grand intersection

This email originated from outside of the organization. Do not click links or open attachments unless you recognize the sender and know the content is safe.

11-20-18

Dear TxDOT,

My name is Gwen Eisenstein and I am a local resident impacted by the decisions made relating to the Gaston/Garland/Grand intersection.

I am writing you today to let you know my opinion on the proposed changes at the Garland/Gaston/Grand ("3G") intersection. I would like to inform you of **my support** of the process (and subsequent result) surrounding the improvement to the 3G intersection. I believe that the public input process was fair, transparent, and that the result ("Option 2") is representative of the feedback provided by the public from those meetings. I further understand the following:

• There were 4 public input meetings dating back to May 2016

- o These meetings were advertised through direct mail campaigns to nearby residents, posted on social media, neighborhood association pages, and covered by the Lakewood Advocate
- o I feel that adequate notice/coverage was provided by the various groups involved
  - "Option 2" was selected by residents who took the time to go to the public input meetings beginning back in 2016
- o 70% (14 of 20) of the tables chose some version of the "Reverse-T" intersection (8 tables chose Option 2, 3 tables chose Option 4, and 3 tables chose Option 5)
- o 25% (5 of 20) of the tables voted for Option 1
- o "Option 1" was among the 5 options presented the first time, but was not selected
  - Option 1 would increase the wait time at 3G by 3-4x over Option 2
- o This will result in people cutting down side streets and overfilling neighborhood streets that were not intended to support the level of traffic
  - 70% of the morning traffic currently takes Gaston from Garland
- o TxDOT has studied Option 1 and Option 2 and does not anticipate any additional traffic being driven onto Gaston from Garland as a result of Option 2 versus Option 1

I support the decision that has been made by the public and TxDOT through the public input process, which is "Option 2".

Please do not delay this much needed enhancement to the 3G intersection any further and continue the process that was selected by local residents during the public input meetings.

Thank you,

Gwen M. Eisenstein, resident of Hollywood Santa Monica Neighborhood

A Texas Department of Transportation (TxDOT) message



From: Lani Marshall <Lani.Marshall@txdot.gov>
Sent: Saturday, November 24, 2018 10:42 PM

To: James Lake

**Cc:** Christine Polito; Michelle Raglon; Joshua Geyer

**Subject:** RE: 3G intersection safety improvements

Mr. Lake,

Thank you for taking the time and providing us with your comment. Please note that it will be included in the official project documentation.

Sincerely,

Lani Marshall



Lani Marshall, P.E., LEED AP Project Delivery Office/Schematics Development Supervisor (214)319-6585 (Direct)

From: James Lake

Sent: Monday, November 19, 2018 6:47 PM

To: Lani Marshall

Subject: 3G intersection safety improvements

This email originated from outside of the organization. Do not click links or open attachments unless you recognize the sender and know the content is safe.

Dear Lani,

I am writing to emphasize my support for the "Option 2" approach for the safety improvements at the intersection of Garland, Gaston, and Grand in Dallas TX. This has been endorsed by the State Rep Eric Johnson, City Councilman Mark Clayton, Phillip Kingston, Greater East Dallas Chamber of Commerce, Forest Hills Neighborhood Association, Hollywood Santa Monica Neighborhood Association and Greater Casa View Alliance, among others. Thus, it has wide political and community support.

Best James Lake

From: Lani Marshall <Lani.Marshall@txdot.gov>
Sent: Saturday, November 24, 2018 10:41 PM

To: Jamie Bumpas

Cc:Michelle Raglon; Christine Polito; Joshua GeyerSubject:RE: Gaston/Garland/Grand Intersection; Option #2

Jamie,

Thank you for taking the time and providing us with your comment. Please note that it will be included in the official project documentation.

Sincerely,

Lani Marshall



Lani Marshall, P.E., LEED AP Project Delivery Office/Schematics Development Supervisor (214)319-6585 (Direct)

From: Jamie Bumpas

Sent: Monday, November 19, 2018 9:47 PM

To: Lani Marshall

Subject: Gaston/Garland/Grand Intersection; Option #2

This email originated from outside of the organization. Do not click links or open attachments unless you recognize the sender and know the content is safe.

Dear TxDOT,

My name is Jamie Bumpas, and I am a local resident impacted by the decisions made relating to the Gaston/Garland/Grand intersection. I am writing you today to let you know my opinion on the proposed changes at the Garland/Gaston/Grand ("3G") intersection. We would like to inform you of our support of the process (and subsequent result) surrounding the improvement to the 3G intersection. We believe that the public input process was fair, transparent, and that the result ("Option 2") is representative of the feedback provided by the public from those meetings. We further understand the following:

There were 4 public input meetings dating back to May 2016

- These meetings were advertised through direct mail campaigns to nearby residents, posted on social media, neighborhood association pages, and covered by the Lakewood Advocate
- We feel that adequate notice/coverage was provided by the various groups involved "Option 2" was selected by residents who took the time to go to the public input meetings beginning back in 2016
  - o 70% (14 of 20) of the tables chose some version of the "Reverse-T" intersection (8 tables chose Option 2, 3 tables chose Option 4, and 3 tables chose Option 5)
  - o 25% (5 of 20) of the tables voted for Option 1
  - o "Option 1" was among the 5 options presented the first time, but was not selected

#### Option 1 would increase the wait time at 3G by 3-4x over Option 2

o This will result in people cutting down side streets and overfilling neighborhood streets that were not intended to support the level of traffic

#### 70% of the morning traffic currently takes Gaston from Garland

 TxDOT has studied Option 1 and Option 2 and does not anticipate any additional traffic being driven onto Gaston from Garland as a result of Option 2 versus Option 1

## We support the decision that has been made by the public and TxDOT through the public input process, which is "Option 2".

Please do not delay this much needed enhancement to the 3G intersection any further and continue the process that was selected by local residents during the public input meetings.

Thank you,
Jamie Bumpas
Casa Linda Forest resident

A Texas Department of Transportation (TxDOT) message

#EndTheStreakTX

From: Lani Marshall <Lani.Marshall@txdot.gov>
Sent: Saturday, November 24, 2018 10:05 PM

To:

**Cc:** Christine Polito; Joshua Geyer

**Subject:** RE: TxDOT Holds Public Hearing for Improvements to State Highway (SH) 78

Attachments: TxDot Public Hearing Form for 11-13-18-COMPLETED & SENT.pdf

Mr. Fairey,

Thank you for taking the time and providing us with your comment. Please note that it will be included in the official project documentation.

Sincerely,

Lani Marshall



Lani Marshall, P.E., LEED AP Project Delivery Office/Schematics Development Supervisor (214)319-6585 (Direct)

From: Michelle Raglon

Sent: Wednesday, November 21, 2018 2:51 PM

To: Lani Marshall

Cc: Christine Polito; jgeyer@cpyi.com

Subject: Fwd: TxDOT Holds Public Hearing for Improvements to State Highway (SH) 78

Sent from my iPhone

Begin forwarded message:

From: "Jeff Fairey"

To: "Michelle Raglon" < Michelle.Raglon@txdot.gov>

Subject: Re: TxDOT Holds Public Hearing for Improvements to State Highway (SH) 78

This email originated from outside of the organization. Do not click links or open attachments unless you recognize the sender and know the content is safe.

Hi Michelle,

Attached is my comment form with attachments from the 11-13-18 meeting regarding the 3G intersection

Is it ok to send to your or should I email elsewhere?
Thank you

On Nov 5, 2018, at 4:46 PM, Michelle Raglon < Michelle.Raglon@txdot.gov > wrote:

#### **Michelle Raglon**

Public Information Officer PIO Team Lead TxDOT Dallas District 214-320-4483 214-717-3347

www.txdot.gov www.keepitmovingdallas.com @TxDOTDallas

#### **NEWS RELEAS**

<image001.png>

#### DALLAS DISTRIC

Michelle Ragl (214) 320-44 Michelle.Raglon@txdot.g

## TxDOT Holds Public Hearing for Improvements to State Highway (SH) 78 (Garland Road/East Grand Avenue) at Gaston Avenue

Much-needed intersection project could start by 2021

Nov. 5, 2018

**DALLAS** – The Texas Department of Transportation (TxDOT), in conjunction with the city of Dallas, will conduct a public hearing to solicit comments on the proposed intersection improvement of State Highway (SH) 78 (Garland Road/East Grand Avenue) at the intersection with Gaston Avenue in Dallas. The meeting will begin with an

informal open house format from 6 to 7 p.m. and a formal presentation at 7 p.m. on Tuesday, November 13 at th Dallas Arboretum – Rosine Hall, 8525 Garland Road in Dallas.

The proposed project consists of reconfiguring the SH 78/Gaston intersection to improve traffic operations and mobility. The improvements would include the addition of bicycle and pedestrian accommodations, widening the existing bridges over an unnamed tributary to White Rock Creek and add additional turning lanes. The project would require additional right of way to accommodate the improvements.

TxDOT staff and consultants will be on hand to discuss the schematic with interested citizens. Maps showing the proposed project's location and geometric design will be available for viewing. The public is encouraged to provid written comments, comments from the microphone, relayed to a court reporter and also mailed/emailed comments that will become part of the official project hearing record. Information about the project is available on <a href="https://www.keepitmovingdallas.com">www.keepitmovingdallas.com</a>. Comments are due by November 28, 2018.

The construction cost of the project is approximately \$5.5 million and is anticipated to start in 2021 with completion within one year.

###

The Texas Department of Transportation is responsible for maintaining 80,000 miles of road and for supporting aviation, rail, and public transportation across the state. Through collaboration a leadership, we deliver a safe, reliable, and integrated transportation system that enables the movement of people and goods. Find out more at <a href="txxdot.gov">txxdot.gov</a>. "Like" us on <a href="facebook">Facebook</a> and follow us on <a href="twydot.gov">Twitter/TxDOTDallasPIO</a>.

Our Values: People • Accountability • Trust • Honesty

An Equal Opportunity Employer

www.txdot.gov | TxDOT on Facebook | TxDOT on Twitter

### Michelle Raglon

Public Information Officer PIO Team Lead TxDOT Dallas District 214-320-4483 214-717-3347

www.txdot.gov www.keepitmovingdallas.com @TxDOTDallas



### PUBLIC HEARING COMMENT FORM

Proposed Intersection Improvement
State Highway (SH) 78 (Garland Road/East Grand Avenue) at Gaston Avenue
Dallas County, Texas
CSJ: 0009-02-067
November 13, 2018

The Texas Department of Transportation is seeking your comments on the proposed project. All written comments are welcome. All written comments must be postmarked by November 28, 2018.

I AM SUPPORTING OPTION 2 BUT REALIZE ITS NOT PERFECT SO I AM HAPPY TO SUPPORT CHANGES AND TWEAKS THAT CAN BE MADE TO HELP ALLEVIATE AS MANY OF THE CONCERNS EXPRESSED BY THOSE WHO DO NOT SUPPORT OPTION 2 AND LOOK FORWARD TO SEEING THE COMPROMISE OPTION MENTIONED BY PHILLIP KINGSTON.

I OBTAINED THE PLANS OF THE BRIDGE AND SURVEYED THE SANTE FE TRAIL IN ORDER TO CREATE A 3D MODEL THAT IS VERY ACCURATE TO WHAT CURRENTLY EXISTS. I HAVE ATTACHED RENDERINGS SHOWING HOW ONCE THE BUTTRESSES ARE REMOVED ON EITHER SIDE, THEY CAN BE WRAPPED WITH RETAINING WALLS USING THE SAME STONE USED FOR STRUCTURES AROUND WHITE ROCK LAKE AND THEN CREATE RAMPS ON EITHER SIDE PEDESTRIANS WALKING OR BIKING CAN USE IN ORDER TO SAFELY CROSSOVER GARLAND/EAST GRAND USING THE EXISTING SANTE FE TRAIL BRIDGE.

THIS NOT ONLY LOOKS BEAUTIFUL BUT IT ALSO CREATES AN OPPORTUNITY TO PERHAPS TWEEK THE INTERSECTIONS SINCE SAFE PASSAGE ACROSS 3G IS DIVERTED TO THE AREA ON EITHER SIDE OF THE BRIDGE AS I HAVE DRAWN (I REALIZE THE 5% SLOPE FOR HANDICAP ISN'T ACCURATELY MODELED BUT THERE IS PLENTY OF ROOM ALONG EITHER SIDE OF THE TRAIL TO BUILD THE RAMPS WITH THE CORRECT SLOPES.

ADDITIONALLY, A LOW COST, GRAVEL PARKING LOT (MADE FROM RECYCLED ROAD BASE) COULD BE INSTALLED ALONG THE NORTH SIDE OF THE SANTE FE TRAIL ACROSS THE CREEK BY THE QUICK STOP FOR PEOPLE TO ACCESS THE TRAIL. HUNDREDS OF SPACES COULD BE CREATED HERE WITH SOLAR LIGHTING FOR LOW COST ILLUMINATION OF THE SPACES FOR SAFETY. DURING THE LAST 2 HEAVY RAINSTORMS, I WENT TO THIS LOCATION AND IN NEITHER OCCASION WAS THIS AREA FLOODED WHEREAS THE PARKING LOT BY THE SPILLWAY OFF WINSTED WAS HALFWAY UNDER WATER AND UNUSABLE. CURRENTLY THIS LAND IS NOT BEING TAKEN CARE OF AND IS FULL OF TRASH, VAGRANTS AND IS AN EYE SORE. CONVERTING TO A PARKING LOT IS A NO BRAINER AND A SMART USE OF CURRENTLY UNUTILIZED LAND.

LASTLY, SINCE ALMOST THE ENTIRE FRONT OF MY PROPERTY IS BEING CUT OFF WITH THE GREEN SPACE ADDED, I WOULD LIKE THERE TO BE AN ACCESS ON THE SOUTH SIDE OF MY PROPERTY COMING OFF THE LOT ENTRANCE THAT ALLOWS CUSTOMERS TO CONTINUE TO USE THE PARKING IN FRONT OF THE BUILDING. PLEASE SEE THE DIAGRAM ATTACHED HEREIN REFLECTING MY PARKING AND ADDITIONAL ACCESS POINT NEEDED

THANK YOU FOR YOUR CONSIDERATION

(Per Texas Transportation Code, §201.811(a)(5)): check each of the following boxes that apply to you:
☐ I am employed by TxDOT
☐ I do business with TxDOT
☐ I could benefit monetarily from the project or other item about which I am commenting
The environmental review, consultation, and other actions required by applicable Federal environmental laws for this

project are being, or have been, carried-out by TxDOT pursuant to 23 U.S.C. 327 and a Memorandum of Understanding dated December 16, 2014, and executed by FHWA and TxDOT.

ADDR

NAME:



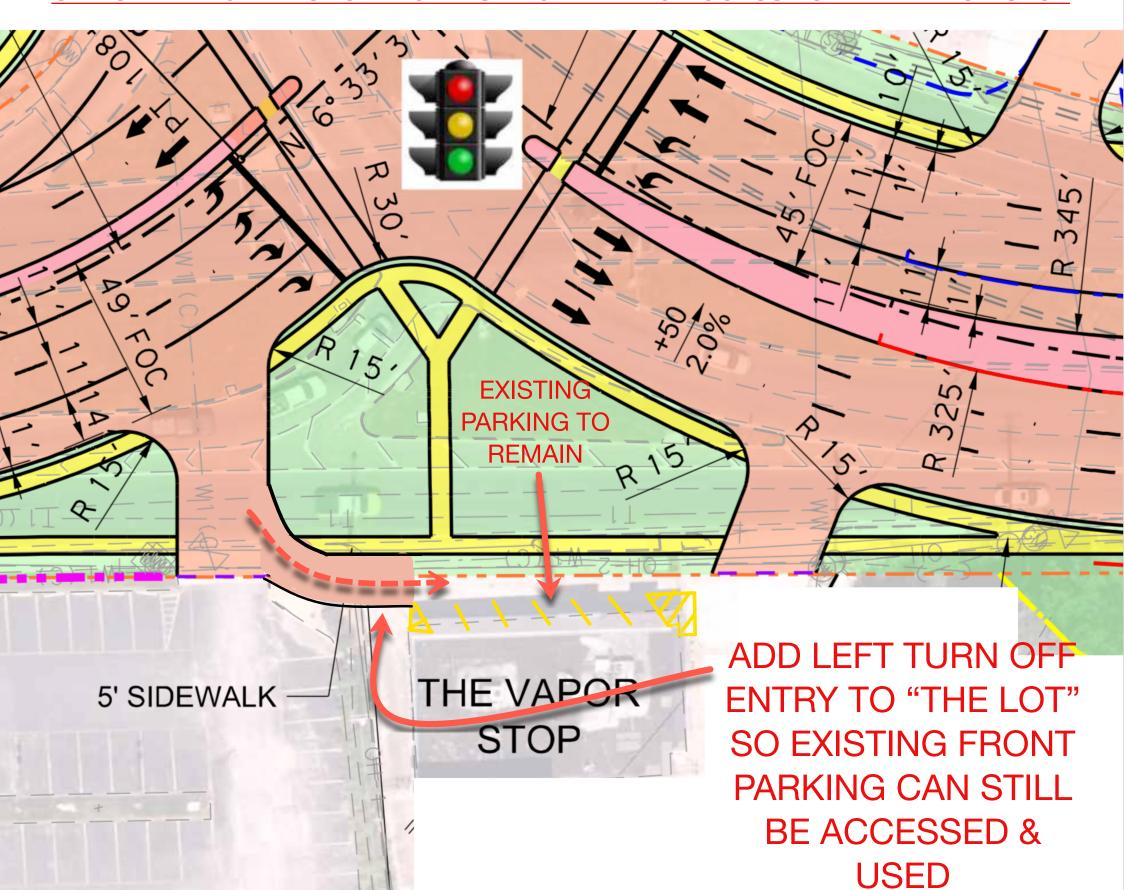




CREATERANTS ON EITHER SIDE SO REPDESTRANS CAN USE EXISTING EXIDENTIANS BRIDGE TO TRAVERS THE INTERSECTION



### OPTION 2 DIAGRAM SHOWING EXISTING PARKING ACCESS FOR THE VAPOR STOP



From: Lani Marshall <Lani.Marshall@txdot.gov>
Sent: Saturday, November 24, 2018 10:12 PM

To: JT Fisher

**Cc:** Christine Polito; Michelle Raglon; Joshua Geyer

**Subject:** RE: HSMNA Support for Garland/Gaston/Grand Improvements

Mr. Fisher,

Thank you for taking the time and providing us with your comment. Please note that it will be included in the official project documentation.

Sincerely,

Lani Marshall



Lani Marshall, P.E., LEED AP Project Delivery Office/Schematics Development Supervisor (214)319-6585 (Direct)

From: JT Fisher

Sent: Tuesday, November 20, 2018 4:09 PM

To: Lani Marshall

Subject: HSMNA Support for Garland/Gaston/Grand Improvements

This email originated from outside of the organization. Do not click links or open attachments unless you recognize the sender and know the content is safe.

### Dear TxDOT,

My name is Jeff Fisher and I am a local resident potentially impacted by the decisions made relating to the proposed changes at the Garland/Gaston/Grand ("3G") intersection. We would like to inform you of our support for the improvement to the 3G intersection. We believe that "Option 2" is the appropriate means to do so.

- "Option 2" was selected by residents who took the time to go to the public input meetings beginning back in 2016
  - o 70% of the public input chose some version of the "Reverse-T" intersection

- o 25% voted for Option 1
- Option 1 would increase the wait time at 3G by 3-4x over Option 2
  - This will result in people cutting down side streets and overfilling neighborhood streets that were not intended to support the level of traffic
- 70% of the morning traffic currently takes Gaston from Garland
  - TxDOT has studied Option 1 and Option 2 and does not anticipate any additional traffic being driven onto Gaston from Garland as a result of Option 2 versus Option 1

### We support the decision that has been made by the public and TxDOT through the public input process, which is "Option 2".

Please do not delay this much needed enhancement to the 3G intersection any further and continue the process that was selected by local residents during the public input meetings.

Thank you,

Jeff Fisher

Begin forwarded message:

From: "Hollywood/Santa Monica Neighborhood Association"

<HSMNA@wildapricot.org>

**Subject: HSMNA Support for Garland/Gaston/Grand Improvements** 

**Date:** November 19, 2018 at 6:00:03 PM CST **To:** "Jeff Fisher" <jt347437@gmail.com>

Reply-To: "INFO" <info@hsmna.org>



Dear Hollywood Heights/Santa Monica Neighbor:

By now you are likely aware that TxDOT plans to make much needed safety improvements to the intersection of Garland, Gaston, and Grand (also known as "3G"). The selected design, known as Option 2, has been endorsed by the HSMNA board, as well as State Rep Eric Johnson, City Councilman Mark Clayton, Phillip Kingston, Greater East Dallas Chamber of Commerce, Forest Hills Neighborhood Association and Greater Casa View Alliance, among others.

Unfortunately, there is a group of individuals (Lakewood Citizens for Responsible Traffic) who are using their money and influence to aggressively campaign against Option 2. They are demanding a new plan that diverts traffic from Gaston Road directly into OUR neighborhood via Garland Road/East Grand Avenue.

We ask that you tell TxDOT to proceed with the 3G intersection safety improvements they have designed from input received at public meetings, and that you are in support of Option 2.

All comments must be received by **Wednesday, November 28th**. Attached you will find a comment form that we ask you to fill out and mail to TxDOT (4777 E U.S. 80 Frontage Rd, Mesquite, TX 75150). Alternatively, you can email your support of Option 2 directly to Lani Marshall at <u>Lani.Marshall@txdot.gov</u>.

Sincerely,

Hollywood Heights/Santa Monica Neighborhood Association Board of Directors

3G Letter of Support Option 2.docx

### **Unsubscribe**

.....

A Texas Department of Transportation (TxDOT) message



From: Lani Marshall < Lani.Marshall@txdot.gov>
Sent: Saturday, November 24, 2018 10:26 PM

**To:** Jeffry and Amanda Andresen

Cc: Joshua Geyer; Michelle Raglon; Christine Polito

**Subject:** RE: Grand Garland intersection

Mr. Andresen,

Thank you for taking the time and providing us with your comment. Please note that it will be included in the official project documentation.

Sincerely,

Lani Marshall



Lani Marshall, P.E., LEED AP Project Delivery Office/Schematics Development Supervisor (214)319-6585 (Direct)

From: Jeffry and Amanda Andresen

Sent: Tuesday, November 20, 2018 12:17 PM

To: Lani Marshall

Subject: Grand Garland intersection

This email originated from outside of the organization. Do not click links or open attachments unless you recognize the sender and know the content is safe.

Dear TxDOT,

My name is \_\_Jeffry J Andresen\_\_\_\_\_ and I am a local resident impacted by the decisions made relating to the Gaston/Garland/Grand intersection. I am writing you today to let you know my opinion on the proposed changes at the Garland/Gaston/Grand ("3G") intersection. We would like to inform you of our support of the process (and subsequent result) surrounding the improvement to the 3G intersection. We believe that the public input process was fair, transparent, and that the result ("Option 2") is representative of the feedback provided by the public from those meetings. We further understand the following:

• There were 4 public input meetings dating back to May 2016

- o These meetings were advertised through direct mail campaigns to nearby residents, posted on social media, neighborhood association pages, and covered by the Lakewood Advocate
- o We feel that adequate notice/coverage was provided by the various groups involved
- "Option 2" was selected by residents who took the time to go to the public input meetings beginning back in 2016
  - o 70% (14 of 20) of the tables chose some version of the "Reverse-T" intersection (8 tables chose Option 2, 3 tables chose Option 4, and 3 tables chose Option 5)
  - o 25% (5 of 20) of the tables voted for Option 1
  - o "Option 1" was among the 5 options presented the first time, but was not selected
- Option 1 would increase the wait time at 3G by 3-4x over Option 2
  - o This will result in people cutting down side streets and overfilling neighborhood streets that were not intended to support the level of traffic
- 70% of the morning traffic currently takes Gaston from Garland
  - o TxDOT has studied Option 1 and Option 2 and does not anticipate any additional traffic being driven onto Gaston from Garland as a result of Option 2 versus Option 1

We support the decision that has been made by the public and TxDOT through the public input process, which is "Option 2".

Please do not delay this much needed enhancement to the 3G intersection any further and continue the process that was selected by local residents during the public input meetings.

Thank you,		
Jeffry J. Andresen		

From: Lani Marshall <Lani.Marshall@txdot.gov>
Sent: Saturday, November 24, 2018 10:43 PM

To: JS

**Cc:** Christine Polito; Michelle Raglon; Joshua Geyer

**Subject:** RE: Support Option 2.

Mr. Spencer,

Thank you for taking the time and providing us with your comment. Please note that it will be included in the official project documentation.

Sincerely,

Lani Marshall



Lani Marshall, P.E., LEED AP Project Delivery Office/Schematics Development Supervisor (214)319-6585 (Direct)

From: JS

Sent: Monday, November 19, 2018 6:36 PM

To: Lani Marshall

Subject: Support Option 2.

This email originated from outside of the organization. Do not click links or open attachments unless you recognize the sender and know the content is safe.

### Gaston/Garland/Grand Intersection; Option #2

Dear TxDOT,

My name is John Spencer and I am a local resident impacted by the decisions made relating to the Gaston/Garland/Grand intersection. I am writing you today to let you know my opinion on the proposed changes at the Garland/Gaston/Grand ("3G") intersection. We would like to inform you of our support of the process (and subsequent result) surrounding the improvement to the 3G intersection. We believe that the public

input process was fair, transparent, and that the result ("Option 2") is representative of the feedback provided by the public from those meetings. We further understand the following:

### • There were 4 public input meetings dating back to May 2016

o These meetings were advertised through direct mail campaigns to nearby residents, posted on social media, neighborhood association pages, and covered by the Lakewood Advocate

o We feel that adequate notice/coverage was provided by the various groups involved

### • "Option 2" was selected by residents who took the time to go to the public input meetings beginning back in 2016

o 70% (14 of 20) of the tables chose some version of the "Reverse-T" intersection (8 tables chose Option 2, 3 tables chose Option 4, and 3 tables chose Option 5)

- o 25% (5 of 20) of the tables voted for Option 1
- o "Option 1" was among the 5 options presented the first time, but was not selected

### • Option 1 would increase the wait time at 3G by 3-4x over Option 2

o This will result in people cutting down side streets and overfilling neighborhood streets that were not intended to support the level of traffic

### • 70% of the morning traffic currently takes Gaston from Garland

o TxDOT has studied Option 1 and Option 2 and does not anticipate any additional traffic being driven onto Gaston from Garland as a result of Option 2 versus Option 1

We support the decision that has been made by the public and TxDOT through the public input process, which is "Option 2".

Please do not delay this much needed enhancement to the 3G intersection any further and continue the process that was selected by local residents during the public input meetings.

Thank you,

### John Spencer

Email to TxDOT: Lani.Marshall@txdot.gov

.....

A Texas Department of Transportation (TxDOT) message



From: Lani Marshall <Lani.Marshall@txdot.gov>
Sent: Saturday, November 24, 2018 9:52 PM

To: Judy Babinski

**Cc:** Christine Polito; Michelle Raglon; Joshua Geyer

Subject: RE: Garland/East Grand/Gaston Intersection - Proposed Changes

Ms. Babinski.

Thank you for taking the time and providing us with your comment. Please note that it will be included in the official project documentation.

Sincerely,

Lani Marshall



Lani Marshall, P.E., LEED AP Project Delivery Office/Schematics Development Supervisor (214)319-6585 (Direct)

From: Judy Babinski

Sent: Saturday, November 24, 2018 5:31 PM

To: Lani Marshall

Subject: Garland/East Grand/Gaston Intersection - Proposed Changes

This email originated from outside of the organization. Do not click links or open attachments unless you recognize the sender and know the content is safe.

Re: P.E. CSJ 0009-02-067, SH78

I am a 20 year resident and taxpayer in the Hollywood Heights Santa Monica Neighborhood (HSMN) of East Dallas. I do not support Option 2 of the proposed Garland/East Grand/Gaston interchange, i.e. the 3G interchange. Option 2 tries to solve the intersection issues by directing traffic from a currently underutilized infrastructure, i.e. East Grand, onto currently overused infrastructure, i.e. Gaston Rd. Gaston Rd. is a neighborhood collector street that was designed for 15K cars/day maximum. It currently carries 18K cars per day, and Option 2 would increase that number to 29K cars per day. Eventually, Option 2 will result in a call to widen Gaston Rd., again at the taxpayer's cost while the underutilized infrastructure, East Grand, will continue to be underutilized.

Furthermore, Option 2 does not address one of the more dangerous issues with the current interchange, i.e. the blind curve from southbound Garland Road onto Gaston. The current set up of this curve does not facilitate the ability of drivers turning onto Gaston to see the drivers slowing down or stopping to make a right turn into the Arboretum Shopping Center, specifically trying to access Starbucks or Cane's.

The HSMNA Board is actively campaigning for Option 2. However, not everyone in the Hollywood Santa Monica neighborhood supports Option 2. Furthermore, the HSMNA Board has taken its position without soliciting any input from the members of the Hollywood Santa Monica neighborhood.

I have read various emails, Next Door postings, etc. by the different neighborhoods groups. And frankly, there is a lot conflicting information being put out by the different neighborhood groups. I see each neighborhood group looking at if from their own perspective which is to be

expected. But all of the groups are making statements that do not appear to be supported by factual analysis, but rather are based on a "Not In My Backyard" emotional appeal. Examples are statements such as more traffic will flow thru HSMNA with drivers on Grand trying to get back to Gaston or more traffic will be diverted to side streets off of Gaston with drivers trying to get back to Grand.

Which ever plan is eventually implemented will have a big impact on all of the neighborhoods bordering East Grand, Garland, and Gaston. I feel that it is important to make the effort to come up with a plan that will benefit East Dallas as a whole, not just specific neighborhoods. With the right analysis this can be a win-win situation for all the surrounding neighborhoods. To this end I would like to see the compromise plan submitted by Philip Kingston and Mark Clayton considered as a viable option to either Option 1 or Option 2. It's a given that there is growth to the north off of Garland Road. We may not like it, but it is a given. And this growth will flow through our East Dallas neighborhoods. The important thing to me as a city, county & state taxpayer and a 20 year resident of East Dallas is to wisely utilize existing infrastructure to solve/mitigate the problems with the Garland/East Grand/Gaston interchange and to not unnecessarily burden any one particular neighborhood.

Thank you for your consideration,

Judy Babinski

\_\_\_\_\_

A Texas Department of Transportation (TxDOT) message



From: Lani Marshall < Lani.Marshall@txdot.gov>
Sent: Saturday, November 24, 2018 10:40 PM

To: Keith Callahan

**Cc:** Michelle Raglon; Christine Polito; Joshua Geyer

**Subject:** RE: Support of Option 2 at the Gaston/Garland/Grand intersection in East Dallas

### Mr. Callahan,

Thank you for taking the time and providing us with your comment. Please note that it will be included in the official project documentation.

Sincerely,

Lani Marshall



Lani Marshall, P.E., LEED AP Project Delivery Office/Schematics Development Supervisor (214)319-6585 (Direct)

From: Keith Callahan

Sent: Monday, November 19, 2018 9:48 PM

To: Lani Marshall

Subject: Support of Option 2 at the Gaston/Garland/Grand intersection in East Dallas

This email originated from outside of the organization. Do not click links or open attachments unless you recognize the sender and know the content is safe.

I have lived in the Hollywood/Santa Monica neighborhood for 22 years and fully support Option 2 as a viable revamp of this intersection.

Thanks!

**Keith Callahan** 

From: Lani Marshall < Lani.Marshall@txdot.gov>
Sent: Saturday, November 24, 2018 10:27 PM

To: Kyle Miller

**Cc:** Christine Polito; Michelle Raglon; Joshua Geyer

**Subject:** RE: Gaston/Garland/Grand Intersection - Support of Option #2

Mr. Miller,

Thank you for taking the time and providing us with your comment. Please note that it will be included in the official project documentation.

Sincerely,

Lani Marshall



Lani Marshall, P.E., LEED AP
Project Delivery Office/Schematics Development Supervisor
(214)319-6585 (Direct)

From: Kyle Miller

Sent: Tuesday, November 20, 2018 11:48 AM

To: Lani Marshall

Subject: Gaston/Garland/Grand Intersection - Support of Option #2

This email originated from outside of the organization. Do not click links or open attachments unless you recognize the sender and know the content is safe.

### Dear TxDOT,

My name is Kyle Miller and I am a local resident impacted by the decisions made relating to the Gaston/Garland/Grand intersection. I am writing you today to let you know my opinion on the proposed changes at the Garland/Gaston/Grand ("3G") intersection. We would like to inform you of our support of the process (and subsequent result) surrounding the improvement to the 3G intersection. We believe that the public input process was fair, transparent, and that the result ("Option 2") is representative of the feedback provided by the public from those meetings. We further understand the following:

- There were 4 public input meetings dating back to May 2016
  - o These meetings were advertised through direct mail campaigns to nearby residents, posted on social media, neighborhood association pages, and covered by the Lakewood Advocate
  - We feel that adequate notice/coverage was provided by the various groups involved
- "Option 2" was selected by residents who took the time to go to the public input meetings beginning back in 2016

- o 70% (14 of 20) of the tables chose some version of the "Reverse-T" intersection (8 tables chose Option 2, 3 tables chose Option 4, and 3 tables chose Option 5)
- o 25% (5 of 20) of the tables voted for Option 1
- o "Option 1" was among the 5 options presented the first time, but was not selected

### Option 1 would increase the wait time at 3G by 3-4x over Option 2

o This will result in people cutting down side streets and overfilling neighborhood streets that were not intended to support the level of traffic

### 70% of the morning traffic currently takes Gaston from Garland

TxDOT has studied Option 1 and Option 2 and does not anticipate any additional traffic being driven onto
 Gaston from Garland as a result of Option 2 versus Option 1

### We support the decision that has been made by the public and TxDOT through the public input process, which is "Option 2".

Please do not delay this much needed enhancement to the 3G intersection any further and continue the process that was selected by local residents during the public input meetings.

Т	hank	vou	so	much	for	vour	time.

All the Best,

A Texas Department of Transportation (TxDOT) message

#EndTheStreakTX

From: Lani Marshall <Lani.Marshall@txdot.gov>
Sent: Saturday, November 24, 2018 10:22 PM

To: Kathleen Mcginnis

**Cc:** Michelle Raglon; Christine Polito; Joshua Geyer **Subject:** RE: 3G Intersection in favor of Option #2

Mr. & Mrs. McGinnis,

Thank you for taking the time and providing us with your comment. Please note that it will be included in the official project documentation.

Sincerely,

Lani Marshall



Lani Marshall, P.E., LEED AP Project Delivery Office/Schematics Development Supervisor (214)319-6585 (Direct)

From: Kathleen Mcginnis

Sent: Tuesday, November 20, 2018 1:51 PM

To: Lani Marshall

Subject: 3G Intersection in favor of Option #2

This email originated from outside of the organization. Do not click links or open attachments unless you recognize the sender and know the content is safe.

Please see two attachments. Thank you.

Sent from my

ear TxDOT.

My name is TEXYL MCGIAMDand I am a local resident impacted by the decisions made relating to the caston/Garland/Gamel intersection. I am writing you today to let you know my opinion on the proposed changes at the Cashard/Gaston/Grand ("36") intersection. We would like to inform you of our support of the process (and subsequent result) surrounding the improvement to the 3G intersection. We believe that the public input process was fair, transparent, and that the result ("Option 2") is representative of the feedback provided by the public from those meetings. We further understand the following:

### There were 4 public input meetings dating back to May 2016

- These meetings were advertised through direct mail compasions to nearby residents, posted on social media, neighborhood association pages, and covered by the Lakewood Advacate
- We feel that adequate notice/coverage was provided by the various groups involved

### "Option 2" was selected by residents who took the time to go to the public input meetings beginning back in 2016

- 70% (14 of 20) of the tubles chose some version of the "Reverse-T" intersection (8 tubles chose Option 2, 3 tubles chose Option 4, and 3 tubles chose Option 5)
- 25% (5 of 20) of the tables voted for Option 1
- "Option 1" was among the 5 options presented the first time, but was not selected

## Option I would increase the wait time at 3G by 3-4x over Option 2

 This will result in people cutting down side streets and overfilling neighborhood streets that were not intended to support the level of traffic.

### . 70% of the morning traffic currently takes Gaston from Garland

 TADOT has studied Option 1 and Option 2 and does not anticipate any additional traffic being driven onto Gaston from Garfand as a result of Option 2 versus Option 1

# We support the decision that has been made by the public and TxDOT through the public input process, which is "Option 2".

Please do not delay this much needed enhancement to the 3G intersection any further and continue the process that was selected by local residents during the public input meetings.

Thank you,

mail to TXDOT: Lani Marchall@badot.g.

Mail to TxDOT: TxDOT Dallas District Office - 4777 East Highway 80, Mesquite, Texas 75150

you of our support of the process (and subsequent result) surrounding the improvement to the 3G intersection. We believe that the public input process was fair, transparent, and that the result ("Option relating to the Gaston/Garland/Grand intersection. I am writing you today to let you know my opinion on the proposed changes at the Garland/Gaston/Grand ("3G") intersection. We would like to inform 2") is representative of the feedback provided by the public from those meetings. We further My name is Kath Len Main and I am a local resident impacted by the decisions made understand the following:

- There were 4 public input meetings dating back to May 2016
- These meetings were advertised through direct mail compaigns to nearby residents, posted on social media, neighborhood association pages, and covered by the Lakewood Advocate
- We feel that adequate notice/coverage was provided by the various groups involved
- "Option 2" was selected by residents who took the time to go to the public input meetings beginning back in 2016
- 70% (14 of 20) of the tables chose some version of the "Reverse-T" intersection (B tables chose Option 2, 3 tables chose Option 4, and 3 tables chose Option 5)
- 25% (5 of 20) of the tables voted for Option 1
- "Option 1" was among the 5 options presented the first time, but was not selected
- Option 1 would increase the wait time at 3G by 3-4x over Option 2
- This will result in people cutting down side streets and overfilling neighborhood streets that were not intended to support the level of traffic
- 70% of the morning traffic currently takes Gaston from Garland
- TXDOT has studied Option 1 and Option 2 and does not anticipate any additional traffic being driven onto Gaston from Garland as a result of Option 2 versus Option 1

We support the decision that has been made by the public and TxDOT through the public input process, which is "Option 2". Please do not delay this much needed enhancement to the 3G intersection any further and continue the process that was selected by local residents during the public input meetings

Thank you,

Email to TxDOT: Law!.Marshall@txdot.gov

Mail to TxDOT; TxDOT Dallas District Office - 4777 East Highway 80, Mesquite, Texas 75150

A Texas Department of Transportation (TxDOT) message

#EndTheStreakTX

From: Lani Marshall < Lani.Marshall@txdot.gov>
Sent: Saturday, November 24, 2018 10:33 PM

**To:** Phillip Stauble

**Cc:** Michelle Raglon; Christine Polito; Joshua Geyer

Subject:RE: Option 2 Letter of SupportAttachments:3G\_Letter\_of\_Support Option 2.docx

Mr. Stauble,

It appears that I should of checked all my e-mails prior sending you in regards to unable to read .PAGE formats. Thank you for taking the time and providing us with your comment. Please note that it will be included in the official project documentation.

Sincerely,

Lani Marshall



Lani Marshall, P.E., LEED AP Project Delivery Office/Schematics Development Supervisor (214)319-6585 (Direct)

From: Phillip Stauble

Sent: Tuesday, November 20, 2018 10:02 AM

To: Lani Marshall

Subject: Option 2 Letter of Support

A Texas Department of Transportation (TxDOT) message

#EndTheStreakTX

From: Lani Marshall < Lani.Marshall@txdot.gov>
Sent: Saturday, November 24, 2018 10:33 PM

**To:** Phillip Stauble

**Cc:** Christine Polito; Michelle Raglon; Joshua Geyer

**Subject:** RE: Support for Option 2 **Attachments:** Support for Option 2

Mr. Stauble,

Thank you for taking the time and providing us with your comment, however, please note that I wasn't able to open the attachment. Could you please provide us with physical comment or try another format?

Sincerely,

Lani Marshall

Lani Marshall, P.E., LEED AP Project Delivery Office/Schematics Development Supervisor TxDOT 4777 US 80, Mesquite, Texas (214)319-6585 (Direct)

----Original Message-----

From: Phillip Stauble

Sent: Tuesday, November 20, 2018 10:11 AM

To: Lani Marshall

Subject: Support for Option 2

This email originated from outside of the organization. Do not click links or open attachments unless you recognize the sender and know the content is safe.

[A Texas Department of Transportation (TxDOT) message]<a href="https://urldefense.proofpoint.com/v2/url?u=https-34\_\_www.txdot.gov\_inside-2Dtxdot\_media-2Dcenter\_featured.html&d=DwIFAg&c=euGZstcaTDllvimEN8b7jXrwqOf-v5A\_CdpgnVfiiMM&r=b0-">https://urldefense.proofpoint.com/v2/url?u=https-34\_\_www.txdot.gov\_inside-2Dtxdot\_media-2Dcenter\_featured.html&d=DwIFAg&c=euGZstcaTDllvimEN8b7jXrwqOf-v5A\_CdpgnVfiiMM&r=b0-">https://urldefense.proofpoint.com/v2/url?u=https-34\_\_www.txdot.gov\_inside-2Dtxdot\_media-2Dcenter\_featured.html&d=DwIFAg&c=euGZstcaTDllvimEN8b7jXrwqOf-v5A\_CdpgnVfiiMM&r=b0-">https://urldefense.proofpoint.com/v2/url?u=https-34\_\_www.txdot.gov\_inside-2Dtxdot\_media-2Dcenter\_featured.html&d=DwIFAg&c=euGZstcaTDllvimEN8b7jXrwqOf-v5A\_CdpgnVfiiMM&r=b0-">https://urldefense.proofpoint.com/v2/url?u=h

Wwo3M8yvw1djstz2Wtg&m=IpDbyGNZES3NrPrD0r8C68zRuVkeHUmwkcXn42MZqK8&s=MYzfrKA58XFfEGKBC7fELmtk1jzls3QAgymWdrwV3Z4&e=>

Dear TxDOT,
My name is and I am a local resident impacted by the decisions made relating to the Gaston/Garland/Grand intersection. I am writing you today to let you know my opinion on the proposed changes at the Garland/Gaston/Grand ("3G") intersection. We would like to inform you of our support of the process (and subsequent result) surrounding the improvement to the 3G intersection. We believe that the public input process was fair, transparent, and that the result ("Option 2") is representative of the feedback provided by the public from those meetings. We furthe understand the following:
There were 4 public input meetings dating back to May 2016
<ul> <li>These meetings were advertised through direct mail campaigns to nearby residents, posted on social media, neighborhood association pages, and covered by the Lakewood Advocate</li> </ul>
<ul> <li>We feel that adequate notice/coverage was provided by the various groups involved</li> </ul>
<ul> <li>"Option 2" was selected by residents who took the time to go to the public input meetings beginning back in 2016</li> </ul>
<ul> <li>70% (14 of 20) of the tables chose some version of the "Reverse-T" intersection (8 tables chose Option 2, 3 tables chose Option 4, and 3 tables chose Option 5)</li> </ul>
o 25% (5 of 20) of the tables voted for Option 1
o "Option 1" was among the 5 options presented the first time, but was not selected
<ul> <li>Option 1 would increase the wait time at 3G by 3-4x over Option 2</li> </ul>
<ul> <li>This will result in people cutting down side streets and overfilling neighborhood streets that were not intended to support the level of traffic</li> </ul>
70% of the morning traffic currently takes Gaston from Garland
<ul> <li>TxDOT has studied Option 1 and Option 2 and does not anticipate any additional traffic being driven onto Gaston from Garland as a result of Option 2 versus Option 1</li> </ul>
We support the decision that has been made by the public and TxDOT through the public input process, which is "Option 2".
Please do not delay this much needed enhancement to the 3G intersection any further and continue the process that was selected by local residents during the public input meetings.
Thank you,

Email to TxDOT: Lani.Marshall@txdot.gov

Mail to TxDOT: TxDOT Dallas District Office - 4777 East Highway 80, Mesquite, Texas 75150

From: Lani Marshall <Lani.Marshall@txdot.gov>
Sent: Saturday, November 24, 2018 10:01 PM

To: Randy Reed

**Cc:** Christine Polito; Michelle Raglon; Joshua Geyer

Subject:RE: Support for Option 2Attachments:Scan\_0156.pdf; Scan\_0157.pdf

Mr. & Mrs. Reed,

Thank you for taking the time and providing us with your comment. Please note that it will be included in the official project documentation.

Sincerely,

Lani Marshall



Lani Marshall, P.E., LEED AP Project Delivery Office/Schematics Development Supervisor (214)319-6585 (Direct)

From: Randy Reed

Sent: Friday, November 23, 2018 12:40 PM

To: Lani Marshall

Subject: Support for Option 2

This email originated from outside of the organization. Do not click links or open attachments unless you recognize the sender and know the content is safe.

Hi Lani,

My wife and I live in Forest Hills and attended the public hearing Nov 13<sup>th</sup> at the arboretum. We support the Option 2 selected by TX Dot and are hopeful that

This preferred option will be confirmed. It was clear to us from the hearing that most of those attending agree and want this solution approved.

Best Regards,

Randy & Linda Reed

- · There were 4 public input meetings dating back to May 2016
  - These meetings were advertised through direct mail campaigns to nearby residents, posted on social media, neighborhood association pages, and covered by the Lakewood Advocate
  - We feel that adequate notice/coverage was provided by the various groups involved
- "Option 2" was selected by residents who took the time to go to the public input meetings beginning back in 2016
  - o 70% (14 of 20) of the tables chose some version of the "Reverse-T" intersection (8 tables chose Option 2, 3 tables chose Option 4, and 3 tables chose Option 5)
  - 。 25% (5 of 20) of the tables voted for Option 1
  - o "Option 1" was among the 5 options presented the first time, but was not selected
- Option 1 would increase the wait time at 3G by 3-4x over Option 2
  - This will result in people cutting down side streets and overfilling neighborhood streets that were not intended to support the level of traffic
- 70% of the morning traffic currently takes Gaston from Garland
  - TxDOT has studied Option 1 and Option 2 and does not anticipate any additional traffic being driven onto Gaston from Garland as a result of Option 2 versus Option 1

We support the decision that has been made by the public and TxDOT through the public input process, which is "Option 2".

Please do not delay this much needed enhancement to the 3G intersection any further and continue the process that was

selected by local residents during the public input meetings.

Thank you,

Email to TxDOT: Lani.Marshall@txdot.gov

Mail to TxDOT: TxDOT Dallas District Office - 4777 East

Highway 80, Mesquite, Texas 75150

- There were 4 public input meetings dating back to May 2016
  - o These meetings were advertised through direct mail campaigns to nearby residents, posted on social media, neighborhood association pages, and covered by the Lakewood Advocate
  - We feel that adequate notice/coverage was provided by the various groups involved
- "Option 2" was selected by residents who took the time to go to the public input meetings beginning back in 2016
  - o 70% (14 of 20) of the tables chose some version of the "Reverse-T" intersection (8 tables chose Option 2, 3 tables chose Option 4, and 3 tables chose Option 5)
  - 。 25% (5 of 20) of the tables voted for Option 1
  - "Option 1" was among the 5 options presented the first time, but was not selected
- Option 1 would increase the wait time at 3G by 3-4x over Option 2
  - This will result in people cutting down side streets and overfilling neighborhood streets that were not intended to support the level of traffic
- 70% of the morning traffic currently takes Gaston from Garland
  - TxDOT has studied Option 1 and Option 2 and does not anticipate any additional traffic being driven onto Gaston from Garland as a result of Option 2 versus Option 1

We support the decision that has been made by the public and TxDOT through the public input process, which is "Option 2".

Please do not delay this much needed enhancement to the 3G intersection any further and continue the process that was

selected by local residents during the public input meetings.

Thank you,

Email to TxDOT: Lani.Marshall@txdot.gov

Mail to TxDOT: TxDOT Dallas District Office - 4777 East

Highway 80, Mesquite, Texas 75150

From: Lani Marshall <Lani.Marshall@txdot.gov>
Sent: Saturday, November 24, 2018 10:47 PM

To: Ed Zahra

Cc: Kathryn Zahra; Michelle Raglon; Christine Polito; Joshua Geyer

**Subject:** RE: Individual Support for Option 2 - 3G/Garland Road, Gaston Road, East Grand

Intersection

Attachments: 3G\_Letter\_of\_Support\_(Individual)EZ.docx; 3G\_Letter\_of\_Support\_(Individual)KZ.docx

Mr. & Mrs. Zahra,

Thank you for taking the time and providing us with your comments. Please note that it will be included in the official project documentation.

Sincerely,

Lani Marshall



Lani Marshall, P.E., LEED AP Project Delivery Office/Schematics Development Supervisor (214)319-6585 (Direct)

From: Ed Zahra

Sent: Monday, November 19, 2018 4:36 PM

To: Lani Marshall

Cc: Ed Zahra; Kathryn Zahra

Subject: Individual Support for Option 2 - 3G/Garland Road, Gaston Road, East Grand Intersection

This email originated from outside of the organization. Do not click links or open attachments unless you recognize the sender and know the content is safe.

Dear Lani Marshall,

Attached are our individual support letters for TxDOT Option 2 safety improvements at the (3G) Gaston Road/Garland Road/East Grand Avenue intersection..

Thank you,

Ed Zahra November 19, 2018





A Texas Department of Transportation (TxDOT) message

### ${\it \#EndTheStreakTX}$

Dear TxDOT,
My name is _Ed Zahra and I am a local resident impacted by the decisions made relating to the Gaston/Garland/Grand intersection. I am writing you today to let you know my opinion on the proposed changes at the Garland/Gaston/Grand ("3G") intersection. We would like to inform you of our support of the process (and subsequent result) surrounding the improvement to the 3G intersection. We believe that the public input process was fair, transparent, and that the resul ("Option 2") is representative of the feedback provided by the public from those meetings. We furthe understand the following:
There were 4 public input meetings dating back to May 2016
<ul> <li>These meetings were advertised through direct mail campaigns to nearby residents, posted on social media, neighborhood association pages, and covered by the Lakewood Advocate</li> </ul>
<ul> <li>We feel that adequate notice/coverage was provided by the various groups involved</li> </ul>
<ul> <li>"Option 2" was selected by residents who took the time to go to the public input meetings beginning back in 2016</li> </ul>
<ul> <li>70% (14 of 20) of the tables chose some version of the "Reverse-T" intersection (8 tables chose Option 2, 3 tables chose Option 4, and 3 tables chose Option 5)</li> </ul>
o 25% (5 of 20) of the tables voted for Option 1
<ul> <li>"Option 1" was among the 5 options presented the first time, but was not selected</li> </ul>
<ul> <li>Option 1 would increase the wait time at 3G by 3-4x over Option 2</li> </ul>
<ul> <li>This will result in people cutting down side streets and overfilling neighborhood streets that were not intended to support the level of traffic</li> </ul>
70% of the morning traffic currently takes Gaston from Garland
<ul> <li>TxDOT has studied Option 1 and Option 2 and does not anticipate any additional traffic being driven onto Gaston from Garland as a result of Option 2 versus Option 1</li> </ul>
We support the decision that has been made by the public and TxDOT through the public input process, which is "Option 2".
Please do not delay this much needed enhancement to the 3G intersection any further and continue the process that was selected by local residents during the public input meetings.
Thank you,

**Email to TxDOT:** <u>Lani.Marshall@txdot.gov</u>

\_Ed Zahra\_\_\_\_\_

Mail to TxDOT: TxDOT Dallas District Office - 4777 East Highway 80, Mesquite, Texas 75150

Dear TxDOT,
My name is _Kathy Zahra and I am a local resident impacted by the decisions made relating to the Gaston/Garland/Grand intersection. I am writing you today to let you know my opinion on the proposed changes at the Garland/Gaston/Grand ("3G") intersection. We would like to inform you of our support of the process (and subsequent result) surrounding the improvement to the 3G intersection. We believe that the public input process was fair, transparent, and that the result ("Option 2") is representative of the feedback provided by the public from those meetings. We furthe understand the following:
There were 4 public input meetings dating back to May 2016
<ul> <li>These meetings were advertised through direct mail campaigns to nearby residents, posted on social media, neighborhood association pages, and covered by the Lakewood Advocate</li> </ul>
<ul> <li>We feel that adequate notice/coverage was provided by the various groups involved</li> </ul>
<ul> <li>"Option 2" was selected by residents who took the time to go to the public input meetings beginning back in 2016</li> </ul>
<ul> <li>70% (14 of 20) of the tables chose some version of the "Reverse-T" intersection (8 tables chose Option 2, 3 tables chose Option 4, and 3 tables chose Option 5)</li> </ul>
o 25% (5 of 20) of the tables voted for Option 1
<ul> <li>"Option 1" was among the 5 options presented the first time, but was not selected</li> </ul>
<ul> <li>Option 1 would increase the wait time at 3G by 3-4x over Option 2</li> </ul>
<ul> <li>This will result in people cutting down side streets and overfilling neighborhood streets that were not intended to support the level of traffic</li> </ul>
70% of the morning traffic currently takes Gaston from Garland
<ul> <li>TxDOT has studied Option 1 and Option 2 and does not anticipate any additional traffic being driven onto Gaston from Garland as a result of Option 2 versus Option 1</li> </ul>
We support the decision that has been made by the public and TxDOT through the public input process, which is "Option 2".
Please do not delay this much needed enhancement to the 3G intersection any further and continue the process that was selected by local residents during the public input meetings.
Thank you,

**Email to TxDOT:** <u>Lani.Marshall@txdot.gov</u>

\_Kathy Zahra\_\_\_\_\_

Mail to TxDOT: TxDOT Dallas District Office - 4777 East Highway 80, Mesquite, Texas 75150

From: Michelle Raglon <Michelle.Raglon@txdot.gov>

Sent: Monday, November 26, 2018 3:53 PM

To: Chris Limpus

**Cc:** Lani Marshall; Joshua Geyer

**Subject:** FW: 3G Intersection: A vote for Option #2

Attachments: Option #2 Ltr.pdf

Chris Limpus, Thank you so much for your participation and interest in this project. I am forwarding your letter to the project team for inclusion in the official public hearing record.

Regards, Michelle

Michelle Raglon
Public Information Officer
PIO Team Lead
TxDOT Dallas District
214-320-4483
214-717-3347

 $https://urldefense.proofpoint.com/v2/url?u=http-3A\_www.txdot.gov\&d=DwlGaQ\&c=euGZstcaTDllvimEN8b7jXrwqOf-v5A\_CdpgnVfiiMM\&r=b0-Wwo3M8yvw1djstz2Wtg\&m=wcKWl-$ 

sft4B3dGmK8XpjnY6zuHFalssccFbElTLnoRw&s=0uSiR3TjnUatwoejZRBrmwx2h0wsTLlLjnwbeoEgrps&e=https://urldefense.proofpoint.com/v2/url?u=http-

Wwo3M8yvw1djstz2Wtg&m=wcKWI-

 $sft 4B3dGmK8XpjnY6zuHFalssccFbElTLnoRw\&s = 3PddiEl270B5KHZfYJkVMOftc5t\_2qPmZ4x3J0is-eA\&e = @TxDOTDallas$ 

----Original Message-----

From: Chris Limpus

Sent: Monday, November 26, 2018 3:40 PM

To: Michelle Raglon

Subject: 3G Intersection: A vote for Option #2

This email originated from outside of the organization. Do not click links or open attachments unless you recognize the sender and know the content is safe.

Ms. Raglon,

Please see the attached.

Kind regards, Chris Limpu

[A Texas Department of Transportation (TxDOT) message]<a href="https://urldefense.proofpoint.com/v2/url?u=https-34">https://urldefense.proofpoint.com/v2/url?u=https-34</a>\_www.txdot.gov\_inside-2Dtxdot\_media-2Dcenter\_featured.html&d=DwIGaQ&c=euGZstcaTDllvimEN8b7jXrwqOf-

 $v5A\_CdpgnVfiiMM\&r=b0-Wwo3M8yvw1djstz2Wtg\&m=wcKWl-sft4B3dGmK8XpjnY6zuHFalssccFbElTLnoRw\&s=NjdWYlxjHg1\_z3uxMA9sup9LhMzBKZ3yG-Z9HCBS4Xc\&e=>$ 

## GASTON/GARLAND/GRAND INTERSECTION; OPTION #2

Dear TxDOT,

My name is Chris Limpus and I am a local homeowner impacted by the decisions made relating to the Gaston/Garland/Grand intersection. I am writing you today to let you know my opinion on the proposed changes at the Garland/Gaston/Grand ("3G") intersection. We would like to inform you of our support of the process (and subsequent result) surrounding the improvement to the 3G intersection. We believe that the public input process was fair, transparent, and that the result ("Option 2") is representative of the feedback provided by the public from those meetings. We further understand the following:

- There were 4 public input meetings dating back to May 2016
  - These meetings were advertised through direct mail campaigns to nearby residents, posted on sociol media, neighborhood association pages, and covered by the Lakewood Advocate
  - We feel that adequate notice/coverage was provided by the various groups involved
- "Option 2" was selected by residents who took the time to go to the public input meetings beginning back in 2016
  - 70% (14 of 20) of the tables chose some version of the "Reverse-T" intersection (8 tables chose Option 2, 3 tables chose Option 4, and 3 tables chose Option 5)
  - o 25% (5 of 20) of the tables voted for Option 1
  - o "Option 1" was among the 5 options presented the first time, but was not selected
- Option 1 would increase the wait time ot 3G by 3-4x over Option 2
  - This will result in people cutting down side streets and overfilling neighborhood streets that were not intended to support the level of traffic
- 70% of the morning traffic currently takes Goston from Garland
  - TxDOT has studied Option 1 and Option 2 and does not anticipate any additional traffic being driven onto Gaston from Garland as a result of Option 2 versus Option 1

We support the decision that has been made by the public and TxDOT through the public input process, which is "Option 2".

Please do not delay this much needed enhancement to the 3G intersection any further and continue the process that was selected by local residents during the public input meetings.

Thank you,

From: Michelle Raglon < Michelle.Raglon@txdot.gov>

Sent: Monday, November 26, 2018 9:38 AM

To:

Cc:Lani Marshall; Joshua GeyerSubject:FW: # G letter of support

**Attachments:** 3G\_Letter\_of\_Support\_(Jeanne Dooley).docx

Ms. Dooley, thank you for your interest and participation. I have forwarded your email to the project team for inclusion in the official public hearing record.

Regards, Michelle

### Michelle Raglon

Public Information Officer PIO Team Lead TxDOT Dallas District 214-320-4483 214-717-3347

www.txdot.gov www.keepitmovingdallas.com @TxDOTDallas

From: Jeanne Dooley

Sent: Sunday, November 25, 2018 9:11 PM

To: Michelle Raglon

Subject: # G letter of support

This email originated from outside of the organization. Do not click links or open attachments unless you recognize the sender and know the content is safe.

A Texas Department of Transportation (TxDOT) message

#EndTheStreakTX

## GASTON/GARLAND/GRAND INTERSECTION; OPTION #2

Dear TxDOT,

My name is Jeanne Dooley and I am a local resident impacted by the decisions made relating to the Gaston/Garland/Grand intersection. I am writing you today to let you know my opinion on the proposed changes at the Garland/Gaston/Grand ("3G") intersection. We would like to inform you of our support of the process (and subsequent result) surrounding the improvement to the 3G intersection. We believe that the public input process was fair, transparent, and that the result ("Option 2") is representative of the feedback provided by the public from those meetings. We further understand the following:

### There were 4 public input meetings dating back to May 2016

- o These meetings were advertised through direct mail campaigns to nearby residents, posted on social media, neighborhood association pages, and covered by the Lakewood Advocate
- o We feel that adequate notice/coverage was provided by the various groups involved

### "Option 2" was selected by residents who took the time to go to the public input meetings beginning back in 2016

- o 70% (14 of 20) of the tables chose some version of the "Reverse-T" intersection (8 tables chose Option 2, 3 tables chose Option 4, and 3 tables chose Option 5)
- o 25% (5 of 20) of the tables voted for Option 1
- "Option 1" was among the 5 options presented the first time, but was not selected

### Option 1 would increase the wait time at 3G by 3-4x over Option 2

o This will result in people cutting down side streets and overfilling neighborhood streets that were not intended to support the level of traffic

### 70% of the morning traffic currently takes Gaston from Garland

 TxDOT has studied Option 1 and Option 2 and does not anticipate any additional traffic being driven onto Gaston from Garland as a result of Option 2 versus Option 1

# We support the decision that has been made by the public and TxDOT through the public input process, which is "Option 2".

Please do not delay this much needed enhancement to the 3G intersection any further and continue the process that was selected by local residents during the public input meetings.

Thank you,

Jeanne Dooley

Email to TxDOT: Lani.Marshall@txdot.gov

Mail to TxDOT: TxDOT Dallas District Office - 4777 East Highway 80, Mesquite, Texas 75150

From: Lani Marshall Annelise Pedersen To:

Cc: Michelle Raglon; Joshua Geyer; Christine Polito

RE: 3G support letter (Spafford) Subject: Date: Tuesday, November 27, 2018 10:07:40 AM Attachments:

3G support letter (Spafford).msg

Ms Pedersen,

Thank you for forwarding Mr Spafford's comment Please note that it will be included in the official project documentation

Sincerely,

Lani Marshall

Lani Marshall, PE, LEED AP Project Delivery Office/Schematics Development Supervisor (214)319-6585 (Direct)

----Original Message-----

From: Annelise Pedersen [

Sent: Monday, November 26, 2018 2:21 PM

To: Lani Marshall

Subject: 3G support letter (Spafford)

This email originated from outside of the organization Do not click links or open attachments unless you recognize the sender and know the content is

 $[A\ Texas\ Department\ of\ Transportation\ (TxDOT)\ message] < https://urldefense\ proofpoint\ com/v2/url?u=https-3A\_www\ txdot\ gov\_inside-proofpoint\ com/v2/url\ u=https-3A\_www\ txdot\ gov\_inside-proofpoint\ com/v2/url$  $2Dtxdot\_media-2Dcenter\_featured \ html\&d=DwIFAg\&c=euGZstcaTDllvimEN8b7jXrwqOf-v5A\_CdpgnVfiiMM\&r=b0-deltared \ html\&d=DwIFAg\&c=euGZstcaTDllvimEN8b7jXrwqOf-v5A\_CdpgnVfiiMM&r=b0-deltared \ html\&d=DwIFAg\&c=euGZstcaTDllvimEN8b7jXrwqOf-v5A\_CdpgnVfiiMM&r=b0-deltared \ html&d=DwIFAg\&c=euGZstcaTDllvimEN8b7jXrwqOf-v5A\_CdpgnVfiiMM&r=b0-deltared \ html&d=DwIFAg\&c=euGZstcaTDllvimEN8$ 

# GASTON/GARLAND/GRAND INTERSECTION; OPTION #2

Dear TxDOT,

My name is \_\_Christopher Spafford\_\_ and I am a local resident impacted by the decisions made relating to the Gaston/Garland/Grand intersection. I am writing you today to let you know my opinion on the proposed changes at the Garland/Gaston/Grand ("3G") intersection. We would like to inform you of our support of the process (and subsequent result) surrounding the improvement to the 3G intersection. We believe that the public input process was fair, transparent, and that the result ("Option 2") is representative of the feedback provided by the public from those meetings. We further understand the following:

- There were 4 public input meetings dating back to May 2016
  - These meetings were advertised through direct mail campaigns to nearby residents, posted on social media, neighborhood association pages, and covered by the Lakewood Advocate
  - We feel that adequate notice/coverage was provided by the various groups involved
- "Option 2" was selected by residents who took the time to go to the public input meetings beginning back in 2016
  - o 70% (14 of 20) of the tables chose some version of the "Reverse-T" intersection (8 tables chose Option 2, 3 tables chose Option 4, and 3 tables chose Option 5)
  - o 25% (5 of 20) of the tables voted for Option 1
  - "Option 1" was among the 5 options presented the first time, but was not selected
- \* Option 1 would increase the wait time at 3G by 3-4x over Option 2
  - This will result in people cutting down side streets and overfilling neighborhood streets that were not intended to support the level of traffic
- \* 70% of the morning traffic currently takes Gaston from Garland
  - TxDOT has studied Option 1 and Option 2 and does not anticipate any additional traffic being driven onto Gaston from Garland as a result of Option 2 versus Option 1

# We support the decision that has been made by the public and TxDOT through the public input process, which is "Option 2".

Please do not delay this much needed enhancement to the 3G intersection any further and continue the process that was selected by local residents during the public input meetings.

Thank you,	
Christopher Spafford	

Email to TxDOT: <u>Lani.Marshall@txdot.gov</u>

Mail to TxDOT: TxDOT Dallas District Office - 4777 East Highway 80, Mesquite, Texas 75150

From: Lani Marshall <Lani.Marshall@txdot.gov>
Sent: Tuesday, November 27, 2018 10:08 AM

To: Heide Starr

**Cc:** Christine Polito; Michelle Raglon; Joshua Geyer

**Subject:** RE: PUBLIC HEARING COMMENT FORM

Ms. Starr,

Thank you for taking the time and providing us with your comments. Please note that it will be included in the official project documentation.

Sincerely,

Lani Marshall



Lani Marshall, P.E., LEED AP Project Delivery Office/Schematics Development Supervisor (214)319-6585 (Direct)

From: Heide Starr

Sent: Monday, November 26, 2018 2:22 PM

To: Lani Marshall

Subject: Fwd: PUBLIC HEARING COMMENT FORM

This email originated from outside of the organization. Do not click links or open attachments unless you recognize the sender and know the content is safe.

----- Forwarded message -----

From: **Heide Starr** 

Date: Sun, Nov 25, 2018 at 1:01 PM

Subject: PUBLIC HEARING COMMENT FORM

To: < lani.marshall@txdot.com>

CSI: 0009-02-067 November 13,2018

I oppose TxDot's current Option 2 design because it disrupts the current balance of traffic between Gaston and Grand. Specifically, I am opposed to the current plan because:

Option 2 re-aligns Garland Road directly to Gaston Avenue, making Gaston the more accessible route and directing a larger proportion of traffic onto it.

It removes the straight alignment of Garland/Gaston and thereby impedes direct access to I-30, South Dallas and downtown.

It forces drivers who wish to remain on Grand and reach I-30 to take a left turn to do so.

It removes a full lane of traffic from Garland to Grand through the intersection, thereby disproportionately burdening Gaston Avenue.

It encourages commercial trucks wishing to reach I-30 and downtown to leave SH78, a designated truck route - and take Gaston Avenue, a smaller roadway that is **NOT** a truck route.

Option 2 was selected by 71 individuals who do not represent all of the affected stakeholders and neighborhoods. Option 2 is **NOT** a community preferred plan because TxDot has **NOT** considered the impact that this project will have on the surrounding community.

### HEIDE STARR



From: Lani Marshall < Lani.Marshall@txdot.gov>
Sent: Tuesday, November 27, 2018 9:12 AM

**To:** Shannon and Bill Komodore

**Cc:** Christine Polito; Michelle Raglon; Joshua Geyer

**Subject:** RE: Support for Option 2 Garland Rd./Gaston/Grand Ave. Improvements

Ms. Komodore,

Thank you for taking the time and providing us with your comments. Please note that it will be included in the official project documentation.

Sincerely,

Lani Marshall



Lani Marshall, P.E., LEED AP Project Delivery Office/Schematics Development Supervisor (214)319-6585 (Direct)

From: Shannon and Bill Komodore

Sent: Monday, November 26, 2018 6:06 PM

To: Lani Marshall

Subject: Support for Option 2 Garland Rd./Gaston/Grand Ave. Improvements

This email originated from outside of the organization. Do not click links or open attachments unless you recognize the sender and know the content is safe.

Hello Lani,

We live in Hollywood Heights, and I write to you in support of the Option 2 plan to address issues at the Garland, Gaston and Grand Avenue area.

We are aware that there is a well-financed group that is opposing this plan in favor of another, but we ask that you support the approved Option 2 plan, as we feel it is the absolute best solution for our community.

Thanks in advance for your consideration.

Sincerely, Shannon Komodore

From: Lani Marshall <Lani.Marshall@txdot.gov>
Sent: Tuesday, November 27, 2018 1:27 PM

To: Joshua Geyer
Cc: Christine Polito

**Subject:** FW: 3G Public Comment extension

FYI.



Lani Marshall, P.E., LEED AP Project Delivery Office/Schematics Development Supervisor (214)319-6585 (Direct)

From: Robin Hawke

Sent: Tuesday, November 27, 2018 12:23 PM To: Lani Marshall; Dan Perge; Sarah Lamb;

michael.rodgers@dallascityhall.com

Cc:

maria.chadwell@dallascityhall.com; Emily Worland

Subject: 3G Public Comment extension

This email originated from outside of the organization. Do not click links or open attachments unless you recognize the sender and know the content is safe.

Lani.

Please find my Public Comments for the 3G intersection following the current schedule.

We the residents and businesses affected by this change respectively request that an extension to the 11/28/18 date be extended until the middle of December at least.

The Public Notice was not at all effective as evidenced by the continued increased attendance at the Public Hearings. Relying on Social Media an/or small local periodicals eliminates 40 to 50% of the surrounding stakeholders. 30 years ago before email and other recent methods of distribution, public hearing notice was done by mailing to everyone with in a 1 mile radius of the target. This was followed up by going door to door and discussing the change and how it would affect them. This is still the most effective way of involving the taxpayers of these events.


You could have this done by interns, local residents or Scouts seeking merit badges.

My experiences show that you are either part of the solution or part of the problem. We each have a choice and we should never settle for less than the best solution for our communities.

### Onward,

# Robin Hawke

A Texas Department of Transportation (TxDOT) message



From: Lani Marshall <Lani.Marshall@txdot.gov>
Sent: Tuesday, November 27, 2018 10:52 AM

To: Steve Meents

**Cc:** Michelle Raglon; Christine Polito; Joshua Geyer

**Subject:** RE: I oppose TxDOT's Current Option 2

Mr. Meents,

Thank you for taking the time and providing us with your comments. Please note that it will be included in the official project documentation.

Sincerely,

Lani Marshall



Lani Marshall, P.E., LEED AP Project Delivery Office/Schematics Development Supervisor (214)319-6585 (Direct)

From: Steve Meents

Sent: Tuesday, November 27, 2018 10:23 AM

To: Lani Marshall

Subject: I oppose TxDOT's Current Option 2

This email originated from outside of the organization. Do not click links or open attachments unless you recognize the sender and know the content is safe.

### Dear Lani.


I oppose TxDOT's current Option 2 design because it disrupts the current balance of traffic between Gaston and Grand. I am specifically opposed to the current plan because Option 2 re-aligns Garland Road directly onto Gaston Avenue, diverting a larger proportion of traffic unto Gaston.

Option 2 was selected by 71 individuals who do not represent all of the affected stakeholders and neighborhoods.

Option 2 is not the community preferred plan because TxDOT had not considered the impact that his project will have on the surrounding community.

--

### Regards. Steve Meents



### Confidentiality Statement

• This email and any files transmitted with it are confidential and intended solely for the use of the individual or entity to whom they are addressed. If you have received this email in error, please delete this message. This message contains confidential information and is intended only for the individual named. If you are not the named addressee, you should not disseminate, distribute or copy this e-mail. Please notify the sender immediately by e-mail if you have received this e-mail by mistake, and delete this e-mail from your system. If you are not the intended recipient, you are notified that disclosing, copying, distributing, or taking any action in reliance on the contents of this information is strictly prohibited.



From: Lani Marshall < Lani.Marshall@txdot.gov>
Sent: Tuesday, November 27, 2018 9:07 AM

**To:** tyson stuart

**Cc:** Christine Polito; Michelle Raglon; Joshua Geyer

**Subject:** RE: Comments on Public Hearing for SH 78 (Garland/Grand @Gaston)

Mr. Stuart,

Thank you for taking the time and providing us with your comments. Please note that it will be included in the official project documentation.

Sincerely,

Lani Marshall



Lani Marshall, P.E., LEED AP Project Delivery Office/Schematics Development Supervisor (214)319-6585 (Direct)

From: tyson stuart

Sent: Tuesday, November 27, 2018 12:39 AM

To: Lani Marshall

Subject: Comments on Public Hearing for SH 78 (Garland/Grand @Gaston)

This email originated from outside of the organization. Do not click links or open attachments unless you recognize the sender and know the content is safe.

As a homeowner that lives within 100 yards of Gaston, I vehemently am opposed to Option 2. Gaston already handles app. 25% more traffic than it was designed for. Option 2's design will inherently push more traffic onto an already overtaxed road.

It will also encourage large commercial vehicles to leave the highway route onto what is a residential street. One of the motives for this project was to increase walkability in a highly congested area. While I haven't seen many walking that intersection, I see people walking and biking the Gaston/Abrams/La Vista area all the time. I haven't seen a study stating the decline in walkability of those intersections but with TxDOT predicting a rise in Gaston usage to greater than 29,000 in 20 years, it isn't hard to do the math.

Option 2 will lower the home values of the residents of Junius/Munger Heights. It will threaten the safety of our neighborhood.

Option 2 cannot be the best way forward.

### Thank you!

- I am not employed by TxDOT
- I don't do business with TxDOT
- I cannot benefit monetarily from the project or other item about which I am commenting

Tyson Stuart Creative Direction www.tysonstuart.com



A Texas Department of Transportation (TxDOT) message



From: Lani Marshall <Lani.Marshall@txdot.gov>
Sent: Wednesday, November 28, 2018 9:26 AM

To: Ed Zahra

Cc: Kathryn Zahra; Michelle Raglon; Christine Polito; Joshua Geyer

**Subject:** RE: Individual Support for Option 2 - A Few More Reasons to Proceed With Option 2

Mr. Zahra,

Thank you for taking the time and providing us with your comments. Please note that it will be included in the official project documentation.

Sincerely,

Lani Marshall



Lani Marshall, P.E., LEED AP Project Delivery Office/Schematics Development Supervisor (214)319-6585 (Direct)

From: Ed Zahra

Sent: Tuesday, November 27, 2018 8:50 PM

To: Lani Marshall

Cc: Kathryn Zahra; Michelle Raglon; Christine Polito; Joshua Geyer (jgeyer@cpyi.com); Ed Zahra Subject: Re: Individual Support for Option 2 - A Few More Reasons to Proceed With Option 2

This email originated from outside of the organization. Do not click links or open attachments unless you recognize the sender and know the content is safe.

Dear Lani Marshall,

Here are a few other reasons that need to be considered for TxDOT to proceed with Option 2:

1. There are about 114+- homes ( not counting multi-family ) that face Gaston Avenue between Loving and Richmond intersection that are directly affected by the traffic volume who chose to live on this thoroughfare from Downtown to Garland Road as it was designed. They support Option 1 which disrupts the smooth traffic flow that thousands use every day, increases traffic on East Grand and my Hollywood/Santa Monica neighborhood will become a cut through to Lindsley/Beacon/Columbia. For any of the Option 1 supporters to think I-30 is a viable alternative to get to downtown during rush hours, it's obvious they have never driven this route. Most of these homes that border Gaston also have original setbacks that are 2x-3x deeper than the typical 30 ft setback to help buffer noise. Three new million dollar + homes were just built at north side corner of

Gaston and Brendenwood and were bought up as fast as they built them. I did not see a discount for "traffic" on the Sales Flyers.

2. The Dallas Thoroughfare/CBD Plan has already selected Gaston Avenue as a Community Collector S-4-U. East Grand/Garland Road is selected as a Principal Arterial M-6-D. Option 2 addresses improved safety concerns and provides the needed ingress and egress to Downtown Dallas for all East Dallas residents who rely on the abovementioned stretch of Gaston Avenue to take either Abrams, Skillman, Richmond, Live Oak, Gaston or Columbia for their daily commute.

The traffic increase that travels through East Dallas is based on the economic health of the CBD. It has become an economic engine and commuters/new housing/retail developments are the fuel. The original road planners/engineers never in their wildest dreams thought Dallas would be the world powerhouse it is today and could not have the foresight to design the perfect infrastructure for now or in the future.

I think TxDOT needs to ask itself this question: If the successful economic development and the ingress/egress so badly needed by the growing workforce that our City leaders and majority of East Dallas residents want takes precedent over the 100+ Gaston homeowners concerns about the traffic they chose to live next to. **Please proceed with Option 2.** 

Thank you,

Ed Zahra

The only continually serving Board Member of the Hollywood/Santa Monica Conservation District since its inception in 1985

On 11/24/18 10:46 PM, "Lani Marshall" < Lani.Marshall@txdot.gov > wrote:

Mr. & Mrs. Zahra,

Thank you for taking the time and providing us with your comments. Please note that it will be included in the official project documentation.

Sincerely,

Lani Marshall



Lani Marshall, P.E., LEED AP Project Delivery Office/Schematics Development Supervisor (214)319-6585 (Direct) From: Ed Zahra

Sent: Monday, November 19, 2018 4:36 PM

To: Lani Marshall

Cc: Ed Zahra; Kathryn Zahra

Subject: Individual Support for Option 2 - 3G/Garland Road, Gaston Road, East Grand Intersection

This email originated from outside of the organization. Do not click links or open attachments unless you recognize the sender and know the content is safe.

Dear Lani Marshall,

Attached are our individual support letters for TxDOT Option 2 safety improvements at the ( 3G ) Gaston Road/Garland Road/East Grand Avenue intersection..

Thank you,

Ed Zahra November 19, 2018



Zahra Design Group Inc.



<a href="https://www.txdot.gov/inside-txdot/media-center/featured.html">https://www.txdot.gov/inside-txdot/media-center/featured.html</a>



Zahra Design Group Inc.

From: Lani Marshall <Lani.Marshall@txdot.gov>
Sent: Wednesday, November 28, 2018 9:24 AM

**To:** Fred Welsh

**Cc:** Michelle Raglon; Christine Polito; Joshua Geyer; Tony Hartzel **Subject:** RE: SH 78 ( Garland, Gaston Grand ) Public Hearing Response

Attachments: TxDOT 3G 1.pdf; TxDOT 3G 2.pdf; TxDOT 3G 3.pdf; TxDOT 3G 4.pdf; TxDOT 3G 5.pdf;

TxDOT 3G 6.pdf

Mr. Welsh,

It was my pleasure of meeting you at the public hearing on November 13<sup>th</sup>. Thank you for taking the time and providing us with your comments. Please note that it will be included in the official project documentation.

Sincerely,

Lani Marshall



Lani Marshall, P.E., LEED AP Project Delivery Office/Schematics Development Supervisor (214)319-6585 (Direct)

From: Fred Welsh [

Sent: Tuesday, November 27, 2018 10:04 PM

To: Lani Marshall

Cc: Michelle Raglon; Mo Bur; Tony Hartzel

Subject: SH 78 (Garland, Gaston Grand) Public Hearing Response

This email originated from outside of the organization. Do not click links or open attachments unless you recognize the sender and know the content is safe.

### Good Morning Lani,

Allow me to introduce myself, Fred Welsh, and I had the pleasure of meeting you at the TxDOT Public meeting on Nov 13th.

Per that meeting we the Public were to send you letters for or against Option 2 Reverse T as the recommended configuration.

With that thought I have included 6 different letters in Support of Option 2 Reverse T since Option 2 was selected by residents,

businesses and stakeholders who took the time to go to all the Public input meetings beginning back in 2016.

The first attachment is my " Public Hearing Comment Form " , the second is my " Support Letter with reasons " , the third is

a letter from " Eric Johnson " that you may already have and if not then here it is, the fourth, fifth and sixth attachments are

letters from the Greater East Dallas Chamber Of Commerce dated 2018, 2017 and 2016.

Since I am on the Board Of Directors I wanted to make sure you have a copy of what we sent to Mayor Rawlings along with

copies sent to all three City Council Reps and to Eric Johnson, Bob Hall and House and Senators involved during this process.

I am for Option 2 Reverse T as the recommended configuration and I / We are ready to start the project.

Kind regards,

Fred Welsh Board Of Directors GEDCC





### **PUBLIC HEARING COMMENT FORM**

Proposed Intersection Improvement
State Highway (SH) 78 (Garland Road/East Grand Avenue) at Gaston Avenue
Dallas County, Texas
CSJ: 0009-02-067
November 13, 2018

The Texas Department of Transportation is seeking your comments on the proposed project. All written comments are welcome. All written comments must be postmarked by November 28, 2018.

Please Print
1 TXDOT HAS STUDIED OPTION I AND OPTION 2 AND DOES NOT
ANTICIPATE ANY ADDITIONAL TRAFFIC BEING DRIVEN ONTO
GLASTON FROM GARLAND AS A RESULT OF OPTION 2 VERSUS OPTION 1.
@ OPTION 2 HAS LESS WAITING TIME FOR DRIVERS (5.3 SECONOS
AS OPPOSEDTO 30.5 SECONDS WITH LORFT'S OPTION) THE LORFT
OPTION INEVITABLY FORCE TRAFFIC FROM GARLAND RD TO START
USING WINSTED THEREBY INCREMSING TRAFFIC ONLOVING, WHITE ROCKRD,
LAKEWOOD, LAKESHORE AND OTHERS
B) OPTION 2 HAZ THE SHORTEST CROSSWALKS THUS MAKING PREDESTRIAN PCYCL
NAVIGATION LESS DANGEROUS
4 OPTION 2 WAS SELECTED BY RESTDENTS BUSINESSES AND STAKEHOLYERS WIND
TOOK THE TIME TO GO TO THE PUBLIC WALT METING BEGINNING BACK IN 2016.
/D T T T T T T T T T T T T T T T T T T T
(Per Texas Transportation Code, §201.811(a)(5)): check each of the following boxes that apply to you:
☐ I am employed by TxDOT ☐ I do business with TxDOT
☐ I could benefit monetarily from the project or other item about which I am commenting
The environmental review, consultation, and other actions required by applicable Federal environmental laws for this project are being, or have been, carried-out by TxDOT pursuant to 23 U.S.C. 327 and a Memorandum of Understanding dated December 16, 2014, and executed by FHWA and TxDOT.
NAME: FRED WELSH
Address:

# GARLAND/GASTON/GRAND ("3G") INTERSECTION Support for Preferred Option 2

We support the process (and subsequent result) surrounding the improvement to the Gaston/Garland/Grand ("3G") intersection in East Dallas. We believe that the public input process was fair, transparent, and that the result "Option 2" is representative of the feedback provided by the public from those meetings. We further understand the following:

- Option 2 has the largest green space to enhance beautification of the gateway to our area whereas the LCFRT is advocating for smaller green space at 3G.
- Option 2 has the shortest crosswalks thus making pedestrian/cyclist navigation less dangerous
  while the option 1 creates "islands" in the middle of the intersection where people will be
  stranded during the 5 traffic light cycles.
- Option 2 has fewer traffic light cycles (3 compared to 5 with LCRFT's option 1), thus making it
  more efficient for automobiles AND safer for pedestrians. MORE traffic lights make it MORE
  complicated for everyone!
- Option 2 has less waiting time for drivers [5.3 seconds as opposed to 30.5 seconds with LCRFT's option 1 (8.1 seconds currently)]. Once more, with a 30.5 second delay (over 3 times more than what it is now!) that the LCFRT advocates, it will inevitably force traffic from Garland Road to start using Winsted as a reliever route. Thereby increasing traffic on Loving, White Rock Road, Lakeshore, and the entire Lakewood neighborhood near White Rock Lake.
- Option 2 is ½ million dollars cheaper than what the LCFRT (distracting yard sign campaign) is advocating.
- Option 2 was selected by residents, businesses, and stakeholders who took the time to go to the public input meetings beginning back in 2016
- 70% (14 of 20) of the tables at the public meetings chose some version of the "Reverse-T" intersection (8 tables chose Option 2, 3 tables chose Option 4, and 3 tables chose Option 5)
- The natural flow shows that 70% of current morning traffic takes Gaston from Garland
- TxDOT has studied Option 1 and Option 2 and does not anticipate any additional traffic being driven onto Gaston from Garland as a result of Option 2 versus Option 1.

Please do not delay this much needed enhancement to the 3G intersection any further and allow TxDOT to continue the process that was selected by your constituents during the public input meetings.

We support the process that led to the decision that was made by the public and TxDOT through the public input process (also known as "Option 2").

Thank you	1. 11100	
Signed:	thed Welsh	
Ad <b>d</b> ress:		

# TEXAS HOUSE OF REPRESENTATIVES



April 4, 2018

Mr. Kelly Selman, P.E. District Engineer Texas Department of Transportation Dallas District 4777 E. U.S. Highway 80 Mesquite, TX 75150

Dear Mr. Selman:

I would like to thank you and the Dallas District staff for keeping me informed on the proposed project to improve the SH 78 at Gaston Avenue intersection.

My request in 2015 for your department to look for opportunities to improve the intersection has resulted in multiple stakeholder meetings and a well-attended public meeting that was held in January 2018. The process was transparent, and it provided multiple opportunities for the public to participate in a thorough review of potential solutions.

I support TxDOT's recommendation of the "Option 2: Reverse T" configuration because it represents the choice of the members of the public (i.e. stakeholders) who have been involved in this effort since it began. I respect the public involvement process that has led to this recommendation, and encourage TxDOT to move forward with the project the department has developed and recommended.

Sincerely,

Eric Johnson

State Representative

District 100

Darlane Elison, Chairm

Carmen Fort, Vice Chair I, Set

Greater Casa View Allance

ss Williams, Legal Cours # Nurmally & Martin LLP

Acutrus Sanders, trappediste Past Chair

C. C. Young Senior Living Senior Care

Rene Burners Ebby Halikbay REALTORS

Chisholm Trail Fig

Adhest Chimographic

Vick Clesi Vick Clesi Enterori

Gretchen Darby Consulting, LLC (GDC)

Legacy 401k Partners

Dr. Chuck Koledish

Lauer Real Estate

Roger Perry Lakshiii Preparatory School

Kert Platner Times Ten Cellan

Baylor Scott & White Medical Center White Rock

lesse's AC & App

Republic Title of Too

Fred Welch

Dubble Van Zant D. Van Zant Associate

Adv<del>isory</del> Bo

Ebáy Halitday REALTORS

Mary Poss Ebby Halilday REALTORS

nerry! We

Emecutive Staff Deborah Brown



February 2, 2018

Dear

The Greater East Dallas Chamber of Commerce Board (GEDCC Board) is aware that the State Highway 78 (Garland Road/E. Grand Ave.) at Gaston Avenue intersection ("3G's") improvements have been proposed/analyzed/developed since August 2015. On December 12, 2016, five (5) TxDOT options were presented for discussion and public input at Mt. Auburn Elementary. After taking all public suggestions into consideration, TxDOT presented the option best representing those suggestions, in addition to other factors, on January 18th, 2018.

The Chamber Board was pleased to hear that in the recent bond election, Dallas' citizens voted to commit funds to implement TxDOT's plan. The chamber supports TxDOT's process and due diligence to provide a solution that will positively impact not only our businesses, but also our East Dallas residents (many of them also Chamber members), commuters, and citizens in the affected area.

Our East Dallas community continues to see blossoming economic growth and continues to experience this overall positive impact on the commute of our residents to businesses in Lakewood, Deep Ellum, Downtown and the surrounding areas. In an effort to reduce traffic congestion, enhance fluid traffic flow to surrounding businesses and other destinations, and thus to reconnect the community from an outdated design that currently inhibits foot/car/bicycle traffic to flow safely and efficiently, we support TxDOT's current proposal, the Reverse T. The Chamber Board feels it best aligns with the mission set out by the Garland Road Vision approved by the City of Dallas in 2011 (http://garlandroadvision.org).

The proposed option, presented by TxDOT on January 18, 2018, appears to relieve congestion, and thus encourages drivers from ALL directions to decrease speed. And with the addition of timed traffic lights, it allows for successive "traffic gaps" for pedestrians, cyclists, and commuters to navigate easily and safely through these vibrant business and residential areas.

In summary, the GEDCC Board continues its support of the process and due diligence provided by TXDOT since 2015, and would like to see the process continue moving forward with momentum. The Chamber's goal is to remain a partner in the improvement of our beautiful city, and support the viability of both the businesses and residents in East Dallas. The Chamber Board's position has not changed since 2015. We are simply reiterating that we are in favor of the fact that this process has been a long and thoughtful one by all parties involved.

Darlene D. Ellison Chair, GEDCC

Darlen DESK

East Dallas resident

Mike Nurre Chair, Economic Growth

East Dallas resident

Brian Bessner

Chair, Legislative Affairs

Officers Andrea Sanders, Chair Oncor

Michael Alcantar, Vice Chair Frost Bank

Carmen Fort, Secretary Whole Foods Market-Lakewood

Karta Lott, Treasurer Marsh USA, Inc.

Colleen McCall, Legal Counsel Legal Counsel

Board of Directors Ryan Ammon Edward Jones Investment

Cheryl Barnes Mutual of Ornaba Bank

6rtan Bessner Chisholm Trail Financial Group

Dick Clements
Ebby HaBiday Realtors

Vick Clesi

Vick Clesi Enterprises

Darlene Ellison Veritex Community Bank-Lakewood

David Escalante Oalias County Schools

Correct Fort Whole Foods Market - Lakewood

Dr. Chuck Kobdish

BackMenders Chiropractic with Cum

Ben Lauer Lauer Real Estate

Mike Nurre Greater Casa View Alliance

Roger Perry Lakehili Preparatory School

Kert Platner Times Yen Celiars

Carolyn Sams

Champion Commercial losurance Agency, Inc.

MaryBeth Shapiro Republic Title of Texas, Inc

Draw Shee Doctors Hospital at White Rock Lake

Jesse Simmons Jesse's AC & Appliance

Fred Welsh Frymire Services

Ross Williams Bell Nunnally & Martin, LLF

Tameny Vines
Juliette Fowler Communities

Advisory Board
Karen Matney Brown
Brown Ink

John Cobb Minuteman Press- East Daßa

Susan Felvo Dallas County Schools

Sandi Vullo

Rick Warne Advocate Publishing

Sberryl Wæson Ebby Halliday Realtors

Executive Team Ann Beatty Deborah Brown



April 7, 2017

Mayor Mike Rawlings Dallas City Hall 1500 Marilla Dallas TX 75201

Dear Mayor Rawlings:

The Greater East Dallas Chamber of Commerce knows that there is a growing need for more robust and efficient transportation infrastructure in Dallas. As you know, the east Dallas community has seen significant growth in recent years, which has had an impact on the daily commute for the residents.

The Greater East Dallas Chamber of Commerce urges Councilmembers Kingston, Clayton and Medrano to include up to \$5 million in the 2017 bond package to fund construction of the new "3G" intersection in East Dallas (Gaston, Grand, and Garland Road/Hwy 78).

The proposed change will correct that intersection by improving both traffic flow and safety. This increasingly congested area challenges the viability of existing businesses and is potentially a deterrent to future development.

It is understood that the final/major costs will be shared by multiple agencies; therefore, we request this place holder entry in the November bond package as the City's planned contribution. We believe this is a high priority for congestion relief which is a primary concern of the state.

Should you have any questions please do not hesitate to contact the chamber.

Andrea Sanders 2017 Chairman Mike Nurre Chair, Economic Growth & Development Committee Brian Bessner Chair, Legislative Affairs Committee Officers Andrea Sanders, Chair Oncor

Michael Alcentar, Vice Chair Frost Bank

Carmen Fort, Secretary Whole Foods Market-Lakewood

Karla Lott, Treasurer Marsh USA, Inc.

Colleen McCall, Legal Counsai Legal Counsel

Board of Directors Ryan Armoon Edward Jones Investments

Cheryl Barnes Mutual of Omaha Bank

C. C. Young

Brian: Bessoer Chisholm Trail Financial Group

Dick Clements Ebby Halliday Realtons

Vick Clesi Vick Clesi Enterprises

Darlene Elison
Veritex Community Bank-Lakewood

David Escalante Dalies County Schools

Carmen Fort Whole Foods Market - Lakewood

Dr. Chuck Kobdish BackMenders Chiropractic with Car

Lauer Real Estate

Greater Casa View Alliance

Roger Perry Lubehill Preparatory School

Kert Platner Times Ten Cellars

Champion Commercial Insurance Agency, Inc.

MaryBeth Shapiro Republic Title of Texas, Inc.

Orew Shea Doctors Hospital at White Rock Lake

Jesse Simmons Jesse's AC & Appliance

Fred Weish Frymire Services

Ross Williams Bell Nunnally & Mortin, LLP

Tarmuy Vines Juliette Fowler Communities

Advisory Soerd Karen Matney Brown

John Cobb Minuteman Press-East Dallas

Minuteman Press-East Dallas

Dalles County Schools
Mary Poss

Sandi Vullo Spectrum Financial Group

Advocate Publishing

Sherryl Wesson Ebby Halfiday Realtors

Executive Team Ann Beatty Deborah Brown



October 5, 2016

Mayor Mike Rawlings

Dallas City Hall 1500 Marilla Dallas TX 75201

**Dear Mayor Rawlings:** 

The Greater East Dallas Chamber of Commerce knows that there is a growing need for more robust and efficient transportation infrastructure in Dallas.

The Greater East Dallas Chamber of Commerce urges Councilmembers Kingston, Clayton and Medrano to include up to \$5 million in the 2017 bond package to fund construction of the new "3G" intersection in East Dallas (Gaston, Grand, and Garland Road/Hwy 78).

The proposed change will correct that intersection by improving both traffic flow and safety. This increasingly congested area challenges the viability of existing businesses and is potentially a deterrent to future development.

It is understood that the final/major costs will be shared by multiple agencies; therefore, we request this place holder entry as the City's planned contribution. We believe this is a high priority for congestion relief which is a primary concern of the state.

Should you have any questions please do not hesitate to contact the chamber.

Best regards,

Andrea Sanders 2016 Chairman

Andrea Darden

Mike Nurre

Chair, Economic Growth & Development Committee

From: Lani Marshall <Lani.Marshall@txdot.gov>
Sent: Wednesday, November 28, 2018 11:00 AM

**To:** Joe Revesz Sr.

Cc: Michelle Raglon; Christine Polito; Joshua Geyer

**Subject:** RE: Option 2

Mr. Revesz,

Thank you for taking the time and providing us with your comments. Please note that it will be included in the official project documentation.

Sincerely,

Lani Marshall



Lani Marshall, P.E., LEED AP Project Delivery Office/Schematics Development Supervisor (214)319-6585 (Direct)

From: Joe Revesz Sr.

Sent: Tuesday, November 27, 2018 7:01 PM

To: Lani Marshall Subject: Option 2

This email originated from outside of the organization. Do not click links or open attachments unless you recognize the sender and know the content is safe.

I oppose Option 2

HOOAH!
Joe Revesz

y for, give me the grace to labor for.

- St Thomas More

From: Lani Marshall <Lani.Marshall@txdot.gov>
Sent: Tuesday, November 27, 2018 4:10 PM

To: Julie Ross; Michelle Raglon
Cc: Joshua Geyer; Christine Polito

**Subject:** RE: 3G intersection public comments

Ms. Ross,

Thank you for taking the time and providing us with your comments. Please note that it will be included in the official project documentation.

Sincerely,

Lani Marshall



Lani Marshall, P.E., LEED AP Project Delivery Office/Schematics Development Supervisor (214)319-6585 (Direct)

From: Julie Ross

Sent: Tuesday, November 27, 2018 3:11 PM

To: Lani Marshall; Michelle Raglon

Subject: 3G intersection public comments

This email originated from outside of the organization. Do not click links or open attachments unless you recognize the sender and know the content is safe.

### Greetings,

Thank you for allowing me to comment on the Garland-Gaston-Grand intersection re-design. As a Lakewood Heights homeowner, a frequent pedestrian and commuter on the 3G intersection, my primary concern in all city planning is accessibility for people with disabilities. This means concepts of universal design, ramps, ADA-compliant walkways, accessible signage, and traffic stops. My daughter is a wheelchair user and the lack of safe, accessible routes along these streets makes it impossible for us and other citizens with mobility disabilities able to access public life, public transit, and businesses and public parks. Please keep these civil rights (as the Americans with Disabilities Act is a civil rights law) and our access to public life at the forefront of all planning so that accessibility isn't optional but a mandate in all city planning.

It would be useful for our city to undertake actions such as the city of Plano has done int this regard: https://www.facebook.com/events/2167289093289967/

Thank you for your time and attention to these important issues. Best regards, Julie Ross

A Texas Department of Transportation (TxDOT) message

#EndTheStreakTX

From: Lani Marshall <Lani.Marshall@txdot.gov>
Sent: Wednesday, November 28, 2018 9:36 AM

To: Lekha Gopalakrishnan

**Cc:** Christine Polito; Michelle Raglon; Joshua Geyer

**Subject:** RE: Support for Option 2/ Gaston-Grand-Garland intersection

Attachments: 3G\_Letter\_of\_Support Option 2\_TCW.pdf; 3G\_Letter\_of\_Support Option 2\_LG.pdf

Ms. Gopalakrishnan,

Thank you for taking the time and providing us with your comment as well as Mr. Wright's comments. Please note that they will be included in the official project documentation.

Sincerely,

Lani Marshall

Lani Marshall, P.E., LEED AP Project Delivery Office/Schematics Development Supervisor (214)319-6585 (Direct)

----Original Message-----

From: Lekha Gopalakrishnan

Sent: Tuesday, November 27, 2018 7:34 PM

To: Lani Marshall

Subject: Support for Option 2/ Gaston-Grand-Garland intersection

This email originated from outside of the organization. Do not click links or open attachments unless you recognize the sender and know the content is safe.

Dear Ms. Marshall

Please find attached letters of support for Option 2 from my husband and myself.

Thank you

Lekha Gopalakrishnan

[A Texas Department of Transportation (TxDOT) message]<a href="https://urldefense.proofpoint.com/v2/url?u=https-3A\_\_www.txdot.gov\_inside-2Dtxdot\_media-2Dcenter\_featured.html&d=DwlFAg&c=euGZstcaTDllvimEN8b7jXrwqOf-v5A\_CdpgnVfiiMM&r=b0-Wwo3M8yvw1djstz2Wtg&m=J\_G8QKWy6xeT6Lc9dyJi9pL01s6dkbplU1A1R-jfjG4&s=JGMWSElpD44QwNZBozQdHIsfTgkvDSvo-UgvOJKMY5s&e=>

## GASTON/GARLAND/GRAND INTERSECTION; OPTION #2

Dear TxDOT,

My name is <u>Thomas Wright</u> and I am a local resident impacted by the decisions made relating to the Gaston/Garland/Grand intersection. I am writing you today to let you know my opinion on the proposed changes at the Garland/Gaston/Grand ("3G") intersection. We would like to inform you of our support of the process (and subsequent result) surrounding the improvement to the 3G intersection. We believe that the public input process was fair, transparent, and that the result ("Option 2") is representative of the feedback provided by the public from those meetings. We further understand the following:

### There were 4 public input meetings dating back to May 2016

- o These meetings were advertised through direct mail campaigns to nearby residents, posted on social media, neighborhood association pages, and covered by the Lakewood Advocate
- We feel that adequate notice/coverage was provided by the various groups involved

### "Option 2" was selected by residents who took the time to go to the public input meetings beginning back in 2016

- o 70% (14 of 20) of the tables chose some version of the "Reverse-T" intersection (8 tables chose Option 2, 3 tables chose Option 4, and 3 tables chose Option 5)
- 25% (5 of 20) of the tables voted for Option 1
- o "Option 1" was among the 5 options presented the first time, but was not selected

### Option 1 would increase the wait time at 3G by 3-4x over Option 2

o This will result in people cutting down side streets and overfilling neighborhood streets that were not intended to support the level of traffic

### 70% of the morning traffic currently takes Gaston from Garland

 TxDOT has studied Option 1 and Option 2 and does not anticipate any additional traffic being driven onto Gaston from Garland as a result of Option 2 versus Option 1

# We support the decision that has been made by the public and TxDOT through the public input process, which is "Option 2".

Please do not delay this much needed enhancement to the 3G intersection any further and continue the process that was selected by local residents during the public input meetings.

Thank you,	
Thomas Wright	

Email to TxDOT: Lani.Marshall@txdot.gov

Mail to TxDOT: TxDOT Dallas District Office - 4777 East Highway 80, Mesquite, Texas 75150

## GASTON/GARLAND/GRAND INTERSECTION; OPTION #2

Dear TxDOT,

My name is <u>Lekha Gopalakrishnan</u> and I am a local resident impacted by the decisions made relating to the Gaston/Garland/Grand intersection. I am writing you today to let you know my opinion on the proposed changes at the Garland/Gaston/Grand ("3G") intersection. We would like to inform you of our support of the process (and subsequent result) surrounding the improvement to the 3G intersection. We believe that the public input process was fair, transparent, and that the result ("Option 2") is representative of the feedback provided by the public from those meetings. We further understand the following:

### There were 4 public input meetings dating back to May 2016

- o These meetings were advertised through direct mail campaigns to nearby residents, posted on social media, neighborhood association pages, and covered by the Lakewood Advocate
- We feel that adequate notice/coverage was provided by the various groups involved

### "Option 2" was selected by residents who took the time to go to the public input meetings beginning back in 2016

- o 70% (14 of 20) of the tables chose some version of the "Reverse-T" intersection (8 tables chose Option 2, 3 tables chose Option 4, and 3 tables chose Option 5)
- o 25% (5 of 20) of the tables voted for Option 1
- "Option 1" was among the 5 options presented the first time, but was not selected

### Option 1 would increase the wait time at 3G by 3-4x over Option 2

o This will result in people cutting down side streets and overfilling neighborhood streets that were not intended to support the level of traffic

### 70% of the morning traffic currently takes Gaston from Garland

 TxDOT has studied Option 1 and Option 2 and does not anticipate any additional traffic being driven onto Gaston from Garland as a result of Option 2 versus Option 1

# We support the decision that has been made by the public and TxDOT through the public input process, which is "Option 2".

Please do not delay this much needed enhancement to the 3G intersection any further and continue the process that was selected by local residents during the public input meetings.

Thank you,	
Lekha Gopalakrishnan	
	_

Email to TxDOT: Lani.Marshall@txdot.gov

Mail to TxDOT: TxDOT Dallas District Office - 4777 East Highway 80, Mesquite, Texas 75150

From: Sent: To: Cc: Subject: Attachments:	Lani Marshall <lani.marshall@txdot.gov> Wednesday, November 28, 2018 9:34 AM Lindsay Sims Rene Schmidt; Christine Polito; Michelle Raglon; Joshua Geyer RE: 3G option 1 support. SIMS L TXDOT 3G Option 1.pdf</lani.marshall@txdot.gov>
Ms. Sims,	
Thank you for taking the time and project documentation.	d providing us with your comments. Please note that it will be included in the official
Sincerely,	
Lani Marshall	
Lani Marshall, P.E., LEED AP Project Delivery Office/Schematic (214)319-6585 (Direct)	cs Development Supervisor
Original Message From: Lindsay Sims Sent: Tuesday, November 27, 20: To: Lani Marshall Cc: Rene Schmidt Subject: 3G option 1 support.	18 8:27 PM
This email originated from outsic	le of the organization. Do not click links or open attachments unless you recognize the

> > Please find my comment form attached.

> Thank you so very much!

[A Texas Department of Transportation (TxDOT) message]<a href="https://urldefense.proofpoint.com/v2/url?u=https-">https://urldefense.proofpoint.com/v2/url?u=https-</a> v5A\_CdpgnVfiiMM&r=b0-

Wwo3M8yvw1djstz2Wtg&m=\_aSwjla3J0cYw3Qtyj5tilww1n85Gav6O8ZxGHKMgho&s=M9Z0csgKWTbuqyq0l48w-KTS9V-TO-xcc7L1eksS82k&e=>



### **PUBLIC HEARING COMMENT FORM**

Proposed Intersection Improvement
State Highway (SH) 78 (Garland Road/East Grand Avenue) at Gaston Avenue
Dallas County, Texas CSJ: 0009-02-067 November 13, 2018

The Texas Department of Transportation is seeking your comments on the proposed project. All written comments are welcome. All written comments must be postmarked by November 28, 2018.

RETURN:

**TXDOT DALLAS DISTRICT OFFICE** 

ATTN: LANI MARSHALL, P.E., CSJ 0009-02-067, SH 78

4777 E. U.S. HIGHWAY 80

MESQUITE, TEXAS 75150-6643

Please Print
I support Option #1
I am a East Dallas Resident and I oppose Option #2 as the 3G intersection re-development plan. Option #2 will direct additional commuter traffic into our neighborhood, causing cut through traffic
on our streets and endangering the safety of our families.
Option #1 is the best choice for all of East Dallas because it maintains a straight alignment for Garland/Grand and better balances traffic volumes through the intersection.
Thank you,
(Per Texas Transportation Code, §201.811(a)(5)): check each of the following boxes that apply to you:
□ I am employed by TxDOT
<ul> <li>I do business with TxDOT</li> <li>I could benefit monetarily from the project or other item about which I am commenting</li> </ul>
The environmental review, consultation, and other actions required by applicable Federal environmental laws for this project are being, or have been, carried-out by TxDOT pursuant to 23 U.S.C. 327 and a Memorandum of Understanding dated December 16, 2014, and executed by FHWA and TxDOT.
NAME:
Addres

From: Lani Marshall <Lani.Marshall@txdot.gov>
Sent: Wednesday, November 28, 2018 8:30 AM

To: Lindsey Howerton

Cc:Michelle Raglon; Joshua Geyer; Christine PolitoSubject:RE: Public Hearing Comment Form Option 2

**Attachments:** TxDOT+Comment+Form.pdf

Ms. Diaz,

Thank you for taking the time and providing us with your comments. Please note that it will be included in the official project documentation.

Sincerely,

Lani Marshall



Lani Marshall, P.E., LEED AP Project Delivery Office/Schematics Development Supervisor (214)319-6585 (Direct)

From: Lindsey Howerton

Sent: Wednesday, November 28, 2018 8:08 AM To: Lani Marshall; michelle.ragion@txdot.gov Subject: Public Hearing Comment Form Option 2

This email originated from outside of the organization. Do not click links or open attachments unless you recognize the sender and know the content is safe.



I oppose TxDOT's current option 2 design because it diverts a greater amount of traffic towards Gaston, rather than keeping it on Garland/East Grand. I believe Option 2 is short-sighted; plans to redo I-30 are in the works and would be a faster option for commuters to get downtown. By removing a full lane of traffic from Garland to Grand and taking away the straight alignment of the HWV it funnels drivers onto Gaston, a residential street, rather than a HWY connecting to an interstate for faster access. I am also opposed to to option 2 because adding more carstraffic on Gaston divides the Lakewood neighborhood. There is a lot of foot traffic crossing the street at West Shore/Gaston. It is already a dangerous intersection with no protected turn signals. Drivers often run the real light making it incredibly dangerous for the already backed up cross-traffic. As a resident of Lakewood Hills I choose to rejects option 2 in order to keep our neighborhood street, Gaston, and the pedestrians that walkirun/bike along it safe.

Per Texas Tereporation Gate, \$201.821.000; premiestr of the following coess that apply to your

- The Tends Temperature Count (\$201, \$120,000) are seen in the Temperature Count (\$2.00 to Seamed With Teld?"

  If it is beared reviewed with Teld??

  If it is beared reviewed the Teld??

rt tirers, carried out by Tabb roler 16, 2016, and executed t	IT pursuant to 23 U.S.C. 337 and a Memorahitum of by Polick and To2017.
NAME	Lindsey Diaz
Assessed	
Det.	

A Texas Department of Transportation (TxDOT) message

#EndTheStreakTX



### PUBLIC HEARING COMMENT FORM

Proposed Intersection Improvement
State Highway (5H) 78 (Garland Road/East Grand Avenue) at Geston Avenue
Datias County, Texas
CS: 0009-02-067
November 13, 2018

The Texas Department of Transportation is seeking your comments on the proposed project. All written comments are welcome.

All written comments must be postmarked by November 28, 2018.

Please Print

(Per Texas Transportation Code, §201.811(a)(5)): check each of the following boxes that apply to you:

| I am employed by TxDOT | I do business with TxDOT | I do business with TxDOT | I could be nefit monerarily from the project or other item about which I am commenting

The environmental review, consultation, and other actions required by applicable Federal environmental laws for this project are being, or have been, carried-out by TxDOT pursuant to 23 U.S.C. 327 and a Memorandum of Understanding dated December 16, 2014, and executed by FHWA and TxDOT.

NAME:

From: Lani Marshall <Lani.Marshall@txdot.gov>
Sent: Wednesday, November 28, 2018 9:19 AM

**To:** Matthew Wood

**Cc:** Michelle Raglon; Joshua Geyer; Christine Polito

Subject: RE: Public Comment on Highway 78- Garland Road/Grand Avenue Intersection with

Gaston Avenue

**Attachments:** Highway 78 GGG Comment for TxDOT.docx

Mr. Wood,

Thank you for taking the time and providing us with your comments. Please note that it will be included in the official project documentation.

Sincerely,

Lani Marshall



Lani Marshall, P.E., LEED AP Project Delivery Office/Schematics Development Supervisor (214)319-6585 (Direct)

From: Matthew Wood

Sent: Tuesday, November 27, 2018 11:38 PM

To: Michelle Raglon Cc: Lani Marshall

Subject: Public Comment on Highway 78- Garland Road/Grand Avenue Intersection with Gaston Avenue

This email originated from outside of the organization. Do not click links or open attachments unless you recognize the sender and know the content is safe.

Matthew Wood Attorney ATTORNEY E-MAIL NOTICE - This transmission may be: (1) subject to the Attorney-Client Privilege, (2) an attorney work product, or (3) strictly confidential. If you are not the intended recipient of this message, you may not disclose, print, copy or disseminate this information. If you have received this in error, please reply and notify the sender (only) and delete the message. Unauthorized interception of this e-mail is a violation of federal criminal law.

A Texas Department of Transportation (TxDOT) message

#EndTheStreakTX

## Matthew Wood

### 27 November 2018

TxDOT Dallas District Office ATTN Lani Marshall, P.E., CSJ 0009-02-067, SH 78 4777 E. U.S. Highway 80 Mesquite, Texas. 75150-6643

RE: PROPOSED INTERSECTION IMPROVEMENT – STATE HIGHWAY 78
GARLAND ROAD/GRAND AVENUE at GASTON AVENUE

I am writing to ask the City of Dallas and Texas Department of Transportation (TxDot) to reevaluate the proposed change currently under consideration for the interchange between Highway 78 and Gaston Avenue (also known 3G). There are several reasons why I believe the current proposed change should be reexamined and other options considered.

It is my understanding that there has not been a 'downstream' study done to understand the impact of potential increased traffic from this intersection to downtown. I was told by a TxDot representative that it is outside their scope. But it should not be outside the combined scope of the state and the city to know how effectively reducing the number of lanes and creating a turn on a highway might impact traffic flow from a state road to a city street. The map I saw last week has the effect of two lanes being clearly moved to Gaston and one lane (at the last-minute widening to two for lane count purposes) requiring a left turn to stay on Highway 78. A major concern is the inherit risk involved in increasing the traffic volume on an already at capacity city street of a large number of "pass through/downtown destination" vehicles during peak hours.

Highway 78 has higher capacity, being a 3-lane highway from its intersection with Gaston toward I-30, narrowing to 2 lanes at one point. By comparison, Gaston Avenue is a 2 lanes wide city street and effectively narrows to 1 lane west of Baylor Hospital. Gaston Avenue is already functioning at maximum capacity, whereas Highway 78 has available capacity. Increased density, future Baylor plans and other commercial developments will only further overload this city street.

There are only 5 traffic lights from 3G toward Interstate 30, and of course none on Interstate 30 on to downtown. Conversely, there are 19 traffic signals on Gaston from Highway 78 to Good-Latimer.

There is only one neighborhood school along the stretch of Highway 78 from 3G to Interstate 30 that would require local students who reside close enough to walk to cross at a crosswalk. But there are 3 neighborhoods schools (one elementary, one middle, and one high school) that daily have students crossing Gaston at crosswalks.

Highway 78 passes through one retail district from 3G to Interstate 30. Gaston Avenue passes through one large retail district, several smaller 'neighborhood' retail corridors and a major medical complex.

Additionally, it is my understanding from various community input studies and recent press that the Texas Department of Transportation is evaluating improvements to Interstate 30. No doubt such improvements would accelerate even more the ability of 'pass through' traffic bound for downtown to remain on Highway 78 and Interstate 30 and arrive at their destination more quickly. Any change to 3G will remain in place for decades. It does not make sense to create an impediment to what will be a long standing 'best option' for high volume traffic moving from north and east to downtown each morning, and back each afternoon. Nor does it make sense to address some short-term issues by creating an additional impediment to the longer-term economic viability of the rejuvenation of Grand Avenue's existing and likely expanded future commercial district and the future increase of traffic that will come from a revitalized Fair Park.

Finally, it seems there is an effort to do too much in one space. There is no doubt a need for better sidewalks along Garland Road at the former rail bridge. And with the success of retail on either side of Gaston, there is a need to make that crossing more bike and pedestrian friendly. But improvements to sidewalks along both sides of Highway 78 and putting crosswalks further away from the intersection would provide adequate pedestrian/bike access to the QT and couple restaurants near the intersection. I believe any growth study would show that the most important pedestrian growth and flow would be across Gaston as there is more density in residential and retail space there. Pushing more traffic onto Gaston would make any crossing even more dangerous. There are fewer commercial options along that thin piece of land on the east side of

Garland/Grand and forcing easy pedestrian access in a DIRECT path to that private property does not justify the negative impact on traffic flow along Highway 78.

This is an important decision and more information must be considered before it is made. For this reason, I ask the City of Dallas and the Texas Department of Transportation to reexamine future plans for 3G.

I am NOT employed by TxDOT I do NOT do business with TxDOT I could NOT benefit monetarily from the project or other item about which I am commenting.

Thank you.

Matt Wood

From: Lani Marshall <Lani.Marshall@txdot.gov>
Sent: Wednesday, November 28, 2018 8:28 AM

**To:** Mike Degroot

**Cc:** Christine Polito; Michelle Raglon; Joshua Geyer

**Subject:** RE: Comments regarding CSJ: 0009-02-067 SH 78 at Gaston Intersection Improvement

Project Public Hearing

Mr. Degroot,

Thank you for taking the time and providing us with your comments. Please note that it will be included in the official project documentation.

Sincerely,

Lani Marshall



Lani Marshall, P.E., LEED AP Project Delivery Office/Schematics Development Supervisor (214)319-6585 (Direct)

From: Mike Degroot

Sent: Wednesday, November 28, 2018 8:09 AM

To: Lani Marshall

Subject: Comments regarding CSJ: 0009-02-067 SH 78 at Gaston Intersection Improvement Project Public Hearing

This email originated from outside of the organization. Do not click links or open attachments unless you recognize the sender and know the content is safe.

### Lani Marshall:

RE: CSJ: 0009-02-067 SH 78 at Gaston Intersection Improvement Project

I am in favor of all improvements to the 3-G intersection as drawn out in the 2nd option.

While I was unable to attended the meeting on November 13 regarding the 3-G intersection. I did attend prior community planning meetings.

Option 2 best addresses the main concerns of our neighbors: Safety, traffic flow and speed.

Please add my comments to the public record.

Thank You, Mike DeGroot

From: Michelle Raglon < Michelle.Raglon@txdot.gov>
Sent: Wednesday, November 28, 2018 12:46 PM

To: Joshua Geyer

**Subject:** FW: 3G Option 2 - Support Letter

**Attachments:** scan0022.pdf

### Michelle Raglon

Public Information Officer PIO Team Lead TxDOT Dallas District 214-320-4483 214-717-3347

www.txdot.gov www.keepitmovingdallas.com @TxDOTDallas

From: Paul Echart

Sent: Tuesday, November 27, 2018 5:47 PM

To: Michelle Raglon; Mark.Clayton@dallascityhall.com; johnson4texas@gmail.com

Subject: 3G Option 2 - Support Letter

This email originated from outside of the organization. Do not click links or open attachments unless you recognize the sender and know the content is safe.

Hi,

Please find attached my letter of support for Option 2. Please let me know if you need any additional information from me.

Thanks for your service,

Paul Echart

## GASTON/GARLAND/GRAND INTERSECTION; OPTION #2

Dear TxDOT,

My name is Paul Echart and I am a local resident impacted by the decisions made relating to the Gaston/Garland/Grand intersection. I am writing you today to let you know my opinion on the proposed changes at the Garland/Gaston/Grand ("3G") intersection. We would like to inform you of our support of the process (and subsequent result) surrounding the improvement to the 3G intersection. We believe that the public input process was fair, transparent, and that the result ("Option 2") is representative of the feedback provided by the public from those meetings. We further understand the following:

### There were 4 public input meetings dating back to May 2016

- These meetings were advertised through direct mail campaigns to nearby residents, posted on social media, neighborhood association pages, and covered by the Lakewood Advocate
- We feel that adequate notice/coverage was provided by the various groups invalved

### "Option 2" was selected by residents who took the time to go to the public input meetings beginning back in 2016

- 70% (14 of 20) of the tables chose some version of the "Reverse-T" intersection (8 tables chose Option 2, 3 tables chose Option 4, and 3 tables chose Option 5)
- 25% (5 of 20) of the tables voted for Option 1
- "Option 1" was among the 5 options presented the first time, but was not selected

### Option 1 would increose the wait time at 3G by 3-4x over Option 2

 This will result in people cutting down side streets and overfilling neighborhood streets that were not intended to support the level of traffic

### 70% of the morning traffic currently takes Gaston from Garland

 TxDOT has studied Option 1 and Option 2 and does not anticipate any additional traffic being driven onto Gaston from Garland as a result of Option 2 versus Option 1

We support the decision that has been made by the public and TxDOT through the public input process, which is "Option 2".

Please do not delay this much needed enhancement to the 3G intersection any further and continue the process that was selected by local residents during the public input meetings.

Thank you,

**Email to TxDOT:** 

Mail to TxDOT: TxDOT Dallas District Office - 4777 East Highway 80, Mesquite, Texas 75150

From: Michelle Raglon < Michelle.Raglon@txdot.gov>

Sent: Tuesday, November 27, 2018 6:12 PM

To:

Cc:Lani Marshall; Joshua GeyerSubject:FW: 3G Option 2 - Support Letter

**Attachments:** scan0021.pdf

Mr. Baldwin, I am forwarding your email to the project team to include in the official public hearing record.

Thank you for your participation.

Regards, Michelle

### Michelle Raglon

Public Information Officer PIO Team Lead TxDOT Dallas District 214-320-4483 214-717-3347

www.txdot.gov www.keepitmovingdallas.com @TxDOTDallas

From: Robert Baldwin

Sent: Tuesday, November 27, 2018 5:51 PM

To: Michelle Raglon; Mark.Clayton@dallascityhall.com; johnson4texas@gmail.com

Subject: 3G Option 2 - Support Letter

This email originated from outside of the organization. Do not click links or open attachments unless you recognize the sender and know the content is safe.

Hi,

Please find attached my letter of support for Option 2. Please let me know if you need any additional information from me.

Thanks for your service,

Robert Baldwin

## GASTON/GARLAND/GRAND INTERSECTION; OPTION #2

Dear TxDOT,

My name is Robert Baldwin and I am a local resident and business owner impacted by the decisions made relating to the Gaston/Garland/Grand intersection. I am writing you today to let you know my opinion on the proposed changes at the Garland/Gaston/Grand ("3G") intersection. We would like to inform you of our support of the process (and subsequent result) surrounding the improvement to the 3G intersection. We believe that the public input process was fair, transparent, and that the result ("Option 2") is representative of the feedback provided by the public from those meetings. We further understand the following:

### There were 4 public input meetings dating back to May 2016

- o These meetings were advertised through direct mail campaigns to nearby residents, posted on social media, neighborhood association pages, and covered by the Lakewood Advocate
- We feel that adequate notice/coverage was provided by the various groups involved

### "Option 2" was selected by residents who took the time to go to the public input meetings beginning back in 2016

- 70% (14 of 20) of the tables chose some version of the "Reverse-T" intersection (8 tables chose Option 2, 3 tables chose Option 4, and 3 tables chose Option 5)
- o 25% (5 of 20) of the tables voted for Option 1
- "Option 1" was among the 5 options presented the first time, but was not selected

### Option 1 would increase the wait time at 3G by 3-4x aver Option 2

 This will result in people cutting down side streets and overfilling neighborhood streets that were not intended to support the level of traffic

### 70% of the morning traffic currently takes Gaston fram Garland

 TxDOT has studied Option 1 and Option 2 and does not anticipate any additional traffic being driven anto Gaston from Garland as a result of Option 2 versus Option 1

We support the decision that has been made by the public and TxDOT through the public input process, which is "Option 2".

Please do not delay this much needed enhancement to the 3G intersection any further and continue the process that was selected by local residents during the public input meetings.

Thank you, Lobutt Daldw

Email to TxDOT:

Mail to TxDOT: TxDOT Dallas District Office - 4777 East Highway 80, Mesquite, Texas 75150

From: Lani Marshall < Lani.Marshall@txdot.gov>
Sent: Thursday, November 29, 2018 3:32 PM

To: Andy Mormon

**Cc:** Christine Polito; Michelle Raglon; Joshua Geyer

Subject:RE: TXDOT 3G Support for Option 1Attachments:A Mormon TXDOT 3G Option 1.pdf

Mr. Mormon,

Thank you for taking the time and providing us with your comments. Please note that it will be included in the official project documentation.

Sincerely,

Lani Marshall



Lani Marshall, P.E., LEED AP Project Delivery Office/Schematics Development Supervisor (214)319-6585 (Direct)

From: Andy Mormon

Sent: Wednesday, November 28, 2018 1:54 PM

To: Lani Marshall

Subject: TXDOT 3G Support for Option 1

This email originated from outside of the organization. Do not click links or open attachments unless you recognize the sender and know the content is safe.

A Texas Department of Transportation (TxDOT) message

#EndTheStreakTX



### **PUBLIC HEARING COMMENT FORM**

**Proposed Intersection Improvement** State Highway (SH) 78 (Garland Road/East Grand Avenue) at Gaston Avenue Dallas County, Texas CSJ: 0009-02-067 November 13, 2018

The Texas Department of Transportation is seeking your comments on the proposed project. All written comments are welcome. All written comments must be postmarked by November 28, 2018.

RETURN:

**TXDOT DALLAS DISTRICT OFFICE** 

ATTN: LANI MARSHALL, P.E., CSJ 0009-02-067, SH 78

4777 E. U.S. HIGHWAY 80

MESQUITE, TEXAS 75150-6643

D	ease	Drint
Г	casc	FILL

Please Print
I support Option #1
I am an East Dallas Resident and I oppose Option #2 as the 3G intersection re-development plan. Option #2 will direct additional commuter traffic into our neighborhood, causing cut through traffic
on our streets and endangering the safety of our families.
Option #1 is the best choice for all of East Dallas because it maintains a straight alignment for Garland/Grand and better balances traffic volumes through the intersection.
Thank you,
(Per Texas Transportation Code, §201.811(a)(5)): check each of the following boxes that apply to you:
☐ I am employed by TxDOT
☐ I do business with TxDOT
☐ I could benefit monetarily from the project or other item about which I am commenting
The environmental review, consultation, and other actions required by applicable Federal environmental laws for this project are being, or have been, carried-out by TxDOT pursuant to 23 U.S.C. 327 and a Memorandum of Understanding dated December 16, 2014, and executed by FHWA and TxDOT.
NAME: Andy Mormon
Address:
CITY: STATE: 7101

From: Lani Marshall < Lani.Marshall@txdot.gov>
Sent: Thursday, November 29, 2018 3:06 PM

**To:** David Turner

**Cc:** Christine Polito; Michelle Raglon; Joshua Geyer

**Subject:** RE: Public Hearing Comment Form: CSJ0009-02-067, SH78

Mr. Turner,

Thank you for taking the time and providing us with your comments. Please note that it will be included in the official project documentation.

Sincerely,

Lani Marshall



Lani Marshall, P.E., LEED AP Project Delivery Office/Schematics Development Supervisor (214)319-6585 (Direct)

From: David Turner

Sent: Wednesday, November 28, 2018 9:30 PM

To: Lani Marshall

Subject: Public Hearing Comment Form: CSJ0009-02-067, SH78

This email originated from outside of the organization. Do not click links or open attachments unless you recognize the sender and know the content is safe.

Texas Department of Transportation PUBLIC HEARING COMMENT FORM

State Highway (SH) 78 (Garland Road/East Grand Avenue) at Gaston Avenue Dallas County, Texas CSJ: 0009-02-067 November 13, 2018

### **COMMENTS:**

I oppose Option 2 for the 3-G intersection (Gaston, Garland, and Grand).

Gaston was never intended to be a highway but rather an residential city road. It makes more sense to encourage the traffic to continue down Grand and connect with I-30.

Option 2 re-aligns Garland Road directly onto Gaston Avenue, diverting a larger proportion of traffic unto Gaston.

Option 2 removes the straight alignment of Garland/Grand and thereby impedes direct access to I-30, South Dallas, and Downtown.

Option 2 forces drivers who wish to remain on Grand and reach I-30 to take a left turn to do so.

Option 2 encourages commercial trucks wishing to reach I-30 and and Downtown to leave SH78, a designated truck route, and take Gaston Avenue, a smaller roadway that is not a truck route.

I support Option 1 which would funnel more traffic down the Garland/Grand corridor to I-30, thereby mitigating the traffic flow unto Gaston.

NAME: Arthur David Turner
ADDRESS:
CITY:
•
A Texas Department of Transportation (TxDOT) message
#EndTheStreakTX
" = IId I IIOO CI CUITI X

From: Lani Marshall <Lani.Marshall@txdot.gov>
Sent: Thursday, November 29, 2018 3:29 PM

**To:** Cecile Grady

**Cc:** Christine Polito; Michelle Raglon; Joshua Geyer

Subject:RE: Statement of SupportAttachments:SH 78 at Gaston Avenue.pdf

Ms. Grady,

Thank you for sending us NCTCOG's letter of support on our project. Please note that it will be included in the official project documentation.

Sincerely,

Lani Marshall



Lani Marshall, P.E., LEED AP Project Delivery Office/Schematics Development Supervisor (214)319-6585 (Direct)

From: Cecile Grady [mailto:CGrady@nctcog.org] Sent: Wednesday, November 28, 2018 2:50 PM

To: Lani Marshall

Subject: FW: Statement of Support

This email originated from outside of the organization. Do not click links or open attachments unless you recognize the sender and know the content is safe.

Please find attached a statement of support regarding SH 78 at Gaston Avenue.

Thank you,

Cíle Grady

Senior Administrative Assistant
North Central Texas Council of Governments
616 Six Flags Drive I Arlington, TX 76011
817.695.9250 I 817.640.3028 Fax
cgrady@nctcog.org

Find us on social media













### METROPOLITAN PLANNING ORGANIZATION

FOR THE DALLAS-FORT WORTH REGION



# Statement of Support SH 78 at Gaston Avenue

Submitted by the Regional Transportation Council and the North Central Texas Council of Governments, together serving as the Metropolitan Planning Organization for the Dallas-Fort Worth area, on November 28, 2018

SH 78 at Gaston Avenue is a key juncture that serves as a principal connection for local commuters and provides access to several key highways and transportation facilities. The reconfiguration of this intersection will help to address already congested conditions on area roadways. The proposed intersection at SH 78 and Gaston Avenue will improve traffic operations and mobility between these two facilities. The intersection is designed to include adding turning lanes and bicycle and pedestrian accommodations, which will also serve to benefit local commuters.

The recommended vehicular improvements to this intersection are consistent with Mobility 2045: The Metropolitan Transportation Plan for North Central Texas, which was adopted by the Regional Transportation Council in June 2018 and received a positive determination of air quality conformity from the Federal Highway Administration in November 2018. Mobility 2045 also reflects planned bicycle accommodations along roadways in the area as recommended by the City of Dallas Bike Plan and the Garland Road Vision Study (November 2010), both of which were joint planning efforts between the city of Dallas and the North Central Texas Council of Governments (NCTCOG).

NCTCOG requests that review be given related to compliance with American Association of State Highway and Transportation Officials guidance to implement safe and comfortable accommodations for bicyclists in urban areas with higher volumes and speeds of vehicular traffic, which may include an on-street striped bicycle lane (clear width of 5 ft.) and/or an off-street shared-use sidepath (minimum width of 10-14 feet). Additionally, to improve the comfort and safety of non-motorized roadway users, the maximum utilization of potential buffer space (minimum 4 ft. to 6 ft.) between the back of curb and sidewalks and/or sidepaths should be considered per the Texas Department of Transportation's Roadway Design Manual (specifically, Chapter 2, Section 6, pages 2-36 of the 2018 edition regarding Sidewalk and Pedestrian Elements) in locations where these accommodations are not barrier-separated from the roadway.

Because of the critical nature of this project, the North Central Texas Council of Governments is willing to provide any assistance in the planning, design, and implementation of this project.

### Contact:

Amanda Wilson, AICP Public Involvement Manager (817) 695-9284 awilson@nctcog.org Samuel Simmons Transportation Planner (817) 704-2523 ssimmons@nctcog.org

---

### **About the Regional Transportation Council**

The Regional Transportation Council (RTC) of the North Central Texas Council of Governments has served as the Metropolitan Planning Organization (MPO) for regional transportation planning in the Dallas-Fort Worth area since 1974. The MPO works in cooperation with the region's transportation providers to address the complex transportation needs of the rapidly growing metropolitan area. The 12-county Dallas-Fort Worth Metropolitan Planning Area includes Collin, Dallas, Denton, Ellis, Hunt, Hood, Johnson, Kaufman, Parker, Rockwall, Tarrant and Wise counties. The RTC's 44 members include local elected or appointed officials from the metropolitan area and representatives from each of the area's transportation providers. More information can be found at <a href="https://www.nctcog.org">www.nctcog.org</a>.

### **About the North Central Texas Council of Governments**

The North Central Texas Council of Governments (NCTCOG) is a voluntary association of local governments established in 1966 to assist local governments in planning for common needs, cooperating for mutual benefit, and coordinating for sound regional development. NCTCOG's purpose is to strengthen both the individual and collective power of local governments and to help them recognize regional opportunities, eliminate unnecessary duplication, and make joint decisions. NCTCOG serves a 16-county region of North Central Texas, which is centered around the two urban centers of Dallas and Fort Worth. Currently, NCTCOG has 240 member governments including 16 counties, 170 cities, 24 school districts, and 30 special districts.

From: Lani Marshall <Lani.Marshall@txdot.gov>
Sent: Thursday, November 29, 2018 3:49 PM

To: CRehberger

**Cc:** Michelle Raglon; Christine Polito; Joshua Geyer

**Subject:** RE: Public Hearing Comment Form

**Attachments:** Comments.pdf

Mr. Rehberger,

Thank you for taking the time and providing us with your comments. Please note that it will be included in the official project documentation.

Sincerely,

Lani Marshall



Lani Marshall, P.E., LEED AP Project Delivery Office/Schematics Development Supervisor (214)319-6585 (Direct)

From: CRehberger

Sent: Wednesday, November 28, 2018 9:36 AM

To: Lani Marshall

Subject: Public Hearing Comment Form

This email originated from outside of the organization. Do not click links or open attachments unless you recognize the sender and know the content is safe.

Hello,

Attached find my comments on the proposed TxDOT Option 2 design.

Chris Rehberger



### **PUBLIC HEARING COMMENT FORM**

Proposed Intersection Improvement
State Highway (SH) 78 (Garland Road/East Grand Avenue) at Gaston Avenue
Dailes County, Texas
CSJ: 0009-02-067
November 13, 2018

The Texas Department of Transportation is seeking your comments on the proposed project. All written comments are welcome. All written comments must be postmarked by November 28, 2018.

I oppose TxDOT's current Option 2 design because it disrupts the current balance of traffic between Gaston and Grand. Specifically, I am opposed to the current plan because:

- Option 2 re-aligns Garland Road directly onto Gaston Avenue, making Gaston the more accessible route and directing a larger proportion of traffic onto it.
- It removes the straight alignment of Garland/Grand and thereby impedes direct access to I-30, South Dallas
  and Downtown.
- It forces drivers who wish to remain on Grand and reach I-30 to take a left turn to do so.
- It removes a full lane of traffic from Garland to Grand through the intersection, thereby disproportionally burdening Gaston Avenue.
- It encourages commercial trucks wishing to reach I-30 and Downtown to leave SH78 a designated truck
  route and take Gaston Avenue, a smaller roadway that is NOT a truck route.

Option 2 was selected by 71 individuals who do not represent all of the affected stakeholders and neighbor-hoods. Option 2 is not a community preferred plan because TxDOT has NOT to considered the impact that this project will have on the surrounding community.

(Per Texas Transportation Code, §201.811(a)(5)): check each of the following boxes that apply to you:

ADDRESS

CITY:

□ I am employed by TxDOT

U I do business with IXDQ1				
<ul> <li>i could benefit monetarily from the</li> </ul>	ne project or other ite	m about which I ar	m commenting	
The environmental review, consulta project are being, or have been	, carried-out by TxD	OT pursuant to :	23 U.S.C. 327	
Understanding dated December 16	i, 2014, and executed	by FHWA and TxL	DOT.	
	clair	Dallance		

From: Lani Marshall <Lani.Marshall@txdot.gov>
Sent: Thursday, November 29, 2018 3:11 PM

**To:** Christopher Wells

**Cc:** Christine Polito; Michelle Raglon; Joshua Geyer

Subject:RE: C. Wells opposition to Option 2Attachments:TxDOT\_Comment\_Report (C. Wells).pdf

Mr. Wells,

Thank you for taking the time and providing us with your comments. Please note that it will be included in the official project documentation.

Sincerely,

Lani Marshall



Lani Marshall, P.E., LEED AP Project Delivery Office/Schematics Development Supervisor (214)319-6585 (Direct)

From: Christopher Wells

Sent: Wednesday, November 28, 2018 3:53 PM

To: Lani Marshall

Cc: Philip.kingston@dallascityhall.gov Subject: C. Wells opposition to Option 2

This email originated from outside of the organization. Do not click links or open attachments unless you recognize the sender and know the content is safe.

Dear Ms. Marshall.

I am a new homeowner on Gaston Ave., in one of the historic homes on this once-grand street. It is a beautiful old part of Dallas, with many friendly neighbors and a wonderful spirit of devotion to the common good of our beloved city.

I am delighted to be here, but saddened by the considerable traffic noise especially during rush hour in the morning and evening. If there were some way to lessen the traffic, it would redound very much to the good of the neighborhood--which houses, of course, many others in the apartments that dot Gaston Ave. We are keen to make this neighborhood ever-more friendly to walkers and bikers, as well as children.

I am delighted to see Dallas growing the way that it is, and proud of the Texas economy that is attracting so many businesses and workers here. To this end, the expansion of highways and creation of new ones, built in the proper places, is very much to the good. To my mind, Option 1 will be vastly preferable on precisely these grounds, by guiding more drivers to I-30, which is built to purpose--as poor old Gaston Avenue is not.

Please find attached the pertinent comment form with my particulars.

I am copying our local council member Mr. Kingston.

If either of you would like to be in touch, please do not hesitate to call me on my cell phone: (574) 323-7095.


Gratefully yours,

Christopher Wells

Christopher Wells, PhD **Executive Director and Editor** The Living Church Foundation



in Milwaukee (business office)



A Texas Department of Transportation (TxDOT) message





### PUBLIC HEARING COMMENT FORM

Proposed Intersection Improvement
State Highway (SH) 78 (Garland Road/East Grand Avenue) at Gaston Avenue
Dallas County, Texas
CSJ: 0009-02-067
November 13, 2018

The Texas Department of Transportation is seeking your comments on the proposed project. All written comments are welcome.

All written comments must be postmarked by November 28, 2018.

I oppose TxDOT's current Option 2 design because it disrupts the current balance of traffic between Gaston and Grand. Specifically, I am opposed to the current plan because:

- Option 2 re-aligns Garland Road directly onto Gaston Avenue, making Gaston the more accessible route and directing a larger proportion of traffic onto it.
- It removes the straight alignment of Garland/Grand and thereby impedes direct access to I-30, South Dallas and Downtown.
- · It forces drivers who wish to remain on Grand and reach I-30 to take a left turn to do so.
- It removes a full lane of traffic from Garland to Grand through the intersection, thereby disproportionally burdening Gaston Avenue.
- It encourages commercial trucks wishing to reach I-30 and Downtown to leave SH78 a designated truck route – and take Gaston Avenue, a smaller roadway that is NOT a truck route.

Option 2 was selected by 71 individuals who do not represent all of the affected stakeholders and neighbor-hoods. Option 2 is not a community preferred plan because TxDOT has NOT to considered the impact that this project will have on the surrounding community.

(Per Texas Transportation Code, §201.811(a)(5)): check each of the following boxes that apply to you:
☐ I am employed by TxDOT
☐ I do business with TxDOT
I could benefit monetarily from the project or other item about which I am commenting
The second of th

The environmental review, consultation, and other actions required by applicable Federal environmental laws for this project are being, or have been, carried-out by TxDOT pursuant to 23 U.S.C. 327 and a Memorandum of Understanding dated December 16, 2014, and executed by FHWA and TxDOT.

NAME: Christopher Wel	ls	
ADDRESS:		
CITY:		-

From: Lani Marshall <Lani.Marshall@txdot.gov>
Sent: Wednesday, November 28, 2018 5:42 PM

**To:** Denise Turner

Cc:Rene Schmidt; Christine Polito; Michelle Raglon; Joshua GeyerSubject:RE: Public Hearing Comment Form CJS0009-02-067, SH78

Ms. Turner,

Thank you for taking the time and providing us with your comments. Please note that it will be included in the official project documentation.

Sincerely,

Lani Marshall



Lani Marshall, P.E., LEED AP Project Delivery Office/Schematics Development Supervisor (214)319-6585 (Direct)

From: Denise Turner

Sent: Wednesday, November 28, 2018 4:14 PM

To: Lani Marshall Cc: Rene Schmidt

Subject: Public Hearing Comment Form CJS0009-02-067, SH78

This email originated from outside of the organization. Do not click links or open attachments unless you recognize the sender and know the content is safe.

Texas Department of Transportation PUBLIC HEARING COMMENT FORM

State Highway (SH) 78 (Garland Road/East Grand Avenue) at Gaston Avenue Dallas County, Texas CSJ: 0009-02-067 November 13, 2018

**COMMENTS:** 

I oppose Option 2 for the 3-G intersection (Gaston, Garland, and Grand).

Gaston was never intended to be a highway but rather an residential city road. It makes more sense to encourage the traffic to continue down Grand and connect with I-30.

Option 2 re-aligns Garland Road directly onto Gaston Avenue, diverting a larger proportion of traffic unto Gaston.

Option 2 removes the straight alignment of Garland/Grand and thereby impedes direct access to I-30, South Dallas, and Downtown.

Option 2 forces drivers who wish to remain on Grand and reach I-30 to take a left turn to do so.

Option 2 encourages commercial trucks wishing to reach I-30 and and Downtown to leave SH78, a designated truck route, and take Gaston Avenue, a smaller roadway that is not a truck route.

I support Option 1 which would funnel more traffic down the Garland/Grand corridor to I-30, thereby mitigating the traffic flow unto Gaston.

NAME: Denise Steen Turner

A Texas Department of Transportation (TxDOT) message



From: Lani Marshall <Lani.Marshall@txdot.gov>
Sent: Thursday, November 29, 2018 3:57 PM

To: James Sims

**Cc:** Christine Polito; Michelle Raglon; Joshua Geyer

Subject:RE: I support 3G Option #1Attachments:SIMS TXDOT 3G Option 1.pdf

Mr. Sims,

Thank you for taking the time and providing us with your comments. Please note that it will be included in the official project documentation.

Sincerely,

Lani Marshall



Lani Marshall, P.E., LEED AP Project Delivery Office/Schematics Development Supervisor (214)319-6585 (Direct)

From: James Sims

Sent: Tuesday, November 27, 2018 4:44 PM

To: Lani Marshall

Subject: Re: I support 3G Option #1

This email originated from outside of the organization. Do not click links or open attachments unless you recognize the sender and know the content is safe.

Please find attached my comment form for 3G Option #1

\_\_

Thanks, James Sims



### **PUBLIC HEARING COMMENT FORM**

**Proposed Intersection Improvement** State Highway (SH) 78 (Garland Road/East Grand Avenue) at Gaston Avenue Dallas County, Texas CSJ: 0009-02-067 November 13, 2018

The Texas Department of Transportation is seeking your comments on the proposed project. All written comments are welcome. All written comments must be postmarked by November 28, 2018.

RETURN:

**TXDOT DALLAS DISTRICT OFFICE** 

ATTN: LANI MARSHALL, P.E., CSJ 0009-02-067, SH 78

4777 E. U.S. HIGHWAY 80

MESQUITE, TEXAS 75150-6643

Please Print	
support Option #1	
am a East Dallas Resident and I oppose Option #2 as the 3G intersection re-development Option #2 will direct additional commuter traffic into our neighborhood, causing cut through to	plan. raffic
on our streets and endangering the safety of our families.	
Option #1 is the best choice for all of East Dallas because it maintains a straight alignment for Garland/Grand and better balances traffic volumes through the intersection.	or
Thank you,	
Per Texas Transportation Code, §201.811(a)(5)): check each of the following boxes that apply to you:	
☐ I am employed by TxDOT	
I do business with TxDOT	
I could benefit monetarily from the project or other item about which I am commenting	
The environmental review, consultation, and other actions required by applicable Federal environmental laws project are being, or have been, carried-out by TxDOT pursuant to 23 U.S.C. 327 and a Memoranc Understanding dated December 16, 2014, and executed by FHWA and TxDOT.	
NAME: James Sims	
Address:	
CITY: STATE: 7IP:	

From: Lani Marshall <Lani.Marshall@txdot.gov>
Sent: Thursday, November 29, 2018 3:39 PM

To: Joel Dons

**Cc:** Christine Polito; Michelle Raglon; Joshua Geyer

**Subject:** RE: Comments on Gaston - Option 2

**Attachments:** Comment Form\_JDons.pdf

Mr. Dons,

Thank you for taking the time and providing us with your comments. Please note that it will be included in the official project documentation.

Sincerely,

Lani Marshall



Lani Marshall, P.E., LEED AP Project Delivery Office/Schematics Development Supervisor (214)319-6585 (Direct)

From: Joel Dons

Sent: Wednesday, November 28, 2018 12:19 PM To: michael.rogers@dallascityhall.com; Lani Marshall

Subject: Comments on Gaston - Option 2

This email originated from outside of the organization. Do not click links or open attachments unless you recognize the sender and know the content is safe.

See attached

Thank you, -joel



### PUBLIC HEARING COMMENT FORM

Proposed Intersection Improvement
State Highway (SH) 78 (Garland Road/East Grand Avenue) at Gaston Avenue
Dallas County, Texas
CSJ: 0009-02-067
November 13, 2018

The Texas Department of Transportation is seeking your comments on the proposed project. All written comments are welcome. All written comments must be postmarked by November 28, 2018.

I oppose TxDOT's current Option 2 design because it disrupts the current balance of traffic between Gaston and Grand. Specifically, I am opposed to the current plan because:

- Option 2 re-aligns Garland Road directly onto Gaston Avenue, making Gaston the more accessible route and directing a larger proportion of traffic onto it.
- It removes the straight alignment of Garland/Grand and thereby impedes direct access to I-30, South Dallas and Downtown.
- It forces drivers who wish to remain on Grand and reach I-30 to take a left turn to do so.
- It removes a full lane of traffic from Garland to Grand through the intersection, thereby disproportionally burdening Gaston Avenue.
- It encourages commercial trucks wishing to reach I-30 and Downtown to leave SH78 a designated truck route and take Gaston Avenue, a smaller roadway that is NOT a truck route.

Option 2 was selected by 71 individuals who do not represent all of the affected stakeholders and neighbor-hoods. Option 2 is not a community preferred plan because TxDOT has NOT to considered the impact that this project will have on the surrounding community.

(Per Texas Transportation Code, §201.811(a)(5)): check each of the following boxes that apply to you:

□ I am employed by TxDOT

I do business with TxDOT
☐ I could benefit monetarily from the project or other item about which I am commenting
The environmental review, consultation, and other actions required by applicable Federal environmental laws for this project are being, or have been, carried-out by TxDOT pursuant to 23 U.S.C. 327 and a Memorandum of Understanding dated December 16, 2014, and executed by EHWA and TxDOT.
NAME:
Address:

From: Lani Marshall <Lani.Marshall@txdot.gov>
Sent: Thursday, November 29, 2018 3:14 PM

**To:** adjust CHIRO

**Cc:** Christine Polito; Michelle Raglon; Joshua Geyer

Subject:RE: 3G Option 2Attachments:Garland Gaston.pdf

Mr. Botefuhr,

Thank you for taking the time and providing us with two more comments. Please note that they will be included in the official project documentation.

Sincerely,

Lani Marshall



Lani Marshall, P.E., LEED AP Project Delivery Office/Schematics Development Supervisor (214)319-6585 (Direct)

From: adjust CHIRO


Sent: Wednesday, November 28, 2018 3:35 PM

To: Lani Marshall Subject: 3G Option 2


This email originated from outside of the organization. Do not click links or open attachments unless you recognize the sender and know the content is safe.



The information contained in this message and any attachments is intended only for the use of the individual or entity to which it is addressed, and may contain information that is PRIVILEGED, CONFIDENTIAL, and exempt from disclosure under applicable law. If you are not the intended recipient, you are prohibited from copying, distributing, or using the information. Please contact 214.922.8844 or immediately by return e-mail and delete the original message from your system.



A Texas Department of Transportation (TxDOT) message



# GARLAND/GASTON/GRAND ("3G") INTERSECTION Support for Preferred Option 2

We support the process (and subsequent result) surrounding the improvement to the Gaston/Garland/Grand ("3G") intersection in East Dallas. We believe that the public input process was fair, transparent, and that the result ("Option 2") is representative of the feedback provided by the public from those meetings. We further understand the following:

- Option 2 is half \$1 million cheaper than what the LCFRT (distracting yard sign campaign) is advocating for.
- Option 2 has the largest green space to enhance beautification of the gateway to our area whereas the LCFRT is advocating for smaller green space at 3G.
- Option 2 has the shortest crosswalks thus making pedestrian/cyclist navigation less dangerous while the option 1 creates "islands" in the middle of the intersection where people will be stranded during the 5 traffic light cycles.
- Option 2 has fewer traffic light cycles (3 compared to 5 with LCRFT's option 1), thus making it
  more efficient for automobiles AND safer for pedestrians. MORE traffic lights make it MORE
  complicated for everyone!
- Option 2 has less waiting time for drivers [3.1 seconds as opposed to 30.5 seconds with LCRFT's option 1 (8.1 seconds currently)]. Once more, with a 30.5 second delay (over 3 times more than what it is now!) that the LCFRT advocates, it will inevitably force traffic from Gar and Road to start using Winsted as a reliever route. Thereby increasing traffic on Loving, White Rock Road, Lakeshore, and the entire Lakewood neighborhood near White Rock Lake.
- "Option 2" was selected by residents, businesses, and stakeholders who took the time to go to the public input meetings beginning back in 2016
- 70% (14 of 20) of the tables at the public meetings chose some version of the "Reverse-T" intersection (8 tables chose Option 2, 3 tables chose Option 4, and 3 tables chose Option 5)
- The natural flow shows that 70% of current morning traffic takes Gaston from Garland
- TxDOT has studied Option 1 and Option 2 and does not anticipate any additional traffic being driven onto Gaston from Garland as a result of Option 2 versus Option 1.

Please do not delay this much needed enhancement to the 3G intersection any further and allow TxDOT to continue the process that was selected by your constituents during the public input meetings.

We support the process that led to the decision that was made by the public and TxDOT through the public input process (also known as "Option 2").

Thank you	
Signed: 121/1/12/1/1/	
Address:	

# GARLAND/GASTON/GRAND ("3G") INTERSECTION Support for Preferred Option 2

We support the process (and subsequent result) surrounding the improvement to the Gaston/Garland/Grand ("3G") intersection in East Dallas. We believe that the public input process was fair, transparent, and that the result ("Option 2") is representative of the feedback provided by the public from those meetings. We further understand the following:

- Option 2 is half \$1 million cheaper than what the LCFRT (distracting yard sign campaign) is advocating for.
- Option 2 has the largest green space to enhance beautification of the gateway to our area whereas the LCFRT is advocating for smaller green space at 3G.
- Option 2 has the shortest crosswalks thus making pedestrian/cyclist navigation less dangerous
  while the option 1 creates "islands" in the middle of the intersection where people will be
  stranded during the 5 traffic light cycles.
- Option 2 has fewer traffic light cycles (3 compared to 5 with LCRFT's option 1), thus making it
  more efficient for automobiles AND safer for pedestrians. MORE traffic lights make it MORE
  complicated for everyone!
- Option 2 has less waiting time for drivers [3.1 seconds as opposed to 30.5 seconds with LCRFT's option 1 (8.1 seconds currently)]. Once more, with a 30.5 second delay (over 3 times more than what it is now!) that the LCFRT advocates, it will inevitably force traffic from Garland Road to start using Winsted as a reliever route. Thereby increasing traffic on Loving, White Rock Road, Lakeshore, and the entire Lakewood neighborhood near White Rock Lake.
- "Option 2" was selected by residents, businesses, and stakeholders who took the time to go to the public input meetings beginning back in 2016
- 70% (14 of 20) of the tables at the public meetings chose some version of the "Reverse-T" intersection (8 tables chose Option 2, 3 tables chose Option 4, and 3 tables chose Option 5)
- The natural flow shows that 70% of current morning traffic takes Gaston from Garland
- TxDOT has studied Option 1 and Option 2 and does not anticipate any additional traffic being driven onto Gaston from Garland as a result of Option 2 versus Option 1.

Please do not delay this much needed enhancement to the 3G intersection any further and allow TxDOT to continue the process that was selected by your constituents during the public input meetings.

We support the process that led to the decision that was made by the public and TxDOT through the public input process (also known as "Option 2").

pagine impac process forse interior as a pariori a fi
Thank you
Signed: //
Address:

From: Lani Marshall <Lani.Marshall@txdot.gov>
Sent: Thursday, November 29, 2018 3:44 PM

To: Kohl, Jillian

**Cc:** Christine Polito; Michelle Raglon; Joshua Geyer

**Subject:** RE: Gaston/Garland/Grand intersection: Oppose Option 2

**Attachments:** 2464\_001.pdf

Mr. & Mrs. Kohl,

Thank you for taking the time and providing us with your comments. Please note that it will be included in the official project documentation.

Sincerely,

Lani Marshall



Lani Marshall, P.E., LEED AP Project Delivery Office/Schematics Development Supervisor (214)319-6585 (Direct)

From: Kohl, Jillian

Sent: Wednesday, November 28, 2018 11:14 AM

To: Lani Marshall

Subject: Gaston/Garland/Grand intersection: Oppose Option 2

This email originated from outside of the organization. Do not click links or open attachments unless you recognize the sender and know the content is safe.

Jonathan and Jillian Kohl

Jillian Kohl

Associate Marketing Leader

GFF



### Facebook | Twitter | Instagram

"This e-mail and any attachments contain confidential and privileged information. If you are NOT the intended recipient, please notify the sender promptly by return e-mail and delete this message and any attachments. Any action taken with this message by persons other than the intended recipient is prohibited. By the use of any attachment, the intended recipient accepts all risks associated with such use, including unintended electronic viruses and will indemnify GFF from any claim of damage arising from use or transfer of the attachment. Certain attachments are copyrighted instruments of service of GFF and governed by the requirements of the AIA documents."

A Texas Department of Transportation (TxDOT) message

#EndTheStreakTX



### **PUBLIC HEARING COMMENT FORM**

Proposed Intersection Improvement
State Highway (SH) 78 (Garland Road/East Grand Avenue) at Gaston Avenue
Dallas County, Texas
CSJ: 0009-02-067
November 13, 2018

The Texas Department of Transportation is seeking your comments on the proposed project. All written comments are welcome. **All written comments must be postmarked by November 28, 2018.** 

I oppose TxDOT's current Option 2 design because it disrupts the current balance of traffic between Gaston and Grand. Specifically, I am opposed to the current plan because:

- Option 2 re-aligns Garland Road directly onto Gaston Avenue, making Gaston the more accessible route and directing a larger proportion of traffic onto it.
- It removes the straight alignment of Garland/Grand and thereby impedes direct access to I-30, South Dallas and Downtown.
- It forces drivers who wish to remain on Grand and reach I-30 to take a left turn to do so.
- It removes a full lane of traffic from Garland to Grand through the intersection, thereby disproportionally burdening Gaston Avenue.
- It encourages commercial trucks wishing to reach I-30 and Downtown to leave SH78 a designated truck route and take Gaston Avenue, a smaller roadway that is NOT a truck route.

Option 2 was selected by 71 individuals who do not represent all of the affected stakeholders and neighborhoods. Option 2 is not a community preferred plan because TxDOT has NOT to considered the impact that this project will have on the surrounding community.

(Per Texas Transportation Code, §201.811(a)(5)); check each of the following boxes that apply to you:

•		, ,, ,,		•		
☐ I am employed by TxDOT						
☐ I do business with TxDOT						
<ul> <li>I could benefit monetarily f</li> </ul>	rom the pro	oject or other i	tem about wi	nich I am comm	enting	
The environmental review, co project are being, or have Understanding dated Decemi	been, car	rled-out by Ti	xDOT pursua	int to 23 U.S.		

NAME: JARATHAR + Jilliag Kohl
ADDRESS:
CITY:

From: Lani Marshall <Lani.Marshall@txdot.gov>
Sent: Thursday, November 29, 2018 3:33 PM

To:

Cc: Joshua Geyer; Michelle Raglon; Christine Polito

**Subject:** RE: 3G Meeting Comment Form **Attachments:** 20181128112422153.pdf

Ms. Dons,

Thank you for taking the time and providing us with your comments. Please note that it will be included in the official project documentation.

Sincerely,

Lani Marshall



Lani Marshall, P.E., LEED AP Project Delivery Office/Schematics Development Supervisor (214)319-6585 (Direct)

From: Kammie Dons

Sent: Wednesday, November 28, 2018 1:07 PM
To: Lani Marshall; michael.rogers@dallascityhall.com

Subject: 3G Meeting Comment Form

This email originated from outside of the organization. Do not click links or open attachments unless you recognize the sender and know the content is safe.

Attached.

Thank you, Kammie Dons



### PUBLIC HEARING COMMENT FORM

Proposed Intersection Improvement
State Highway (SH) 78 (Garland Road/East Grand Avenue) at Gaston Avenue
Dallas County, Texas
CSJ: 0009-02-067
November 13, 2018

The Texas Department of Transportation is seeking your comments on the proposed project. All written comments are welcome.

All written comments must be postmarked by November 28, 2018.

I oppose TxDOT's current Option 2 design because it disrupts the current balance of traffic between Gaston and Grand. Specifically, I am opposed to the current plan because:

- Option 2 re-aligns Garland Road directly onto Gaston Avenue, making Gaston the more accessible route and directing a larger proportion of traffic onto it.
- It removes the straight alignment of Garland/Grand and thereby impedes direct access to I-30, South Dallas and Downtown.
- It forces drivers who wish to remain on Grand and reach I-30 to take a left turn to do so.
- It removes a full lane of traffic from Garland to Grand through the intersection, thereby disproportionally burdening Gaston Avenue.
- It encourages commercial trucks wishing to reach I-30 and Downtown to leave SH78 a designated truck route – and take Gaston Avenue, a smaller roadway that is NOT a truck route.

Option 2 was selected by 71 individuals who do not represent all of the affected stakeholders and neighborhoods. Option 2 is not a community preferred plan because TxDOT has NOT to considered the impact that this project will have on the surrounding community.

(Per Texas Transportation Code, §201.811(a)(5)): check each of the following boxes that apply to you:

ADDRESS:

CITY:

☐ I am employed by TxDOT

I do business with TxDOT
I I could benefit monetarily from the project or other item about which I am commenting
he environmental review, consultation, and other actions required by applicable Federal environmental laws for this roject are being, or have been, carried-out by TxDOT pursuant to 23 U.S.C. 327 and a Memorandum of
nderstanding dated December 16, 2014, and executed by FHWA and TxDOT.
NAME: Janual Done

## **Chelsea Miller**

From: Lani Marshall < Lani.Marshall@txdot.gov>
Sent: Wednesday, November 28, 2018 5:50 PM

To: Kristin Boyd

**Cc:** Christine Polito; Michelle Raglon; Joshua Geyer

**Subject:** RE: 3G Comments - Kaye Dohn **Attachments:** 20181128 Kaye Dohn.pdf

Ms. Dohn,

Thank you for taking the time and providing us with your comments. Please note that it will be included in the official project documentation.

Sincerely,

Lani Marshall



Lani Marshall, P.E., LEED AP Project Delivery Office/Schematics Development Supervisor (214)319-6585 (Direct)

From: Kristin Boyd

Sent: Wednesday, November 28, 2018 4:04 PM

To: Lani Marshall

Subject: 3G Comments - Kaye Dohn

This email originated from outside of the organization. Do not click links or open attachments unless you recognize the sender and know the content is safe.



Proposed Intersection Improvement
State Highway (SH) 78 (Garland Road/East Grand Avenue) at Gaston Avenue
Dellas County, Taxas CSJ: 0009-02-067 Nevember 13, 2018

The Texas Department of Transportation is seeking your comments on the proposed project. All written comments are welcome. All written comments must be pestmerted by Nevember 28, 2018.

RETURN:

TXDOT DALLAS DISTRICT OFFICE
ATTH: LANI MARSHALL, P.E., CEJ 0009-02-067, SH 78
4777 E. U.S. HIRHWAY 80
MESQUITE, TEXAS 75250-8643

Please Print

I oppose Option 2 in its current form. It has a dual negative effect. It funnels
additional traffic through many historic residentail neighborshoods. And at
the same time it makes it harder to reach the many alternate routes, both
current and planned, along Grand to access 1-30, Fair Park, Deep Ellum and
downtown Dallas.
(Per Texas Transportation Code, §201.811(a)(5)); check each of the following boxes that apply to you:
☐ Fam employed by TxDOT
🗅 t do business with TxDOT
I could benefit monetarily from the project or other Item about which I am commenting
The environmental review, consultation, and other actions required by applicable Federal environmental laws for this

The environmental review, consultation, and other actions required by applicable Federal environmental laws for this project are being, or have been, carried-out by TxDOT pursuant to 23 U.S.C. 327 and a Memorandum of Understanding dated December 16, 2014, and executed by FHWA and TxDOT.

NAME:	Kaue	L. Dohn	 	
Aponess				-
-				-
CITY				

### **Chelsea Miller**

From: Lani Marshall <Lani.Marshall@txdot.gov>
Sent: Thursday, November 29, 2018 3:12 PM

To: Kristen Gunn

**Cc:** Christine Polito; Michelle Raglon; Joshua Geyer

Subject:RE: Gaston/Garland/Grand IntersectionAttachments:Gunn+TxDOT+Comment+Form.pdf

Ms. Gunn,

Thank you for taking the time and providing us with your comments. Please note that it will be included in the official project documentation.

Sincerely,

Lani Marshall



Lani Marshall, P.E., LEED AP Project Delivery Office/Schematics Development Supervisor (214)319-6585 (Direct)

From: Kristen Gunn

Sent: Wednesday, November 28, 2018 3:38 PM

To: Lani Marshall

Subject: Gaston/Garland/Grand Intersection

This email originated from outside of the organization. Do not click links or open attachments unless you recognize the sender and know the content is safe.

Dear Ms. Marshall,

Please find my comments attached regarding the proposed intersection improvement.

Thanks for working for the best possible Dallas!

Kristen Gunn



Proposed Intersection Improvement
State Highway (SH) 78 (Garland Road/East Grand Avenue) at Gaston Avenue
Dallas County, Texas
CSI: 0009-02-087
November 13, 2018

The Texas Department of Transportation is seeking your comments on the proposed project. All written comments are welcome. All written comments must be postmarked by November 28, 2018.

As a resident of Gaston Avenue who already finds it unsafe to turn onto her street in
normal traffic conditions, I'm writing in opposition to the proposed Option 2 for the improvement of the
intersection at Gaston, Garland and Grand. My neighbors and I believe this option will create further
adverse effects in a historic Texas neighborhood worth protecting, and that those who come after us
will regret this decision. We support Option 1 to leave Highway 78 (Garland Rd/Grand Ave) intact and
oute downtown traffic through I-30, and believe this will be better for our city as a whole.
Per Texas Transportation Code, §201.811(a)(5)): check each of the following boxes that apply to you:
☐ I am employed by TxDOT
☐ I do business with TxDOT
☐ I could benefit monetarily from the project or other item about which I am commenting
The environmental review, consultation, and other actions required by applicable Federal environmental laws for this project are being, or have been, carried-out by TxDOT pursuant to 23 U.S.C. 327 and a Memorandum of Understanding dated December 16, 2014, and executed by FHWA and TxDOT.

NAME: Kristen Gunn

. .

## **Chelsea Miller**

From: Lani Marshall <Lani.Marshall@txdot.gov>
Sent: Thursday, November 29, 2018 3:51 PM

To: Laura Booty

**Cc:** David Booty; Joshua Geyer; Michelle Raglon; Christine Polito **Subject:** RE: Proposed Intersection Improvement SH 78 at Gaston Ave.

**Attachments:** scan Gaston Garland0001.pdf

Mr. & Mrs. Booty,

Thank you for taking the time and providing us with your comments. Please note that it will be included in the official project documentation.

Sincerely,

Lani Marshall



Lani Marshall, P.E., LEED AP Project Delivery Office/Schematics Development Supervisor (214)319-6585 (Direct)

From: Laura Booty
Sent: Wednesday, November 28, 2018 9:15 AM
To: Lani Marshall; michael.rogers@dallascityhall.com

Cc: David Booty

Subject: Proposed Intersection Improvement SH 78 at Gaston Ave.

This email originated from outside of the organization. Do not click links or open attachments unless you recognize the sender and know the content is safe.

We support Option #1

My husband and I are East Dallas residents and we oppose Option #2 as the 3G intersection redevelopment plan. Option #2 will direct additional commuter traffic into our neighborhood, causing cut through traffic on our streets and endangering the safety of those of us who live here.

We support Option #1 and believe it is the best choice. This option maintains a straight alignment for Garland/Grand and better balances traffic volume through the neighborhood.

Thank you, Laura and David Booty



Proposed Intersection Improvement
State Highway (SH) 78 (Garland Road/East Grand Avenue) at Gaston Avenue
Dallas County, Texas
CSJ: 0009-02-067
November 13, 2018

The Texas Department of Transportation is seeking your comments on the proposed project. All written comments are welcome. All written comments must be postmarked by November 28, 2018.

Please Print
We are opposed to option 2. We believe breaking highway 78 into a Left-hand turn will cause more ploblems than having a straight-through Flo Additionally we believe Option 2 will divert more traffic down baston Road and we are do not want this. We believe barland Road and Grand Should be the main way to
I-30. We support Option 1.
(Per Texas Transportation Code, §201.811(a)(5)): check each of the following boxes that apply to you: ☐ I am employed by TxDOT ☐ I do business with TxDOT ☐ I could benefit monetarily from the project or other item about which I am commenting
The environmental review, consultation, and other actions required by applicable Federal environmental laws for the project are being, or have been, carried-out by TxDOT pursuant to 23 U.S.C. 327 and a Memorandum Understanding dated December 16, 2014, and executed by FHWA and TxDOT.  NAME: David + Laura Booty
ADD

### **Chelsea Miller**

From: Lani Marshall <Lani.Marshall@txdot.gov>
Sent: Thursday, November 29, 2018 3:56 PM

To: Laura Jekot

**Cc:** Christine Polito; Michelle Raglon; Joshua Geyer

**Subject:** RE: Comments regarding CSJ: 0009-02-067 SH 78 at Gaston Intersection Improvement

**Project Public Hearing** 

Ms. Jekot,

Thank you for taking the time and providing us with your comments. Please note that it will be included in the official project documentation.

Sincerely,

Lani Marshall



Lani Marshall, P.E., LEED AP Project Delivery Office/Schematics Development Supervisor (214)319-6585 (Direct)

From: Laura Jekot

Sent: Tuesday, November 27, 2018 5:18 PM

To: Lani Marshall

Subject: Comments regarding CSJ: 0009-02-067 SH 78 at Gaston Intersection Improvement Project Public Hearing

This email originated from outside of the organization. Do not click links or open attachments unless you recognize the sender and know the content is safe.

#### Lani Marshall:

I attended the meeting on November 13 regarding the 3-G intersection. I did not speak or leave my comments at the meeting but would like to express my full support of TXDoT going forward with the plan to improve this intersection.

I have lived in the neighborhood on La Vista Drive for over 20 years and I am in favor of all improvements to the intersection as drawn out in the 2nd option.

I also attended the first 3 meetings and appreciate the time and attention that was spent listening to neighbor concerns and priorities. I realize that all concerns can not be addressed by re configuring this area, but Option 2 addresses the main concerns of our neighbors: Safety, traffic flow and speed. Please add my comments to the public record.

Thank You,

#### **Chelsea Miller**

From: Lani Marshall < Lani.Marshall@txdot.gov>
Sent: Thursday, November 29, 2018 3:42 PM

To: Lila Stewart

**Cc:** Christine Polito; Michelle Raglon; Joshua Geyer

**Subject:** RE: 3G Intersection // Comments

Ms. Stewart.

Thank you for taking the time and providing us with your comments. Please note that it will be included in the official project documentation.

Sincerely,

Lani Marshall



Lani Marshall, P.E., LEED AP Project Delivery Office/Schematics Development Supervisor (214)319-6585 (Direct)

From: Lila Stewart

Sent: Wednesday, November 28, 2018 12:14 PM

To: Lani Marshall

Subject: 3G Intersection // Comments

This email originated from outside of the organization. Do not click links or open attachments unless you recognize the sender and know the content is safe.

Hi Lani~

My husband and our two kids live on Richmond meet. In the less than 7 years that we've lived in our house we've seen three people die and countless accidents in our front yard, including an upside down car in our front driveway on Christmas morning. Please do not continue to put Lakewood families at risk by adding on more traffic onto Gaston. With each death, I've called the city and asked how may people have to die for them to change Gaston, add lights, sow down traffic, anything - and with each call, I've been told that it will never happen. I guarantee you that if Option #2 passes, deaths and accidents will only increase on Gaston.

I vehemently oppose #2. In fact, I don't even think Option #1 is that great of an idea either but i's absolutely the lesser of two evils. I'd prefer to see TxDot go back to drawing board and create a Basic T intersection like most intersections in DFW.

I also think that Mark Clayton needs to recuse himself from any of the decision making process given he has personal interests in Option #2 given he lives on Buckner.

I also want it on record that the Lakewood Neighbor association has stated that they were NOT notified of any meetings prior to the January meeting earlier this year.

You simply can't put our neighborhood at risk and funnel more traffic onto an already over-served and unsafe street to cut commuters travel time by 30 seconds.

Also, it wouldn't happen overnight but if Option #2 goes through, it will fundamentally change Lakewood as we know it. We need a fair and equitable solution and Option #2 is NOT THAT.

Thank you,

Lila Stewart



Hari Mari gives 1% of every sale to help fight pediatric cancer



A Texas Department of Transportation (TxDOT) message

 ${\it \#EndTheStreakTX}$ 

## **Chelsea Miller**

From: Lani Marshall <Lani.Marshall@txdot.gov>
Sent: Thursday, November 29, 2018 3:06 PM

To: Mark Reeves

**Cc:** Christine Polito; Michelle Raglon; Joshua Geyer

**Subject:** RE: Opposition to Option 2 **Attachments:** TXDOT Comment Form.pdf

Mr. Reeves,

Thank you for taking the time and providing us with your comments. Please note that it will be included in the official project documentation.

Sincerely,

Lani Marshall



Lani Marshall, P.E., LEED AP Project Delivery Office/Schematics Development Supervisor (214)319-6585 (Direct)

From: Mark Reeves

Sent: Wednesday, November 28, 2018 6:24 PM

To: Lani Marshall

Subject: Opposition to Option 2

This email originated from outside of the organization. Do not click links or open attachments unless you recognize the sender and know the content is safe.

Ms. Marshall-

Attached please find my comment form opposing Option 2. Thank you for your consideration.

Mark Reeves



Proposed Intersection Improvement
State Highway (SH) 78 (Garland Road/East Grand Avenue) at Gaston Avenue
Dallas County, Texas CSJ: 0009-02-067 November 13, 2018

The Texas Department of Transportation is seeking your comments on the proposed project. All written comments are welcome. All written comments must be postmarked by November 28, 2018.

RETURN: TXDOT DALLAS DISTRICT OFFICE ATTN: LANI MARSHALL, P.E., CSJ 0009-02-067, SH 78 4777 E. U.S. HIGHWAY 80 MESQUITE, TEXAS 75150-6643

Please Print

I appece TX DOT'S current Option 2 design because it disrupts the current balance of traffic between Gaster and Grand, diverting a larger proportion of traffic out Gasten. This option was selected by individuals who do not represent all of the affected neighborhoods. Thank you far your consideration. I would like to see more consideration of the impact of these Changes on the surrounding community before you continue with plans for Option 2.  Per Texas Transportation Code, §201.811(a)(5)): check each of the following boxes that apply to you:  I do business with TXDOT  I could benefit monetarily from the project or other item about which I am commenting  The environmental review, consultation, and other actions required by applicable Federal environmental laws for this project are being, or have been, carried-out by TXDOT pursuant to 23 U.S.C. 327 and a Memorandum of Understanding dated December 16, 2014, and executed by FHWA and TXDOT.  NAME: Mark Reeves	Please Print	
disrupts the current bzlance of traffic between Gaster and Grand, diverting a larger proportion of traffic out Gasten. This option was selected by individuals who do not represent all of the affected neighborhoods. Thank you for your consideration. I would like to see more consideration of the impact of these Changes on the surrounding community before you continue with plans for Option 2.  Per Texas Transportation Code, §201.811(a)(5)): check each of the following boxes that apply to you:  I am employed by TXDOT  I do business with TXDOT  I could benefit monetarily from the project or other item about which I am commenting  The environmental review, consultation, and other actions required by applicable Federal environmental laws for this project are being, or have been, carried-out by TXDOT pursuant to 23 U.S.C. 327 and a Memorandum of Understanding dated December 16, 2014, and executed by FHWA and TXDOT.  NAME: Mark Teevels	I oppose TY	DOT's current Option 2 design because it
and Grand, diverting a larger proportion of traffic ant Gostan. This option was selected by individuals who do not represent all of the affected neighborhoods. Thank you for your consideration. I would like to see more consideration of the impact of these Changes on the surrounding community before you continue with plans for Option 2.  Per Texas Transportation Code. §201.811(a)(5)): check each of the following boxes that apply to you:  I am employed by TXDOT  I do business with TXDOT  I could benefit monetarily from the project or other item about which I am commenting  The environmental review, consultation, and other actions required by applicable Federal environmental laws for this project are being, or have been, carried-out by TXDOT pursuant to 23 U.S.C. 327 and a Memorandum of Understanding dated December 16, 2014, and executed by FHWA and TXDOT.  NAME:  Mark Reevels	disrupts the	current balance of traffic between Gaston
Gostan. This option was selected by individuals who do not represent all of the affected neighborhoods. Thank you for your consideration. I would like to see more consideration of the impact of these Changes on the surrounding community before you continue with plans for Option 2.  Per Texas Transportation Code. §201.811(a)(5)): check each of the following boxes that apply to you:  I am employed by TXDOT  I do business with TXDOT  I could benefit monetarily from the project or other item about which I am commenting  The environmental review, consultation, and other actions required by applicable Federal environmental laws for this project are being, or have been, carried-out by TXDOT pursuant to 23 U.S.C. 327 and a Memorandum of Understanding dated December 16, 2014, and executed by FHWA and TXDOT.  NAME: Mark Reevels	and Grand	, diverting a larger proportion of traffic out
do not represent all of the affected neighborhoods.  Thank you for your consideration. I would like to see more consideration of the impact of these Changes on the surrounding community before you continue with plans for Option 2.  Per Texas Transportation Code. §201.811(a)(5)): check each of the following boxes that apply to you:  I am employed by TxDOT  I do business with TxDOT  I could benefit monetarily from the project or other item about which I am commenting  The environmental review, consultation, and other actions required by applicable Federal environmental laws for this project are being, or have been, carried-out by TxDOT pursuant to 23 U.S.C. 327 and a Memorandum of Understanding dated December 16, 2014, and executed by FHWA and TxDOT.  NAME: Mark Reevels		
Thank you for your consideration. I would like to see more consideration of the impact of these Changes on the surrounding community before you continue with plans for Option 2.  Per Texas Transportation Code, §201.811(a)(5)): check each of the following boxes that apply to you:  I am employed by TXDOT  I do business with TXDOT  I could benefit monetarily from the project or other item about which I am commenting  The environmental review, consultation, and other actions required by applicable Federal environmental laws for this project are being, or have been, carried-out by TXDOT pursuant to 23 U.S.C. 327 and a Memorandum of Understanding dated December 16, 2014, and executed by FHWA and TXDOT.  NAME: Mark Reevels		
more consideration of the impact of these Changes on the Surrounding Community before you continue with plans for Option 2.  Per Texas Transportation Code, §201.811(a)(5)): check each of the following boxes that apply to you:  I am employed by TxDOT  I do business with TxDOT  I could benefit monetarily from the project or other item about which I am commenting  The environmental review, consultation, and other actions required by applicable Federal environmental laws for this project are being, or have been, carried-out by TxDOT pursuant to 23 U.S.C. 327 and a Memorandum of Understanding dated December 16, 2014, and executed by FHWA and TxDOT.  NAME: Mark Zeeves		
He Surrounding Cammunity before you continue with plans for Option 2.  Per Texas Transportation Code, §201.811(a)(5)): check each of the following boxes that apply to you:  I I am employed by TxDOT  I do business with TxDOT  I could benefit monetarily from the project or other item about which I am commenting  The environmental review, consultation, and other actions required by applicable Federal environmental laws for this project are being, or have been, carried-out by TxDOT pursuant to 23 U.S.C. 327 and a Memorandum of Understanding dated December 16, 2014, and executed by FHWA and TxDOT.  NAME:  Mark Zeeves		
Plans for Option 2.  Per Texas Transportation Code, §201.811(a)(5)): check each of the following boxes that apply to you:  I am employed by TxDOT  I do business with TxDOT  I could benefit monetarily from the project or other item about which I am commenting  The environmental review, consultation, and other actions required by applicable Federal environmental laws for this project are being, or have been, carried-out by TxDOT pursuant to 23 U.S.C. 327 and a Memorandum of Understanding dated December 16, 2014, and executed by FHWA and TxDOT.  NAME:  Mark Zeeves		
Per Texas Transportation Code, §201.811(a)(5)): check each of the following boxes that apply to you:  I am employed by TxDOT  I do business with TxDOT  I could benefit monetarily from the project or other item about which I am commenting  The environmental review, consultation, and other actions required by applicable Federal environmental laws for this project are being, or have been, carried-out by TxDOT pursuant to 23 U.S.C. 327 and a Memorandum of Understanding dated December 16, 2014, and executed by FHWA and TxDOT.  NAME:  Mark Releves		
Per Texas Transportation Code, §201.811(a)(5)): check each of the following boxes that apply to you:  I am employed by TxDOT  I do business with TxDOT  I could benefit monetarily from the project or other item about which I am commenting  The environmental review, consultation, and other actions required by applicable Federal environmental laws for this project are being, or have been, carried-out by TxDOT pursuant to 23 U.S.C. 327 and a Memorandum of Understanding dated December 16, 2014, and executed by FHWA and TxDOT.  NAME:  Mark Zeeves		
Per Texas Transportation Code, §201.811(a)(5)): check each of the following boxes that apply to you:  I am employed by TxDOT  I do business with TxDOT  I could benefit monetarily from the project or other item about which I am commenting  The environmental review, consultation, and other actions required by applicable Federal environmental laws for this project are being, or have been, carried-out by TxDOT pursuant to 23 U.S.C. 327 and a Memorandum of Understanding dated December 16, 2014, and executed by FHWA and TxDOT.  NAME:  Mark Zeeves		
Per Texas Transportation Code, §201.811(a)(5)): check each of the following boxes that apply to you:  I am employed by TxDOT  I do business with TxDOT  I could benefit monetarily from the project or other item about which I am commenting  The environmental review, consultation, and other actions required by applicable Federal environmental laws for this project are being, or have been, carried-out by TxDOT pursuant to 23 U.S.C. 327 and a Memorandum of Understanding dated December 16, 2014, and executed by FHWA and TxDOT.  NAME:  Mark Zeeves		
Per Texas Transportation Code, §201.811(a)(5)): check each of the following boxes that apply to you:  I am employed by TxDOT  I do business with TxDOT  I could benefit monetarily from the project or other item about which I am commenting  The environmental review, consultation, and other actions required by applicable Federal environmental laws for this project are being, or have been, carried-out by TxDOT pursuant to 23 U.S.C. 327 and a Memorandum of Understanding dated December 16, 2014, and executed by FHWA and TxDOT.  NAME:  Mark Zeeves		
I am employed by TxDOT  I do business with TxDOT  I could benefit monetarily from the project or other item about which I am commenting  The environmental review, consultation, and other actions required by applicable Federal environmental laws for this project are being, or have been, carried-out by TxDOT pursuant to 23 U.S.C. 327 and a Memorandum of Understanding dated December 16, 2014, and executed by FHWA and TxDOT.  NAME: Mark Zeeves		
☐ I do business with TxDOT ☐ I could benefit monetarily from the project or other item about which I am commenting  The environmental review, consultation, and other actions required by applicable Federal environmental laws for this project are being, or have been, carried-out by TxDOT pursuant to 23 U.S.C. 327 and a Memorandum of Understanding dated December 16, 2014, and executed by FHWA and TxDOT.  NAME:	(Per Texas Transportation	Code, §201.811(a)(5)): check each of the following boxes that apply to you:
I could benefit monetarily from the project or other item about which I am commenting  The environmental review, consultation, and other actions required by applicable Federal environmental laws for this project are being, or have been, carried-out by TxDOT pursuant to 23 U.S.C. 327 and a Memorandum of Understanding dated December 16, 2014, and executed by FHWA and TxDOT.  NAME: Mark Zeeves	☐ I am employed by TxD0	T
The environmental review, consultation, and other actions required by applicable Federal environmental laws for this project are being, or have been, carried-out by TxDOT pursuant to 23 U.S.C. 327 and a Memorandum of Understanding dated December 16, 2014, and executed by FHWA and TxDOT.  NAME: Mark Zeeves	☐ I do business with TxDC	DT TO
oroject are being, or have been, carried-out by TxDOT pursuant to 23 U.S.C. 327 and a Memorandum of Understanding dated December 16, 2014, and executed by FHWA and TxDOT.  NAME:	☐ I could benefit monetar	ily from the project or other item about which I am commenting
	project are being, or ha	ave been, carried-out by TxDOT pursuant to 23 U.S.C. 327 and a Memorandum of
Address:	Understanding dated Dec	
	Understanding dated Dec	NAME: Mark Reeves

#### John McGlone

From: Lani Marshall <Lani.Marshall@txdot.gov>
Sent: Thursday, November 29, 2018 3:35 PM

**To:** Chaplin, Mary-Helen P.

**Cc:** Michelle Raglon; Christine Polito; Joshua Geyer

**Subject:** RE: Garland-Gaston-Grand Intersection

Ms. Chaplin,

Thank you for taking the time and providing us with your comments. Please note that it will be included in the official project documentation.

Sincerely,

Lani Marshall



Lani Marshall, P.E., LEED AP Project Delivery Office/Schematics Development Supervisor (214)319-6585 (Direct)

**From:** Chaplin, Mary-Helen P.

**Sent:** Wednesday, November 28, 2018 1:01 PM

To: Lani Marshall; Michelle Raglon

**Subject:** Garland-Gaston-Grand Intersection

This email originated from outside of the organization. Do not click links or open attachments unless you recognize the sender and know the content is safe.

Dear Ms. Marshal and Ms. Raglon,

I am a homeowner in Dallas District 9 and travel this intersection daily to get to my work at BSWH Heart and Vascular hospital. I have seen multiple collisions and near-misses at this intersection, especially with regard to left-turn from Grand onto Gaston needing to yield to traffic from Garland onto Gaston. In my opinion the safest option is to do away with the option to yield at that intersection completely. People either ignorantly or willfully ignore the yield creating a danger for both drivers and pedestrians. I fully support the proposed Option 2 as I feel it does this in the most conclusive way.

Thank you for working diligently to address this intersection. I look forward to a safer commute.

Sincerely,

Mary-Helen Chaplin, PharmD, BCPS

The information contained in this e-mail may be privileged and/or confidential, and protected from disclosure, and no waiver of any attorney-client, work product, or other privilege is intended. If you are the intended recipient, further disclosures are prohibited without proper authorization. If you are not the intended recipient (or have received this e-mail in error) please notify the sender immediately and destroy this e-mail. Any unauthorized copying, disclosure or distribution of the material in this e-mail is strictly forbidden and possibly a violation of federal or state law and regulations. The sender and Baylor Scott & White Health, and its affiliated entities, hereby expressly reserve all privileges and confidentiality that might otherwise be waived as a result of an erroneous or misdirected e-mail transmission. No employee or agent is authorized to conclude any binding agreement on behalf of Baylor Scott & White Health, or any affiliated entity, by e-mail without express written confirmation by the CEO, the Senior Vice President of Supply Chain Services or other duly authorized representative of Baylor Scott & White Health.

A Texas Department of Transportation (TxDOT) message



#### John McGlone

From: Lani Marshall < Lani.Marshall@txdot.gov>
Sent: Thursday, November 29, 2018 3:55 PM

To: Michael Janicek

**Cc:** Michelle Raglon; Christine Polito; Joshua Geyer

**Subject:** RE: Opposition to Option 2

**Attachments:** TxDOT\_Comment\_Report\_PREFILL.pdf

## Mr. Janicek,

Thank you for taking the time and providing us with your comments. Please note that it will be included in the official project documentation.

## Sincerely,

#### Lani Marshall



Lani Marshall, P.E., LEED AP Project Delivery Office/Schematics Development Supervisor (214)319-6585 (Direct)

From: Michael Janicek [

Sent: Tuesday, November 27, 2018 5:45 PM

To: Lani Marshall; michael.rogers@dallascityhall.com

**Subject:** Opposition to Option 2

This email originated from outside of the organization. Do not click links or open attachments unless you recognize the sender and know the content is safe.

Please see attached. That left turn lane from Garland Rd to Grand Ave will be backed up into the "free" lane going on to Gaston. Would need to extend left turn lane back to Winstead to have a chance of not impeding traffic. Besides, Garland Rd is a state highway that changes names; it should not be feeding into a residential street and changing direction.



Proposed Intersection Improvement
State Highway (SH) 78 (Garland Road/East Grand Avenue) at Gaston Avenue
Dallas County, Texas
CSJ: 0009-02-067
November 13, 2018

The Texas Department of Transportation is seeking your comments on the proposed project. All written comments are welcome.

All written comments must be postmarked by November 28, 2018.

I oppose TxDOT's current Option 2 design because it disrupts the current balance of traffic between Gaston and Grand. Specifically, I am opposed to the current plan because:

- Option 2 re-aligns Garland Road directly onto Gaston Avenue, making Gaston the more accessible route and directing a larger proportion of traffic onto it.
- It removes the straight alignment of Garland/Grand and thereby impedes direct access to I-30, South Dallas and Downtown.
- · It forces drivers who wish to remain on Grand and reach I-30 to take a left turn to do so.
- It removes a full lane of traffic from Garland to Grand through the intersection, thereby disproportionally burdening Gaston Avenue.
- It encourages commercial trucks wishing to reach I-30 and Downtown to leave SH78 a designated truck route – and take Gaston Avenue, a smaller roadway that is NOT a truck route.

Option 2 was selected by 71 individuals who do not represent all of the affected stakeholders and neighborhoods. Option 2 is not a community preferred plan because TxDOT has NOT to considered the impact that this project will have on the surrounding community.

(Per Texas Transportation Code, §201.811(a	a)(5)): check each of the following boxes that apply to you:
☐ I am employed by TxDOT	
☐ I do business with TxDOT	
I could benefit monetarily from the projec	t or other item about which I am commenting
	other actions required by applicable Federal environmental laws for this out by TxDOT pursuant to 23 U.S.C. 327 and a Memorandum of and executed by FHWA and TxDOT.
NAME:	
ADDRESS:	

## John McGlone

From: Lani Marshall < Lani.Marshall@txdot.gov>
Sent: Thursday, November 29, 2018 4:03 PM

To: Michael Gibson

Cc: Michelle Raglon; Christine Polito; Joshua Geyer

**Subject:** RE: Gaston/Garland/Grand **Attachments:** TXDOT\_Gibson Opposing 2.pdf

Mr. Gibson,

Thank you for taking the time and providing us with your comments. Please note that it will be included in the official project documentation.

Sincerely,

Lani Marshall



Lani Marshall, P.E., LEED AP Project Delivery Office/Schematics Development Supervisor (214)319-6585 (Direct)

**From:** Michael Gibson [mailto:Mike@newviewroofing.com]

Sent: Tuesday, November 27, 2018 2:47 PM

To: Lani Marshall

**Cc:** Philip.kingston@dallascityhall.com **Subject:** Gaston/Garland/Grand

This email originated from outside of the organization. Do not click links or open attachments unless you recognize the sender and know the content is safe.

#### Lani Marshall

I am vehemently opposing Option 2. It does not seem like it was well thought out or has taken all ramification into consideration. I will also be mailing a letter stating this much. This is a very important decision with huge ramifications!



Proposed Intersection Improvement

State Highway (SH) 78 (Garland Road/East Grand Avenue) at Gaston Avenue

Dallas County, Texas CSJ: 0009-02-067 November 13, 2018

The Texas Department of Transportation is seeking your comments on the proposed project. All written comments are welcome. All written comments must be postmarked by November 28, 2018.

RETURN:
TxD0T DALLAS DISTRICT OFFICE
ATTN: LANI MARSHALL, P.E., CSJ 0009-02-067, SH 78
4777 E. U.S. HIGHWAY 80
MESQUITE, TEXAS 75150-6643

Please Print

I oppose Option 2 in its current form. It has a dual negative effect. It funnels
additional traffic through many historic residentail neighborshoods. And at
the same time it makes it harder to reach the many alternate routes, both
current and planned, along Grand to access I-30, Fair Park, Deep Ellum an
downtown Dallas.
(Per Texas Transportation Code, §201.811(a)(5)): check each of the following boxes that apply to you:
☐ I am employed by TxDOT
☐ I do business with TxDOT
☐ I could benefit monetarily from the project or other item about which I am commenting
The environmental review, consultation, and other actions required by applicable Federal environmental laws for t project are being, or have been, carried-out by TxDOT pursuant to 23 U.S.C. 327 and a Memorandum Understanding dated December 16, 2014, and executed by FHWA and TxDOT.
NAME: Michael Gibson
ADDRESS:

## John McGlone

From: Lani Marshall < Lani.Marshall@txdot.gov>
Sent: Thursday, November 29, 2018 3:40 PM

To: Michael Gilbert

**Cc:** Christine Polito; Michelle Raglon; Joshua Geyer

Subject: RE: State Highway (SH) 78 (Garland Road/East Grand Avenue) at Gaston Avenue

**Attachments:** TXDOT.pdf

Mr. Gilbert,

Thank you for taking the time and providing us with your comments. Please note that it will be included in the official project documentation.

Sincerely,

Lani Marshall



Lani Marshall, P.E., LEED AP Project Delivery Office/Schematics Development Supervisor (214)319-6585 (Direct)

From: Michael Gilbert

**Sent:** Wednesday, November 28, 2018 12:20 PM **To:** Lani Marshall; Michael.rogers@dallascityhall.com

Subject: State Highway (SH) 78 (Garland Road/East Grand Avenue) at Gaston Avenue

This email originated from outside of the organization. Do not click links or open attachments unless you recognize the sender and know the content is safe.

Dear Lani Marshall and Michael Rogers,

Attached are my comments opposed to Option 2 of the proposed intersection improvements. Please consider significant mitigation or changes to maintain the flow south on SH78 and provide traffic calming onto Gaston Avenue westbound. A traditional right-angle T intersection would be best.

Thank you Michael Gilbert



Proposed Intersection Improvement
State Highway (SH) 78 (Garland Road/East Grand Avenue) at Gaston Avenue
Dallas County, Texas
CSJ: 0009-02-067
November 13, 2018

The Texas Department of Transportation is seeking your comments on the proposed project. All written comments are welcome. All written comments must be postmarked by November 28, 2018.

I oppose TxDOT's current Option 2 design because it disrupts the current balance of traffic between Gaston and Grand. Specifically, I am opposed to the current plan because:

- Option 2 re-aligns Garland Road directly onto Gaston Avenue, making Gaston the more accessible route and directing a larger proportion of traffic onto it.
- It removes the straight alignment of Garland/Grand and thereby impedes direct access to I-30, South Dallas and Downtown.
- · It forces drivers who wish to remain on Grand and reach I-30 to take a left turn to do so.
- It removes a full lane of traffic from Garland to Grand through the intersection, thereby disproportionally burdening Gaston Avenue.
- It encourages commercial trucks wishing to reach I-30 and Downtown to leave SH78 a designated truck route – and take Gaston Avenue, a smaller roadway that is NOT a truck route.

Option 2 was selected by 71 individuals who do not represent all of the affected stakeholders and neighbor-hoods. Option 2 is not a community preferred plan because TxDOT has NOT to considered the impact that this project will have on the surrounding community.

☐ I am employed by TxDOT
☐ I do business with TxDOT
I could benefit monetarily from the project or other item about which I am commenting
The environmental review, consultation, and other actions required by applicable Federal environmental laws for the

(Per Texas Transportation Code, §201.811(a)(5)); check each of the following boxes that apply to you:

The environmental review, consultation, and other actions required by applicable Federal environmental laws for this project are being, or have been, carried-out by TxDOT pursuant to 23 U.S.C. 327 and a Memorandum of Understanding dated December 16, 2014, and executed by FHWA and TxDOT.

NAME: Address	Michael L. Gilbert		
CITY			

#### John McGlone

From: Lani Marshall <Lani.Marshall@txdot.gov>
Sent: Wednesday, November 28, 2018 5:41 PM

To: Mina Reddell

**Cc:** Michelle Raglon; Christine Polito; Joshua Geyer

**Subject:** RE: In support of Option 2

Ms. Reddell,

Thank you for taking the time and providing us with your comments. Please note that it will be included in the official project documentation.

Sincerely,

Lani Marshall



Lani Marshall, P.E., LEED AP Project Delivery Office/Schematics Development Supervisor (214)319-6585 (Direct)

From: Mina Reddell

Sent: Wednesday, November 28, 2018 4:17 PM

To: Lani Marshall

**Subject:** In support of Option 2

This email originated from outside of the organization. Do not click links or open attachments unless you recognize the sender and know the content is safe.

Hi Lani,

I am an East Dallas homeowner, and I am writing you today about the Garland, Gaston, Grand intersection. I **support Option 2**, as it improves pedestrian and driver safety, adds sidewalks and trail connections, increases efficiency, and is the result of a long and thorough public process. I hope to see the intersection work begin soon, with Option 2 as the final design.

Thanks, Mina Reddell

### **Chelsea Miller**

From: Lani Marshall <Lani.Marshall@txdot.gov>
Sent: Thursday, November 29, 2018 4:01 PM

**To:** Michelle Raglon; Christine Polito; Joshua Geyer

**Subject:** FW: November 13, 2018

FYI.



Lani Marshall, P.E., LEED AP Project Delivery Office/Schematics Development Supervisor (214)319-6585 (Direct)

From: Honeycutt, Franklyn [mailto:franklyn.honeycutt@dallascityhall.com]

Sent: Tuesday, November 27, 2018 3:25 PM

To:

Cc: Lani Marshall; Chadwell, Maria Subject: FW: November 13, 2018

This email originated from outside of the organization. Do not click links or open attachments unless you recognize the sender and know the content is safe.

Hello Ms. Minnis,

It is unfortunate that you were turned away from the public hearing on the "3G" project due to a lack of available parking. It is my understanding that TxDOT was unaware of the scheduling conflict at the Arboretum when they went to set up the meeting. The desire was that this meeting time and place would be more convenient rather than less convenient.

Fortunately it is not too late to offer your input into the process. TxDOT will continue to receive comment on the project through November 28<sup>th</sup> (tomorrow). Your comments or other helpful input can be emailed or mailed if it is postmarked on the 28<sup>th</sup> or sooner. In case it helps, here is the contact information:

## Mail to:

TxDOT District Office Lani Marshall, PE CSJ 0009-02-067, SH 78 4777 E US Highway 80 Mesquite, Texas 75150-6643

#### Or email to:

Lani Marshall at Lani. Marshall@txdot.gov

In the meantime please let me know if there is anything we can help.

## Frank Honeycutt, PE

Sr. Program Manager

## City of Dallas | DallasCityNews.net

Department of Transportation

Dallas City Hall

1500 Marilla Street, Room L1BS

Dallas, TX 75201

O: **214-671-5110** | C: 805-674-1951 franklyn.honeycutt@dallascityhall.com

Providing safe and inclusive Transportation for the City of Dallas

with Equity | Empathy | Ethics | Excellence







From: Norma Minnis

Sent: Tuesday, November 27, 2018 1:04 PM

To: 'To:' < Lani.Marshall@Txdot.gov>;

michael.rodgers@dallascityhall.com
Cc: 'Cc:'

<maria.chadwell@dallascityhall.com>; Kingston, Philip <philip.kingston@dallascityhall.com>

Subject: November 13, 2018

I tried to attend the meeting at the Arboretum on 11/13/18. I arrived at 6:45pm for the 7pm meeting. My husband and I were turned away because there were too many people as were the 3 cars in front of me and the long line behind my car. Even with my husband's handicap sticker, we were not allowed to enter. I have learned that the meeting was scheduled on the same night as a tree lightening ceremony. It is almost a conspiracy to withhold public input.

Chadwell, Maria

There should be another meeting so all can who want to attend are able to attend.

## **Norma Minnis**

NMLS #196347

Travelers National Mortgage/ NMLS #312954



 From:
 Lani Marshall

 To:
 Mitra Shamsa

Cc: <u>Christine Polito</u>; <u>Michelle Raqlon</u>; <u>Joshua Geyer</u> **Subject:** RE: 3 G- Garland, Gaston and Grand

Date: Wednesday, November 28, 2018 5:48:34 PM

Attachments: image001.jpq

Mitra,

Thank you for taking the time and providing us with your comments. Please note that it will be included in the official project documentation.

Sincerely,

Lani Marshall

Description: txdot



Lani Marshall, P.E., LEED AP
Project Delivery Office/Schematics Development Supervisor
(214)319-6585 (Direct)

From: Mitra Shamsa

Sent: Wednesday, November 28, 2018 4:09 PM

To: Lani Marshall

Subject: 3 G- Garland, Gaston and Grand

This email originated from outside of the organization. Do not click links or open attachments unless you recognize the sender and know the content is safe.

I am an East Dallas homeowner, and I am writing you today about the Garland, Gaston, Grand intersection. I **support Option 2**, as it improves pedestrian and driver safety, adds sidewalks and trail connections, increases efficiency, and is the result of a long and thorough public process. I hope to see the intersection work begin soon, with Option 2 as the final design.

Thanks,

Mitra Shamsa



## John McGlone

From: Lani Marshall < Lani.Marshall@txdot.gov>
Sent: Thursday, November 29, 2018 3:31 PM

**To:** Nora Clark

**Cc:** Michelle Raglon; Christine Polito; Joshua Geyer

**Subject:** RE: 3G proposal

**Attachments:** TXDOT Public Hearing Comment Form.pdf

Ms. Clark,

Thank you for taking the time and providing us with your comments. Please note that it will be included in the official project documentation.

Sincerely,

Lani Marshall



Lani Marshall, P.E., LEED AP Project Delivery Office/Schematics Development Supervisor (214)319-6585 (Direct)

From: Nora Clark [ ]
Sent: Wednesday, November 28, 2018 2:11 PM
To: Lani Marshall; michael.rogers@dallascityhall.com

Subject: re: 3G proposal

This email originated from outside of the organization. Do not click links or open attachments unless you recognize the sender and know the content is safe.

To whom it may concern,

Please find our attached TXDOT public hearing comment form. We STRONGLY OPPOSE option #2. I hope you will take into consideration the overwhelming community concerns as you finalize your plans.

Thank you for your time, Nora Clark and Will Clark



Proposed Intersection Improvement
State Highway (SH) 78 (Garland Road/East Grand Avenue) at Gaston Avenue
Dallas County, Texas
CSJ: 0009-02-067
November 13, 2018

The Texas Department of Transportation is seeking your comments on the proposed project. All written comments are welcome. All written comments must be postmarked by November 28, 2018.

<u>I oppose TxDOT's current Option 2 design because it disrupts the current balance of traffic between Gaston and Grand.</u> Specifically, I am opposed to the current plan because:

- Option 2 re-aligns Garland Road directly onto Gaston Avenue, making Gaston the more accessible route and directing a larger proportion of traffic onto it.
  - It removes the straight alignment of Garland/Grand and thereby impedes direct access to I-30, South Dallas and Downtown.
  - It forces drivers who wish to remain on Grand and reach I-30 to take a left turn to do so.
- It removes a full lane of traffic from Garland to Grand through the intersection, thereby disproportionally burdening Gaston Avenue.
  - It encourages commercial trucks wishing to reach I-30 and Downtown to leave SH78 a designated truck
     route and take Gaston Avenue, a smaller roadway that is NOT a truck route.

Option 2 was selected by 71 individuals who do not represent all of the affected stakeholders and neighbor-

hoods. Option 2 is not a community preferred plan because TxDOT has NOT to considered the impact that
this project will have on the surrounding community.
Please support our Community wishes.' Per Texas Transportation Code, §201.811(a)(5)): check each of the following boxes that apply to you:
☐ I am employed by TxDOT
☐ I do business with TxDOT
I could benefit monetarily from the project or other item about which I am commenting

The environmental review, consultation, and other actions required by applicable Federal environmental laws for this project are being, or have been, carried-out by TxDOT pursuant to 23 U.S.C. 327 and a Memorandum of Understanding dated December 16, 2014, and executed by FHWA and TxDOT.

NAME:	Nopa.	CIADV	AND W	IL CLAN	V alo	PAMILY
ADDRESS:						<i>'</i>
CITY:						

#### John McGlone

From: Lani Marshall < Lani.Marshall@txdot.gov>
Sent: Thursday, November 29, 2018 3:41 PM

**To:** Dr. Patricia A. Simon

**Cc:** Christine Polito; Michelle Raglon; Joshua Geyer

**Subject:** RE: CSJ:009-02-067

**Attachments:** Tex DoT.public hearing comment form.pdf

Dr. Simon,

Thank you for taking the time and providing us with your comments. Please note that it will be included in the official project documentation.

Sincerely,

Lani Marshall



Lani Marshall, P.E., LEED AP Project Delivery Office/Schematics Development Supervisor (214)319-6585 (Direct)

From: Dr. Patricia A. Simon

Sent: Wednesday, November 28, 2018 12:16 PM

To: Lani Marshall

Cc: philip.kingston@dallascityhall.com; adam.medrano@dallascityhall.com

**Subject:** CSJ:009-02-067

This email originated from outside of the organization. Do not click links or open attachments unless you recognize the sender and know the content is safe.

Patricia A. Simon, DDS Lakewood Orthodontics

This e-mail may contain personal health information which is privileged and confidential. It is to be used only to aid in providing specific healthcare services to this patient. **Any other use is a violation of the federal HIPAA law and will be reported as such.** Financial penalties can range from \$100 to \$50,000 per violation. If you are not the intended recipient (even if the e-mail address above is yours), you may not use, copy, or retransmit it. If you have received this by mistake please notify us by return e-mail, then delete. Thank you



Proposed Intersection Improvement
State Highway (SH) 78 (Garland Road/East Grand Avenue) at Gaston Avenue
Dalias County, Texas
CSJ: 0009-02-067
November 13, 2018

The Texas Department of Transportation is seeking your comments on the proposed project. All written comments are welcome. All written comments must be postmarked by November 28, 2018.

Please Print
I oppose Option 2 in its current form. This
Dlan does not take into consideration the
Toffects through the Old Fast Dallas neighborhoods/
historic districts and poses negative effects
on our hard-won plans for the re-developmen
of Columbia Avenue. Alternate routes to downtown
must remain viable optims, and This slan
makes of more difficult to reach them includen
I-30 and others along Grand Avenue
Please take the time to consider the Dlan
submitted by Mark Clayton and Philip Kinsston
CD To a To a secretary Code COOK CAKENTIN shorts as he of the fetter to the secretary and
(Per Texas Transportation Code, §201.811(a}(5)): check each of the following boxes that apply to you: ☐ I am employed by TxDOT
☐ I do business with TxDOT
☐ I could benefit monetarily from the project or other item about which I am commenting
The environmental review, consultation, and other actions required by applicable Federal environmental laws for this project are being, or have been, carried-out by TxDOT pursuant to 23 U.S.C. 327 and a Memorandum of Understanding dated December 16, 2014, and executed by FHWA and TxDOT.
NAME: Patricia Simon

**ADDRESS:** 

From: <u>Michelle Raglon</u>

To: <u>Lani Marshall</u>; <u>Christine Polito</u>; <u>Joshua Geyer</u>

Subject: RE: Public Hearing Comment Form CJS0009-02-067, SH78

Date: Wednesday, November 28, 2018 5:44:39 PM

Attachments: <u>image001.jpg</u>

Probably a lot of them...

## **Michelle Raglon**

Public Information Officer PIO Team Lead TxDOT Dallas District 214-320-4483 214-717-3347

www.txdot.gov www.keepitmovingdallas.com @TxDOTDallas

From: Lani Marshall

Sent: Wednesday, November 28, 2018 5:40 PM

To: Christine Polito; Michelle Raglon; Joshua Geyer (jgeyer@cpyi.com) Subject: FW: Public Hearing Comment Form CJS0009-02-067, SH78

I think this is a duplication.

Lani

Description: txdot



Lani Marshall, P.E., LEED AP

Project Delivery Office/Schematics Development Supervisor

(214)319-6585 (Direct)

From: Sarah Lamb

Sent: Wednesday, November 28, 2018 5:29 PM

To: Lani Marshall

Subject: Fwd: Public Hearing Comment Form CJS0009-02-067, SH78

This email originated from outside of the organization. Do not click links or open attachments unless you recognize the sender and know the content is safe.

Please see below

Subject: Re: Public Hearing Comment Form CJS0009-02-067, SH78

## Texas Department of Transportation PUBLIC HEARING COMMENT FORM

State Highway (SH) 78 (Garland Road/East Grand Avenue) at Gaston Avenue

Dallas County, Texas CSJ: 0009-02-067 November 13, 2018

#### COMMENTS:

I oppose Option 2 for the 3-G intersection (Gaston, Garland, and Grand).

Gaston was never intended to be a highway but rather an residential city road. It makes more sense to encourage the traffic to continue down Grand and connect with I-30.

Option 2 re-aligns Garland Road directly onto Gaston Avenue, diverting a larger proportion of traffic unto Gaston.

Option 2 removes the straight alignment of Garland/Grand and thereby impedes direct access to I-30, South Dallas, and Downtown.

Option 2 forces drivers who wish to remain on Grand and reach I-30 to take a left turn to do so.

Option 2 encourages commercial trucks wishing to reach I-30 and and Downtown to leave SH78, a designated truck route, and take Gaston Avenue, a smaller roadway that is not a truck route.

I support Option 1 which would funnel more traffic down the Garland/Grand corridor to I-30, thereby mitigating the traffic flow unto Gaston.

NAME: Denise Steen Turner

From: <u>Lani Marshall</u>
To: <u>Sarah Lamb</u>

Cc: <u>Christine Polito</u>; <u>Michelle Raglon</u>; <u>Joshua Geyer</u>

Subject: RE: Junius Heights TxDOT.docx

Date: Wednesday, November 28, 2018 5:38:02 PM

Attachments: <u>image001.jpg</u>

Junius Heights TxDOT.docx

### Ms. Lamb,

It was good to visit with you today. Thank you for submitting comments on behalf of Junius Heights Historic District Board. Please note that it will be included in the official project documentation.

## Sincerely,

#### Lani Marshall



Lani Marshall, P.E., LEED AP

Project Delivery Office/Schematics Development Supervisor (214)319-6585 (Direct)

From: Sarah Lamb

Sent: Wednesday, November 28, 2018 5:32 PM

To: Lani Marshall

Subject: Junius Heights TxDOT.docx

This email originated from outside of the organization. Do not click links or open attachments unless you recognize the sender and know the content is safe.

### Dear Lani,

Please find the letter below that OPPOSES option 2, votes on and drafted by the Junius Heights Historic District Board of Directors. I am submitting this on behalf of the Junius Heights Board.





October 1, 2018

To: The City of Dallas Council Representatives and the Mayor Rawlins

From: René Schmidt, President, Junius Heights Historic District

Re: Junius Heights' opposition to TxDOT's Option 2 for the 3G project

The Junius Heights Board of Directors on September 25, voted unanimously to ask the City of Dallas and TxDOT to re-open the discussion on the design of the 3G intersection. The Board was united in its opposition to Option 2.

As a neighborhood that borders Gaston Avenue, our concern continues to be that Option 2 is not good for the communities of East Dallas. Option 2 would encourage more traffic on Gaston towards downtown. As it is now, Gaston is already overcrowded during rush hour. On a personal note, I must cross Gaston every morning to get to work. It is a challenge I don't relish taking.

Our belief is that TxDOT has focused only on the microcosm, not the macrocosm, i.e, by focusing only on the ease of traffic flowing through the 3G intersection, it has neglected to study what happens as Gaston becomes more congested. We have fought so hard to bring East Dallas back to life and the last thing we want to see is our quality of life negated by living next door to an urban highway.

Gaston is not a suitable street for a rapid automobile transit thoroughfare. It passes through several school zones, restored and thriving historic neighborhoods, and, as it gets closer to downtown, eventually becomes two lanes.

We believe the solution is to find a way to make the 3G intersection more pedestrian and bike friendly and encourage traffic to continue to head toward I-30 for a quicker commute to downtown. The inner city should not be forced to be drive-through neighborhoods for expanding suburbs.

On Behalf of the Junius Heights Board of Directors,

René Schmidt

President, Junius Heights Historic District

## Joshua Geyer

From: Lani Marshall <Lani.Marshall@txdot.gov>
Sent: Wednesday, December 05, 2018 4:41 PM

To: Keith Rola

Cc:Michelle Raglon; Christine Polito; Joshua GeyerSubject:RE: Gaston/Garland/Grand Intersection: Option #2

**Attachments:** 3G\_Letter\_of\_Support\_JN.docx

Mr. Rola,

My apologies that I am just now sending you a response. I would like to thank you for taking the time and providing us with your comments. Please note that it will be included in the official project documentation.

Sincerely,

Lani Marshall



Lani Marshall, P.E., LEED AP Project Delivery Office/Schematics Development Supervisor (214)319-6585 (Direct)

From: Keith Rola

Sent: Monday, November 26, 2018 8:20 AM

To: Lani Marshall

Subject: Gaston/Garland/Grand Intersection: Option #2

This email originated from outside of the organization. Do not click links or open attachments unless you recognize the sender and know the content is safe.

Please see the attached letter of support for the Gaston/Garland/Grand Intersection: Option #2.

Thank you.

Jennifer Lee Near



## GASTON/GARLAND/GRAND INTERSECTION; OPTION #2

Dear TxDOT,

My name is Jennifer Lee Near and I am a local resident impacted by the decisions made relating to the Gaston/Garland/Grand intersection. I am writing you today to let you know my opinion on the proposed changes at the Garland/Gaston/Grand ("3G") intersection. We would like to inform you of our support of the process (and subsequent result) surrounding the improvement to the 3G intersection. We believe that the public input process was fair, transparent, and that the result ("Option 2") is representative of the feedback provided by the public from those meetings. We further understand the following:

## There were 4 public input meetings dating back to May 2016

- These meetings were advertised through direct mail campaigns to nearby residents, posted on social media, neighborhood association pages, and covered by the Lakewood Advocate
- o We feel that adequate notice/coverage was provided by the various groups involved

# • "Option 2" was selected by residents who took the time to go to the public input meetings beginning back in 2016

- o 70% (14 of 20) of the tables chose some version of the "Reverse-T" intersection (8 tables chose Option 2, 3 tables chose Option 4, and 3 tables chose Option 5)
- o 25% (5 of 20) of the tables voted for Option 1
- "Option 1" was among the 5 options presented the first time, but was not selected

#### Option 1 would increase the wait time at 3G by 3-4x over Option 2

o This will result in people cutting down side streets and overfilling neighborhood streets that were not intended to support the level of traffic

## 70% of the morning traffic currently takes Gaston from Garland

 TxDOT has studied Option 1 and Option 2 and does not anticipate any additional traffic being driven onto Gaston from Garland as a result of Option 2 versus Option 1

# We support the decision that has been made by the public and TxDOT through the public input process, which is "Option 2".

Please do not delay this much needed enhancement to the 3G intersection any further and continue the process that was selected by local residents during the public input meetings.

Thank you,	
Jennifer Lee Near,	

Email to TxDOT: Lani.Marshall@txdot.gov

Mail to TxDOT: TxDOT Dallas District Office - 4777 East Highway 80, Mesquite, Texas 75150

## Joshua Geyer

From: Lani Marshall < Lani.Marshall@txdot.gov>
Sent: Wednesday, December 05, 2018 4:49 PM

To: Jesse Brin

**Cc:** Michelle Raglon; Christine Polito; Joshua Geyer **Subject:** RE: Gaston-Garland-Grand Intersection revision

Ms. Brin,

My apologies that I am just now sending you a response. I would like to thank you for taking the time and providing us with your comments. Please note that it will be included in the official project documentation.

Sincerely,

Lani Marshall



Lani Marshall, P.E., LEED AP Project Delivery Office/Schematics Development Supervisor (214)319-6585 (Direct)

From: Jesse Brin

Sent: Sunday, November 25, 2018 6:59 PM

To: Lani Marshall; Michelle Raglon; Mark.Clayton@dallascityhall.com; johnson4texas@gmail.com

Subject: Gaston-Garland-Grand Intersection revision

Importance: High

This email originated from outside of the organization. Do not click links or open attachments unless you recognize the sender and know the content is safe.

My name is Jesse Brin. My family and I are long-time residents of the Forest Hills neighborhood. Prior to moving into this home in 1989 we resided in Hollywood Heights. As such, we are very familiar with the Gaston-Grand-Garland intersection (AKA 3G). We will be directly impacted by the decisions made relating to revisions to the Gaston/Garland/Grand intersection.

My family and I are writing you today to let you know our opinion about the proposed changes at the Garland/Gaston/Grand ("3G") intersection. We would like to inform you of our support of the process (and subsequent result) surrounding the improvement to the 3G intersection. We believe that the public input process was fair, transparent, and that the result ("Option 2") is representative of the feedback provided by the public from those meetings. We further understand the following:

There were 4 public input meetings dating back to May 2016

- These meetings were advertised through direct mail campaigns to nearby residents, posted on social media, neighborhood association pages, and covered by the Lakewood Advocate
- o We feel that adequate notice/coverage was provided by the various groups involved

## • "Option 2" was selected by residents who took the time to go to the public input meetings beginning back in 2016

- o 70% (14 of 20) of the tables chose some version of the "Reverse-T" intersection (8 tables chose Option 2, 3 tables chose Option 4, and 3 tables chose Option 5)
- o 25% (5 of 20) of the tables voted for Option 1
- o "Option 1" was among the 5 options presented the first time, but was not selected
- Option 1 would increase the wait time at 3G by 3-4x over Option 2
  - o This will result in people cutting down side streets and overfilling neighborhood streets that were not intended to support the level of traffic
- 70% of the morning traffic currently takes Gaston from Garland
  - o TxDOT has studied Option 1 and Option 2 and does not anticipate any additional traffic being driven onto Gaston from Garland as a result of Option 2 versus Option 1

We support the decision that has been made by the public and TxDOT through the public input process, which is "Option 2".

Please do not delay this much needed enhancement to the 3G intersection any further and continue the process that was selected by local residents during the public input meetings.

Thank you,
Jesse & Beverly Brin
·



## Joshua Geyer

From: Lani Marshall <Lani.Marshall@txdot.gov>
Sent: Wednesday, December 05, 2018 4:47 PM

To: Keith Rola

Cc:Michelle Raglon; Christine Polito; Joshua GeyerSubject:RE: Gaston/Garland/Grand Intersection: Option #2

**Attachments:** 3G\_Letter\_of\_Support\_KR.docx

Mr. Rola,

My apologies that I am just now sending you a response. I would like to thank you for taking the time and providing us with your comments as well as Ms. Near's comments. Please note that it will be included in the official project documentation.

Sincerely,

Lani Marshall



Lani Marshall, P.E., LEED AP Project Delivery Office/Schematics Development Supervisor (214)319-6585 (Direct)

From: Keith Rola

Sent: Monday, November 26, 2018 8:18 AM

To: Lani Marshall

Subject: Gaston/Garland/Grand Intersection: Option #2

This email originated from outside of the organization. Do not click links or open attachments unless you recognize the sender and know the content is safe.

Please see the attached letter of support for the Gaston/Garland/Grand Intersection: Option #2.

Thank you.

Keith Rola

Dear TxDOT,

My name is Keith A. Rola and I am a local resident impacted by the decisions made relating to the Gaston/Garland/Grand intersection. I am writing you today to let you know my opinion on the proposed changes at the Garland/Gaston/Grand ("3G") intersection. We would like to inform you of our support of the process (and subsequent result) surrounding the improvement to the 3G intersection. We believe that the public input process was fair, transparent, and that the result ("Option 2") is representative of the feedback provided by the public from those meetings. We further understand the following:

## • There were 4 public input meetings dating back to May 2016

- o These meetings were advertised through direct mail campaigns to nearby residents, posted on social media, neighborhood association pages, and covered by the Lakewood Advocate
- o We feel that adequate notice/coverage was provided by the various groups involved

# • "Option 2" was selected by residents who took the time to go to the public input meetings beginning back in 2016

- o 70% (14 of 20) of the tables chose some version of the "Reverse-T" intersection (8 tables chose Option 2, 3 tables chose Option 4, and 3 tables chose Option 5)
- o 25% (5 of 20) of the tables voted for Option 1
- "Option 1" was among the 5 options presented the first time, but was not selected

### Option 1 would increase the wait time at 3G by 3-4x over Option 2

o This will result in people cutting down side streets and overfilling neighborhood streets that were not intended to support the level of traffic

# 70% of the morning traffic currently takes Gaston from Garland

o TxDOT has studied Option 1 and Option 2 and does not anticipate any additional traffic being driven onto Gaston from Garland as a result of Option 2 versus Option 1

# We support the decision that has been made by the public and TxDOT through the public input process, which is "Option 2".

Please do not delay this much needed enhancement to the 3G intersection any further and continue the process that was selected by local residents during the public input meetings.

Thank you,		
Keith A. Rola,		

Email to TxDOT: Lani.Marshall@txdot.gov



Proposed Intersection Improvement
State Highway (SH) 78 (Garland Road/East Grand Avenue) at Gaston Avenue
Dallas County, Texas
CSJ: 0009-02-067
November 13, 2018



Proposed Intersection Improvement
State Highway (SH) 78 (Garland Road/East Grand Avenue) at Gaston Avenue
Dallas County, Texas
CSJ: 0009-02-067
November 13, 2018

The Texas Department of Transportation is seeking your comments on the proposed project. All written comments are welcome. All written comments must be postmarked by November 28, 2018.


Ne live at less than block from Gaston.

Since we moved in, almost 40 years ago, the traffic on Gaston continues to increase to were short trips to whole Foods and the shapping center at Gaston and Garland road have become connewnat of a pain. Its you know, Gaston is a two land, be faintingfor street. We live one block south trooth of Beacon and have numerous cars driving an Huntley in both directions to award the stop light of Bracon & Gaston.

Le are opposed to directing six laws of Garlandroad on Gaston. There is no reason the balk of the traffic should continue on Grand Ave. Loward Iso to you:

(Per Texas Transportation Code, \$201.811(a)(5)): check each of the following boxes that apply to you:

🗅 I do business with TxDOT	
I could benefit manetarily from the project or other item about which I am commenting	
The environmental review, consultation, and other actions required by applicable Federal environmental laws project are being, or have been, carried-out by TxDOT pursuant to 23 U.S.C. 327 and a Memoran Understanding dated December 16, 2014, and executed by FHWA and TxDOT.	
NAME: Bernard Siegal	
Apdress:	





Proposed Intersection Improvement
State Highway (SH) 78 (Garland Road/East Grand Avenue) at Gaston Avenue
Dallas County, Texas
CSJ: 0009-02-067
November 13, 2018

The Texas Department of Transportation is seeking your comments on the proposed project. All written comments are welcome. All written comments must be postmarked by November 28, 2018.

Please Print
I am 100% against Option 2. Option a would force many
more cars down Gaston Ave. There is too much traffic on
Gaston, now. It is very dangerous for duldren crossing Buston to
get to school as is and by adding more cars you are increasing
the danger exponentially. Traffic would be increased so much
that drivers will cut through the neighborhood to avoid Guston
This is happening of present but would be worse. Frank Aug.
offers a direct route to I30 Gaston does not . Grand Ave
was built to handle the traffic - Gaston was not. Please, do
not direct more traffic to Gaston Ave. This would be a
HUGE mistate!

(Per Texas Transportation Code, §201.811(a)(5)); check each of the following boxes that apply to you:

- ☐ I am employed by TxDOT
- ☐ I do business with TxDOT
- I could benefit monetarily from the project or other item about which I am commenting

The environmental review, consultation, and other actions required by applicable Federal environmental laws for this project are being, or have been, carried-out by TxDDT pursuant to 23 U.S.C. 327 and a Memorandum of Understanding dated December 16, 2014, and executed by FHWA and TxDDT.

NAME Denise 5/4	en o	
ADDRESS:		
Cite		



Proposed Intersection Improvement
State Highway (SH) 78 (Garland Road/East Grand Avenue) at Gaston Avenue
Dallas County, Texas
CSJ: 0009-02-067
November 13, 2018

Please Print I paper TXDOT'S current option, 2
bourse ut encourages commercial trucks
wishing to leach 1830 and Dountown to
leave 15478 a designated truck courte,
and take Gaston avenue, a smaller road.
way that is not a truck coute again analy,
Option 2 was selected by 71 indurations gut
do not represent all of the the affected
Stakeholders and neighborhoods. Option 2
Is not une community preferred plan secale
1x DOI mad not considered the impact unt
Mus project well. There on the surrounding
communate.
(Per Texas Transportation Code, §201.811(a)(5)): check each of the following boxes that apply to you:
☐ I am employed by TxDOT
<ul> <li>□ I do business with TxDOT</li> <li>□ I could benefit monetarily from the project or other item about which I am commenting</li> </ul>
The environmental review, consultation, and other actions required by applicable Federal environmental laws for this project are being, or have been, carried-out by TxDOT pursuant to 23 U.S.C. 327 and a Memorandum of Understanding dated December 16, 2014, and executed by FHWA and TxDOT.
NAME: Jake Jackson
Address:



Proposed intersection Improvement
State Highway (SH) 78 (Garland Road/East Grand Avenue) at Gaston Avenue
Dallas County, Texas
CSJ: 0009-02-067
November 13, 2018

Please Print
1 papose Tx DOT's current notion 2 design because it
1 oppose TX DOT's current Option 2 design because it disrupts the current balance of traffic between Gaston and
Grand. I am poposed specifically because Option 2
re-aligns Garland Road directly onto Gaston Avenue,
diverting a larger proportion of traffic onto Gaston.
(Per Texas Transportation Code, §201.811(a)(5)): check each of the following boxes that apply to you:
☐ I am employed by TxDOT ☐ I do business with TxDOT
☐ I could benefit monetarily from the project or other item about which I am commenting
The environmental review, consultation, and other actions required by applicable Federal environmental laws for this project are being, or have been, carried-out by TxDOT pursuant to 23 U.S.C. 327 and a Memorandum of Understanding dated December 16, 2014, and executed by FHWA and TxDOT.
NAME: Marsha Drebelbis
Address:
CITY:
diam s



Proposed Intersection Improvement
State Highway (SH) 78 (Garland Road/East Grand Avenue) at Gaston Avenue
Dallas County, Texas
CSJ: 0009-02-067
November 13, 2018

Please Print
I am opposed to option 2 because
option 2 re-aligns of arland Road directly
onto Gaston Ave. differ the a larger
proportion of traffic onto Gaston. Please
oppose aption Z. Thank you.
8
(Per Texas Transportation Code, §201.811(a)(5)); check each of the following boxes that apply to you: □ I am employed by TxDOT
☐ I do business with TxDOT
☐ I could benefit monetarily from the project or other item about which I am commenting
The environmental review, consultation, and other actions required by applicable Federal environmental laws for the project are being, or have been, carried-out by TxDOT pursuant to 23 U.S.C. 327 and a Memorandum of
Understanding dated December 16, 2014, and executed by FHWA and TxDOT.
NAME: Elizabeth Trecartin
Address:
CITY:



Proposed Intersection Improvement
State Highway (SH) 78 (Garland Road/East Grand Avenue) at Gaston Avenue
Dallas County, Texas
CSJ: 0009-02-067
November 13, 2018

Please Print Beopone Tx Dot's current Option 2 doson
because it describe disrupts the current balance of
traffic Notween gaster and grand.
· We oppose the current oken horause!
bucked to transple thesets all sough to
5-I draw and travely upsdess Linet accept I-3
- It excourages commercial trudes usishing to
reach I-30 to loane SH78 a designated trade
route and take gaster Avenue a smaller roadere
that is not a truck route.
it removes a held lone of tracellic from garland
to Grand through the intersection, thoroly disproportion
burdening gaston Avenue
(Per Texas Transportation Code, §201.811(a)(5)): check each of the following boxes that apply to you:
□ I am employed by TxDOT
☐ I do business with TxDOT
🖸 I could benefit monetarily from the project or other item about which I am commenting
The environmental review, consultation, and other actions required by applicable Federal environmental laws for this project are being, or have been, carried-out by TxDOT pursuant to 23 U.S.C. 327 and a Memorandum of Understanding dated December 16, 2014, and executed by FHWA and TxDOT.
NAME: Dum Daniel and Papeur Stull
Address:



Proposed Intersection Improvement
State Highway (SH) 78 (Garland Road/East Grand Avenue) at Gaston Avenue
Dallas County, Texas
C\$J: 0009-02-067
November 13, 2018

Please Print
I oppose often 2 because that alternative
increases car, truck a other vehicular traffic
on Gaston Ave. Traffic on Gaston Ave already
exceeds its design capacity and option 2 just
exacerbates that condition.
I do favor any option that directs
Garland / Grand traffic toward I-30 and
bupassés Gaston Ale.
(Per Texas Transportation Code, §201.811(a)(5)); check each of the following boxes that apply to you:
☐ I am employed by TxDOT
☑ I do business with TxDOT  ☐ I could benefit monetarily from the project or other item about which I am commenting
The environmental review, consultation, and other actions required by applicable Federal environmental laws for this project are being, or have been, carried-out by TxDOT pursuant to 23 U.S.C. 327 and a Memorandum of
Understanding dated December 16, 2014, and executed by FHWA and TxDOT.  NAME:   State   P.E.   Drebelbis Ala P.E.   Company of the Company o
Address:
City:

# **Christine Polito**

From: Lani Marshall

Sent: Friday, November 09, 2018 2:16 PM

**To:** Brad Hickerson

**Cc:** Michelle Raglon; Christine Polito

**Subject:** RE: TxDOT 3G plan for Garland, Gaston, Grand - I support Option 2

**Attachments:** TxDOT letter supporting Option 2 - Garland-Gaston-Grand - Nov 2018.pdf

Mr. Hickerson,

Thank you for taking the time and providing us with your comment. Please note that it will be included in the official project documentation.

Sincerely,

Lani Marshall



Lani Marshall, P.E., LEED AP Project Delivery Office/Schematics Development Supervisor (214)319-6585 (Direct)

From: Brad Hickerson

Sent: Thursday, November 08, 2018 5:49 PM

To: Lani Marshall

Subject: TxDOT 3G plan for Garland, Gaston, Grand - I support Option 2

This email originated from outside of the organization. Do not click links or open attachments unless you recognize the sender and know the content is safe.

Dear Lani,

I support Option #2. I live along Garland Road, near the Arboretum. The approved Option #2 should be implemented as originally conceived and approved.

Thanks,

**Brad Hickerson** 

Dear TxDOT,

My name is Brad Hickerson, and I am a local resident living just off Garland Road near Emerald Isle. I'm directly impacted by the traffic along Garland Road and my morning commute to Downtown Dallas using Gaston. The decisions made relating to the Gaston/Garland/Grand intersection will have a huge impact on my quality of life and the future value of my home. I am writing you today to let you know my opinion on the proposed changes at the Garland/Gaston/Grand ("3G") intersection. I would like to inform you of my support of the TxDOT process (and subsequent result) surrounding the improvement to the 3G intersection. I believe that the public input process was fair, transparent, and that the result ("Option 2") is representative of the feedback provided by the public from those meetings. I further understand the following:

## There were 4 public input meetings dating back to May 2016

- These meetings were advertised through direct mail campaigns to nearby residents, posted on social media, neighborhood association pages, and covered by the Lakewood Advocate
- We feel that odequate notice/coverage was provided by the various groups involved

# "Option 2" was selected by residents who took the time to go to the public input meetings beginning back in 2016

- 70% (14 of 20) of the tables chose same version of the "Reverse-T" intersection (8 tables chose Option 2, 3 tables chose Option 4, and 3 tables chose Option 5)
- 25% (5 of 20) of the tables voted for Option 1
- "Option 1" was among the 5 options presented the first time, but was not selected

## Option 1 would increase the wait time at 3G by 3-4x over Option 2

 This will result in people cutting down side streets and overfilling neighborhood streets that were not intended to support the level of traffic

### 70% of the morning traffic currently takes Gaston from Garland

 TxDOT has studied Option 1 and Option 2 and does not onticipate any additional traffic being driven onto Gaston from Garland as a result of Option 2 versus Option 1

# I support the decision that has been made by the public and TxDOT through the public input process, which is "Option 2".

Please do not delay this much needed enhancement to the 3G intersection any further and continue the process that was selected by local residents during the public input meetings.

Thank you,

Email to TxDOT: Lani.Marshall@txdot.gov

# **Christine Polito**

From: Lani Marshall

**Sent:** Friday, November 09, 2018 7:32 PM

To:

**Cc:** Christine Polito; Michelle Raglon

Subject:RE: 3G - Letter of SupportAttachments:3G\_Letter\_of\_Support.pdf

Ms. McFarland,

Thank you for taking the time and providing us with your comment. Please note that it will be included in the official project documentation.

Sincerely,

Lani Marshall



Lani Marshall, P.E., LEED AP Project Delivery Office/Schematics Development Supervisor (214)319-6585 (Direct)

From: Elizabeth McFarland

November 09, 2018 11:59 AM

To: Lani Marshall

Subject: 3G - Letter of Support

This email originated from outside of the organization. Do not click links or open attachments unless you recognize the sender and know the content is safe.

Ms. Marshall,

I would like to offer my support to the Option 2 scheme for the 3G intersection in Dallas. Please see the attached form. I am a resident in the east Dallas area and drive that direction everyday taking my child to daycare. I also shop at the Tom Thumb and Whole foods, am a member of the YMCA on Gaston and frequent many of the establishments in the area. I do not agree with modifying the intersection that would create issues with people traveling to the other side of the lake, such as Option 1 would have.

Thank you for your time.

Regards,

### **Elizabeth McFarland**

Associate II | Project Management

# **GDA** Architects, LLC

Dear TxDOT,

My name is \*\*Life McGarland/Grand I am a local resident impacted by the decisions made relating to the Gaston/Garland/Grand intersection. I am writing you today to let you know my opinion on the proposed changes at the Garland/Gaston/Grand ("3G") intersection. We would like to inform you of our support of the process (and subsequent result) surrounding the improvement to the 3G intersection. We believe that the public input process was fair, transparent, and that the result ("Option 2") is representative of the feedback provided by the public from those meetings. We further understand the following:

- There were 4 public input meetings dating back to May 2016
  - These meetings were advertised through direct mail campaigns to nearby residents, posted on social media, neighbarhood association pages, and covered by the Lakewood Advocate
  - We feel that adequate notice/coverage was provided by the various groups involved
- "Option 2" was selected by residents who took the time to go to the public input meetings beginning back in 2016
  - o 70% (14 of 20) of the tables chose some version of the "Reverse-T" intersection (8 tables chose Option 2, 3 tables chose Option 4, and 3 tables chose Option 5)
  - 25% (5 of 20) of the tables voted for Option 1
  - "Option 1" was among the 5 options presented the first time, but was not selected
- Option 1 would increase the wait time at 3G by 3-4x over Option 2
  - This will result in people cutting down side streets and overfilling neighborhood streets that were not intended to support the level of traffic
- 70% of the morning traffic currently takes Gaston from Garland
  - TxDOT has studied Option 1 and Option 2 and does not onticipate any additional traffic being driven onto Gaston from Garland as a result of Option 2 versus Option 1

We support the decision that has been made by the public and TxDOT through the public input process, which is "Option 2".

Please do not delay this much needed enhancement to the 3G intersection any further and continue the process that was selected by local residents during the public input meetings.

THANK YOU.

Thank you,

Email to TxDOT: tani.Marshall@txdot.gov | DRIVE GARTON/GARWANI) to TAKE MY CHILD TO Mail to TxDOT: TxDOT Dallas District Office - 4777 East Highway 80, Mesquite, Texas 75150 DAY CARSE TYPE!

## **Christine Polito**

From: Lani Marshall

Sent: Wednesday, November 14, 2018 4:17 PM

**To:** Suzanne Sheaffer

**Cc:** Hoque Trish; Christine Polito; Michelle Raglon; Joshua Geyer (jgeyer@cpyi.com)

**Subject:** RE: Garland Road / US 78 / Gaston Intersection

Ms. Scheaffer,

Thank you for taking the time and providing us with your comment and suggestions on possible schematics adjustment. Please note that it will be included in the official project documentation.

Sincerely,

Lani Marshall



Lani Marshall, P.E., LEED AP Project Delivery Office/Schematics Development Supervisor (214)319-6585 (Direct)

From: Suzanne Sheaffer

Sent: Wednesday, November 14, 2018 1:09 PM To: Lani Marshall; <a href="michelle.ragion@txdot.gov">michelle.ragion@txdot.gov</a>

Cc: Hogue Trish

Subject: Garland Road / US 78 / Gaston Intersection

This email originated from outside of the organization. Do not click links or open attachments unless you recognize the sender and know the content is safe.

TO: Lani Marshall, TxDOT Project Manager

Michelle Ragion, Dallas Public Works Information Officer

RE: US 78 at Gaston Avenue Intersection Improvements

Thank you for the public hearing yesterday.

I am in favor of the project moving forward as is (with no changes and no delays) to improve this dangerous intersection. However, I have a concern about the left two turn lanes from Garland Road onto Grand Avenue. This needs to be fixed by the City and TxDOT.

My main concern is this is a REDUCTION from what is EXISTING (as shown on the enclosed graphics). This is a problem that will not be fully mitigated by signal light timing (which IS important to the function of this intersection, but not a solution).

Obviously, the city can work to remove traffic from this route through promoting ride share or DART rail line use. This should be a goal to reduce traffic volume. But with development happening it is much more likely traffic volumes will remain the same or increase.

RIGHT NOW there is traffic backed up on Garland Road every afternoon. By adding a light for Garland to Gaston, this will only increase wait times, and then DECREASING the lane "area" for cars waiting to turn onto Grand will only impact this traffic more.

In closing, thank you for the opportunity to express my concerns.

- 1) I hope the traffic light construction is NOT delayed in any way.
- 2) I am not concerned with the two lanes turning from Garland to Grand, I only wish the lanes were longer to accommodate cars waiting for the light.
- 3) \*\*\*\* It would be cheaper to run the traffic study NOW since they are familiar with the models and can add that scenario. Even if you don't release that to the public, the planners will have the information about how extending those lanes would impact the traffic. It's an important piece of the puzzle, and would be a LOW COST to do it now.
- 4) An analysis should be done now on how much it would cost to replace the pedestrian bridge (possibly as a Phase 2 separate project). The replacement of the bridge is necessary for the turn lanes to be extended.

I hope the enclosed visuals help you understand.

Southbound Garland (towards Grand Avenue)



3 Existing Lanes ~100' in length

- PROPOSED

  R=2500

  R=2500

  R=2500

  R=2500

  R=2500

  R=2500
- 2 Proposed (left turn) Lanes ~100' in length

#### Southbound Garland (towards Grand Avenue)



3 Existing Lanes ~100' in length

- PROPOSED

  REJER

  SOLUTION SELECTION SELECTION
- Solution: Extend length of lanes another 50 - 100 feet
- 2 Proposed (left turn) Lanes

BLOCKS TRAFFIC

~100' in length

### Southbound Garland (towards Grand Avenue)



PROPOSED

3 Existing Lanes

~100' in length

## BLOCKS TRAFFIC

Solution: Extend length of lanes another 50 - 100 feet

Constraint: Pedestrian Bridge

Suggest as Phase 2 (future fix) once funding can be obtained

The existing project should NOT be delayed

Suggest run traffic analysis NOW (low cost)

2 Proposed (left turn) Lanes

~100' in length

Traffic Volumes (per TxDOT)

Garland to Grand: peak AM - 868 \* peak PM - 808 \*

\* represents # of cars/trucks in one hour

Dear TxDOT,

My name is Fortest Blaylock and I am a local resident impacted by the decisions made relating to the Gaston/Garland/Grand intersection. I am writing you today to let you know my opinion on the proposed changes at the Garland/Gaston/Grand ("3G") intersection. We would like to inform you of our support of the process (and subsequent result) surrounding the improvement to the 3G intersection. We believe that the public input process was fair, transparent, and that the result ("Option 2") is representative of the feedback provided by the public from those meetings. We further understand the following:

# There were 4 public input meetings dating back to May 2016

- These meetings were advertised through direct mail campaigns to nearby residents, posted on social media, neighborhood association pages, and covered by the Lakewood Advocate
- We feel that adequate notice/coverage was provided by the various groups involved

# "Option 2" was selected by residents who took the time to go to the public input meetings beginning back in 2016

- o 70% (14 of 20) of the tables chose some version of the "Reverse-T" intersection (8 tables chose Option 2, 3 tables chose Option 4, and 3 tables chose Option 5)
- o 25% (5 of 20) of the tobles voted for Option 1
- "Option 1" was among the 5 options presented the first time, but was not selected

### Option 1 would increase the wait time at 3G by 3-4x over Option 2

 This will result in people cutting down side streets and overfilling neighborhood streets that were not intended to support the level of traffic

## 70% of the morning traffic currently takes Gaston from Garland

 TxDOT has studied Option 1 and Option 2 and does not anticipate any additional traffic being driven onto Gaston from Garland as a result of Option 2 versus Option 1

# We support the decision that hos been made by the public and TxDOT through the public input process, which is "Option 2".

Please do not delay this much needed enhancement to the 3G intersection any further and continue the process that was selected by local residents during the public input meetings.

Thank you,

Email to TxDOT: Lani.Marshall@txdot.gov

Dear TxDOT,

My name is Signor and I am a local resident impacted by the decisions made relating to the Gaston/Garland/Grand intersection. I am writing you today to let you know my opinion on the proposed changes at the Garland/Gaston/Grand ("3G") intersection. We would like to inform you of our support of the process (and subsequent result) surrounding the improvement to the 3G intersection. We believe that the public input process was fair, transparent, and that the result ("Option 2") is representative of the feedback provided by the public from those meetings. We further understand the following:

# There were 4 public input meetings dating back to May 2016

- o These meetings were advertised through direct mail campaigns to nearby residents, posted on social media, neighborhoad association pages, and covered by the Lakewood Advocate
- We feel that adequate notice/coverage was provided by the various groups involved

# "Option 2" was selected by residents who took the time to go to the public input meetings beginning back in 2016

- o 70% (14 of 20) of the tables chose some version of the "Reverse-T" intersection (8 tables chose Option 2, 3 tables chose Option 4, and 3 tables chose Option 5)
- 25% (5 of 20) of the tables vated for Option 1
- "Option 1" was among the 5 options presented the first time, but was not selected

## Option 1 would increase the wait time at 3G by 3-4x over Option 2

 This will result in people cutting down side streets and overfilling neighborhood streets that were not intended to support the level of traffic

### 70% of the morning traffic currently takes Gaston from Garland

 TxDOT has studied Option 1 and Option 2 and does not anticipate any additional traffic being driven onto Gaston from Garland as a result of Option 2 versus Option 1

# We suppart the decision that has been made by the public and TxDOT through the public input process, which is "Option 2".

Please do not delay this much needed enhancement to the 3G intersection any further and continue the process that was selected by local residents during the public input meetings.

Thank you,

Email to TxDOT: Lani.Marshall@txdot.gov

# Garland/Gaston/East Grand Intersection Option 2

Dear TxDOT,

My name is \_\_\_\_\_ and I am a local resident impacted by the decisions made relating to the Gaston/Garland/Grand intersection. I am writing you today to let you know my opinion on the proposed changes at the Garland/Gaston/Grand ("3G") intersection. We would like to inform you of our support of the process (and subsequent result) surrounding the improvement to the 3G intersection. We believe that the public input process was fair, transparent, and that the result ("Option 2") is representative of the feedback provided by the public from those meetings. We further understand the following:

# • There were 4 public input meetings dating back to May 2016

- These meetings were advertised through direct mail campaigns to nearby residents, posted on social media, neighborhood association pages, and covered by the Lakewood Advocate
- We feel that adequate notice/coverage was provided by the various groups involved

# •"Option 2" was selected by residents who took the time to go to the public input meetings beginning back in 2016

- •70% (14 of 20) of the tables chose some version of the "Reverse-T" intersection (8 tables chose Option 2, 3 tables chose Option 4, and 3 tables chose Option 5)
- •25% (5 of 20) of the tables voted for Option 1
- "Option 1" was among the 5 options presented the first time, but was not selected

## Option 1 would increase the wait time at 3G by 3-4x over Option 2

• This will result in people cutting down side streets and overfilling neighborhood streets that were not intended to support the level of traffic

# 70% of the morning traffic currently drives to Gaston from Garland

• TxDOT has studied Option 1 and Option 2 and does not anticipate any additional traffic being driven onto Gaston from Garland as a result of Option 2 versus Option 1

We support the decision that has been made by the public and TxDOT through the public input process, which is "Option 2". Please do not delay this much needed enhancement to the 3G intersection any further and continue the process that was selected by local residents during the public input meetings.

Thank you,

Email to TxDOT: Lani.Marshall@txdot.gov

Dregg Swing Juli Dwing

Dear TxDOT,

My name is Kevin Felton and I am a local resident impacted by the decisions made relating to the Gaston/Garland/Grand intersection. I am writing you today to let you know my opinion on the proposed changes at the Garland/Gaston/Grand ("3G") intersection. We would like to inform you of our support of the process (and subsequent result) surrounding the improvement to the 3G intersection. We believe that the public input process was fair, transparent, and that the result ("Option 2") is representative of the feedback provided by the public from those meetings. We further understand the following:

- There were 4 public input meetings dating back to May 2016
  - o These meetings were advertised through direct mail campaigns to nearby residents, posted on social media, neighborhood ossociotion pages, and covered by the Lakewood Advocate
  - We feel that adequate notice/coverage was provided by the various groups involved
- "Option 2" was selected by residents who took the time to go to the public input meetings beginning back in 2016
  - o 70% (14 of 20) of the tables chose some version of the "Reverse-T" intersection (8 tables chose Option 2, 3 tables chose Option 4, and 3 tables chose Option 5)
  - 25% (5 of 20) of the tables voted for Option 1
  - o "Option 1" was among the 5 options presented the first time, but was not selected
- Option 1 would increase the wait time at 3G by 3-4x over Option 2
  - This will result in people cutting down side streets and overfilling neighborhood streets that were not intended to support the level of traffic
- 70% of the morning traffic currently takes Gaston from Garland
  - TxDOT has studied Option 1 and Option 2 and does not anticipate any additional traffic being driven onto Gaston from Garland os a result of Option 2 versus Option 1

We support the decision that has been made by the public and TxDOT through the public input pracess, which is "Option 2".

Please do not delay this much needed enhancement to the 3G intersection any further and continue the process that was selected by local residents during the public input meetings.

Thank you.

Kevin Felton

Email to TxDOT: Lani.Marshall@txdot.gov

# Garland/Gaston/East Grand Intersection Option 2

Dear TxDOT,

# There were 4 public input meetings dating back to May 2016

- These meetings were advertised through direct mail campaigns to nearby residents, posted on social media, neighborhood association pages, and covered by the Lakewood Advocate
- We feel that adequate notice/coverage was provided by the various groups involved

# •"Option 2" was selected by residents who took the time to go to the public input meetings beginning back in 2016

- •70% (14 of 20) of the tables chose some version of the "Reverse-T" intersection (8 tables chose Option 2, 3 tables chose Option 4, and 3 tables chose Option 5)
- •25% (5 of 20) of the tables voted for Option 1
- "Option 1" was among the 5 options presented the first time, but was not selected

# Option 1 would increase the wait time at 3G by 3-4x over Option 2

- This will result in people cutting down side streets and overfilling neighborhood streets that were not intended to support the level of traffic
- 70% of the morning traffic currently drives to Gaston from Garland
  - TxDOT has studied Option 1 and Option 2 and does not anticipate any additional traffic being driven onto
     Gaston from Garland as a result of Option 2 versus Option 1

We support the decision that has been made by the public and TxDO'l' through the public input process, which is "Option 2". Please do not delay this much needed enhancement to the 3G intersection any further and continue the process that was selected by local residents during the public input meetings.

Thank	you,
-------	------

Name

Email to TxDOT: Lani, Marshall@txdot.gov

Dear TxDOT,

My name is Alyson Cobb and I am a local resident impacted by the decisions made relating to the Gaston/Garland/Grand intersection. I am writing you today to let you know my opinion on the proposed changes at the Garland/Gaston/Grand ("3G") intersection. We would like to inform you of our support of the process (and subsequent result) surrounding the improvement to the 3G intersection. We believe that the public input process was fair, transparent, and that the result ("Option 2") is representative of the feedback provided by the public from those meetings. We further understand the following:

- There were 4 public input meetings dating back to May 2016
  - These meetings were advertised through direct mail campaigns to nearby residents, posted on social media, neighborhood association pages, and covered by the Lakewood Advocate
  - We feel that adequate notice/coverage was provided by the various groups involved
- "Option 2" was selected by residents who took the time to go to the public input meetings beginning back in 2016
  - o 70% (14 of 20) of the tables chose some version of the "Reverse-T" intersection (8 tables chose Option 2, 3 tables chose Option 4, and 3 tables chose Option 5)
  - o 25% (5 of 20) of the tables voted for Option 1
  - o "Option 1" was among the 5 options presented the first time, but was not selected
- Option 1 would increase the wait time at 3G by 3-4x over Option 2
  - This will result in people cutting down side streets and overfilling neighborhood streets that were not intended to support the level of traffic
- 70% of the morning traffic currently takes Gaston from Garland
  - TxDOT has studied Option 1 and Option 2 and daes not anticipate any additional traffic being driven onto Gaston from Garland as a result of Option 2 versus Option 1

We support the decision that has been made by the public and TxDOT through the public input process, which is "Option 2".

Please do not delay this much needed enhancement to the 3G intersection any further and continue the process that was selected by local residents during the public input meetings.

Thank you,

Email to TxDOT: Lani.Marshall@txdot.gov

Dear TxDOT,

My name is Mark Cobb and I am a local resident impacted by the decisions made relating to the Gaston/Garland/Grand intersection. I am writing you today to let you know my opinion on the proposed changes at the Garland/Gaston/Grand ("3G") intersection. We would like to inform you of our support of the process (and subsequent result) surrounding the improvement to the 3G intersection. We believe that the public input process was fair, transparent, and that the result ("Option 2") is representative of the feedback provided by the public from those meetings. We further understand the following:

# There were 4 public input meetings dating back to May 2016

- These meetings were advertised through direct mail campaigns to nearby residents, posted on social media, neighborhood association pages, and covered by the Lakewood Advocate
- We feel that adequate natice/coverage was provided by the various graups involved

# "Option 2" was selected by residents who took the time to go to the public input meetings beginning back in 2016

- 70% (14 of 20) of the tables chose some version of the "Reverse-T" intersection (8 tobles chose Option 2, 3 tables chose Option 4, and 3 tables chose Option 5)
- o 25% (5 of 20) of the tables voted for Option 1
- "Option 1" was among the 5 options presented the first time, but was not selected

# Option 1 would increase the wait time at 3G by 3-4x over Option 2

 This will result in people cutting down side streets and overfilling neighborhood streets that were not intended to support the level of traffic

# 70% of the morning traffic currently takes Gaston from Garland

 TxDOT has studied Option 1 and Option 2 and does not anticipate any additional traffic being driven onto Gaston from Garland as a result of Option 2 versus Option 1

# We support the decision that has been made by the public and TxDOT through the public input process, which is "Option 2".

Please do not delay this much needed enhancement to the 3G intersection any further and continue the process that was selected by local residents during the public input meetings.

Thank you,

Email to TxDOT: Lani.Marshall@txdot.gov

Vard Coll

# **Christine Polito**

From: Lani Marshall

Sent: Monday, November 26, 2018 10:52 AM

To: Michelle Raglon; Christine Polito; Joshua Geyer (jgeyer@cpyi.com)

**Cc:** Dan Perge; Tony Hartzel; Lacey Rodgers **Subject:** FW: HWY 78 at Gaston 3G Project

**Attachments:** Petition · Mark Clayton\_ Stop EXCESSIVE TRAFFIC from being funneled into Lakewood.

Demand a better design for \_3G'! · Change.org.pdf; 3G Options — Lakewood Citizens

for Responsible Traffic.pdf

FYI.



Lani Marshall, P.E., LEED AP Project Delivery Office/Schematics Development Supervisor (214)319-6585 (Direct)

From: Vik Raha

Sent: Sunday, November 25, 2018 3:55 PM

To: Lani Marshall

Subject: Fw: HWY 78 at Gaston 3G Project

FYI!

From: Julie Bentley

Sent: Sunday, November 25, 2018 11:13 AM

To: Vik Raha; Jon Pherigo

Subject: HWY 78 at Gaston 3G Project

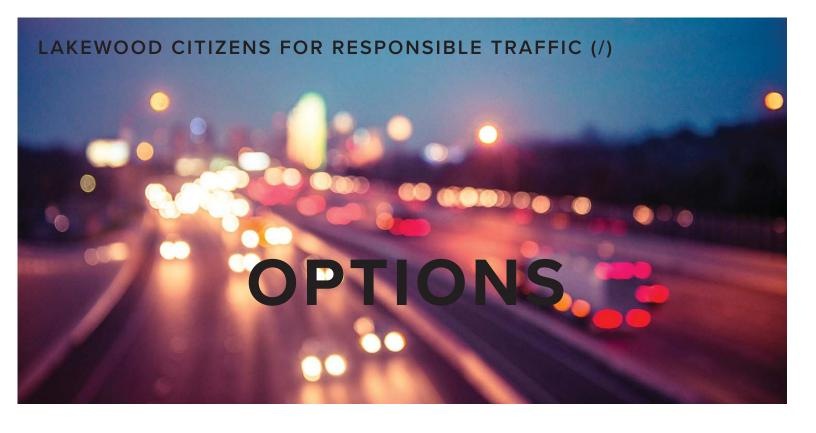
This email originated from outside of the organization. Do not click links or open attachments unless you recognize the sender and know the content is safe.

Good afternoon Mr. Raha,

It was a pleasure speaking with you during the meeting on November 13th. I am attaching the documents that you requested regarding the information that 'Say No to Option 2" group is distributing as facts.

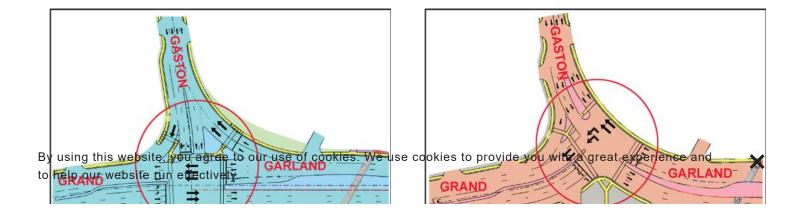
v/r,

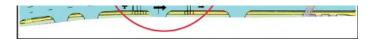
Julie Bentley

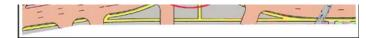


# 3G Proposed Options

OPTION #1: YES OPTION #2: NO







# WHY YES

- Safer Streets- Same Garland/Grand traffic flow to I-30.
- Garland/Grand is a six lane highway and under capacity.
- Balanced traffic flow.
- Safer for pedestrians- Keeps kids and families safe.

## WHY NO

- Danger to Gaston Avenue- Removes direct access to I-30.
- Gaston is a residential street and already over capacity.
- Redistributes traffic flow onto residential streets.
- Removes a full lane of capacity from Garland to Grand.

# LET YOUR VOICE BE HEARD.

# WE WANT RE-DEVELOPMENT WITH SAFE STREETS.

Option #1 is the only option.

TAKE ACTION (/TAKE-ACTION)

# REQUEST LAWN SIGN

Help get our voices heard. Put a sign in your yard in support of Option #1.

# DONATE

If you would like to help support Option #1, please consider a donation.

Donate  $\rightarrow$  (/donate)

# STAY INFORMED

Keep up to date on the latest news regarding Option #1.

Subscribe → (/stay-informed)

 $Help \rightarrow (/lawn-sign)$ 

WHO WE ARE (/WHO-WE-ARE/) HOW TO HELP STAY INFORMED (/STAY-INFORMED/)

CONTACT (/CONTACT-US/)

By using this website, you agree to our use of cookies. We use cookies to provide you with a great experience and to help our website run effectively.

X

# Skip to main content

- •
- Start a petition
  - Browse
  - Membership

- My petitions
- Start a petition
- Membership
- Search
- Log in or sign up

# Log in

Log in

Don't have an account? Sign up

Log in with Facebook

or

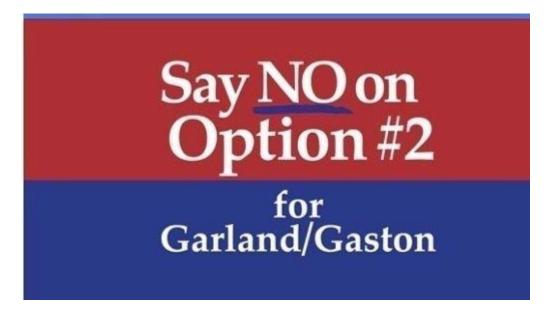
Email

Password


Forgot password?

Log in

By joining, or logging in via Facebook, you accept Change.org's Terms of Service and Privacy Policy.



# Stop EXCESSIVE TRAFFIC from being funneled into Lakewood. Demand a better design for "3G"!



**661 have signed.** Let's get to 1,000!



## Sarah Lamb started this petition to Phillip Kingston and 9 others

The current proposed plan that was drafted by TxDOT and the City of Dallas is set to move forward in the planning phase if we do not garner enough signatures and formal comments by February 2, 2018. We need you to act now! The current proposal that is strongly favored by both the city and the state is flawed and truly affects our East Dallas neighborhood, in ways that will be felt by far more than just the residents and business owners on Gaston Avenue. Any increase in traffic on Gaston Avenue divides our neighborhood in half, discourages pedestrians from walking to our local businesses, and prevents our families from safety walking and driving through our neighborhoods.

The current proposal (provided in the link below as **Image A**) is being referred to as a the "Reverse T Grand Avenue intersects Gaston/Garland Proposal" and truly directs drivers to continue onto Gaston Avenue from Highway 78 (Garland Road/Grand Ave). The primary flaw with this proposal is that it encourages the main flow of commuter and commercial truck traffic to be pushed into a highly residential area (Gaston Avenue), rather than continuing on Highway 78 towards IH30. The currently proposed plan essentially requires drivers to actively "turn left" to remain on the state highway. We propose that the city and TxDOT move to redesign this intersection "To a T" (provided in the link below as **Image B**); where drivers have to stop at a traffic light and actively decide to turn onto Gaston Avenue from Highway 78 (Garland Road/Grand Ave). **Please refer to the links provided below for images of the two plans. Please also find further, in-depth information below.** 

In order to affect the most change please sign this petition, AND print and mail the "Meeting Comment Form", to be post marked by February 2, 2018. (We have provided links to download either a blank or completed form or your convenience).

# LINKS TO PLAN IMAGES AND COMMENT FORMS:

#### CLICK HERE FOR IMAGE A

### CLICK HERE FOR IMAGE B

# CLICK HERE FOR BLANK MEETING COMMENT FORM

# CLICK HERE FOR COMPLETED MEETING COMMENT FORM

## ADDITIONAL AND PERTINENT INFORMATION:

# A BETTER WAY - MORE ABOUT OUR PROPOSED "T" INTERSECTION DESIGN SOLUTION:

As illustrated in the plan diagram (provided in the link above as **Image B**), this intersection should be designed "to a T" intersection with a straight alignment for State Highway 78 (Garland Road/East Grand Ave) and a simple right turn lane onto Gaston Ave This "T" intersection is a variation on one of TxDOT's own previous design alternatives that we encourage them to return to for design direction. A "T" design would:

Straighten SH 78 to make it easily navigable for commuters driving Downtown and beyond to reach IH30 (a more appropriate thoroughfare) and discourage the use of Gaston Ave by those who simply pass through our neighborhoods for Downtown destinations at high speeds

- -Provide traffic lights and create a right turn lane onto Gaston to allow local traffic to easily navigate the intersection and reach local residences and businesses
- -Eliminate wide-radius turns in favor of a standard right turn lane to reduce confusion, reduce speeds, and increase predictability for all users
- -Decrease traffic on Gaston Ave and promote safety for our residents.
- Decrease crosswalk lengths, making them safer for pedestrians and cyclists
- -Create a confusion-free intersection that conforms to existing Dallas Plan documents including the Thoroughfare Plan, Complete Streets, and the Garland Road Initiative
- -Design for lower speeds at the intersection and on Gaston Ave.
- Allow for easier entry and exit from the surrounding businesses and residences, both for cars and pedestrians
- -Reduce paving and flooding and increase permeable surfaces for better stormwater management.

Allow for future traffic calming initiatives along Gaston Ave (once the traffic is funneled our way, there is no going back).

# WHY THE CURRENT "REVERSE T GRAND AVENUE INTERSECTS GASTON/GARLAND" PLAN IS FLAWED:

The proposed intersection plan (provided in the link above as **Image A**) was designed with a flawed assumption that SH 78 and Gaston Ave are equal roadways—when in reality, Gaston Ave is a residential street densely lined with homes and driveways and not designed to handle the traffic demands of a state highway. The proposed design creates a wide right turn off of Garland Road onto Gaston Avenue, essentially making a right turn the dominant or new "straight" path and funneling traffic onto Gaston Ave. Those who wish to remain on the highway towards Grand Ave are essentially forced to make a left turn to do so—The proposed design does not consider the impacts beyond the limits of the intersection and creates the following problems for our East Dallas neighborhoods

Encourages highway traffic, including commuters and large commercial trucks, through our neighborhood, increasing noise levels and decreasing the safety and navigability of our streets for our residents!

Drastically reduces safety for the residents of Gaston Ave Children live on this street and are at risk every time they walk out their front doors or are driven out of their driveways. High speed traffic accidents are a regular occurrence and entering and existing driveways has become increasingly dangerous in recent years

-Precludes future traffic calming and pedestrian access initiatives for Gaston Ave by increasing traffic volumes to a point of no return and making it dangerous for pedestrians and drivers throughout the neighborhood to reach our local businesses and restaurants. Even if better pedestrian crossing were built, walking or biking to Whole Foods and Lakewood Shopping Center would be dangerous due to the increased traffic volume There is still hope, but this is the first step!

Makes the intersection confusing for those who do not use it regularly, such as visitors to White Rock Lake and the Arboretum. By making Gaston Ave. the dominant path, over Grand Ave., we are unnecessarily increasing traffic through our neighborhood and possibly creating a situation where non residents frequently utilize our home and business driveways to turn around and return to SH 78.

ACTION IS NEEDED NOW! Please sign this petition, AND print and mail the "Meeting Comment Form" provided through the links above, to be post marked by February 2, 2018.

# Start a petition of your own

This petition starter stood up and took action. Will you do the same? Start a petition

Start a petition of your own

This petition starter stood up and took action Will you do the same?

# **Updates**

Show up TONIGHT and OPPOSE Option #2! Get your voice on record and "Say NO on Option 2"...

Show up TONIGHT and OPPOSE Option #2! Get your voice on record and "Say NO on Option 2"

### FINAL PUBLIC HEARING:

TxDOT WILL build Option #2 if we don't show up in force tonight (November 13, 2018) at the Dallas Arboretum @ 6pm (formal presentation starts at 7 PM), Rosine Hall.

This is the FINAL public hearing, and you must get your opinion on record in order for your voice to be heard.



speak out against TxDOT's Option #2 tonight:

reporter and tell them you Oppose Option #2, and support the community preferred plan

2) Speak to an open microphone for up to 3 minutes, and tell them that you Oppose Option #2 because it re-3 ran Lamb
3 flours ago

Yiew all updates and submit a public hearing comment form (provided by TxDOT at the public hearing), and make sure that every adult member of your household does the same

Reasons for signing

\*you are not limited to just one of these three methods, you can vocalize your opposition for Option #2 by



ber of your household to get their opposition to Option #2 on record If they nsider hand-delivering a signed letter including their name and address, on their

#2 are

There an innert of State Inghway 78 (SH 78/ aka Garland/Grand) onto our over burdened Gaston Avenue Gailya Silham III Worths as that wish to STAY on the Highway and continue onto I-30, to take a LEFT in There's already an excess of traffic on Gaston. To approve this plan will ruin what's left of the Lakewood walkable area. We need plans that INCLUDE walkable area not ones that discourage them!!

2) TxDOT's Option #2 REMOVES a FULL lane of traffic onto Grand Currently there are 2 FULL lanes from Garland to Grand, and 1 shared lane. Option #2 will only provide 1 FULL lane and 1 short LEFT turn lane to Grand, leaving only 1 5 lanes to accommodate the 18,700 vehicles a day that wish to stay on the highway

Sharse show up TONIGHT and Oppose Option #2, and force TxDOT and the City of Dallas to address our 2 biggest concerns with their flawed plan Tweet

Report tions or to find out how else you can get involved, please visit LCFRT org or email us at info@lcfrt org



t's meeting, please email info@lcfrt org to get a copy of the public meeting form so submitted on record.

Michael Karnowski 10 months ago
A T intersection is the only way to make Gaston Ave safe again!

• 3

S		
	nn	TC
. 3	ша	u c

**Tweet** 

Report

View all reasons for signing

Report a policy violation

# Complete your signature

661 have signed. Let's get to 1,000!



By signing, you accept Change.org's <u>Terms of Service</u> and <u>Privacy Policy</u>, and agree to receive occasional emails about campaigns on Change.org. You can unsubscribe at any time.

Sign this petition

# Today: Sarah is counting on you

Sarah Lamb needs your help with "Mark Clayton: Stop EXCESSIVE TRAFFIC from being funneled into Lakewood. Demand a better design for "3G"!" Join Sarah and 660 supporters today

Sign this petition

# Petitions promoted by other Change.org users

Promoted by 29 supporters



Access Del Mar South Beach, Bluffs and Trails

The railroad track bisects Del Mar along 1.5 miles of sensitive coastal bluff. Del Mar... Read more




# Save the Brooklyn Heights Promenade

The Brooklyn Daily Eagle reports, "The city's Department of Transportation (DOT)... Read more

Sign the petition

**Promoted by 14 supporters** 



Save West Tubac's Rural Land from Puma Club Development!

The Santa Cruz County Planning & Earning Commission is reviewing a... Read more



#### Lower speed limit to save hundreds of Brown Pelicans from death each year in south Texas

Every year, hundreds of Brown Pelicans are run over by cars along a 3-mile stretch... Read more

Sign the petition

**Promoted by 183 supporters** 



#### Save the forested lands near Old Reedy Creek within RDU's project area.

At the June 28th Public Workshop #7, the Airport's land use plan was unveiled. This plan... Read more





#### Save Pā'ia Town from Mass Development

Update On Aug. 29th 2017 - Pa'ia Attorney, David Spee, hosted a Community... Read more

Sign the petition

**Promoted by 86 supporters** 



#### **Save These Victorian Rowhouses from Demolition!**

UNLESS IMMEDIATE ACTION is taken, these three 1880's-era rowhouses will be... Read more





#### Save Big Creek park from Krause Tennis Center Monstrosity

Big Creek Park in Roswell off Old Alabama Road is currently home to a forest full of... Read more

Sign the petition

**Promoted by 7 supporters** 



Tell The US Forest Service To Stop The Smoke....Put The Fires Out!

US Forest Service Administrators are engaged in purposeful fire, smoke and heat... Read more







**Don't Undermine Memphremagog's Purity** 

Don't Undermine Memphremagog's Purity We, the undersigned, are... Read more

Sign the petition

**Promoted by 3,840 supporters** 



Kellogg's: Stop destroying rainforests for cheap palm oil!

We are sisters, Asha and Jia and we love orangutans. We're big fans of Orangutan Jungle... Read more





#### Show Me Heartland Hyperloop Kansas City to Saint Louis

Get in the loop inside Interstate 70 to speed over 500 miles per hour. Shuttle from... Read more

#### Sign the petition

- Company
- About
- <u>Impac</u>
- Careers
- Team

- Community
- Blog
- Press
- Support
- Help
- Guides
- Privacy
- Policies
- Connect
- Twitter
- Facebook

English (United States) ▼

- © 2018, Change.org, PBC
- Certified B Corporation

English (United States) ▼

Sign thi petition

#### **Christine Polito**

From: Mitra Shamsa

Wednesday, November 28, 2018 7:51 PM Sent:

To: Lani Marshall

Cc: Christine Polito; Michelle Raglon; 'Joshua Geyer'

**Subject:** RE: 3 G- Garland, Gaston and Grand

This email originated from outside of the organization. Do not click links or open attachments unless you recognize the sender and know the content is safe.

#### Thanks,

Mitra Shamsa

From: Lani Marshall [mailto:Lani.Marshall@txdot.gov] Sent: Wednesday, November 28, 2018 5:49 PM

To: Mitra Shamsa

Cc: Christine Polito <Christine.Polito@txdot.gov>; Michelle Raglon <Michelle.Raglon@txdot.gov>; Joshua Geyer

(jgeyer@cpyi.com) <jgeyer@cpyi.com>

Subject: RE: 3 G- Garland, Gaston and Grand

Mitra,

Thank you for taking the time and providing us with your comments. Please note that it will be included in the official project documentation.

Sincerely,

Lani Marshall



Lani Marshall, P.E., LEED AP Project Delivery Office/Schematics Development Supervisor (214)319-6585 (Direct)

From: Mitra Shamsa

Sent: Wednesday, November 28, 2018 4:09 PM

To: Lani Marshall

Subject: 3 G- Garland, Gaston and Grand

This email originated from outside of the organization. Do not click links or open attachments unless you recognize the sender and know the content is safe.

I am an East Dallas homeowner, and I am writing you today about the Garland, Gaston, Grand intersection. I **support Option 2**, as it improves pedestrian and driver safety, adds sidewalks and trail connections, increases efficiency, and is the result of a long and thorough public process. I hope to see the intersection work begin soon, with Option 2 as the final design.

Thanks,

Mitra Shamsa







Proposed Intersection Improvement
State Highway (SH) 78 (Garland Road/East Grand Avenue) at Gaston Avenue
Dallas County, Texas
CSJ: 0009-02-067
November 13, 2018

The Texas Department of Transportation is seeking your comments on the proposed project. All written comments are welcome. All written comments must be postmarked by November 28, 2018.

Please Print

I oppose Option 2 because it deliberately disconnects the
direct path between 6 lane Garland and Grand Avenues.
It unevenly redirects and increases traffic volume onto 2
lanes of residential Gaston Avenue. As a native East-
Dallaste, I knew first-hand the pith volume of traffic
that passes through this intersection, and can only
magne just how backed up and delayed this large
intersection will become based on the proposed turn
Igne layout The current construction suggestion will
Slow Garland to Fast Engend traffic and strongly impact
the primarily residential Greston Avenue divers, ultimated
hurting all issers of the intersection; PLEASE RE-THINK TH
(Per Texas Transportation Code, §201.811(a)(5)); check each of the following boxes that apply to you:
☐ I am employed by TxDOT
☐ I do business with TxDOT ☐ I could benefit monetarily from the project or other item about which I am commenting
The environmental review, consultation, and other actions required by applicable Federal environmental laws for this project are being, or have been, carried-out by TxDOT pursuant to 23 U.S.C. 327 and a Memorandum of Understanding dated December 16, 2014, and executed by FHWA and TxDOT.
NAME: Brent Bailey
Address:
CITY:



Proposed Intersection Improvement
State Highway (SH) 78 (Garland Road/East Grand Avenue) at Gaston Avenue
Dallas County, Texas
CSJ: 0009-02-067
November 13, 2018

The Texas Department of Transportation is seeking your comments on the proposed project. All written comments are welcome. All written comments must be postmarked by November 28, 2018.

Please Print
I oppose Option 2. It changes traffic flow in a way
that has a negative effect on a broad area. Option
2 inappropriately places the focus of traffic diversion
onto Gaston Aye's narrow and undivided 4 lanes, rather
than East Grand's wide row and divided & lanes. Gaston
is already over-capacity, while East Grand is under-utilized.
Option 2 directly sends more traffic down Gaston, while
discouraging traffic onto Grand.
(Per Texas Transportation Code, §201.811(a)(5)): check each of the following boxes that apply to you:
☐ I am employed by TxDOT
☐ I do business with TxDOT
☐ I could benefit monetarily from the project or other item about which I am commenting
The environmental review, consultation, and other actions required by applicable Federal environmental laws for this project are being, or have been, carried-out by TxDOT pursuant to 23 U.S.C. 327 and a Memorandum of Understanding dated December 16, 2014, and executed by FHWA and TxDOT.
NAME: Justin Bailey
Address:



Proposed Intersection Improvement
State Highway (SH) 78 (Garland Road/East Grand Avenue) at Gaston Avenue
Dallas County, Texas
CSJ: 0009-02-067
November 13, 2018

The Texas Department of Transportation is seeking your comments on the proposed project. All written comments are welcome. All written comments must be postmarked by November 28, 2018.

Please Print + mace Nobyth 7. bardyle I Ameron, count
traffic throstering safety of revolents, pederman
(Per Texas Transportation Code, §201.811(a)(5)): check each of the following boxes that apply to you: ☐ I am employed by TxDOT ☐ I do business with TxDOT ☐ I could benefit monetarily from the project or other item about which I am commenting
The environmental review, consultation, and other actions required by applicable Federal environmental laws for this project are being, or have been, carried-out by TxDOT pursuant to 23 U.S.C. 327 and a Memorandum of Understanding dated December 16, 2014, and executed by FHWA and TxDOT.  NAME:



Proposed Intersection Improvement
State Highway (SH) 78 (Garland Road/East Grand Avenue) at Gaston Avenue
Dallas County, Texas
CSJ: 0009-02-067
November 13, 2018

The Texas Department of Transportation is seeking your comments on the proposed project. All written comments are welcome. All written comments must be postmarked by November 28, 2018.

(Per Texas Transportation Code, §201.811(a)(5)): check each of the following boxes that apply to you:
☐ I am employed by TxDOT
☐ I do business with TxDOT
I could benefit monetarily from the project or other item about which I am commenting
The environmental review, consultation, and other actions required by applicable Federal environmental laws for this project are being, or have been, carried-out by TxDOT pursuant to 23 U.S.C. 327 and a Memorandum of Understanding dated December 16, 2014, and executed by FHWA and TxDOT.
NAME: DAVID J. BALLEY
Address:
City:
300 200



Propose d Intersection Improvement
State Highway (SH) 78 (Gerland Road/East Grand Avenue) at Gaston Avenue
Dalles County, Texas
CSJ: 0009-02-067
November 13, 2018

The Texas Department of Transportation is seeking your comments on the proposed project. All written comments are welcome. All written comments must be postmarked by November 28, 2018.

Please Pont

I oppose TxDOTs current Option 2 design because it disrupts the current balance of traffic between Gaston and Grand. Specifically, I am opposed to the current plan because:

- Option 2 re-aligns Garland Road directly onto Gaston Avenue, making Gaston the more accessible route
  and directing a larger proportion of traffic onto It.
- It removes the straight alignment of Garland/Grand and thereby impedes direct access to I-30, South Dallas and Downtown.
- . It forces drivers who wish to remain on Grand and reach I-30 to take a left turn to do so.
- It removes a full lane of traffic from Garland to Grand through the intersection, thereby disproportionally burdening Gaston Avenue. Will wood & Move Tipo MVM
- It encourages commercial trucks wishing to reach I-30 and Downtown to leave SH78 -- a designated truck
  route -- and take Gaston Avenue, a smaller roadway that is NOT a truck route.

Option 2 was selected by 71 individuals who do not represent all of the affected stakeholders and neighborhoods. Option 2 is not a community preferred plan because TxDOT has NOT to considered the impact that this project will have on the surrounding community.

(Per Texas Transportation Code. §201.811(a)(5)): check each of the following boxes that apply to you:
☐ I am employed by TxDOT
☐ I do business with TxDOT
□ I could benefit monetarily from the project or other item about which I am commenting
The environmental review, consultation, and other actions required by applicable Federal environmental laws for this project are being, or have been, carried-out by TxDOT pursuant to 23 U.S.C. 327 and a Memorandum of Understanding dated December 16, 2014, and executed by FHWA and TxDOT.  NAME: WWW.
Anness:



Proposed Intersection Improvement
State Highway (SH) 78 (Garland Road/East Grand Avenue) at Gaston Avenue
Dallas County, Texas
CSJ: 0009-02-067
November 13, 2018

The Texas Department of Transportation is seeking your comments on the proposed project. All written comments are welcome. All written comments must be postmarked by November 28, 2018.

Please Print 10P POSE TX DOT & CURRENT & DESINGN BECAU	isa it
DISPUPIS THE CURRENT BALANCE OF TRASSIC BETWEEN GASION	
GRAND, IAM SPECISICALLY OPPOSED TO CHERENT PLAN BE	CAUSE
OPTION Z RE-ALIGNS GARLAND ROAD DIRECTLY ONTO GASTON I	KVEYU
DONERTING A LARBER PROPORTION 08 TRASIC UNTO GA	STON
	~
(Per Texas Transportation Code, §201.811(a)(5)); check each of the following boxes that apply to you:	
<ul> <li>□ I am employed by TxDOT</li> <li>□ I do business with TxDOT</li> <li>□ I could benefit monetarily from the project or other item about which I am commenting</li> </ul>	
The environmental review, consultation, and other actions required by applicable Federal environmental law project are being, or have been, carried-out by TxDOT pursuant to 23 U.S.C. 327 and a Memorar Understanding dated December 16, 2014, and executed by FHWA and TxDOT.	s for this ndum of
NAME: MENA A SARACIDOFE ADDRESS:	

CITY:

#### GASTON/GARLAND/GRAND INTERSECTION; OPTION #2

#### Dear TxDOT,

My name is Amanda M. Johnson. I am a resident of Forest Hills that is directly impacted by the decisions made relating to the Gaston/Garland/Grand intersection. I write to let you know my opinion on the proposed changes at the Garland/Gaston/Grand ("3G") intersection. We believe that the public input process was fair, transparent, and that the result ("Option 2") is representative of the feedback provided by the public from those meetings. We further understand the following:

- There were 4 public input meetings dating back to May 2016
  - o These meetings were advertised through direct mail campaigns to nearby residents, posted on world media, neighborhood association pages, and covered by the Lakewood Advocate
  - We feel that adequate notice/coverage was provided by the various groups involved
- "Option 2" was selected by residents who took the time to go to the public input meetings beginning back in 2016
  - 20% (14 of 20) of the tables chose some version of the "Reverse-1" intersection (8 tables chose Option 2, 3 tables chose Option 4, and 3 tables chose Option 5)
  - 5 25% (5 of 20) of the tables voted for Option 1
  - 5 "Option 1" was among the 5 options presented the first time, but was not selected
- Option 1 would increase the wait time at 3G by 3-4x over Option 2
  - z This will result in people cutting down side streets and overfilling neighborhood streets that were not intended to support the level of traffic
- 70% of the morning traffic currently takes Gaston from Garland
  - TxDOT has studied Option 1 and Option 2 and does not anticipate any additional traffic being divien onto Gaston from Garland as a result of Option 2 versus Option 1

## We support the decision that has been made by the public and TxDOT through the public input process, which is "Option 2".

Please do not delay this much needed enhancement to the 3G intersection any further and continue the process that was selected by local residents during the public input meetings.

Very Truly Yours,

Amanda IVI. Johnson

Email to TxDOT: Lani.Marshall@txdot.gov

Mail to TxDOT: TxDOT Dallas District Office - 4777 East Highway 80, Mesquite, Texas 75150

#### GASTON/GARLAND/GRAND INTERSECTION; OPTION #2

Dear TxDOT,

My name is Price L. Johnson. I am a resident of Forest Hills that is directly impacted by the decisions made relating to the Gaston/Garland/Grand intersection. I write to let you know my opinion on the proposed changes at the Garland/Gaston/Grand ("3G") intersection. We believe that the public input process was fair, transparent, and that <u>the result ("Option 2") is representative of the feedback provided by the public</u> from those meetings. We further understand the following:

- There were 4 public input meetings duting back to May 2016
  - These meetings were advertised through direct mail campaigns to nearby residents, posted on social media, neighborhood association pages, and covered by the Lakewood Advocate
  - We feel that adequate notice/coverage was provided by the various groups involved
- "Option 2" was selected by residents who took the time to go to the public input meetings beginning back in 2016
  - 5 "70% (14 of 20) of the tables chose some version of the "Reverse-T" intersection (δ tables chose Option 2, 3 tables chose Option 4, and 3 tables chose Option 5)
  - a 25% (5 of 20) of the tables voted for Option 1
  - "Option 1" was among the 5 options presented the first time, but was not selected
- Option 1 would increase the wait time at 3G by 3-4x over Option 2
  - O This will result in people cutting down side streets and overfilling neighborhood streets that were not intended to support the level of traffic
- 70% of the morning traffic currently takes Gaston from Garland
  - TxDOT has studied Option 1 and Option 2 and does not unticipate any additional traffic being driven onto Gaston from Garland as a result of Option 2 versus Option 1

## We support the decision that has been made by the public and TxDOT through the public input process, which is "Option 2".

Please do not delay this much needed enhancement to the 3G intersection any further and continue the process that was selected by local residents during the public input meetings.

Very Truly Yours,

Price L. Johnson

Email to TxDOT: Lani.Marshall@txdot.gov

Mail to TxDOT: TxDOT Dallas District Office - 4777 East Highway 80, Mesquite, Texas 75150



#### **Petitions**

#### **Chelsea Miller**

From: Lani Marshall <Lani.Marshall@txdot.gov>
Sent: Tuesday, November 13, 2018 1:49 PM

**To:** john botefuhr

**Cc:** Christine Polito; Michelle Raglon; Joshua Geyer

**Subject:** RE: 3 G

#### Mr. Botefuhr,

Thank you for taking the time and providing us with your comments. Please note that it will be included in the official project documentation. I look forward to meeting you in person tonight.

Sincerely,

Lani Marshall



Lani Marshall, P.E., LEED AP Project Delivery Office/Schematics Development Supervisor (214)319-6585 (Direct)

From: john botefuhr

Sent: Tuesday, November 13, 2018 11:08 AM

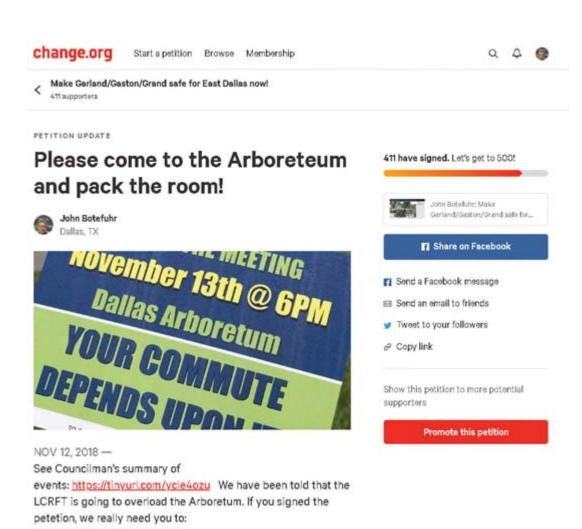
To: Lani Marshall Subject: 3 G

This email originated from outside of the organization. Do not click links or open attachments unless you recognize the sender and know the content is safe.

#### Lani,

Here is my petition supporting Option 2. There are 400+ signatures. I understand that this may only count as one comment, but I'd like to enter it into the public comments. Thank you!

https://www.change.org/p/john-botefuhr-make-garland-gaston-grand-safe-for-dallas-now/u/23595740



With every good wish,

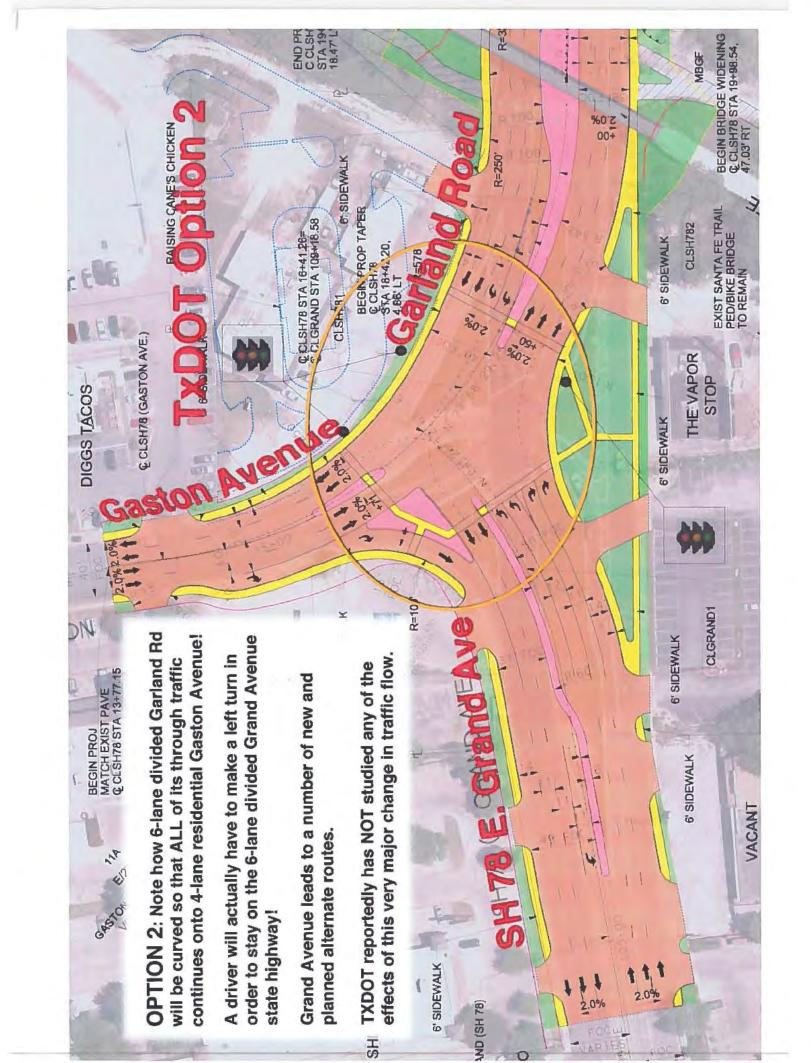
John Botefuhr

#### Adjust Chiropractic

acticdallas.com/

#### Typos subject to dictation and auto correct errors.

The information contained in this message and any attachments is intended only for the use of the individual or entity to which it is addressed, and may contain information that is PRIVILEGED, CONFIDENTIAL, and exempt from disclosure under applicable law. If you are not the intended recipient, you are prohibited from copying, distributing, or using the information. Please contact the sender immediately by return e-mail and delete the original message from your system. Typos subject to voice dictation errors.



## change.org





Stop EXCESSIVE TRAFFIC from being fun...

665 supporters



# Say NO on Option #2

for Garland/Gaston

Stop EXCESSIVE TRAFFIC from being funneled into Lakewood. Demand a better design for "3G"!

## **Share this petition**



Sarah Lamb started this petition to Phillip Kingston and 9 others

The current proposed plan that was drafted by TxDOT and the City of Dallas is set to move forward in the planning phase if we do not garner enough signatures and formal comments by February 2, 2018. We need you to act now! The current proposal that is strongly favored by both the city and the state is flawed and truly affects our East Dallas neighborhood, in ways that will be felt by far more than just the residents and business owners on Gaston Avenue. Any increase in traffic on Cacton Avanua dividas our naighborhood

in half, discourages pedestrians from walking to our local businesses, and prevents our families from safety walking and driving through our neighborhoods.

The current proposal (provided in the link below as Image A) is being referred to as a the "Reverse T Grand Avenue intersects Gaston/Garland Proposal" and truly directs drivers to continue onto Gaston Avenue from Highway 78 (Garland Road/Grand Ave). The primary flaw with this proposal is that it encourages the main flow of commuter and commercial truck traffic to be pushed into a highly residential area (Gaston Avenue), rather than continuing on Highway 78 towards IH30. The currently proposed plan essentially

requires drivers to actively "turn left" to remain on the state highway. We propose that the city and TxDOT move to redesign this intersection "To a T" (provided in the link below as Image B); where drivers have to stop at a traffic light and actively decide to turn onto Gaston Avenue from Highway 78 (Garland Road/Grand Ave). Please refer to the links provided below for images of the two plans. Please also find further, indepth information below.

currently proposed plan essentially

In order to affect the most change please sign this petition, AND print and mail the "Meeting Comment Form", to be post marked by February 2, 2018. (We have provided links to download either a blank or completed form or vour convenience).

LINKS TO PLAN IMAGES AND COMMENT FORMS:

CLICK HERE FOR IMAGE A

**CLICK HERE FOR IMAGE B** 

CLICK HERE FOR BLANK MEETING
COMMENT FORM

CLICK HERE FOR COMPLETED MEETING
COMMENT FORM

ADDITIONAL AND PERTINENT INFORMATION:

## A BETTER WAY - MORE ABOUT OUR PROPOSED "T" INTERSECTION DESIGN SOLUTION:

As illustrated in the plan diagram (provided in the link above as Image B), this intersection should be designed "to a T" intersection with a straight alignment for State Highway 78 (Garland Road/East Grand Ave) and a simple right turn lane onto Gaston Ave. This "T" intersection is a variation on one of TxDOT's own previous design alternatives that we encourage them to return to for design direction. A "T" design would:

-Straighten SH 78 to make it easily

navigable for commuters driving

Downtown and beyond to reach IH30 (a
more appropriate thoroughfare) and
discourage the use of Gaston Ave by those
who simply pass through our
neighborhoods for Downtown destinations
at high speeds.

- -Provide traffic lights and create a right turn lane onto Gaston to allow local traffic to easily navigate the intersection and reach local residences and businesses.
- -Eliminate wide-radius turns in favor of a standard right turn lane to reduce confusion, reduce speeds, and increase predictability for all users.

- -Decrease traffic on Gaston Ave and promote safety for our residents.
- -Decrease crosswalk lengths, making them safer for pedestrians and cyclists.
- -Create a confusion-free intersection that conforms to existing Dallas Plan documents including the Thoroughfare Plan, Complete Streets, and the Garland Road Initiative.
- -Design for lower speeds at the intersection and on Gaston Ave.
- -Allow for easier entry and exit from the surrounding businesses and residences, both for cars and pedestrians.

- -Reduce paving and flooding and increase permeable surfaces for better stormwater management.
- -Allow for future traffic calming initiatives along Gaston Ave. (once the traffic is funneled our way, there is no going back).

## WHY THE CURRENT "REVERSE T GRAND AVENUE INTERSECTS GASTON/GARLAND" PLAN IS FLAWED:

The proposed intersection plan (provided in the link above as **Image A)** was designed with a flawed assumption – that

SH 78 and Gaston Ave are equal roadways - when in reality, Gaston Ave is a residential street densely lined with homes and driveways and not designed to handle the traffic demands of a state highway. The proposed design creates a wide right turn off of Garland Road onto Gaston Avenue, essentially making a right turn the dominant or new "straight" path and funneling traffic onto Gaston Ave. Those who wish to remain on the highway towards Grand Ave. are essentially forced to make a left turn to do so. The proposed design does not consider the impacts beyond the limits of the intersection and creates the following problems for our East Dallas neighborhoods:

- -Encourages highway traffic, including commuters and large commercial trucks, through our neighborhood, increasing noise levels and decreasing the safety and navigability of our streets for our residents!
- -Drastically reduces safety for the residents of Gaston Ave. Children live on this street and are at risk every time they walk out their front doors or are driven out of their driveways. High speed traffic accidents are a regular occurrence and entering and existing driveways has become increasingly dangerous in recent years.
- -Precludes future traffic calming and

pedestrian access initiatives for Gaston Ave by increasing traffic volumes to a point of no return and making it dangerous for pedestrians and drivers throughout the neighborhood to reach our local businesses and restaurants. Even if better pedestrian crossing were built, walking or biking to Whole Foods and Lakewood Shopping Center would be dangerous due to the increased traffic volume. There is still hope, but this is the first step!

-Makes the intersection confusing for those who do not use it regularly, such as visitors to White Rock Lake and the Arboretum. By making Gaston Ave. the dominant path, over Grand Ave., we are unnecessarily increasing traffic through

situation where non-residents frequently utilize our home and business driveways to turn around and return to SH 78.

ACTION IS NEEDED NOW! Please sign this petition, AND print and mail the "Meeting Comment Form" provided through the links above, to be post marked by February 2, 2018.

### change.org

Recipient: Phillip Kingston, Adam Medrano, Clay Jenkins, Teresa Daniels, Mike Cantrell,

Eric Johnson, Donald Huffines, Bob Hall, Victoria Neave, Mark Clayton

Letter: Greetings,

Stop EXCESSIVE TRAFFIC from being funneled into Lakewood. Demand a

better design for "3G"!

## **Signatures**

Name	Location	Date
Sarah Lamb	Dallas, US	2018-01-20
Elizabeth Blackburn	Dallas, TX	2018-01-20
Lila Stewart	Dallas, TX	2018-01-20
Nate Blackburn	Dallas, TX	2018-01-20
Genniva Bruce	Dallas, TX	2018-01-20
Nora Clark	Dallas, TX	2018-01-20
Michael Karnowski	Dallas, TX	2018-01-20
Michelle Rehberger	Dallas, TX	2018-01-20
Neer Srivastava	Dallas, TX	2018-01-20
Aaron Shockey	Alabama	2018-01-20
Lyndea Shear	Dallas, TX	2018-01-20
Carissa Drury	Dallas, TX	2018-01-20
Cheryl Hilgenbrink	Alabama	2018-01-20
Dianna Drury	Dallas, TX	2018-01-20
Clay Hartmann	Dallas, TX	2018-01-20
Pamela Fitzpatrick	Dallas, TX	2018-01-20
Speshal Love Valdez	Dallas, TX	2018-01-20
Amber Gosdin	Dallas, TX	2018-01-20
Chris Scholl	Neptune, NJ	2018-01-20
Fernanda Ruiz	US	2018-01-20

Name	Location	Date
Eileen Nageotte-Wilk	US	2018-01-20
Kimberly Desch	US	2018-01-20
MaryM Zis	US	2018-01-20
Tonya Smith	US	2018-01-20
Cecy Holg	Los Angeles, CA	2018-01-20
Damien Steele	US	2018-01-20
Liz Michielli	US	2018-01-20
Nancy H Brown	US	2018-01-20
Kelli Ingersoll	Dallas, TX	2018-01-20
Tracy Pell	Dallas, TX	2018-01-20
Judy Babinski	Dallas, TX	2018-01-20
Tracy McElhenie	Dallas, TX	2018-01-20
Ashley Hartley	Alabama	2018-01-20
Kate Moseley	Dallas, TX	2018-01-20
Susie Picaso	Fort Worth, TX	2018-01-20
Hayley Haines	Oklahoma	2018-01-20
Robert Coker	Dallas, TX	2018-01-20
Amy Patrick-Kirby	Dallas, TX	2018-01-20
Debra Scharlau	Dallas, TX	2018-01-20
Sonja Staron	Dallas, TX	2018-01-20
swathy ramaswamy	Dallas, TX	2018-01-20
Merritt Drury	Alabama	2018-01-20

Name	Location	Date
John Allen	Dallas, TX	2018-01-21
Gilda Kessner	Dallas, TX	2018-01-21
Lia Frankiewicz	Dallas, US	2018-01-21
Aeron Brown	Dallas, TX	2018-01-21
Savannah Brown	Alabama	2018-01-21
Kate Moebel	Dallas, TX	2018-01-21
Anthony Pichardo	Dallas, TX	2018-01-21
Felix Mormann	Dallas, TX	2018-01-21
Joy Brown	Arlington, TX	2018-01-21
Heidi Vanderbrook	Alabama	2018-01-21
Greg Odegaard	Dallas, TX	2018-01-21
Susan Matusewicz	Alabama	2018-01-21
Rebecca Harris	Dallas, TX	2018-01-21
Lisa Carr	Dallas, TX	2018-01-21
Ross Harris	Dallas, TX	2018-01-21
Thom Powell	Dallas, TX	2018-01-21
Andrew Kern	Dailas, TX	2018-01-21
Stephanie Brown	Dallas, TX	2018-01-21
Deborah Campdera	Dallas, TX	2018-01-21
Mike Lamb	Alabama	2018-01-21
Jessica Therive	Dallas, TX	2018-01-21
Myrna Vance	Alabama	2018-01-21

Name	Location	Date
Christen Richardson	Dallas, TX	2018-01-21
Brigitte Therivel	Kingwood, TX	2018-01-21
Janet Blair	Alabama	2018-01-21
Silvio Jordão	Caraúbas, Brazil	2018-01-21
Rose Costa	San Francisco, CA	2018-01-21
Annette Wilson	Dallas, TX	2018-01-21
Jacob Click	Dallas, TX	2018-01-21
John Dunn	Dallas, TX	2018-01-21
Kim Horton	Alabama	2018-01-21
Sarah Clancy	Alabama	2018-01-21
Toni Scott	Dallas, TX	2018-01-21
Kathy Townsley	Dallas, TX	2018-01-21
Drew Osborne	Dallas, TX	2018-01-21
Jennifer Gibson	Cheshire, CT	2018-01-21
June Martin	Dallas, TX	2018-01-21
travis stein	Austin, TX	2018-01-21
Julianne Gaspard	Dallas, TX	2018-01-21
Kenneth Daniel	Alabama	2018-01-21
Priscilla Rau	Dallas, TX	2018-01-21
Janick Burton	US	2018-01-21
John Brewer	US	2018-01-21
Jackie Young	Dallas, TX	2018-01-21

Name	Location	Date
Amanda Carlisle	US	2018-01-21
Katyanne O'Mara	Dallas, TX	2018-01-21
Holland Brown	Dallas, TX	2018-01-21
Susan Burlingame	Cheshire, CT	2018-01-21
rex kirby	dallas, TX	2018-01-21
Casey Green	Dallas, TX	2018-01-21
Robert Stobaugh	Dallas, TX	2018-01-21
Brendan Baum	Dallas, TX	2018-01-21
Heather Fuscellaro	Dallas, TX	2018-01-21
Irfan Farukhi	Alabama	2018-01-21
Julie Stroup	US	2018-01-21
Carmen Marsh	Honolulu, HI	2018-01-21
Kim Dickman	Dallas, TX	2018-01-21
Trey Troegel	Dallas, TX	2018-01-21
Melanie Vanlandingham	Dallas, TX	2018-01-21
Alison Parker	Dallas, TX	2018-01-21
Rebecca Massoud	Longview, US	2018-01-21
Larry Tate	Dallas, TX	2018-01-21
Gailya Silhan	Dallas, TX	2018-01-21
Heidi Starr	Dallas, TX	2018-01-21
Wayne Noble	Dallas, TX	2018-01-21
Bonnie LeVecchio	Dallas, TX	2018-01-21

Name	Location	Date
Michelle Meyer	Dallas, TX	2018-01-21
Jennifer Spivey	US	2018-01-21
April Slovensky	Dallas, TX	2018-01-21
Hannah Wood	Dallas, US	2018-01-21
James Melton	Dallas, TX	2018-01-21
thomas donahue	Dallas, TX	2018-01-21
Mary Stout	Dallas, TX	2018-01-21
Lauren Trahan	Alabama	2018-01-21
Julie Ramsay	Dallas, TX	2018-01-21
Shari Brown	Alabama	2018-01-21
Nathan Offerdahl	Dallas, TX	2018-01-21
Sharon Acevedo	Dallas, TX	2018-01-21
Edward Hernandez	US	2018-01-21
Paul Markillie	US	2018-01-21
Theresa Harris	Texas	2018-01-21
Chase Griffith	Dallas, TX	2018-01-21
Dean Whinery	Mexico, Mexico	2018-01-21
Marcia Schneider	Texas	2018-01-21
Ana m Gonzalez	Garland, TX	2018-01-21
Dale Clark	Allen, TX	2018-01-22
Nancy Chapman-Green	Alabama	2018-01-22
John MacGregor	Dallas, TX	2018-01-22

Name	Location	Date
Kristy Halyburton	Dallas, TX	2018-01-22
Lekha Wright	Grand Prairie, TX	2018-01-22
Sarah Noble	Dallas, TX	2018-01-22
Sterling Abraham	Dallas, TX	2018-01-22
Kristy Halyburton	Dallas, TX	2018-01-22
Sussie DeMello	Dallas, TX	2018-01-22
Cindy Overby	Dallas, TX	2018-01-22
Steven Hartsell	Alabama	2018-01-22
Darla Roden	Dallas, TX	2018-01-22
Melissa Walter	Dallas, TX	2018-01-22
Jill DeShazo	Dallas, TX	2018-01-22
Emily Guthrie	Dallas, TX	2018-01-22
Claus Fleckenstein	Alabama	2018-01-22
Lance Rose	Denison, TX	2018-01-22
Julie Whitmire	dallas, TX	2018-01-22
karen berend	Dallas, TX	2018-01-22
Taylor Downs	Dallas, TX	2018-01-22
Vince Poscente	Dallas, TX	2018-01-22
Midge Moseley	Dallas, TX	2018-01-22
Amy Carenza	Dallas, TX	2018-01-22
Melisa Rau	Dallas, TX	2018-01-22
Aida Cortes	Plano, TX	2018-01-22

Name	Location	Date
Travis Booe	Dallas, TX	2018-01-22
Sharon Miller	Dallas, TX	2018-01-22
Greg Lorie	Dallas, TX	2018-01-22
Shelley Broyles	Dallas, TX	2018-01-22
Kyle Kidd	Alabama	2018-01-22
Melissa Heckendorn	Texas	2018-01-22
Beverly Coulter	Grand Prairie, TX	2018-01-22
Patrick Bell	Dallas, TX	2018-01-22
Kimberly Heape	Alabama	2018-01-22
James Miller	Dallas, TX	2018-01-22
Rita Brooks	Dallas, TX	2018-01-22
David Bailey	Dallas, TX	2018-01-22
Lauren Miller	Dallas, TX	2018-01-22
Edward Brooks	Dallas, TX	2018-01-22
Barbara Koegl	Dallas, TX	2018-01-22
Ryan Wright	Dallas, TX	2018-01-22
Carolyn Whitworth	Pico Rivera, CA	2018-01-22
Penny Anderly	Dallas, TX	2018-01-22
Robert Moore	Texas	2018-01-22
Justin Bailey	Austin, TX	2018-01-22
Terry Conner	Dallas, TX	2018-01-22
Anne Conner	Dallas, TX	2018-01-22

Name	Location	Date
Blake Wilson	Dallas, TX	2018-01-22
Steve Putnam	Dallas, TX	2018-01-22
Elizabeth Bari	US	2018-01-22
Jenní Tittle	Dallas, TX	2018-01-22
Virginia Triplett	Dallas, TX	2018-01-22
Jillian Kohl	Alabama	2018-01-22
Jillian Kohl	Dallas, TX	2018-01-22
Robyn Brandenburg	Dallas, TX	2018-01-22
Mackenzie Squires	Frisco, TX	2018-01-22
Kathleen Stevenson	Dallas, TX	2018-01-22
Blair Wagner	Dallas, TX	2018-01-22
Mike Daane	Dallas, TX	2018-01-22
Brittany Hoffman	Alabama	2018-01-22
Stephanie Titcomb	Dallas, TX	2018-01-22
Carol Hensley	Dallas, TX	2018-01-22
p johnson	dallas, TX	2018-01-22
Jeffrey Benson	Dallas, TX	2018-01-22
Donna Coker	Dallas, TX	2018-01-22
Ann Gaspari	Dallas, TX	2018-01-22
Nancy Mapes	Dallas, TX	2018-01-22
Mark Purdey	Alabama	2018-01-23
Melinda Johnson	Dallas, TX	2018-01-23

Name	Location	Date
Julie Keith	Oklahoma	2018-01-23
Laura Weaver	Dallas, TX	2018-01-23
Brittany Benson	Dailas, TX	2018-01-23
Mary Poss	Alabama	2018-01-23
Heather Hicks	US	2018-01-23
natasha allen	US	2018-01-23
Ryan Heirigs	US	2018-01-23
Blake Ihrig	US	2018-01-23
Rachel Preuss	US	2018-01-23
Janice Lennox	US	2018-01-23
Veronica Rogers	US	2018-01-23
Kauhane Lopes	US	2018-01-23
Joe Recktenwald	US	2018-01-23
Holly Sutter	US	2018-01-23
Yochanan Rosenbaum	US	2018-01-23
Jordan Mccleese	US	2018-01-23
Lazer Portugal	US	2018-01-23
Jay Schlez	US	2018-01-23
iris owens	US	2018-01-23
Moshe Freund	US	2018-01-23
tracy hefner	US	2018-01-23
Janice Truitt	US	2018-01-23

Name	Location	Date
Rachel Ruth	US	2018-01-23
Penny Phillips	US	2018-01-23
Janet Malone	Knoxville, IA	2018-01-23
Kimberly Smearman	US	2018-01-23
Christina Mullens	US	2018-01-23
Kuntal Biswas	US	2018-01-23
Susan Gort	US	2018-01-23
Crissa Hedding	US	2018-01-23
Susan Maurillo Prostor	US	2018-01-23
Melissa Duenas	US	2018-01-23
Lisa Lopez	US	2018-01-23
Sally Shaw	Garland, US	2018-01-23
Michele McCoy	Dallas, TX	2018-01-23
Andrew Triplett	Richardson, TX	2018-01-23
J. Richard Gallagher	Dallas, TX	2018-01-23
Cynthia Bailey	Dallas, TX	2018-01-23
Norman Alston	Dallas, TX	2018-01-23
DeJean MELTON	Austin, TX	2018-01-23
Joanna Hampton	Dallas, TX	2018-01-23
Kathy Wall	Alabama	2018-01-23
Jenni Lamoreaux	Alabama	2018-01-23
Chris Herrmann	Dallas, TX	2018-01-23

Name	Location	Date
Teresa Kulwiccki	Dallas, TX	2018-01-23
Matt Armentrout	Dallas, US	2018-01-23
Kristin Boyd	Dallas, TX	2018-01-23
Julie Clarke	Fort Lauderdale, FL	2018-01-23
Wesley Hartley	Alabama	2018-01-23
Lorraine Young	Dallas, TX	2018-01-23
Linda Broyles	Dallas, TX	2018-01-23
Mark Engen	Wylie, TX	2018-01-23
courtney ortegon	Dallas, TX	2018-01-23
Maria Rivera	US	2018-01-23
Eric Thayer	US	2018-01-23
Matt Perkins	US	2018-01-23
Robby Strozier	US	2018-01-23
Rebecca Smith	Alabama	2018-01-23
Ashutosh Malpani	US	2018-01-23
Adam Kaluba	US	2018-01-23
Jill Goldberg	US	2018-01-23
LaThea Fisher	US	2018-01-23
Jenn Schnaidt	US	2018-01-23
Korie Niekrasz	US	2018-01-23
n gigga	US	2018-01-23
Anne Hulser	US	2018-01-23

Name	Location	Date
Loretta johnson	US	2018-01-23
Rivky Zimmerman	US	2018-01-23
Jennifer Roberts	Dallas, TX	2018-01-23
Cassie Penttila	US	2018-01-23
Marina Dojchinov	US	2018-01-23
Maria Cotamo	US	2018-01-23
Kathy Futrell	Seattle, WA	2018-01-23
Anthony Ortegon	Texas	2018-01-23
Georgia Osorio	US	2018-01-23
Mark Polsky	US	2018-01-23
Valerie Martinez	US	2018-01-23
Cindy Perilstein	US	2018-01-23
Wendy Owens	US	2018-01-23
Dinesh Sharma	us	2018-01-23
Edgar Robert	US	2018-01-23
Daniele Boyer	US	2018-01-23
alex corbett	US	2018-01-23
Pewds Hater	US	2018-01-23
Suzy Moritz	Dallas, TX	2018-01-23
Edward Laurson	Denver, CO	2018-01-23
Marcia Smith	Dallas, TX	2018-01-23
Beverly Regan	Alabama	2018-01-23

Name	Location	Date
Elaine Fischer	Roanoke, VA	2018-01-23
Lisa Painter	Arlington, TX	2018-01-23
Alex Fergus	Dallas, TX	2018-01-23
Paul Chapel	Dallas, TX	2018-01-23
Mary Yoost	Alabama	2018-01-23
Suzanna Hill Angarola	Dallas, TX	2018-01-24
Austin Heape	Alabama	2018-01-24
Liz Teuscher	US	2018-01-24
Toni Hamilton	US	2018-01-24
Vicki Batman	Dallas, US	2018-01-24
Suzé Gilbert	Stamford, CT	2018-01-24
Jules Angelley	Dallas, US	2018-01-24
Matt Nedella	Dallas, TX	2018-01-24
Lindsay Nedella	Alabama	2018-01-24
Donna Keaton	Alabama	2018-01-24
Janet Orr	Dallas, TX	2018-01-24
Skylar Champion	Dallas, TX	2018-01-24
Lindsey Diaz	Alabama	2018-01-24
Amanda Thurman	Dallas, TX	2018-01-24
Edward Maestri	Dallas, TX	2018-01-24
Marissa Birdi	Texas	2018-01-24
AMBER RICHARDS	Dallas, TX	2018-01-24

Name	Location	Date
Jaclyn Amend	Dallas, TX	2018-01-24
JEFFREY Bucek	Bay City, TX	2018-01-24
Laura Wilensky	Pleasanton, CA	2018-01-24
Liz Zeigler	Plano, TX	2018-01-24
Kyle Rains	Dallas, TX	2018-01-24
Chris Yetts	Dallas, TX	2018-01-24
John Larkin	Dallas, TX	2018-01-24
Swathy Ram	Alabama	2018-01-24
Cynthia Walkup	Dallas, TX	2018-01-24
Emmett Long	Dallas, TX	2018-01-24
Darren Davis	US	2018-01-24
Maria Renteria	US	2018-01-24
Mary Reeh	Dailas, TX	2018-01-24
Jocelyn ancheta	Dallas, TX	2018-01-24
Gary Dyke	US	2018-01-24
Glenda Satterfield	Eureka Springs, AR	2018-01-24
Sherry Lundswick	Dallas, TX	2018-01-24
Julianne Abelmann	Dallas, TX	2018-01-24
Betty Parrett	Dallas, TX	2018-01-24
Mary Wright	Shelbyville, KY	2018-01-24
Ileana Cuevas	Dallas, TX	2018-01-24
Brett Pinkus	Dailas, TX	2018-01-24

Name	Location	Date
Steve Titcomb	Dallas, TX	2018-01-24
Clay Harrison	Spring, TX	2018-01-24
June Dales	Dallas, TX	2018-01-24
Robert Loftus	Breckenridge, TX	2018-01-24
patricia snyder	Dallas, TX	2018-01-24
Erich Kirk	Dallas, TX	2018-01-24
Cynthia Timms	Dallas, TX	2018-01-24
Jon Long	US	2018-01-24
Antonio Sanchez	US	2018-01-24
Patricia Arias	US	2018-01-24
RedElisa Mendoza	Miami, FL	2018-01-24
Regina Watson	US	2018-01-24
William Read	Dallas, TX	2018-01-24
Don Peppentenzza	US	2018-01-24
Grant Lapovich	US	2018-01-24
Branden Patton	US	2018-01-24
Juan Sepulveda	US	2018-01-24
Tristan Duncan	US	2018-01-24
Spencer Kane	US	2018-01-24
Steven Shalvey	US	2018-01-24
Kami Mazzolini	US	2018-01-24
Julie Goeden	US	2018-01-24

Name	Location	Date
Brenda Almenas	US	2018-01-24
Janice Cooper	Seabrook, TX	2018-01-24
James Cooper	Seabrook, TX	2018-01-24
Susan Clark	Dallas, TX	2018-01-24
Nancy Wilson	Dallas, TX	2018-01-24
NANCY PRIOLO	Texas	2018-01-24
Brook Botsch	Dallas, TX	2018-01-24
George Wanstrath	Dallas, TX	2018-01-24
Cynthia Denton	Leander, TX	2018-01-24
Amber Hartmann	US	2018-01-24
martha wanstrath	Dallas, TX	2018-01-24
Donna Cunningham	Dallas, TX	2018-01-24
Violet Deatherage	Dallas, TX	2018-01-24
Teresa Gibson	DALLAS, TX	2018-01-24
Rebecca Dodson-Pinkus	Alabama	2018-01-24
curtis marsh	Dallas, TX	2018-01-24
Patti Miller	Dallas, TX	2018-01-24
Melanie Wester	Dallas, TX	2018-01-24
Annette Dodson	Schulenburg, TX	2018-01-24
Robert Gilbreath	Dallas, TX	2018-01-24
David Gedalia	Alabama	2018-01-24
Alan Harris	Dallas, TX	2018-01-24

Name	Location	Date
Bobbi Willhite	Austin, TX	2018-01-24
Mary Guenveur	Dallas, TX	2018-01-24
John Keller	Dallas, TX	2018-01-24
Deborah Barnd	Dallas, TX	2018-01-25
David Castillo	Dallas, TX	2018-01-25
Marcie Bell	Dallas, TX	2018-01-25
JoAnne Crist	Alabama	2018-01-25
Edward Torres	Alabama	2018-01-25
Laura Classen	Parker, CO	2018-01-25
Christy Tornelli	Dallas, TX	2018-01-25
Lena Mullaney	Reston, VA	2018-01-25
Patricia Yoxall	Dallas, TX	2018-01-25
Norma Dickey	Dallas, TX	2018-01-25
Jim Kipp	Dallas, TX	2018-01-25
David Stroup	Alabama	2018-01-25
Tracy Hale	Dallas, TX	2018-01-25
TRACY FLETCHER	Dallas, TX	2018-01-25
Grace Blackmon	US	2018-01-25
Chad Stockton	Dallas, TX	2018-01-25
Brent Bailey	Alabama	2018-01-25
roberto cortez	New York, NY	2018-01-25
Christine McDanald	Dallas, TX	2018-01-25

3-01-25 3-01-25 3-01-25 3-01-25
3-01-25 3-01-25
3-01-25
0125
3-01-25
3-01-25
3-01-25
3-01-25
3-01-25
3-01-25
3-01-25
3-01-25
3-01-25
3-01-25
3-01-25
3-01-25
3-01-25
3-01-25
3-01-25
3-01-26
3-01-26 <sup>-</sup>
3-01-26

Name	Location	Date
Allison Biel	Dallas, TX	2018-01-26
Denise Kuitunen	Dallas, TX	2018-01-26
Karen Roberts	Dallas, TX	2018-01-26
KARINE GREGORIAN	US	2018-01-26
Amit B	US	2018-01-26
Joshua Morrison	US	2018-01-26
Rebecca Van Horn	Oklahoma City, OK	2018-01-26
Adam Jones	US	2018-01-26
Lori Davenport	US	2018-01-26
Stephanie Aviles	US	2018-01-26
Jay Harmon	US	2018-01-26
Willie Henry	US	2018-01-26
Leticia Ruiz	US	2018-01-26
Ronda Kay Moreland	Irving, TX	2018-01-26
Ellen Drake	Dallas, TX	2018-01-26
Stacey Stabenow	Dallas, TX	2018-01-26
Shelley Vatzlavick	Dallas, TX	2018-01-26
cassandra tomassetti	dallas, TX	2018-01-27
kaye glore	Alpharetta, GA	2018-01-27
Mark Terry	Alabama	2018-01-27
William Angelley	Dallas, TX	2018-01-27
Bria Humphrey	Dallas, TX	2018-01-27

Name	Location	Date
Terri Raith	Dallas, TX	2018-01-27
Brittany Albrecht	Dallas, TX	2018-01-27
Joan Kessler	San Antonio, TX	2018-01-27
Melissa Livingston	Dallas, TX	2018-01-28
Kathy Van Blargan	Dallas, TX	2018-01-28
Cortni Weig	Grand Prairie, TX	2018-01-28
Wallace Campbell	Dallas, TX	2018-01-28
barbara cohen	dallas, TX	2018-01-28
Steve Moiles	Dallas, TX	2018-01-28
Brett Jones	Desoto, TX	2018-01-28
Angela Thick	US	2018-01-28
Rhoni Golden	Alabama	2018-01-28
Kimberly Boyce	Irving, TX	2018-01-28
John Isaacson	Alabama	2018-01-28
Elizabeth See	Dallas, TX	2018-01-28
Aaron Elliott	US	2018-01-28
Rene Schmidt	Dallas, TX	2018-01-29
Stephanie Strangis	Coppell, TX	2018-01-29
Scott Douglass	Irving, TX	2018-01-29
Maxine Frampton	Dallas, TX	2018-01-29
Bill Williams	Richardson, TX	2018-01-29
Laura Booty	Dallas, TX	2018-01-29

Name	Location	Date
Karen Luter	Dallas, TX	2018-01-30
Meghan Griffith	Dallas, TX	2018-01-30
Sara Krumholz	Dallas, TX	2018-01-30
Joe Goggans	Houston, TX	2018-01-30
seth kranz	Dallas, TX	2018-01-31
Jessica Burrow	Dallas, TX	2018-01-31
Joyce Schaer	Dallas, TX	2018-01-31
Warren Rhett	Mineral Wells, TX	2018-01-31
Jennifer Wheeler	Dallas, TX	2018-02-01
Adrea Grunbaum	Dallas, TX	2018-02-01
Lara Beckwith	Alabama	2018-02-01
Michael Gilbert	Stamford, CT	2018-02-01
Keri Ann Walker	Dallas, TX	2018-02-01
Lynda Transou	Dallas, TX	2018-02-01
Curtis Clark	Dallas, TX	2018-02-01
Mariena Villers	Dallas, TX	2018-02-02
Dan Bond	Alabama	2018-02-02
Stephanie Cournoyer	Alabama	2018-02-03
Helen Reeves	Dallas, TX	2018-02-03
Kelly Campanile	US	2018-02-04
Carol Canada	Dallas, TX	2018-02-04
Melissa Gonzales Higgins	Dallas, TX	2018-02-05

Name	Location	Date
Renee Smith	75218, TX	2018-02-08
Stephen Bales	Dallas, TX	2018-02-08
Mack Morris	Dallas, TX	2018-02-14
Brett Collard	Dallas, TX	2018-02-15
Casey Smith	Dallas, TX	2018-02-15
Alicia Alvarez	Dallas, TX	2018-02-20
Larry Good	Mesquite, TX	2018-02-20
Claudi Beech	Dallas, TX	2018-02-21
Kyle Roden	US	2018-03-01
Sue McConnell	US	2018-03-02
Alexandre Catalina-Pornaras	US	2018-03-08
Alec Sekelsky	US	2018-03-09
karen schrader	US	2018-03-09
Tammy Sulcer	US	2018-03-11
Dustin Deas	Dallas, TX	2018-03-16
reese ellison	US	2018-03-17
Yeney Pons	US	2018-03-19
Marley King	US	2018-03-24
leslie levine	US	2018-04-05
Ariel Pakes	US	2018-04-05
philip lichter	US	2018-04-06
Taylor Leach	Arlington, TX	2018-04-12

Name	Location	Date
Robert Savage	US	2018-04-15
Lattra Criddle	US	2018-04-16
Casey Wilcox	Dallas, TX	2018-04-17
Robert Brown	Dallas, TX	2018-04-17
Wesley Hartley	Dallas, TX	2018-04-17
Irfan Farukhi	Dallas, TX	2018-04-18
Becky Portera	Dallas, TX	2018-04-18
Daniel Shaw	US	2018-04-19
Cori Dehghanpisheh	Dallas, TX	2018-04-20
Matthew Brown	Dallas, TX	2018-04-24
Amy Crenshaw	Texas	2018-04-24
John Thompson	Dallas, TX	2018-04-24
Mike Mayon	Dallas, TX	2018-04-25
Brianna Hallerbach	US	2018-04-25
lil trump	US	2018-04-25
Haley McDuffie	US	2018-04-25
Miguel Villarreal	US	2018-04-25
erin volkman	US	2018-04-25
Allister Layne	US	2018-04-25
Candiace Shoemaker	US	2018-04-25
Alma Reyes	US	2018-04-25
Carol Sav	US	2018-04-25

Name	Location	Date
emilee Prickett	US	2018-04-25
susanne Mayon	Dallas, TX	2018-04-25
Mark Meyer	Dallas, TX	2018-04-25
mikhail zarrin	US	2018-04-26
Karen Kendall	Dallas, TX	2018-04-26
Alice Markey	US	2018-04-26
Geri Hiles	Amanda, OH	2018-04-26
Cleo Turner	US	2018-04-26
Amantha Hastings	US	2018-04-26
Ali Sad Al ddin	US	2018-04-26
Salty Dog	US	2018-04-26
Jacqueline Martinez	US	2018-04-26
Anisa Bruce	US	2018-04-26
Thomas McCormick	US	2018-04-26
Dawn Savoy	nz.	2018-04-26
Jamie Hoskison	US	2018-04-27
Corey Juarez	Azusa, CA	2018-04-27
Felicity Hohenshelt	US	2018-04-27
Michael Mason	US	2018-04-27
Daniel Ramirez	Chicago, IL	2018-04-27
Karen Pecsok	US	2018-04-27
Paula Hetfield	US	2018-04-27

Name	Location	Date
Jan Bennett	Dallas, TX	2018-04-27
EMily Henry	Dallas, TX	2018-04-28
Todd Krumholz	US	2018-04-28
Stacy Granado	Dallas, TX	2018-04-28
Phillipa Elliott	Macon, GA	2018-04-28
Erika Bright	Texas	2018-04-28
Mandy Hennen	Dallas, TX	2018-04-28
Myles Kent	US	2018-04-28
William Bradley	Dallas, TX	2018-04-28
Mariah Grace	US	2018-04-29
Mark Kohorn	US	2018-04-29
Caleb Osborne	Ocaa, FL	2018-04-29
katrina kohn	Dallas, TX	2018-04-29
Andrea Barol	Fort Washington, PA	2018-04-29
Daesha Lewis	US	2018-04-29
Stefan Stone	US	2018-04-29
Barbara Buitron	US	2018-04-29
thaddeus pierre-canel	US	2018-04-30
James Corrao	US	2018-04-30
Where is my dad	US	2018-04-30
Dianne Douglas	US	2018-04-30
Blanca Torres	US	2018-04-30

Name	Location	Date
tina djokic	US	2018-04-30
Jennifer Mohney	US	2018-04-30
Michael Janicek	Dallas, TX	2018-04-30
Alison Teelock	Dallas, Norway	2018-04-30
G.R. Poston	US	2018-04-30
Javier Torres-Spring	US	2018-05-02
Anita Linney-Isaacson	Dallas, TX	2018-05-04
Natsume Masaki	US	2018-05-09
Cheryl Grinke	Dallas, TX	2018-05-31
Twylla Chaney	US	2018-06-09
Lori Castellano	US	2018-06-15
Amal Mobarak	US	2018-07-10
Tom Johnson	US	2018-07-11
Linda Alcantar	Baldwin Park, CA	2018-07-13
Eliana Testa	US	2018-07-14
Daniela Burns	US	2018-07-19
Kobe Coney	US	2018-07-20
Somell Harris	US	2018-07-20
Deborah Wiener	US	2018-07-22
cathy rupp	US	2018-07-30
Holland Lamb	Dallas, TX	2018-08-03
Heather Hill	Dallas, TX	2018-08-04

Name	Location	Date
john spieker	Dallas, TX	2018-08-04
Edward Kadane	Dallas, TX	2018-08-07
Blake Roessler	Dallas, TX	2018-08-08
Allen Mason	Dallas, TX	2018-08-10
Kevin Mason	Houston, TX	2018-08-10
Bobby Gibbs	Dallas, TX	2018-08-10
Mary Jane Patterson	US	2018-08-15
Kimberly Wade	US	2018-08-19
halls halls	US	2018-08-20
Jon Farrier	Dailas, TX	2018-08-29
Dorothy Perkins	US	2018-09-02
Lindsay Frye	US	2018-10-03
Erin Turner	US	2018-10-03
Tracey Kleinmeyer	US	2018-10-08
Jolanta Zyskowska	US	2018-10-25
Victoria Ramirez	US	2018-10-26
Meg Stone-Wardynski	US	2018-10-26
Anita Keaton	US	2018-10-26
Sanjay Khanna	US	2018-10-28
stevenson malloy	US	2018-10-29
Diana Carroll	US	2018-10-29
Zoe Freeman	US	2018-10-29

Location	Date
US	2018-10-29
	US U

Name	Location	Date
Sarah Martinez	Bronx, US	2018-10-29
Carol Poulos	Yonkers, US	2018-10-30
Carolyn Shelton	New Haven, US	2018-11-01
Christian Melendez	El Paso, US	2018-11-01
Toni Hamilton	Clawson, US	2018-11-01
Stephanie Saul	Fairchild, US	2018-11-02
Jonathan Boyne	Honolulu, US	2018-11-02
judy clough	Manchester, US	2018-11-10
Jessie Quick	Chicago, IL	2018-11-12
Anne Strock	Dallas, TX	2018-11-12
Robin Rosenthal-Bandy	Dallas, TX	2018-11-12
Jody McDaniel	Dallas, TX	2018-11-12
Jon Estes	Dallas, TX	2018-11-13
Patrick HOLMES	Dallas, TX	2018-11-13
Kathryn Busch	Dallas, TX	2018-11-13
Caitlin G'Sell	Dallas, TX	2018-11-13
CHRIS FRIDEA	Dallas, TX	2018-11-13
Jennifer Neily	Euless, TX	2018-11-13
Patricia Vanlandingham	Dallas, TX	2018-11-13
Jeffrey Sheehan	Dallas, TX	2018-11-13
Sara Sheehan	Dallas, TX	2018-11-13
Susan Moore	Dallas, TX	2018-11-13

Name	Location	Date
Eric Klein	Dallas, TX	2018-11-13
Elaine Hannah	Dallas, TX	2018-11-13
Sydney Delagi	Dallas, TX	2018-11-13
Heidi Goad	US	2018-11-14
Carole Hagen	Hillsboro, US	2018-11-14
Jeri Huber	Dallas, TX	2018-11-27
owen payne	Tucson, US	2018-11-28

## change.org

Recipient: Phillip Kingston, Adam Medrano, Clay Jenkins, Teresa Daniels, Mike Cantrell,

Eric Johnson, Donald Huffines, Bob Hall, Victoria Neave, Mark Clayton

Letter: Greetings,

Stop EXCESSIVE TRAFFIC from being funneled into Lakewood. Demand a

better design for "3G"!

Name	Location	Date	Comment
Steve Putnam	Dallas, TX	2018-01-22	Here's a chance for the City of Dallas to take real steps towards better neighborhoods, more pedestrian and bike traffic and improved quality of life in East Dallas. Where is Dallas City Planning in this process - trying to figure out what to do with all the neon bikes laying around?
DeJean MELTON	Austin, TX	2018-01-23	It's ridiculous, highly confusing, and unsafe for residents of Lakewood to funnel traffic onto Gaston. I'm a Dallas native and still take that route to and from Garland when I visit.
Julie Clarke	Fort Lauderdale, FL	2018-01-23	I live off of Abrams and my daughter had a bad wreck!
Rebecca Smith	Alabama	2018-01-23	8yes
Kathy Futrell	Seattle, WA	2018-01-23	My daughter and grandkids live on Gaston. This proposal makes no sense. A redesign is necessary.
Suzy Moritz	Dallas, TX	2018-01-23	I'm signing because this intersection is now a nightmare and unsafe and the City's proposal makes it more so. The "T" intersection would be much safer.
Paul Chapel	Dallas, TX	2018-01-23	I have personally witnessed this traffic issue and it now concerns me.
Vicki Batman	Dallas, US	2018-01-24	I live on Gaston. It is a neighborhood street. The configuration presented to us last week will allow more traffic to flow on Gaston which is totally undesirable. TxDot has never contacted me personally about the proposed changes except through their neighborhood meetings. We went to the one at Mt. Auburn to find it cancelled. Yet, at the meeting last week, this was considered a neighborhood meeting. How can it be if no one was there? Take out the easy turn lanes and slow down the traffic. I have seen hornble wrecks by people traveling too fast, or ones due to bad weather and traveling too fast. My husband tried to help a man who crashed into a utility truck, but to no avail as he was decapitated. I've heard people racing on Gaston. This is not neighborhood characteristics. There is a reason why Mockingbird Lane is very slow through Highland Park and we would do well to copy that model. People could be educated to use Peak which accesses downtown. I implore the city and TXDot not to be hasty. Really talk with
Kyle Rains	Dallas, TX	2018-01-24	Native of the area - have seen problems with this intersection since the 1960s. Please consider the neighborhood and listen to us.
Emmett Long	Dallas, TX	2018-01-24	No.1 goal should be to not simply accept increasing ADT numbers but design solutions to reduce ADT through neighbourhoods including for example express public transport to downtown.
jocelyn ancheta	Dallas, TX	2018-01-24	The proposed plan is going to make this intersection MORE dangerous, not only for cars, but also anyone walking, running, cycling.
Gary Dyke	US	2018-01-24	Traffic coccerns.

Name	Location	Date	Comment
Glenda Satterfield	Eureka Springs, AR	2018-01-24	I lived on this section of Gaston for 15 years. I witnessed many wrecks (especially when it was raining) and two deaths. Traffic needs to be slowed and limited as much as possible. This is a residential neighborhood, not a freeway.
Erich Kirk	Dallas, TX	2018-01-24	We need a better plan to ensure the safety and wheel being of our community.
Janice Cooper	Seabrook, TX	2018-01-24	I grew up in Garland and I can relate to traffic concerns . I now live in Seabrook . Traffic capital of the world!
Nancy Wilson	Dallas, TX	2018-01-24	TXDOT's design is flawed. Creating a larger "Y" will not solve the problem here.
Amber Hartmann	US	2018-01-24	Hi Kyle. Thanks so much for signing. Will you please forward and get as many people on board with this as you can. We all know your love for the community in its entirety, as well as our beloved Gaston Avenue. Let's keep this a community residential street. Not a commuter street. We would appreciate any sharing you can do with all your neighbors and friends to at least halt the idea going forward so they can get input from the rest of our community. Not just people that had to be notified within 250 feet of the intersection. Thanks so much for everything you do!
Amber Hartmann	US	2018-01-24	Thank you, Michael. Please reach out to your councilperson, and let them know. We would also appreciate if you can share with your friends and neighbors who are effected by this. It's not to late for us to have our voice heard. Thanks so much!
Annette Dodson	Schulenburg, TX	2018-01-24	I know this area well. Funneling more traffic onto Gaston will not only inconvenience local residents, it will turn a residential street into a thoroughfare. Not a good plan!
David Gedalia	US	2018-01-24	We do not need more traffic anywhere around Lakewood and east Dallas. It's already over congested and directing more non resident traffic is insane. If this passes we all need to demand 50% reduction in property taxes. No to more traffic
Deborah Barnd	Dallas, TX	2018-01-25	The intersection is very confusing and I have seen many accidents there because of it. The intersection also floods.
Patricia Yoxall	Dallas, TX	2018-01-25	I do believe the Intersection at Gaston and Garland road redo should promote traffic down being funneled up Gaston towards down town. The traffic heading south on Garland should continue south to I30. This intersection should be an actual T at Heading north and south on Garland and east on Gaston
Chad Stockton	Dallas, TX	2018-01-25	Gaston needs to be more pedestrian friendly, more kid friendly, more resident friendly, NOT more traffic friendly.
roberto cortez	New York, NY	2018-01-25	If pushed through I will focus my efforts on canvassing and fundraising against any politician that supported this. If the 3G goals are:- more congestion- more traffic- more accidents- less pedestrian friendly streets- lower property values then 3G designers NAILED IT.

## Comments

Name	Location	Date	Comment
Lila Stewart	Dallas, TX	2018-01-20	We need to protect the community. Gaston is already dangerous enough!
Michael Karnowski	Dallas, TX	2018-01-20	A T-intersection is the only way to make Gaston Ave safe again!
Amber Gosdin	Dallas, TX	2018-01-20	I am In complete agreement with this petition. This design promotes a better flow of highway 78 to I -30, rather than directing it through to Gaston Avenue, and making commuters take a hard left to continue to go straight when trying to reach downtown.
Tracy McElhenie	Dallas, TX	2018-01-20	We don't need major traffic headed down through Gaston.
Sonja Staron	Dallas, TX	2018-01-20	Lakewood is a neighborhood and the traffic from Garland and Mesquite should be channeled unto a State Highway. Gaston Avenue has become a dangerous street because of too much and very high speed traffic.
John Allen	Dallas, TX	2018-01-21	T intersection that's wide enough for turns, and make the right and left turning lanes as long/deep as possible to hold those turning better. Those curves after and before the current intersection are unsafe and need the guesswork and dodgy driving removed from that gauntlet of uncertainty.
Lia Frankiewicz	Dailas, US	2018-01-21	Gaston Avenue is a residential street in East Dallas/Lakewood. It is not a State Highway or a commuters shortcut to work. Having lived on it for over thirteen years I've seen the steady increase of traffic and it's not neighbors. And don't get me started about accidents all times of the day and night. 18 wheelers are not an unusual sight nor are emergency vehicles. Give our Gaston Avenue what it deserves: a T interchange.
Kate Moebel	Dallas, TX	2018-01-21	I live in Lakewood, and want to keep it safe!
Lisa Carr	Dallas, TX	2018-01-21	The T design appears to be the safest choice for this intersection and will keep traffic on the highway.
Deborah Campdera	Dallas, TX	2018-01-21	The plan from TX DoT will ruin the neighborhoods surrounding the intersection by significantly increasing traffic on a residential street. Please oppose the current plan - we need a better one. Thank you.
Toni Scott	Dallas, TX	2018-01-21	I know this intersection and it makes πο sense to funnel traffic to having to take a left to stay on Hwy 78. Dangerous to Garland ave.
Irfan Farukhi	Dallas, TX	2018-01-21	Rather than facilitating commuter traffic through our neighborhood I'd like to see the city strategically consider ways to manage traffic and foster development. Perhaps an eastern extension of the trolley system that connects downtown to White Rock Lake/Arboretum could serve this purpose. Reducing Gaston to one lane with a trolley down the center might spur economic growth, increase property values along the route, and slow traffic.

Name	Location	Date	Comment
Gailya Silhan	Dallas, TX	2018-01-21	There's already an excess of traffic on Gaston. To approve this plan will ruin what's left of the Lakewood walkable area. We need plans that INCLUDE walkable area not ones that discourage them!!
Elizabeth Blackburn	Dallas, TX	2018-01-22	The currently proposed plan is flawed in all of the ways listed in this petition. I fully support the "T" design outlined here. Any increase in traffic on Gaston Avenue is unacceptable and will make it so dangerous for all of us to walk around the neighborhood, to Lakewood Shopping Center, to Whole Foods, and to the new business and restaurants at the intersection. Please sign this petition to help us keep our neighborhood safe!
Kristy Halyburton	Dallas, TX	2018-01-22	All major cities should do everything possible to not only improve the transportation infrastructure, but ALSO encourage walking and bicycling it does not have to be one instead of the other.
Melanie Vanlandingham	Dallas, TX	2018-01-22	We agree! The intersection design should encourage high volume/high speed commuter traffic to stay on SH 78. Gaston may remain the desired route for neighborhood and local residents, but it should not be used for heavy commuter traffic.
Melanie Vanlandingham	Dallas, TX	2018-01-22	We agree! Most major cities have realized this. Dallas does have an approved Complete Streets Policy that directs our streets to be safe for everyone and facilitate use by everyone - it's just that TxDOT is Ignoring itand our elected officials are turning a blind eye!
Melanie Vanlandingham	Dallas, TX	2018-01-22	Please call your city councilmembers office and tell them your concerns!
Melanie Vanlandingham	Dallas, TX	2018-01-22	We agree! In fact, we want TxDOT to REDUCE traffic flow onto Gaston Avenue by better utilizing their highway 78 ( Garland-Grand) for the commuter traffic. TxDOT claims they aren't increasing traffic - because currently they are sending 70% of their traffic onto Gaston - which is dangerously unacceptable! They say they are just keeping flow the way it is now - but this should NOT be the goal. They need to reduce flow onto Gaston. Please call your city councilmember's office and tell them your views, and send your comments to TxDOT.
Melanie Vanlandingham	Dalias, TX	2018-01-22	We agree! TxDOT needs to REDUCE traffic focused on Gaston, which feedsdirectly through the heart of our neighborhoods, reducing safety and mobility for evryone! Please call/email your city councilmember's office and tell them your views, and send your comments to TxDOT.
Melanie Vanlandingham	Dallas, TX	2018-01-22	Great ideas! Design of this intersection is KEY to any future plans for Gaston. If our state and local elected officials allow TxDOT to directly funnel high traffic volumes onto Gaston, the city's future options are doomed, as the design decisions made now will impact us all for the next S0-75 years. Please call/email your city councilmember's office and tell them your views, and send your comments to TxDOT. Keep highway traffic on the highway.
Melanie Vanlandingham	Dailas, TX	2018-01-22	Thank you, Deborah! Please call/email your city councilmember's office and tell them your views, and send your comments to TxDOT. The design goals must be changed to REDUCE traffic and speeds on Gaston - not to keep them the same. It is dangerous now, and here's

Name	Location	Date	Comment
Gailya Silhan	Dallas, TX	2018-01-21	There's already an excess of traffic on Gaston. To approve this plan will ruin what's left of the Lakewood walkable area. We need plans that INCLUDE walkable area not ones that discourage them!!
Elizabeth Blackburn	Dallas, TX	2018-01-22	The currently proposed plan is flawed in all of the ways listed in this petition. I fully support the "T" design outlined here. Any increase in traffic on Gaston Avenue is unacceptable and will make it so dangerous for all of us to walk around the neighborhood, to Lakewood Shopping Center, to Whole Foods, and to the new business and restaurants at the intersection. Please sign this petition to help us keep our neighborhood safe!
Kristy Halyburton	Dallas, TX	2018-01-22	All major cities should do everything possible to not only improve the transportation infrastructure, but ALSO encourage walking and bicycling it does not have to be one instead of the other.
Melanie Vanlandingham	Dallas, TX	2018-01-22	We agree! The intersection design should encourage high volume/high speed commuter traffic to stay on SH 78. Gaston may remain the desired route for neighborhood and local residents, but it should not be used for heavy commuter traffic.
Melanie Vanlandingham	Dallas, TX	2018-01-22	We agree! Most major cities have realized this. Dallas does have an approved Complete Streets Policy that directs our streets to be safe for everyone and facilitate use by everyone - it's just that TxDOT is Ignoring itand our elected officials are turning a blind eye!
Melanie Vanlandingham	Dallas, TX	2018-01-22	Please call your city councilmembers office and tell them your concerns!
Melanie Vanlandingham	Dallas, TX	2018-01-22	We agree! In fact, we want TxDOT to REDUCE traffic flow onto Gaston Avenue by better utilizing their highway 78 ( Garland-Grand) for the commuter traffic. TxDOT claims they aren't increasing traffic - because currently they are sending 70% of their traffic onto Gaston - which is dangerously unacceptable! They say they are just keeping flow the way it is now - but this should NOT be the goal. They need to reduce flow onto Gaston. Please call your city councilmember's office and tell them your views, and send your comments to TxDOT.
Melanie Vanlandingham	Dalias, TX	2018-01-22	We agree! TxDOT needs to REDUCE traffic focused on Gaston, which feedsdirectly through the heart of our neighborhoods, reducing safety and mobility for evryone! Please call/email your city councilmember's office and tell them your views, and send your comments to TxDOT.
Melanie Vanlandingham	Dallas, TX	2018-01-22	Great ideas! Design of this intersection is KEY to any future plans for Gaston. If our state and local elected officials allow TxDOT to directly funnel high traffic volumes onto Gaston, the city's future options are doomed, as the design decisions made now will impact us all for the next S0-75 years. Please call/email your city councilmember's office and tell them your views, and send your comments to TxDOT. Keep highway traffic on the highway.
Melanie Vanlandingham	Dailas, TX	2018-01-22	Thank you, Deborah! Please call/email your city councilmember's office and tell them your views, and send your comments to TxDOT. The design goals must be changed to REDUCE traffic and speeds on Gaston - not to keep them the same. It is dangerous now, and here's

Name	Location	Date	Comment
			the opportunity to make it safer for all neighborhood residents. Keep highway traffic on the highway.
Melanie Vanlandingham	Dallas, TX	2018-01-22	We agree, Lisa! Please call/email your city councilmember's office and tell them your views, and mail your comments to TxDOT by Feb 2. Your voice counts WAY more than you might think!
Melanie Vanlandingham	Dallas, TX	2018-01-22	We agree. TxDOT currently is saying their goals are to keep the same high volume of traffic moving onto Gaston. They are focusing only on vehicular mobility on their highway - they are not focusing on neighborhood impacts or improved safety in neighborhoods. But this is a chance to change that ill-advised, dangerous approach by demanding they look beyond their intersection, and improve safety and quality of life in our neighborhoods. Please call/email your city councilmember's office and tell them your views, and mail your comments to TxDOT.
Melanie Vanlandingham	Dallas, TX	2018-01-22	We agree! Please call/email your city councilmember's office and tell them your views, and mail your comments to TxDOT.
Melanie Vanlandingham	Dallas, TX	2018-01-22	Great ideas! The design of this intersection is absolutely KEY in allowing Dallas to consider future options. If TxDOT continues to direct their traffic onto Gaston, future efforts to try to reduce traffic, improve safety, and consider new options will be doomed for the next 50-75 years. Please call/email your city councilmember's office and tell them your views, and mail your comments to TxDOT.
Melanie Vanlandingham	Dallas, TX	2018-01-22	We agree. That's why the "T" intersection is better- it allows heavy Hwy 78 traffic the path of least resistance with a straight shot continuing on SH 78 - where there are more travel lanes, wide medians and shoulders, and left/right turn lanes all the way to downtown. The current design plan forces this heavy traffic onto the smaller 4-lane Gaston Avenue OR forces a left turn to continue on SH 78 - unacceptable. Please call/email your city councilmember's office and tell them your views, and mail your comments to TxDOT.
Melanie Vanlandingham	Dallas, TX	2018-01-22	Exactly! Please call/email your city councilmember's office and tell them your views, and send your comments to TxDOT.
Melanie Vanlandingham	Dallas, TX	2018-01-22	We agree! Now we need our elected officials to listen to tell TxDOT to make neighborhood safety equally important by reducing commuter traffic on Gaston, and simplifying the intersection to a common/standard "T" intersection. Please call/email your city council member's office and tell them your views, and send your comments to TxDOT.
Melanie Vanlandingham	Dallas, TX	2018-01-22	Precisely, John! We agree. A simplified "T" intersection with smaller radius, yet efficient right turn lanes (like all other busy intersections), have been shown to improve safety for drivers and pedestrians by increasing predictability and reducing speeds around corners. The true "T" Intersection can also allow more lanes (3 instead of only 2) to continue on Garland/E.Grand to improve and facilitate highway commuter mobility. Please call/email your city counci Imember's office and tell them your views, and send your comments to TxDOT.

Name	Location	Date	Comment
			This effort needs to be re-thought so i don't have another accident victim die in my front yard.
Shannon Pinkston	Dallas, TX	2018-01-25	I have owned the property at 7046 Gaston Avenue for 16 years and can say with certainty that unless you use the "T" design for that intersection, you will continue to have congestion and deadly wrecks at Gaston/Garland. Hearing the constant wrecks from that intersection since the big shopping center was built has not been a fun activity for the neighborhood. Gaston should not be a speedway - the T design will help with that.
Mark Burns	Alabama	2018-01-25	25 years ago I was sitting on the spillway committee. We talked at that time, was to make that intersection a gateway to White Rock Lake. With a fountain, trolley car pedestrian friendly place.
Diane Pitts	US	2018-01-25	I am tired of neighborhoods being torn apart so someone can get to work 5 minutes faster!
david shinn	dallas, TX	2018-01-26	Adding traffic from SH 78 onto our nhood streets is a terrible proposal because: Gaston is over-capacity today. Traffic from NE Dallas County and from growing development on Garland Rd will only add to the traffic volumes. • East Grand is under-capacity. NE Dallas County and Garland Rd commuter traffic demands can be mitigated by better and more efficient use of East Grand. • The city of Dallas wants to increase density in East Dallas, which will bring more traffic AND greater need for safer streets for everyone. • The city and all residents want stronger inner-city nhoods. Safer streets promote and connect neighborhoods, residents, and businesses - and improve overall quality of life. • Looking at the streets onto which Gaston feeds traffic, two of those are slated for Complete streets with bike lanes – Abrams/Columbia and Richmond. Adding more traffic to Gaston is contradictory to the goals of Complete Streets. NOW is the time to get nhoods and elected officials to speak.
Susan Clark	Dallas, TX	2018-01-26	This also makes sense in light of future development near I-30
barbara cohen	dallas, TX	2018-01-28	Please, do not send traffic into our neighborhood. We are familys, the traffis is already so bad. please send traffic to the highway.
Angela Thick	US	2018-01-28	I live on gaston and the traffic is horrible.
Kimberly Boyce	Irving, TX	2018-01-28	As a former resident of east Dallas, I agree with this petition.Don't increase traffic density on Gaston Avenue.
Maxine Frampton	Dallas, TX	2018-01-29	As a new resident of Forest Hills, I see the speed with which people travel down Garland/Grand. Trying to navigate your way into Arboretum Village at highway speed is a lethal proposition. Everyone benefits, including the commercial interests, if turn onto Gaston is slowed down and purposeful, rather than a passage for high speed drivers headed across town.
Laura Booty	Dallas, TX	2018-01-29	I don't want a intersection that deliberately diverts traffic onto Gaston Avenue. I think it would drastically change the neighborhood to have Gaston Avenue serve as a main road to downtown.

Name	Location	Date	Comment
Rene Schmidt	Dallas, TX	2018-02-02	Have more public meetings so that you can hear our concerns. Do not funnel more traffic down Gaston or Columbia/Abrams!
Carol Canada	Dallas, TX	2018-02-04	The health of neighborhood is vital.
Larry Good	Mesquite, TX	2018-02-20	Traffic and congestion in the intersection
John Thompson	Dallas, TX	2018-04-24	I'm sorry I can't be at the meeting on 4/25, but fully support the "T" design to keep highway 78 a through street/highway on to I30.
Michael Janicek	Dallas, TX	2018-04-30	Reverse T will create a major traffic jam. This plan B for a Straight T is much better to keep traffic moving.
Michael Gilbert	Dallas, TX	2018-06-01	Highway 78 should run straight and unimpeded from beginning to end to keep the main flow on that highway. Gaston which is a Dallas city street and not a highway is not part of TX78 so it should intersect at a perpendicular that every other city street TX78 passes. The reverse T is a rediculous and unsafe design. Hope TXDoT did not pay very much for it. How do we sign the petition.
Jeri Huber	Dallas, TX	2018-11-27	I do not want more traffic coming into Lakewood. We pay huge property taxes to live in Lakewood. Texdot can find another way.