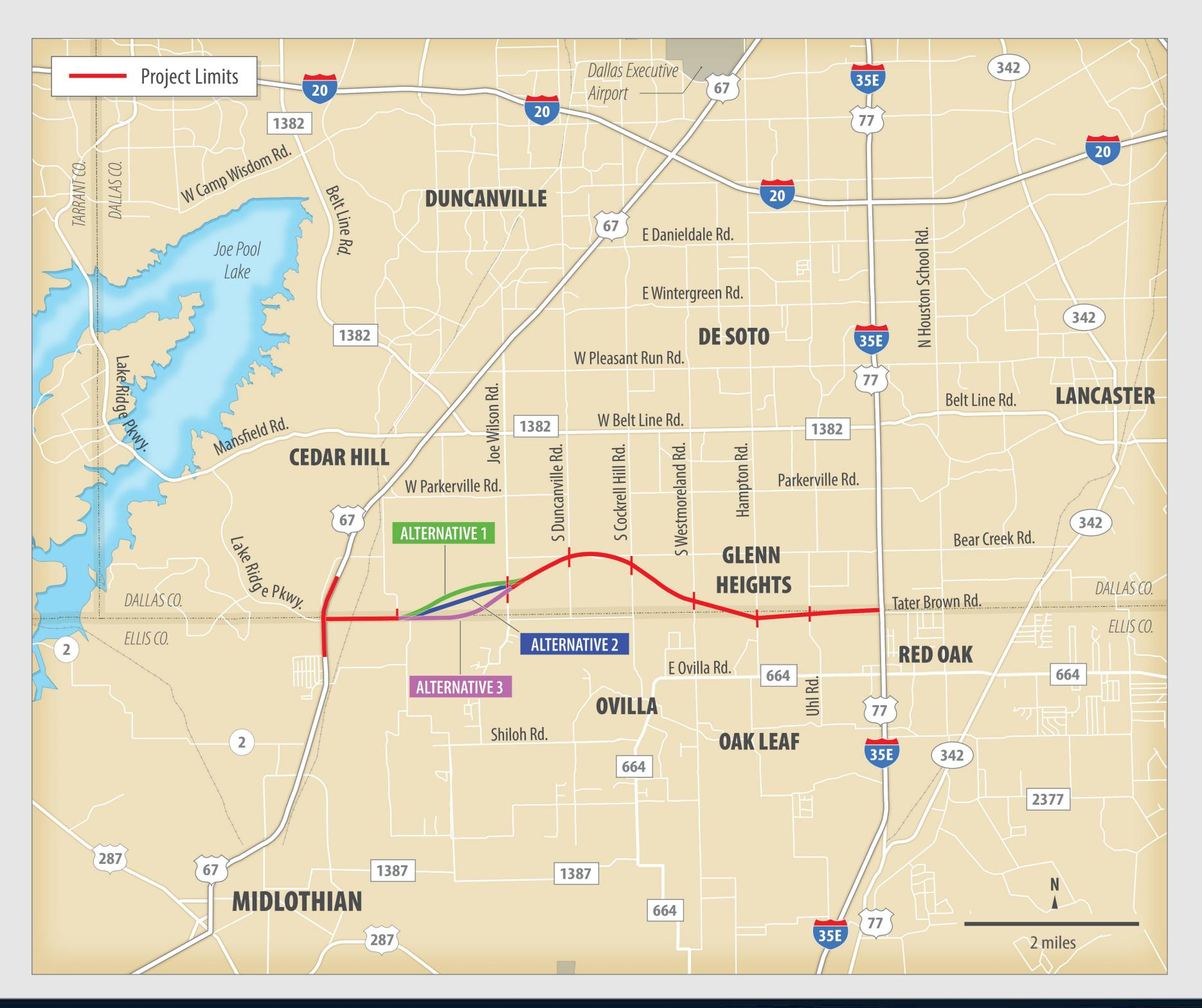
Loop 9, Segment A: US 67 to IH 35E Dallas and Ellis Counties, Texas



CSJ: 2964-10-006 and 0261-01-041

TEXAS DEPARTMENT OF TRANSPORTATION

Thursday, July 11, 2019

July 2019 **Public Scoping** Meeting

Open House Format

6 p.m. to 8 p.m.

Thursday, July 11, 2019

Alan E. Sims Cedar Hill Recreation Center 310 East Parkerville Road Cedar Hill, TX 75104

Purpose of Public Scoping Meeting



Inform the public of the project, gather public input and answer questions

CSJ: 2964-10-006 and 0261-01-041



PUBLIC SCOPING MEETING COMMENT FORM	
Loop 9, Segment A: US 67 to IH 35E Dallas and Ellis Counties, Texas CSJs: 2964-10-006 and 0261-01-041	Texas Department of Transportation
Alan E. Sims Cedar Hill Recreation Center 310 East Parkerville Road, Cedar Hill, TX 75104 Thursday, July 11, 2019 - 6 p.m. to 8 p.m.	
The Texas Department of Transportation is seeking your comments on the propose comments are welcome. All written comments must be postmarked by August 10, 20	
Please Print	
(Per Texas Transportation Code, §201.811(a)(5)): check each of the following boxes that app	ply to you:
□ I am employed by TxDOT	
□ I do business with TxDOT	
□ I could benefit monetarily from the project or other item about which I am commenting	anvironmental lava far
The environmental review, consultation, and other actions required by applicable Federal e this project are being, or have been, carried-out by TxDOT pursuant to 23 U.S.C. 327 and Understanding dated December 16, 2014, and executed by FHWA and TxDOT.	
NAME:	
NAME:	

Provide comments on project



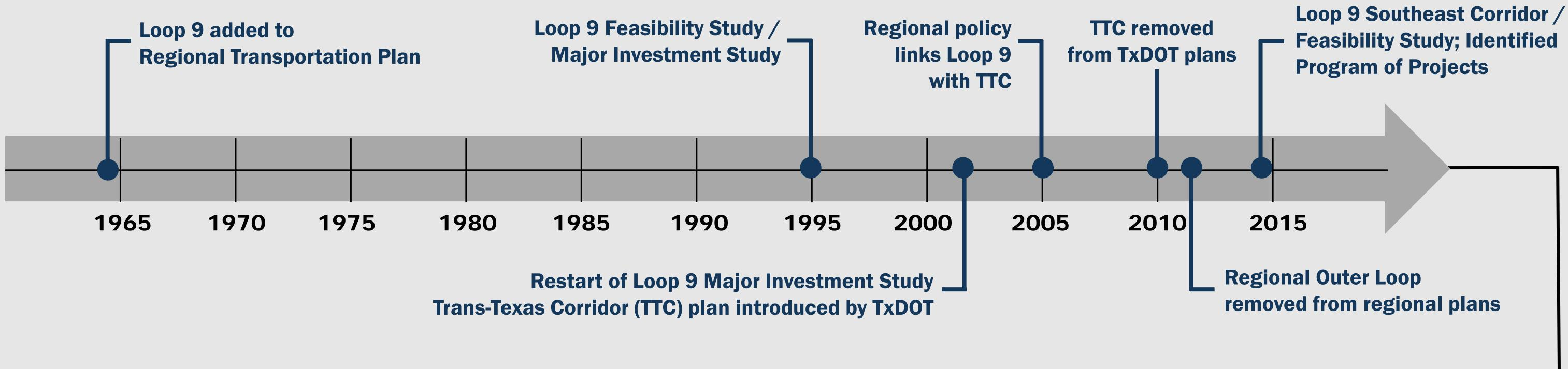
project are being, or have been, carried-out by TxDOT pursuant to 23 U.S.C. 327 and a Memorandum of Understanding

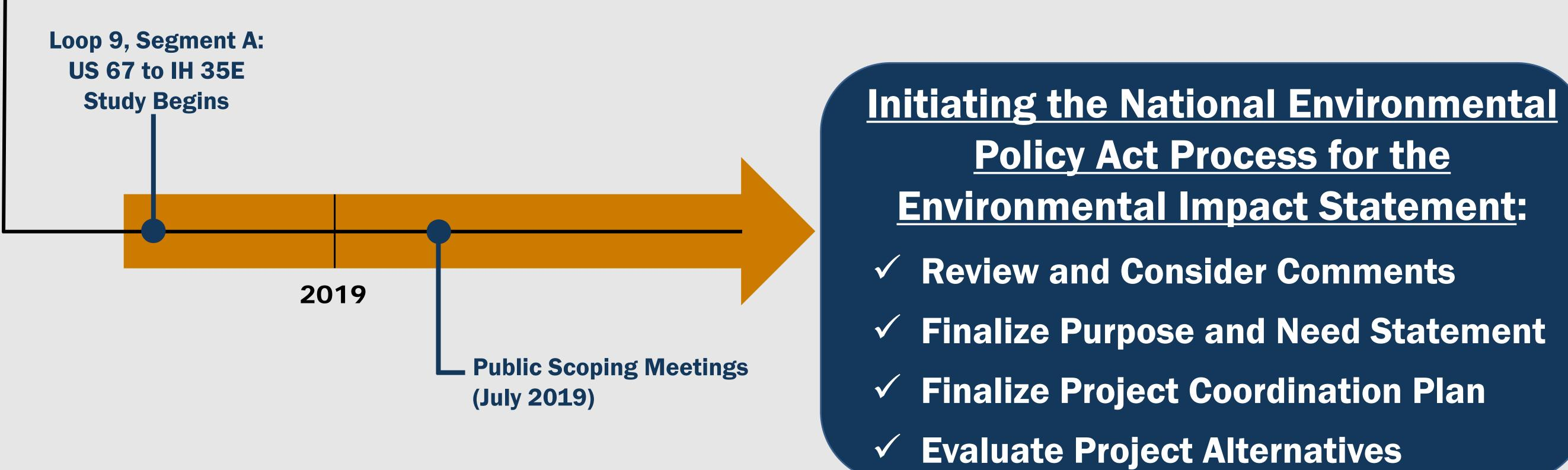
dated December 16, 2014, and executed by FHWA and TxDOT

Thursday, July 11, 2019

Review and comment on Purpose and Need Statement and Project Coordination Plan

Project History Timeline



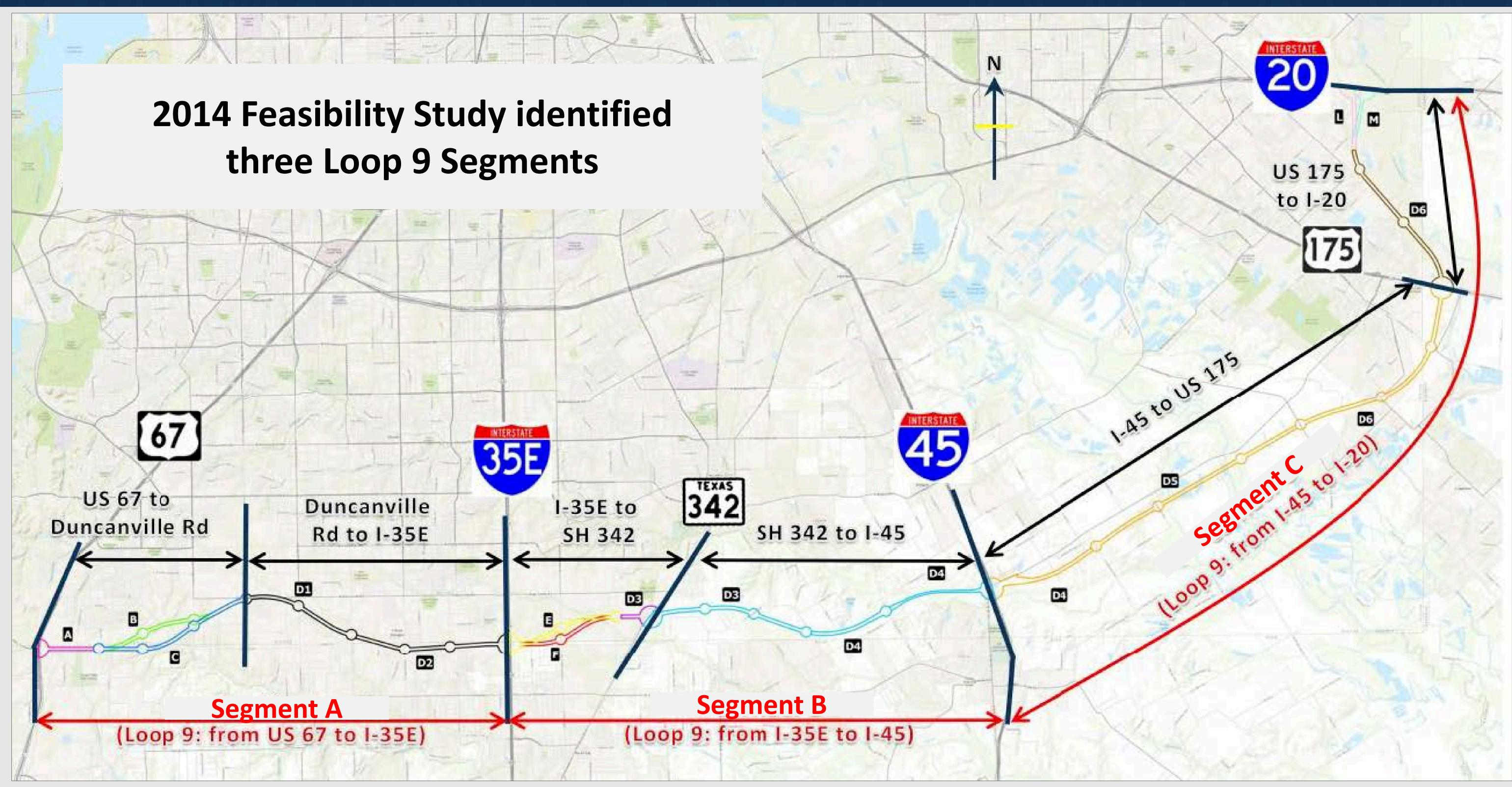


CSJ: 2964-10-006 and 0261-01-041



Thursday, July 11, 2019

Project History / Three Major Segments



Segment A: **Currently under Schematic / Environmental Study**

CSJ: 2964-10-006 and 0261-01-041

TEXAS DEPARTMENT OF TRANSPORTATION

Segment B:

Based on transportation needs, this corridor was studied first and has been completed. **Estimated Construction Start: TBD**

Thursday, July 11, 2019

Segment C: **Future Study**



Project Purpose and Need

Project Needs

- Transportation demand resulting from \checkmark population and economic growth in the region
- System linkage \checkmark
- Connectivity of existing roadway \checkmark facilities

Project Purpose

- Accommodate regional growth \checkmark
- Address transportation demand \checkmark
- Provide system linkage \checkmark
- Improve connectivity of existing \checkmark roadway facilities

CSJ: 2964-10-006 and 0261-01-041

TEXAS DEPARTMENT OF TRANSPORTATION



Dallas and Ellis Counties, Texas May 2019

consultation, and other actions required by applicable Federal environmental laws for this project are being, or have been, carried-out by TxDOT pursuant to 23 U.S.C. 327 and a Memorandum of Understanding dated December 16, 2014 and executed by FHWA and TxDOT.





Texas Departmen

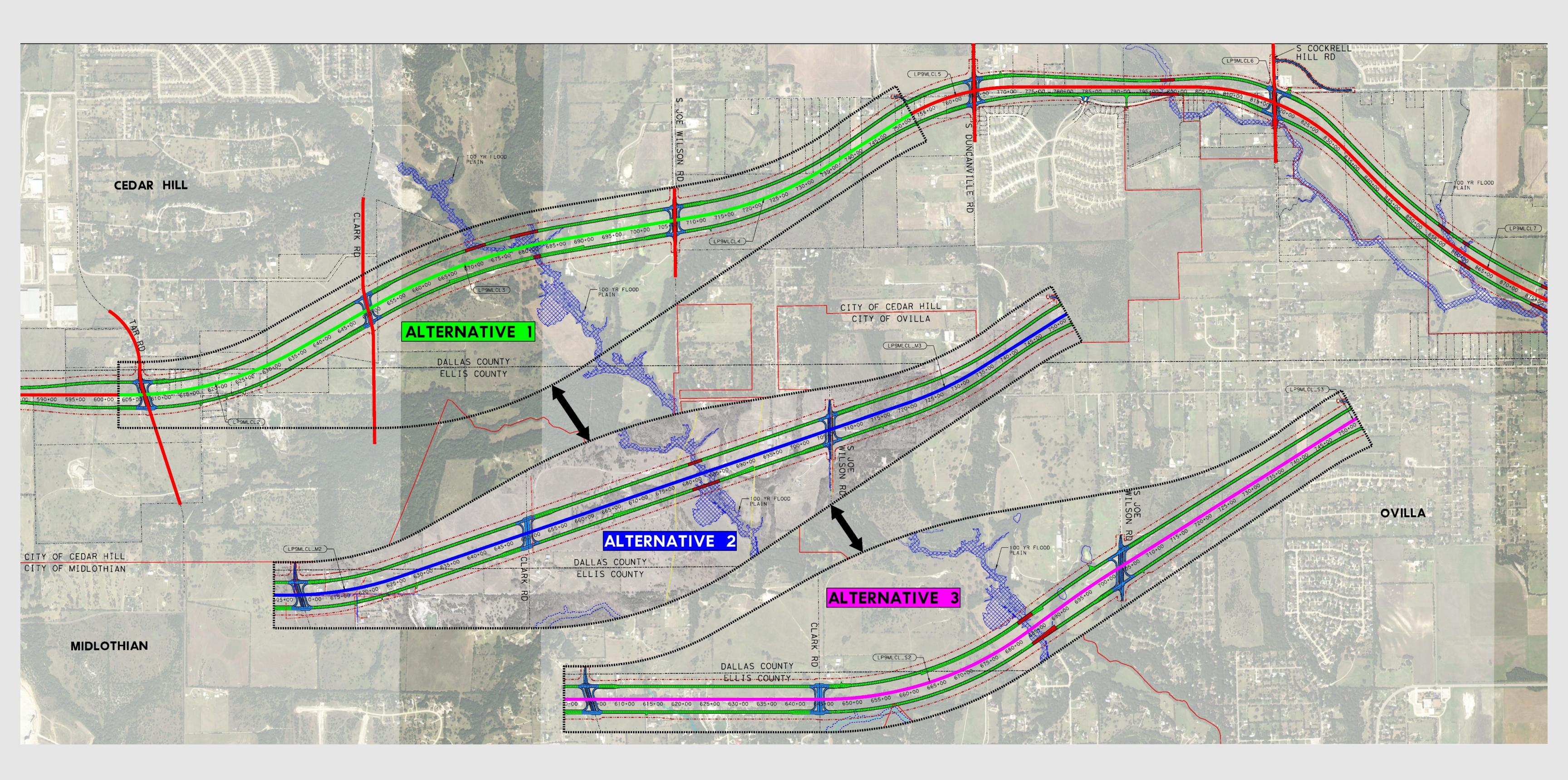
Purpose and Need Statement

Loop 9, Segment A

From United States 67 (US 67) to Interstate 35 East (IH 35E)

Control-Section Job (CSJ) Number(s): 2964-10-006; 0261-01-041

Preliminary Project Alternatives



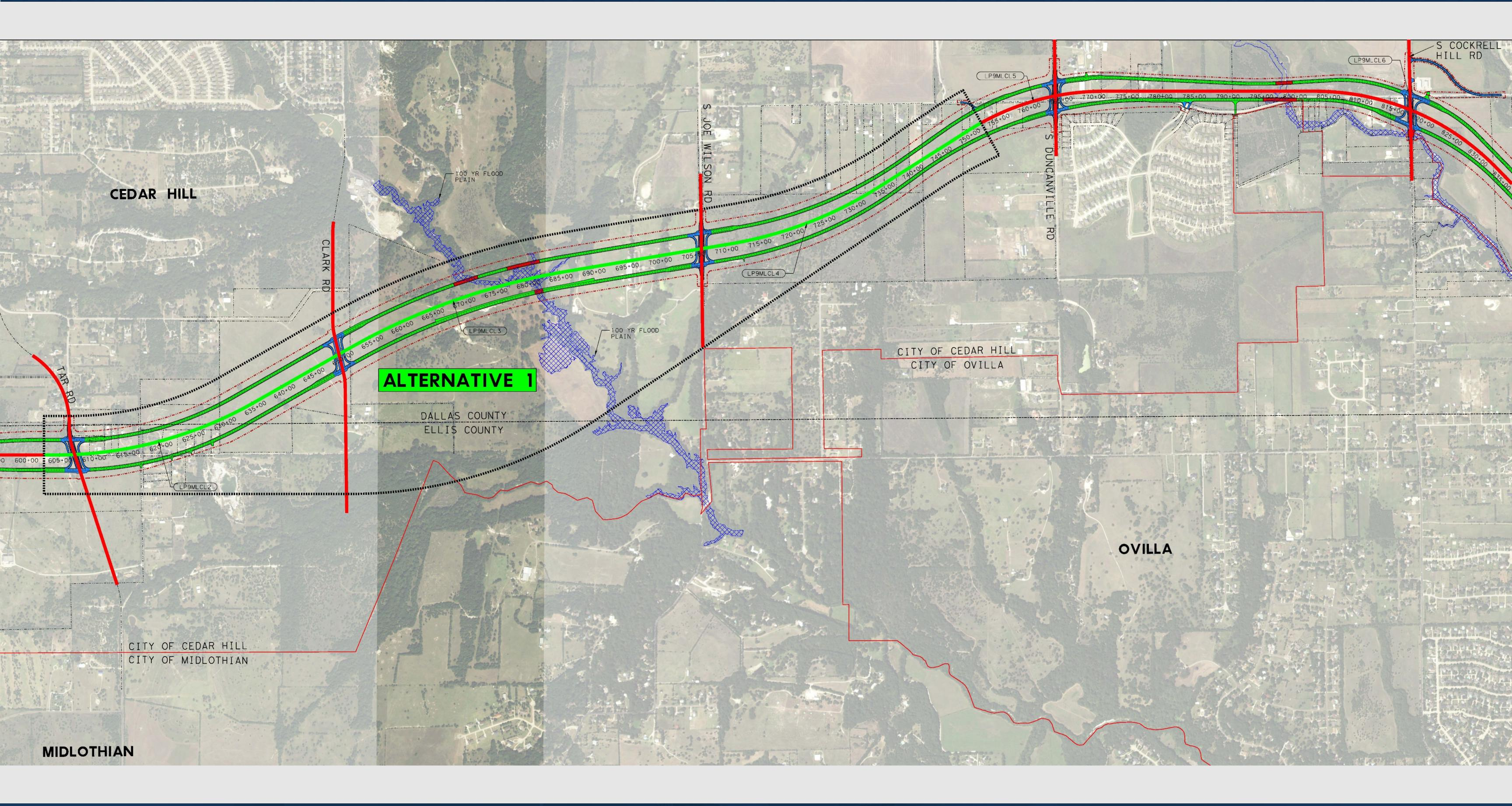
CSJ: 2964-10-006 and 0261-01-041



ିଞ

TEXAS DEPARTMENT OF TRANSPORTATION

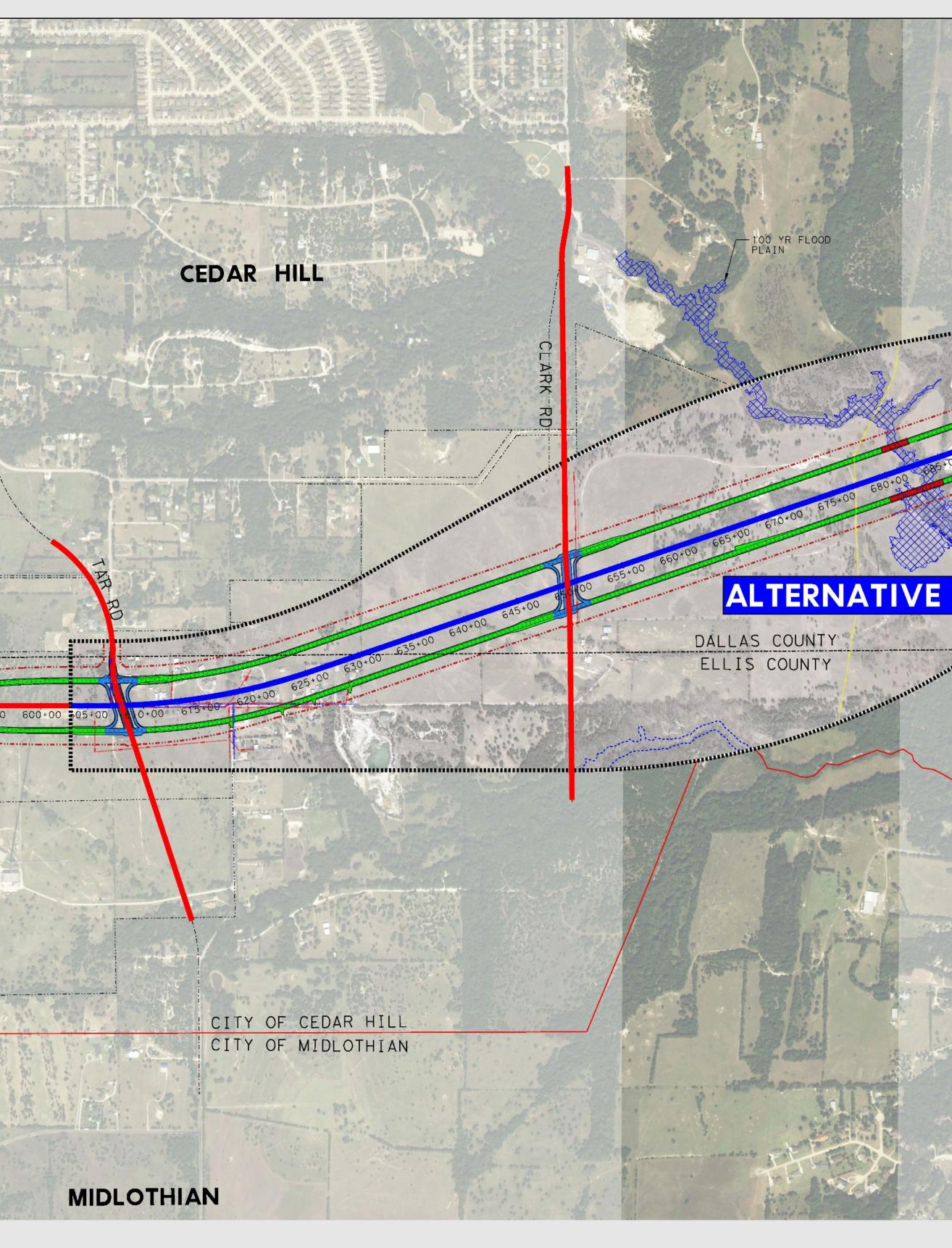
Preliminary Project Alternatives – Alternative 1



CSJ: 2964-10-006 and 0261-01-041

TEXAS DEPARTMENT OF TRANSPORTATION

Preliminary Project Alternatives – Alternative 2



CSJ: 2964-10-006 and 0261-01-041

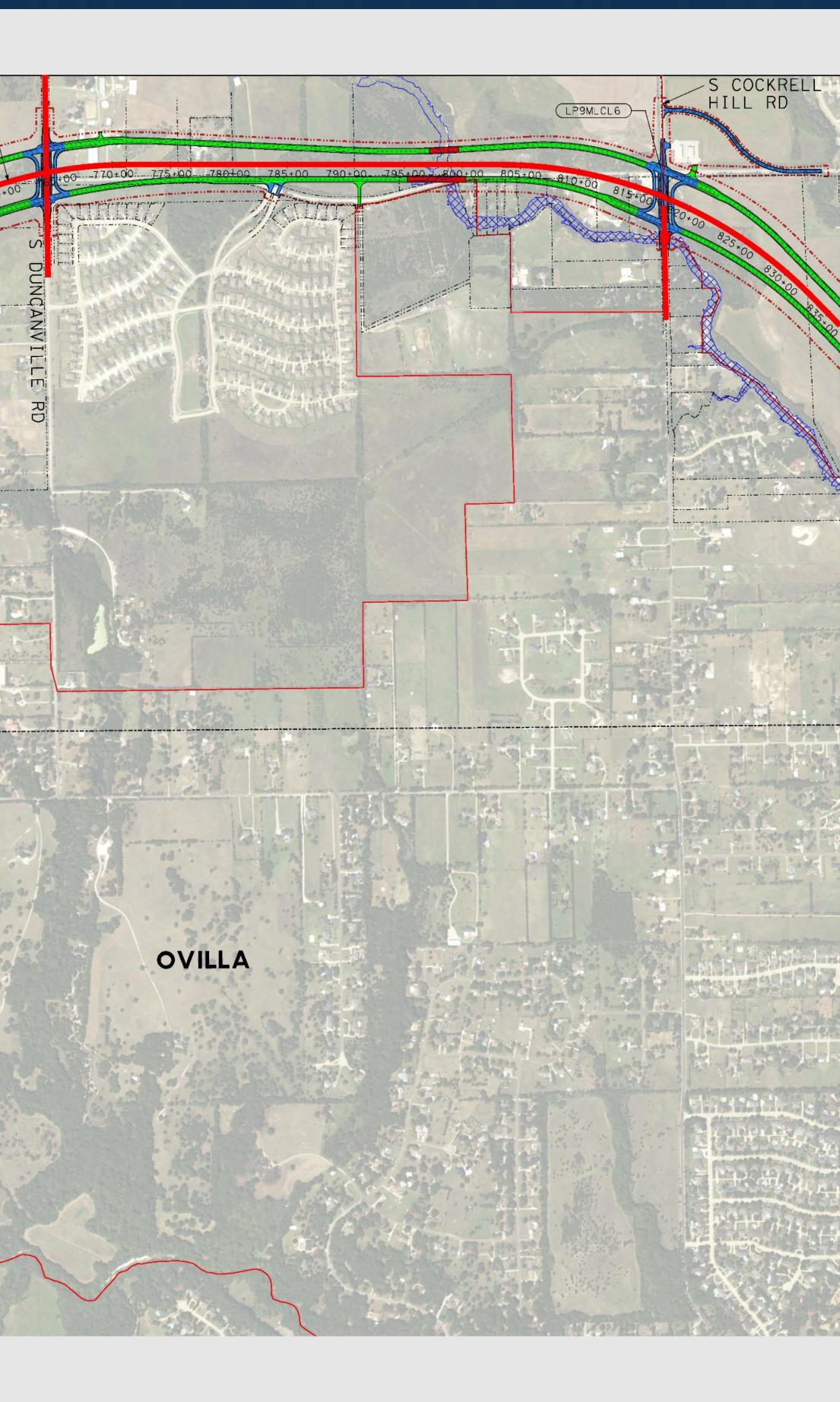


Thursday, July 11, 2019

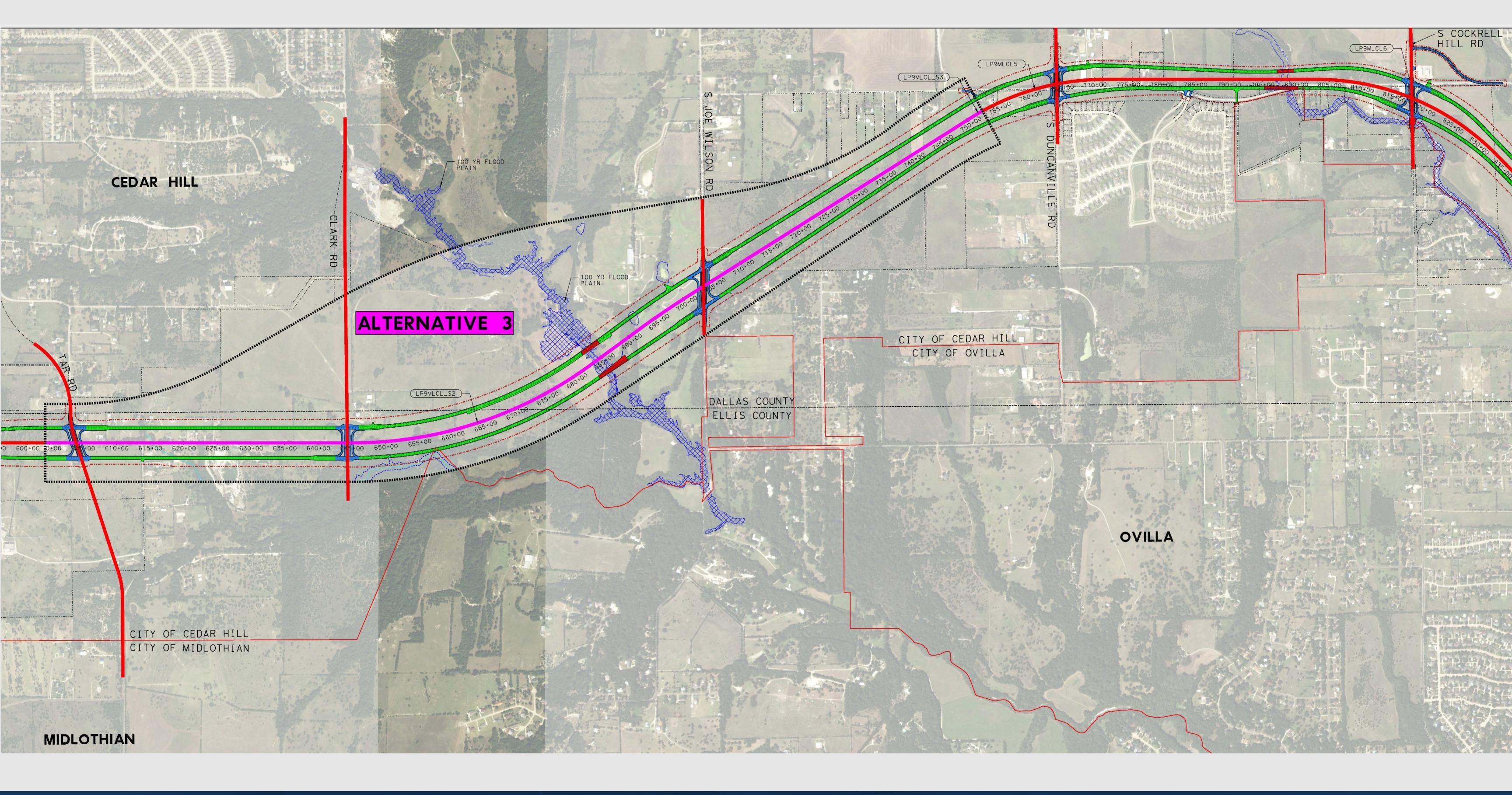
P9MLCI

CITY OF CEDAR HILL

CITY OF OVILLA



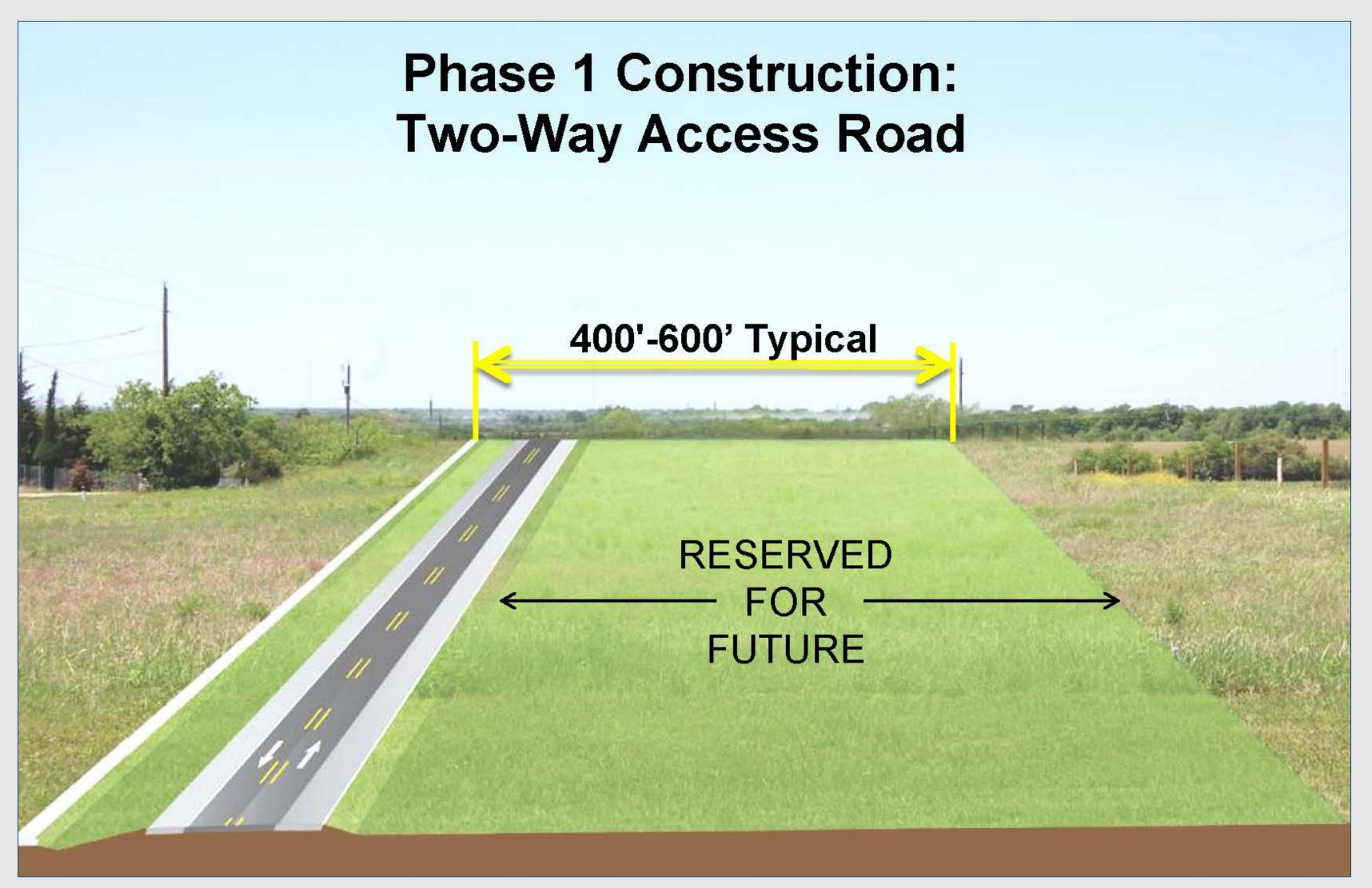
Preliminary Project Alternatives – Alternative 3



TEXAS DEPARTMENT OF TRANSPORTATION

CSJ: 2964-10-006 and 0261-01-041


Typical Sections



CSJ: 2964-10-006 and 0261-01-041

TEXAS DEPARTMENT OF TRANSPORTATION

Thursday, July 11, 2019



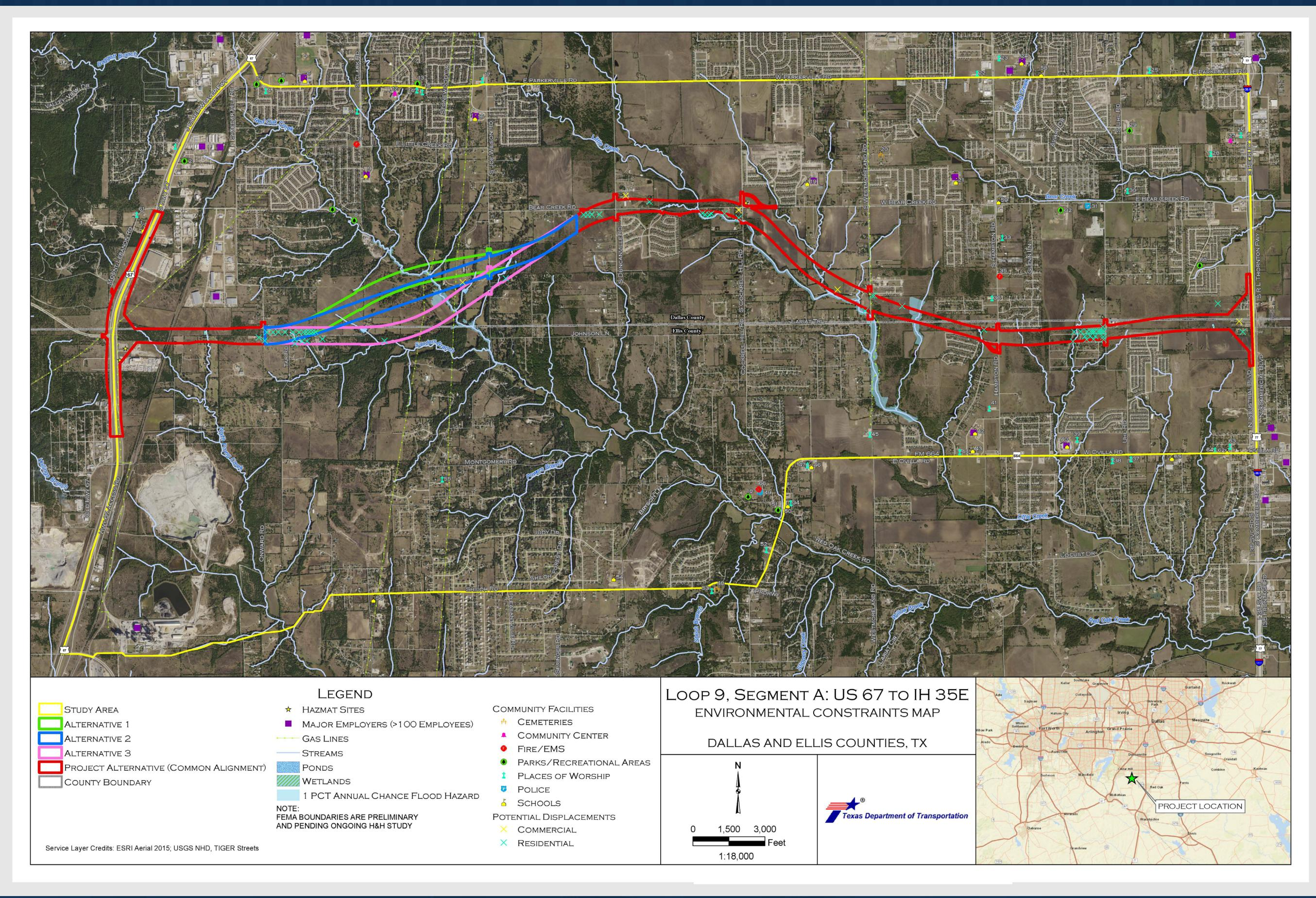
Potential Phased Construction Option: One-Way Access Roads

400'-600' Typical

RESERVED FOR FUTURE



Environmental Constraints Map



- (R)

CSJ: 2964-10-006 and 0261-01-041

Thursday, July 11, 2019

Criteria Evaluated during the Environmental Impact Statement Process

- ✓ Air Quality
- ✓ Bicycle and Pedestrian Facilities
- ✓ Biological Resources
- Community Impacts
- Construction Impacts
- ✓ Cultural Resources
- Displacements \checkmark
- ✓ Energy
- ✓ Floodplains
- ✓ Geology, Farmlands, and Soils
- ✓ Hazardous Materials
- Historic / Archeological Preservation
- Indirect and Cumulative Impacts
- ✓ Irreversible and irretrievable commitment of resources

TEXAS DEPARTMENT OF TRANSPORTATION

- ✓ Land Use
- ✓ Permits
- ✓ Traffic Noise
- \checkmark Relationship of local short-term uses vs. long-term productivity
- ✓ Safety
- ✓ Social Characteristics
- Threatened and Endangered Species
- ✓ Traffic Noise
- ✓ Utilities/Emergency Services
- ✓ Vegetation and Wildlife Habitat
- ✓ Visual Impacts
- ✓ Water Quality
- \checkmark Wetlands and Waters of the U.S.

CSJ: 2964-10-006 and 0261-01-041

Current Status and Next Steps

- Finalize Purpose and Need (Summer 2019)
- Prepare Draft Environmental Impact Statement (Winter 2019 Summer 2020)
- Circulate Draft Environmental Impact Statement (Agency / Public Review) (Summer 2020)
- Conduct Public Hearings on Draft Environmental Impact Statement (Summer 2020)
- Select Preferred Alternative (Summer 2020)
- Prepare and Circulate a Combined Final Environmental Impact Statement / Record of **Decision** (Fall 2020 – Summer 2021)
- Final Environmental Clearance (Winter 2022)
- Begin Right-of-Way Acquisition (Following Environmental Clearance)
- Begin Construction (To be determined)

CSJ: 2964-10-006 and 0261-01-041



Thursday, July 11, 2019



How to Stay Involved with the Project

Thank you for joining our Scoping Meeting today – be a part of the planning team by engaging in any or all of the following:

Submit Comments In Writing

✓ Place in comment box at Scoping Meeting tonight, or

✓ Mail/Email comments to:

Matthew Atkinson, PE TxDOT Dallas District 4777 E. Highway 80 Mesquite, Texas 75150

Matthew.Atkinson@txdot.gov

All comments to be considered must be submitted or postmarked by: August 10, 2019

CSJ: 2964-10-006 and 0261-01-041



Project Information Online

- Under "Upcoming Public \checkmark Hearing/Meeting" at: www.keepitmovingdallas.com, Or
- \checkmark At TxDOT's project website: https://www.txdot.gov/insidetxdot/projects/studies/dallas <u>/loop9.html</u>
- ✓ Sign up for project updates online

Thursday, July 11, 2019

TEXAS DEPARTMENT OF TRANSPORTATION

Complete the Project Survey

Go to online survey link at: ✓ <u>https://www.txdot.gov/inside-</u> txdot/projects/studies/dallas <u>/loop9.html</u>, or

✓ Scan the Quick Response (QR) code with your smartphone or tablet



CSJ: 2964-10-006 and 0261-01-041

(Slide show will repeat in 30 seconds)

We appreciate you taking time out of your busy schedule to join us tonight.

Please travel safely!

Thursday, July 11, 2019

